AGENDA OKLAHOMA CONSERVATION COMMISSION Agriculture Building Board Room • 2800 N Lincoln Blvd • Oklahoma City, OK Monday, May 6, 2024 – 9:30 a.m.

- 1. Call to Order
- 2. Roll call
- 3. Pledge of Allegiance
- 4. Discussion and possible approval of the April 1, 2024 regular meeting minutes.
- 5. Discussion and possible approval of Claims and Financial Statement Summary (Exhibit #1).
- Presentation of Commission Agreements (Exhibit #2).
 <u>Discussion and possible approval of the following new agreements:</u>
 - a. Dewey County Conservation District (OCC-845) to provide funding to the district for an unpaved roads project within the district boundaries for County Commission District 3.
 - b. Harper County Conservation District (OCC-846) to provide funding to the district for an unpaved roads project within the district boundaries for County Commission District 3.
 - c. Kiamichi Conservation District (OCC-847) to provide funding to the district for an unpaved roads project within the district boundaries for Choctaw County Commission District 1.
 - d. Seminole County Conservation District (OCC-848) to provide funding to the district for an unpaved roads project within the district boundaries for County Commission District 3.
 - e. Oklahoma County Conservation District and the International Crane Foundation (OCC-849) to support a Wetlands Conservation Coordinator position with OCC whose purpose is to develop programmatic capacity and deliver technical and financial assistance for voluntary wetland restoration.
 - f. Oklahoma Office of Emergency Management 911 Management Authority (OCC-850) to create the call taking boundaries for each public agency certified by the 911 Management Authority based on the information certified to the OK Tax Commission.
 - g. Oklahoma Office of Emergency Management 911 Management Authority (OCC-851) to provide funds for the Commission to operate and maintain the NG911 State Repository.

Discussion possible approval of the following amended agreements:

- h. Garfield County Conservation District (OCC-810) to cooperate on the General Mills Soil Health Project through support of soil health mentoring for producers, cover crop implementation and general assistance on outreach for the program. Amendment 1 – Adds funds for cover crop project and extends time.
- Discussion and possible approval of Conservation District Director appointments (Exhibit #3).
- 8. To meet the requirement for Conservation District Director Elections for Position #2 discussion and possible action to authorize the Executive Director to:
 - a. Certify eligibility of candidates filing a Notification and Declaration of Candidacy for District Director during the filing period from May 1 14, 2024;
 - b. Approve polling places in conservation districts where two or more candidates filed a Notification and Declaration of Candidacy for District Director and therefore will be holding elections on Tuesday, June 4, 2024; and
 - c. Establish the dollar amount required to be deposited by a candidate contesting a recount or certification of voters in a district conservation election pursuant to OAC 155:10-1-5 (9).
- 9. Discussion and possible approval to co-sponsor the following meeting:
 - a. Crossroads Conference, 2nd Annual Regenerative Agriculture Event July 30, 2024 Enid, OK. (Exhibit #4)
- 10. Public Comments
- 11. New Business
- 12. Break (at option of the Chair)
- 13. Partnership Reports:
 - a. Oklahoma Department of Agriculture, Food and Forestry
 - b. USDA-Natural Resources Conservation Service
 - c. Oklahoma Association of Conservation Districts
- 14. Status Reports:
 - a. Oklahoma Conservation Commission Members
 - b. Oklahoma Conservation Commission Staff
 - 1. Trey Lam, Executive Director
 - 2. Shanon Phillips, Water Quality Director
 - 3. Mike Sharp, Office of Geographic Information and Technical Services Director
 - 4. Trampas Tripp, Land Management Division Director
 - 5. Clancy Green, District Services Director
 - 6. Tammy Sawatzky, Conservation Programs Director

- 7. Lisa Knauf Owen, Assistant Director
- 15. Next Meeting: <u>Monday</u>, June 3, 2024, Oklahoma Department of AgricultureBoard Room, 2800 N Lincoln Blvd., Oklahoma City, Oklahoma at 9:30 a.m.
- 16. Adjournment

All items on this agenda, including but not limited to any agenda item concerning the adoption or approval of any resolution, contract, agreement, or any other item of business, are subject to revision or amendment, including additions and/or deletions, without exception. Any revision or amendments will be limited and rationally related to the topic of the agenda item. The Board may defer, strike, continue, table, and/or refer any agenda item to its Executive Director, staff, attorney, and/or refer back or appoint a committee for the purpose of gathering more information the Board may need to take action on any agenda item at a subsequent special or regular meeting of the Board.

MINUTES

CALL TO ORDER

The Oklahoma Conservation Commission met Monday, May 6, 2024, in the Agriculture Building located at 2800 N. Lincoln Blvd in Oklahoma. The meeting was called to order at 9:30 a.m. by Robert Priess, Secretary. He stated this was a scheduled regular meeting held in accordance with the Open Meeting Law, Title 25, Oklahoma Statutes, Sections 301 and following as amended. The agenda for this meeting was posted at 1:40 p.m. Thursday, May 2, 2024, at the front entrance of the Oklahoma Agriculture Building, 2800 N. Lincoln Boulevard, Oklahoma City, Oklahoma, as well as on the agency's website conservation.ok.gov.

ROLL CALL

Bert Bitseedy, Administrative Assistant, took roll call and the following members were in attendance:

Robert Priess, Secretary, Area 2 Member Grant Victor, Area 3 Member Gary Crawley, Area 5 Member

Members absent:

Clay Forst, Chair, Area 4 Member Dan Herald, Vice Chairman, Area 1 Member

Others in attendance were:

Trey Lam, Executive Director Lisa Knauf Owen, Assistant Director Bert Bitseedy, Administrative Assistant Jeannie Parsley, Comptroller Janet Stewart, General Counsel Trampas Tripp, Land Management Division Director Mike Sharp, Office of Geographic Information and Technical Services Director TJ Hathcock, GIS Specialist II Clancy Green, District Services Director Brandon Welborn, District Services Administrative Programs Officer Jake Searock, Public Information Officer Tammy Sawatzky, Conservation Programs Division Director Moriah Manuel, Conservation Programs Administrative Assistant Tom Goode, Conservation Programs Field Operations Manager Shanon Phillips, Water Quality Director Greg Kloxin, Soil Health Director Maryanne Dantzler-Kyer, Water Quality Environmental Project Coordinator Lee Benson, ODAFF Public Information Manager II Jeanne Hamilton, NRCS State Conservationist Diana Perry, NRCS Roderick Dukes, NRCS Sarah Blaney, OACD Executive Director

3

MINUTES OF PREVIOUS REGULAR MEETING

A motion was made by Mr. Victor and seconded by Mr. Crawley to approve the minutes of the April 1, 2024, Commission meeting as written. Those voting aye were: Priess, Crawley and Victor. Nay votes: none. Motion carried.

CLAIMS/FINANCIAL STATEMENT

Commissioners reviewed the claims register, p-card statement, revenue summary and allotment budget / available cash report as provided by Ms. Parsley in Exhibit #1. Ms. Parsley stated there was a total of \$4,111,404.84 million paid in total claims and payroll. A total of \$33,742.94 of P-Card Purchases. A total revenue summary of \$45,426,971.80. A total available cash of \$47,900,373.30. Ms. Parsley stated there is a report in the packet and she would be happy to answer any other questions. After discussion, a motion was made by Mr. Crawley and seconded by Mr. Victor to approve the financial reports as presented. Those voting aye were: Priess, Crawley and Victor. Nay votes: none. Motion carried.

PRESENTATION OF AGREEMENTS

Ms. Owen requested the approval of the following new agreements on Exhibit #2, item "ag." After discussion, a motion was made by Mr. Crawley and seconded by Mr. Victor to approve the new agreements as presented. Those voting aye were:, Priess, Crawley and Victor. Nay votes: none. Motion carried.

Ms. Owen requested the approval of the following amended agreement on Exhibit #2, items "h." After discussion, a motion was made by Mr. Victor and seconded by Mr. Crawley to approve the amended agreements as presented. Those voting aye were: Priess, Crawley and Victor. Nay votes: none. Motion carried.

CONSERVATION DISTRICT DIRECTOR APPOINTMENTS

Ms. Green discussed with Commissioners recommendation of Conservation District Director Appointments (Exhibit #3). After discussion, a motion was made by Mr. Crawley and seconded by Mr. Victor to approve the district director appointments as presented. Those voting aye were: Priess, Crawley and Victor. Nay votes: none. Motion carried.

CONSERVATION DISTRICT DIRECTOR ELECTIONS FOR POSITION #2

Ms. Green discussed with Commissioners the process taken to conduct Conservation District Elections. After discussion, a motion was made by Mr. Victor and seconded by Mr. Crawley to authorize Executive Director Lam to certify eligibility of candidates filing a Notification and Declaration of Candidacy for District Director Election, and approve polling places in conservation districts where two, or more candidates filed a Notification and Declaration of Candidacy form and to establish the dollar amount required to be deposited by a candidate contesting a recount. Those voting are were: Priess, Crawley and Victor. Nay votes: none. Motion carried.

MEETING CO-SPONSORSHIP

Mr. Lam requested the approval of co-sponsorship of a meeting, (Exhibit #4), item "a." After discussion, a motion was made by Mr. Crawley and seconded by Mr. Victor to approve the requested co-sponsorship meeting as presented. Those voting aye were: Priess, Crawley and Victor. Nay votes: none. Motion carried.

PUBLIC COMMENTS

No public comments

NEW BUSINESS

No new business

CONSERVATION PARTNERSHIP REPORTS

Oklahoma Department of Agriculture, Food, and Forestry: Lee Benson mentioned the legislative session is ending and JanLee Rowlett is currently at the Capitol. ODAFF has met with Dr. Hall and staff about the HPAI in dairy cattle, there are no cases in the state of Oklahoma. Director Lam thanked Secretary Arthur for the keynote at the National Land & Range Judging Contest.

USDA-Natural Resources Conservation Service (NRCS): Jeanne Hamilton reported that Chief Cosby was expected to visit the state this month, no dates have been determined. The Marietta field office sustained structural damage from the recent tornado and currently looking for an alternate office space. She mentioned the State Technical Committee Meeting on June 18, 2024, in Stillwater, OK. The notice of funding for the RCPP (Regional Conservation Partnership Program) is set for June 2, 2024 and working on partners. The disaster recovery signup is ongoing. There are 17 pathways students interns coming on board next month. EQIP obligations wrapping up and continuing to work on CSP. She stated a request has been made for an additional \$2 million, with \$1 million set aside for emergency funds.

Oklahoma Association of Conservation Districts (OACD): Sarah Blaney, mentioned gratitude to all those that volunteered and participated in the National Land & Range Judging Contest, there were over 700 kids and over 1,300 people at the banquet, and the weather was nice, there wasn't any rain and made the site good for judging. She stated that they will be hosting an the NACD South Central meeting at the Osage Casino and Hotel on September 22-24, 2024 and registration will be open in June. She stated a new Senate Appropriation Chair has been appointed and there is potential for a flat budget. She thanked Shanon Phillips for attending the Climate Smart Commodity grant meeting and that the program is moving forward. NACD is planning to initiate Climate Corp, similar to Americorps, and has requested 8 full time positions, in which the positions will be placed in districts, and have an outreach education position that will receive an extra \$2,000. NACD had asked OACD to participate in Climate Corps in the following counties: Payne, Oklahoma, Tulsa, Woods, Weatherford, Ada, Creek and Kay County. The National Fish and Wildlife assisting funding of \$270,000 for the Soil Health Program, \$30,000 for OCAD, and \$300,000 for Kansas in hopes to sign in June/July.

STATUS REPORTS

J

OKLAHOMA CONSERVATION COMMISSION MEMBERS

Mr. Priess -stated there is good rain now. He mentioned his friends in Marietta and Sulphur are assisting with providing generators. He mentioned his area was doing good.

Mr. Victor – stated his area was dry and only received 2"- 3" of rain. Still in the drought pattern, the area is doing better and the ponds are full.

đ

Mr. Crawley – stated there was a share of rain, with 5"-8" and well saturated in the southwest of Oklahoma. The area avoided most of the dangerous weather. Holdenville was hit by the dangerous weather and stated it may take two weeks to get back to the fields.

OKLAHOMA CONSERVATION COMMISSION STAFF

Executive Director: Trey Lam stated it was a busy season and he had attended the Grant County Banquet with Greg Kloxin, who had a good presentation during the event. He mentioned Conservation Day was a success with 70 District Staff and directors that attended. He mentioned Congressman Lucas' dedication to the watershed with the Historical Society during their 75th anniversary. He mentioned the Terry Peach project is moving forward with monitoring stream and soil health plan. He mentioned the impact of the National Land and Range Judging Contest had some respectful and well-behaved kids. The appropriations are ongoing between the House and Senate, addition of salary increase for employees, unpaved roads of \$1.5 million and for wetlands programs positions and finalizing budget by the end of May. He mentioned the weather damage in Love County (Marietta) with loss of the grocery stores and hospitals. Sulphur also had some weather damages down main street near the Chickasaw Nation Recreation area and relocate the office to the expo center.

Water Quality Program: Shanon Phillips, OCC Water Quality Division Director, mentioned the SHIP program has selected and finalized some applications. The month of April, May, and June will be a busy month for the educational programs. She reported the completion of the EPA annual report, load reduction report, and reaching out to districts on success stories. She stated the report is in the packet. She stated she would be happy to answer any other questions.

Office of Geographic Information and Technical Services: Director Mike Sharp stated the report is in the packet and he would be happy to answer any questions.

Land Management: Trampas Tripp, Director. Mr. Tripp mentioned the awarded unpaved roads grants for FY24 and the completion of the FY23 grant projects, receiving several calls from county commissioners to host training in their areas. On the Terry Peach Project they have picked out property in Blaine, Woodward, and Major Counties and will received assistance from the local PBA to get the brush free zone establishments initiated. Mr. Tripp stated the report is in the packet and he would be happy to answer any questions.

District Services: Clancy Green, District Service Director, Ms. Green reported all staff in Marietta and Sulphur are doing well, District Services has been working on their long-range plans; the districts now in their election filing period and has enjoyed being involved with the National Land & Range Judging Contest. She stated the report is in the packet and would be happy to answer any questions.

Conservation Programs: Tammy Sawatzky, Director, mentioned the rain has caused some delays with Operation and Maintenance, the Division had an issue with watershed Site Upper Clear Boggy 37 and busy working on the area, and her staff has completed their CPR training. She mentioned the report is in the packet and would be happy to answer any questions.

Assistant Director: Lisa Knauf Owen mentioned attending the Wagoner County Stewardship Breakfast with Trey Lam and Grant Victor for their 68th Anniversary. She stated the GPS tracking installation has been completed and pending start date. 10 Side-by-sides have been deployed to local prescribed burn associations to assist with prescribed fire. The budget meetings will be scheduled with each division. She stated that all agency staff has completed the workplace harassment trainings. She mentioned the continuation of putting together the handbook for the agency.

NEXT MEETING

After discussion, the Commissioners next regular meeting of the Oklahoma Conservation Commission is set for Monday, June 3, 2024, at the Oklahoma Department of Agriculture Building. 2800 N. Lincoln Blvd., Oklahoma City, Oklahoma at 9:30 a.m.

ADJOURNMENT

1

There being no further business, Mr. Priess declared the meeting adjourned at 10:29 a.m.

Approved by the Oklahoma Conservation Commission on June 3, 2024.	
Chair	

1

Voucher	Fund	Department	Date	Amount	Account	Sub Vendor Name
Employee W	ithholdings	/Retirement/Insu	rance			
00073037	25000	3000002	4/3/2024	130,438.48	512110	STATE & EDUC EMPL GRP INS BD
00073037	70000	3000002	4/3/2024	15,265.60	512110	STATE & EDUC EMPL GRP INS BD
00073119	70000	3000002	4/18/2024	1,612.82	512120	AMERICAN FAMILY LIFE ASSURANCE CO
00073118	70000	3000002	4/18/2024	945.00	512120	AMERICAN FIDELITY ASSURANCE COMPANY
00073226	19401	3000002	4/23/2024	3,228.29	513230	OKLAHOMA PUBLIC EMPLOYEES RETIREMENT SYS
00073226	70000	3000002	4/23/2024	684.79	513250	OKLAHOMA PUBLIC EMPLOYEES RETIREMENT SYS
00073227	19401	3000002	4/23/2024	75,719.00	513230	OKLAHOMA PUBLIC EMPLOYEES RETIREMENT SYS
00073227	70000	3000002	4/23/2024	5,084.74	513230	OKLAHOMA PUBLIC EMPLOYEES RETIREMENT SYS
00073227	70000	3000002	4/23/2024	18,842.31	513250	OKLAHOMA PUBLIC EMPLOYEES RETIREMENT SYS
00073267	25000	3000002	4/24/2024	450.72	512110	STATE & EDUC EMPL GRP INS BD
H0501304	99400		3/29/2024	176.92	633110	WASHINGTON NATIONAL INSURANCE COMPANY
H0501305	99400		3/29/2024	1,443.00	633130	OKLAHOMAS CREDIT UNION
H0501306	99400		3/29/2024	600.00	633130	CREDIT UNION ONE OF OKLAHOMA
H0501303	99400		3/29/2024	685.57	633110	AMERICAN FAMILY LIFE ASSURANCE CO
H0501307	99400		3/29/2024	700.00	633190	OKLAHOMA 529 COLLEGE SAVINGS PLAN
H0501308	99400		3/29/2024	15.00	633190	OKLA PUBLIC EMPLOYEES ASSOC
H0501309	99400		3/29/2024	361.67	633190	UNITED WAY OF CENTRAL OKLAHOMA INC

256,253.91 Employee Withholdings/Retirement/Insurance

Administration

00072990	19401	1000001	3/27/2024	179.50	521230	LAM,JESS W
00072990	19401	1000001	3/27/2024	21.31	521240	LAM,JESS W
00072990	19401	1000001	3/27/2024	120.00	521250	LAM,JESS W
00072992	19401	1000001	3/28/2024	11.36	531180	BANCFIRST
00073028	19401	1000001	4/3/2024	652.35	519130	OFFICE OF MANAGEMENT & ENTERPRISE SVCS
00073042	19401	1000001	4/5/2024	280.92	521310	GARY CRAWLEY
00073044	19401	1000001	4/5/2024	350.00	521310	DAN HERALD
00073041	19401	1000001	4/5/2024	53.20	521310	ROBERT M PRIESS
00073043	19401	1000001	4/5/2024	152.76	521310	CLAY FORST
00073045	19401	1000001	4/5/2024	331.80	521310	SAMUEL GRANT VICTOR
00073059	19401	1000001	4/11/2024	2,996.98	522130	BANK OF AMERICA NA
00073059	19401	1000001	4/11/2024	325.00	515990	BANK OF AMERICA NA
00073059	19401	1000001	4/11/2024	538.95	522113	BANK OF AMERICA NA
00073059	19401	1000001	4/11/2024	220.00	522131	BANK OF AMERICA NA
00073059	19401	1000001	4/11/2024	1,840.00	531150	BANK OF AMERICA NA
00073059	19401	1000001	4/11/2024	41.98	531170	BANK OF AMERICA NA
00073059	19401	1000001	4/11/2024	352.51	536140	BANK OF AMERICA NA
00073117	19401	1000001	4/19/2024	53.07	522113	OFFICE OF MANAGEMENT & ENTERPRISE SVCS
00073198	19401	1000001	4/19/2024	102.95	534290	COMDATA INC
00073224	19401	1000001	4/23/2024	1,116.00	515060	OFFICE OF MANAGEMENT & ENTERPRISE SVCS
00073225	19401	1000001	4/23/2024	101.13	515610	OFFICE OF MANAGEMENT & ENTERPRISE SVCS
00073236	19401	1000001	4/23/2024	9.92	531180	BANCFIRST
00073237	19401	1000001	4/23/2024	521.50	532130	AMERICAN SELF STORAGE
00073262	19401	1000001	4/23/2024	306.28	521110	STEWART, JANET M
PAYROLL				161,272.55	511110	DIV PAYROLL - MAR MAIN & SUPPLEMENTAL, APR MAIN

171,952.02 Administration

Voucher	Fund	Department	Date	Amount	Account	Sub	Vendor Name
Watershed C	peration &	Maintenance/Re	habilitation				
00073011	19311	2000001	4/2/2024	88,503.92	555170		STEPHENS COUNTY CONSERVATION DISTRICT
00072831	19401	2000001	3/25/2024	147.50	555170	96	PONTOTOC COUNTY C D
00072831	19401	2000001	3/25/2024	275.88	555170	96	HUGHES COUNTY CONSERVATION DIST
00072997	19401	2000001	3/28/2024	1,200.00	555170	96	CUSTER COUNTY CONSERVATION DIST
00072998	19401	2000001	3/28/2024	10,000.00	555170	50	GARVIN CONSERVATION DISTRICT
00072999	19401	2000001	3/28/2024	4,000.00	555170		TALIHINA CONSERVATION DISTRICT
00072000	19401	2000001	3/28/2024	147.50	521120		PELLEY, JOHNNY H
00073011	19401	2000001	4/2/2024	118,455.10	555170		STEPHENS COUNTY CONSERVATION DISTRICT
00073011	19401	2000001	4/2/2024	103,717.08	546110		CAPITOL IMPROVEMENT AUTHORITY
00073059	19401	2000001	4/11/2024	615.25	522130		BANK OF AMERICA NA
00073059	19401	2000001	4/11/2024	-15.54	522130		BANK OF AMERICA NA
00073059	19401	2000001	4/11/2024	1,284.00	522131		BANK OF AMERICA NA
00073059	19401	2000001	4/11/2024	78.07	531350		BANK OF AMERICA NA
00073059	19401 19401	2000001	4/11/2024	273.35	531350		BANK OF AMERICA NA
00073059	19401	2000001	4/11/2024	119.02	531300		BANK OF AMERICA NA
00073059	19401	2000001	4/11/2024	98.06	536130		BANK OF AMERICA NA
00073059	19401	2000001	4/11/2024	200.00	542120		BANK OF AMERICA NA
00073060	19401 19401	2000001	4/9/2024	4,392.56	531600		OFFICE OF MANAGEMENT & ENTERPRISE SVCS
00073073	19401 19401	2000001	4/9/2024	4,392.30 54,736.00	555170	96	SOUTH CADDO CONS DISTRICT
00073073	19401	2000001	4/9/2024	277.50	555170	96	WASHITA COUNTY CONSERVATION DISTRICT
00073154	19401	2000001	4/18/2024	22,274.63	531380	50	USDA APHS WILDLIFE SEVICES
00073154	19401 19401	2000001	4/18/2024	9,500.00	555170	96	GARVIN CONSERVATION DISTRICT
00073155	19401 19401	2000001	4/18/2024	2,500.00	555170	90 96	GARVIN CONSERVATION DISTRICT
00073150	19401 19401	2000001	4/18/2024	-	555170	96 96	HARMON COUNTY CONSERVATION DISTRICT
00073157	19401 19401	2000001	4/18/2024	1,548.88 147.50	555170	90 96	MCCLAIN COUNTY CONSERVATION DISTRICT
00073158	19401 19401	2000001	4/18/2024	54,025.00	555170	90	MCCLAIN COUNTY CONSERVATION DISTRICT
00073159	19401 19401	2000001	4/18/2024 4/18/2024	54,025.00 88.50	555170	96	PONTOTOC COUNTY CONSERVATION DISTRICT
00073180	19401 19401	2000001		88.50 88.50	521120	90	
			4/19/2024				
00073198	19401	2000001	4/19/2024	9,574.16	534290		
00073198	19401	2000001	4/19/2024	857.13	533120		
00073268	19401	2000001	4/24/2024	103,717.08	546110		CAPITOL IMPROVEMENT AUTHORITY
00072833	40000	2000003	3/25/2024	1,142.06	555170		SEQUOYAH COUNTY CONSERVATION DISTRICT
00073161	40000	2000003	4/18/2024	275.00	555170		SEQUOYAH COUNTY CONSERVATION DISTRICT
PAYROLL				139,827.83	511110		DIV PAYROLL - MAR MAIN & SUPPLEMENTAL, APR MAIN

734,071.52 Watershed Operation & Maintenance/Rehabilitation

Emergency Drought Relief Cost Share

00072971	42500	2000001	3/26/2024	12,863.20	555170	SOUTH CADDO CONS DISTRICT
00072972	42500	2000001	3/26/2024	27,766.97	555170	ELLIS COUNTY CONSERVATION DISTRICT
00072970	42500	2000001	3/26/2024	14,281.60	555170	PAYNE COUNTY CONSERVATION DISTRICT
00072967	42500	2000001	3/26/2024	5,014.40	555170	CRAIG COUNTY CONSERVATION DISTRICT
00072968	42500	2000001	3/26/2024	39,454.00	555170	DEWEY COUNTY CONSERVATION DISTRICT
00072969	42500	2000001	3/26/2024	7,500.00	555170	WASHITA COUNTY CONSERVATION DISTRICT
00072983	42500	2000001	3/27/2024	7,500.00	555170	LEFLORE COUNTY CONSERVATION DISTRICT
00072984	42500	2000001	3/27/2024	7,500.00	555170	TALIHINA CONSERVATION DISTRICT
00072985	42500	2000001	3/27/2024	22,500.00	555170	PITTSBURG COUNTY CONSERVATION DISTRICT
00072986	42500	2000001	3/27/2024	1,600.00	555170	KIOWA COUNTY CONSERVATION DISTRICT NO 76
00072987	42500	2000001	3/27/2024	3,846.31	555170	CUSTER COUNTY CONSERVATION DISTRICT
00072993	42500	2000001	3/28/2024	7,500.00	555170	UPPER WASHITA CONSERVATION DISTRICT
00073022	42500	2000001	4/2/2024	2,960.00	555170	GRANT COUNTY CONSERVATION DISTRICT
00073025	42500	2000001	4/2/2024	7,500.00	555170	SEMINOLE COUNTY CONSERVATION DISTRICT

00073110 42500 2000001 4/12/2024 8,924.40 555170 PHTESUNG COUNTY CONSERVATION DISTRICT 00073112 42500 2000001 4/12/2024 2,500.00 555170 NOWATA COUNTY CONSERVATION DISTRICT 00073113 42500 2000001 4/18/2024 7,500.00 555170 NOWATA COUNTY CONSERVATION DISTRICT 00073134 42500 2000001 4/18/2024 7,500.00 555170 PAVINEE COUNTY CONSERVATION DISTRICT 00073131 42500 2000001 4/18/2024 7,500.00 555170 ROGERS COUNTY CONSERVATION DISTRICT 00073132 42500 2000001 4/18/2024 1,500.00 555170 ROGERS COUNTY CONSERVATION DISTRICT 00073132 42500 2000001 4/18/2024 6,800.00 555170 ROGERS COUNTY CONSERVATION DISTRICT 00073121 42500 2000001 4/18/2024 3,560.00 S55170 RELIS COUNTY CONSERVATION DISTRICT 00073161 42500 2000001 4/18/2024 3,560.00 S55170 RUPER WASHTAL CONSERVATION DISTRICT 00073164	Voucher	Fund	Department	Date	Amount	Account	Sub	Vendor Name
00073021 42500 2000001 4/7/2024 551370 CANEY VALEY CONSERVATION DISTRICT 00073024 42500 2000001 4/3/2024 1,332,52 555370 NOMATA COUNTY CONSERVATION DISTRICT 00073031 42500 2000001 4/3/2024 1,302,52 555370 NOMATA COUNTY CONSERVATION DISTRICT 00073032 42500 2000001 4/3/2024 1,332,52 S55370 DEWEY COUNTY CONSERVATION DISTRICT 00073034 42500 2000001 4/3/2024 7,360,00 S55370 DEWEY COUNTY CONSERVATION DISTRICT 00073080 42500 2000001 4/12/204 7,570,00 S55370 DEWEY COUNTY CONSERVATION DISTRICT 00073106 42500 2000001 4/12/204 8,580,00 S55370 PUSHIMATAIA CONSERVATION DISTRICT 00073106 42500 2000001 4/12/204 8,904,00 S55370 PUSHIMATAIA CONSERVATION DISTRICT 00073110 42500 2000001 4/12/204 8,904,00 S55370 PUSHIMATAIA CONSERVATION DISTRICT 000731314 42500 2000001								
00073021 42500 2000001 4/7/2024 551370 CANEY VALEY CONSERVATION DISTRICT 00073024 42500 2000001 4/3/2024 1,332,52 555370 NOMATA COUNTY CONSERVATION DISTRICT 00073031 42500 2000001 4/3/2024 1,302,52 555370 NOMATA COUNTY CONSERVATION DISTRICT 00073032 42500 2000001 4/3/2024 1,332,52 S55370 DEWEY COUNTY CONSERVATION DISTRICT 00073034 42500 2000001 4/3/2024 7,360,00 S55370 DEWEY COUNTY CONSERVATION DISTRICT 00073080 42500 2000001 4/12/204 7,570,00 S55370 DEWEY COUNTY CONSERVATION DISTRICT 00073106 42500 2000001 4/12/204 8,580,00 S55370 PUSHIMATAIA CONSERVATION DISTRICT 00073106 42500 2000001 4/12/204 8,904,00 S55370 PUSHIMATAIA CONSERVATION DISTRICT 00073110 42500 2000001 4/12/204 8,904,00 S55370 PUSHIMATAIA CONSERVATION DISTRICT 000731314 42500 2000001	00073026	42500	2000001	4/2/2024	15.000.00	555170		PITTSBURG COUNTY CONSERVATION DISTRICT
b0079202 42500 2000001 4/7/2024 5,51.29 NORTH CADDC CONSERVATION DISTRICT 00070303 42500 2000001 4/3/2024 1,332.52 S55.70 NOWATA COUNTY CONSERVATION DISTRICT 00070303 42500 2000001 4/3/2024 1,330.00 S55.170 MAURA COUNTY CONSERVATION DISTRICT 00070305 42500 2000001 4/3/2024 7,360.00 S55.170 DEWEY COUNTY CONSERVATION DISTRICT 00070308 42500 2000001 4/3/2024 8,964.00 S55.170 DEWEY COUNTY CONSERVATION DISTRICT 000703105 42500 2000001 4/12/2024 1,049.60 S55.170 DEWEY COUNTY CONSERVATION DISTRICT 000703105 42500 2000001 4/12/2024 8,69.40 S55.170 CARATELO CONSERVATION DISTRICT 00073110 42500 2000001 4/12/2024 8,924.40 S55.170 CARATE COUNTY CONSERVATION DISTRICT 00073111 42500 2000001 4/12/2024 8,924.40 S55.170 CARATE COUNTY CONSERVATION DISTRICT 000731313 42500 <td< td=""><td></td><td></td><td></td><td></td><td>-</td><td></td><td></td><td></td></td<>					-			
0007300 42500 2000011 4/3/2024 15,000.00 555170 NOWATA COUNTY CONSERVATION DISTRICT 00073031 42500 2000011 4/3/2024 1,300.00 555170 SOUTH CADDO CONS DISTRICT 00073031 42500 2000001 4/3/2024 1,380.077 555170 DEWEY COUNTY CONSERVATION DISTRICT 00073081 42500 2000001 4/3/2024 7,366.00 555170 DEWEY COUNTY CONSERVATION DISTRICT 00073106 42500 2000001 4/12/2024 7,550.00 S55170 DEWEY COUNTY CONSERVATION DISTRICT 00073106 42500 2000001 4/12/2024 5,551.70 GRAFIELD CO CONSERVATION DISTRICT 00073106 42500 2000001 4/12/2024 8,984.00 5551.70 CATTRICA CONSERVATION DISTRICT 00073106 42500 2000001 4/12/2024 8,984.40 5551.70 CONTRO CONSERVATION DISTRICT 00073110 42500 2000001 4/12/2024 2,900.00 5551.70 CRAFIELD CO CONSERVATION DISTRICT 00073131 42500 2000001								
00079301 42500 2000001 4/3/2024 1,332.52 \$55170 OSAGE COUNTY CONSERVATION DISTRICT 00079302 42500 2000001 4/5/2024 12,390.77 \$55170 MAIDR COUNTY CONSERVATION DISTRICT 00073081 42500 2000001 4/9/2024 80,964.00 \$55170 DEVMEY COUNTY CONSERVATION DISTRICT 00073080 42500 2000001 4/12/2024 7,500.00 \$55170 GAMERAVAIDON DISTRICT 00073105 42500 2000001 4/12/2024 8,86.79 \$55170 GAMERIA CONSERVATION DISTRICT 00073105 42500 2000001 4/12/2024 8,86.79 \$55170 GAMERIA CONSERVATION DISTRICT 00073110 42500 2000001 4/12/2024 8,800.00 \$55170 GAMERIA CONSERVATION DISTRICT 00073111 42500 2000001 4/12/2024 8,924.40 \$55170 CAMERIC CONSERVATION DISTRICT 00073113 42500 2000001 4/12/2024 1,600.00 \$55170 MARES COUNTY CONSERVATION DISTRICT 00073113 42500 2000001 <td></td> <td></td> <td></td> <td></td> <td></td> <td></td> <td></td> <td></td>								
20073053 42500 2000001 4/3/2024 1,300.00 555170 MAIOR COUNT CONSERVATION DISTRICT 20073051 42500 2000001 4/9/2024 7,360.00 555170 DEWEY COUNTY CONSERVATION DISTRICT 20073051 42500 2000001 4/9/2024 80,964.00 555170 TALIHINA CONSERVATION DISTRICT 20073150 42500 2000001 4/12/2024 11,049.60 555170 GARFIELD CO CONSERVATION DISTRICT 200073150 42500 2000001 4/12/2024 2,900.00 555170 GARFIELD CO CONSERVATION DISTRICT 200073151 42500 2000001 4/12/2024 2,900.00 555170 GRAPT COUNTY CONSERVATION DISTRICT 20073111 42500 2000001 4/12/2024 2,500.00 555170 FORMATION DISTRICT 20073112 42500 2000001 4/12/2024 2,500.00 555170 ROMATA COUNTY CONSERVATION DISTRICT 20073135 42500 2000001 4/12/2024 7,500.00 555170 ROMATA COUNTY CONSERVATION DISTRICT 20073136 42500								
20073053 42500 2000011 4/9/2024 12,390.77 S55170 MAUG COUNTY CONSERVATION DISTRICT 20073081 42500 2000001 4/9/2024 80,984.00 S55170 DEWEY COUNTY CONSERVATION DISTRICT 20073080 42500 2000001 4/12/2024 11,994.05 S55170 GARHELD CO CONSERVATION DISTRICT 20073105 42500 2000001 4/12/2024 856.79 S55170 GARHELD CO CONSERVATION DISTRICT 20073106 42500 2000001 4/12/2024 856.79 S55170 GARHELD CO CONSERVATION DISTRICT 20073110 42500 2000001 4/12/2024 8,924.40 S55170 GRAPY COUNTY CONSERVATION DISTRICT 20073111 42500 2000001 4/12/2024 8,924.40 S55170 CONTON COUNTY CONSERVATION DISTRICT 200731312 42500 2000001 4/12/2024 7,500.00 S55170 MAVER COUNTY CONSERVATION DISTRICT 20073131 42500 2000001 4/18/2024 7,500.00 S55170 MAVER COUNTY CONSERVATION DISTRICT 200731314 42500<					-			
20073081 42500 2000001 4/9/2024 7,360.00 555170 DEWF COUNTY CONSERVATION DISTRICT 20073080 42500 2000001 4/12/2024 7,500.00 555170 DEWF COUNTY CONSERVATION DISTRICT 20073105 42500 2000001 4/12/2024 11,049.60 555170 GARFIELD CO CONSERVATION DISTRICT 20073106 42500 2000001 4/12/2024 8,679 555170 GARFIELD CO CONSERVATION DISTRICT 20073107 42500 2000001 4/12/2024 2,900.00 555170 GRAPTIELD CO CONSERVATION DISTRICT 20073110 42500 2000001 4/12/2024 3,924.40 555170 GRAP COUNTY CONSERVATION DISTRICT 20073111 42500 2000001 4/12/2024 2,500.00 555170 ROMATA COUNTY CONSERVATION DISTRICT 20073112 42500 2000001 4/12/2024 7,500.00 555170 ROMATA COUNTY CONSERVATION DISTRICT 20073134 42500 2000001 4/18/2024 7,500.00 555170 ROMATA COUNTY CONSERVATION DISTRICT 20073134 4250					-			
20073080 42500 2000001 4/j2/2024 80,964.00 555170 DEWEY COUNTY CONSERVATION DISTRICT 20073105 42500 2000001 4/j2/2024 7,500.00 555170 GARFIELD CO CONSERVATION DISTRICT 20073105 42500 2000001 4/j2/2024 856.79 555170 GARFIELD CO CONSERVATION DISTRICT 20073107 42500 2000001 4/j2/2024 6,800.00 555170 COTTON COUNTY CONSERVATION DISTRICT 20073110 42500 2000001 4/j2/2024 8,804.40 555170 COTON COUNTY CONSERVATION DISTRICT 20073111 42500 2000001 4/j2/2024 8,924.40 555170 ROADY COUNTY CONSERVATION DISTRICT 20073113 42500 2000001 4/j8/2024 7,500.00 555170 ROGERS COUNTY CONSERVATION DISTRICT 20073134 42500 2000001 4/j8/2024 7,500.00 555170 ROGERS COUNTY CONSERVATION DISTRICT 20073137 42500 2000001 4/j8/2024 1,608.00 555170 ROGERS COUNTY CONSERVATION DISTRICT 20073137 <t< td=""><td></td><td></td><td></td><td></td><td></td><td></td><td></td><td></td></t<>								
20073109 42500 2000001 4/12/2024 7,500.00 555170 FALHING ONSERVATION DISTRICT 200073105 42500 2000001 4/12/2024 11,049.60 555170 PUSHMATAHA CONSERVATION DISTRICT 200073107 42500 2000001 4/12/2024 2,867.9 555170 GARFIELD CO CONSERVATION DISTRICT 200073107 42500 2000001 4/12/2024 2,800.00 555170 GRADY COUNTY CONSERVATION DISTRICT 200073110 42500 2000001 4/12/2024 8,924.40 555170 ROTON CONSERVATION DISTRICT 200073113 42500 2000001 4/12/2024 2,000.00 S55170 NOWATA COUNTY CONSERVATION DISTRICT 200073136 42500 2000001 4/12/2024 7,500.00 S55170 NOWATA COUNTY CONSERVATION DISTRICT 20073131 42500 2000001 4/18/2024 7,500.00 S55170 ROGERS COUNTY CONSERVATION DISTRICT 20073131 42500 2000001 4/18/2024 7,500.00 S55170 ROGERS COUNTY CONSERVATION DISTRICT 20073131 42500					-			
20073105 42500 2000001 4/12/2024 11.049.60 555170 GARFIELD CONSERVATION DISTRICT 20073106 42500 2000001 4/12/2024 856.79 555170 PUSHMATAHA CONSERVATION DISTRICT 20073107 42500 2000001 4/12/2024 6,800.00 555170 COTTON CONSERVATION DISTRICT 20073110 42500 2000001 4/12/2024 8,924.40 555170 CRAIC COUNTY CONSERVATION DISTRICT 20073110 42500 2000001 4/12/2024 8,924.40 555170 NOWATA COUNTY CONSERVATION DISTRICT 20073113 42500 2000001 4/12/2024 7,500.00 555170 NOWATA COUNTY CONSERVATION DISTRICT 20073134 42500 2000001 4/18/2024 7,500.00 555170 ROGERS COUNTY CONSERVATION DISTRICT 20073137 42500 2000001 4/18/2024 1,608.00 555170 ROGERS COUNTY CONSERVATION DISTRICT 20073137 42500 2000001 4/18/2024 1,500.00 555170 ROGERS COUNTY CONSERVATION DISTRICT 20073133 42500 </td <td></td> <td></td> <td></td> <td></td> <td>-</td> <td></td> <td></td> <td></td>					-			
20073106 42500 2000001 4/12/024 85.57 555170 PUSHMATHAA CONSERVATION DISTRICT 0.44 20073107 42500 2000001 4/12/024 6,800.00 555170 GARFIELD CO CONSERVATION DISTRICT 20073110 42500 2000001 4/12/024 8,000.00 555170 GRADY CONSERVATION DISTRICT 20073111 42500 2000001 4/12/024 8,924.40 555170 CRAIG COUNTY CONSERVATION DISTRICT 20073112 42500 2000001 4/12/024 7,500.00 555170 NOWATA COUNTY CONSERVATION DISTRICT 20073136 42500 2000001 4/18/024 7,500.00 555170 MORE COUNTY CONSERVATION DISTRICT 20073136 42500 2000001 4/18/024 7,500.00 555170 PAWNEE COUNTY CONSERVATION DISTRICT 20073137 42500 2000001 4/18/024 7,500.00 555170 ROGERS COUNTY CONSERVATION DISTRICT 20073137 42500 2000001 4/18/024 6,800.00 555170 ROGERS COUNTY CONSERVATION DISTRICT 2007314 42500								
20073107 42500 2000001 4/12/024 2,900.00 555170 CONTION CONSERVATION DISTRICT 200073108 42500 2000001 4/12/024 6,800.00 555170 CONTION COUNTY CONSERVATION DISTRICT 200073110 42500 2000001 4/12/024 8,924.40 555170 CRAIG COUNTY CONSERVATION DISTRICT 20073110 42500 2000001 4/12/024 8,924.40 555170 NOWATA COUNTY CONSERVATION DISTRICT 20073113 42500 2000001 4/18/024 7,500.00 555170 NOWATA COUNTY CONSERVATION DISTRICT 20073134 42500 2000001 4/18/024 7,500.00 555170 ROGERS COUNTY CONSERVATION DISTRICT 20073137 42500 2000001 4/18/024 7,500.00 555170 ROGERS COUNTY CONSERVATION DISTRICT 20073132 42500 2000001 4/18/024 7,500.00 555170 ROGERS COUNTY CONSERVATION DISTRICT 20073132 42500 2000001 4/18/024 7,500.00 555170 ROGERS COUNTY CONSERVATION DISTRICT 20073114 425								
20073108 42500 2000001 4/12/2024 6,800.00 555170 COTTON COUNTY CONSERVATION DISTRICT 20073111 42500 2000001 4/12/2024 3,000.00 555170 GRADY CONSERVATION DISTRICT 20073112 42500 2000001 4/12/2024 2,500.00 555170 NOWATA COUNTY CONSERVATION DISTRICT 20073135 42500 2000001 4/18/2024 7,500.00 555170 NOWATA COUNTY CONSERVATION DISTRICT 20073136 42500 2000001 4/18/2024 7,500.00 555170 MORES COUNTY CONSERVATION DISTRICT 20073137 42500 2000001 4/18/2024 7,500.00 555170 ROGERS COUNTY CONSERVATION DISTRICT 20073137 42500 2000001 4/18/2024 7,500.00 555170 ROGERS COUNTY CONSERVATION DISTRICT 20073137 42500 2000001 4/18/2024 7,500.00 555170 ROSERS COUNTY CONSERVATION DISTRICT 2007313 42500 2000001 4/18/2024 7,500.00 555170 ROSERS COUNTY CONSERVATION DISTRICT 2007316 4								
D073111 42500 2000001 4/12/2024 30,000.00 555170 GRADY COUNTY CONSERVATION DIST D0073112 42500 2000001 4/12/2024 8,924.40 555170 CRAIG COUNTY CONSERVATION DISTRICT D0073113 42500 2000001 4/12/2024 6,000.00 555170 NOVATA COUNTY CONSERVATION DISTRICT D0073133 42500 2000001 4/18/2024 7,500.00 555170 ROGERS COUNTY CONSERVATION DISTRICT D0073134 42500 2000001 4/18/2024 1,560.00 555170 ROGERS COUNTY CONSERVATION DISTRICT D0073137 42500 2000001 4/18/2024 1,500.00 555170 ROGERS COUNTY CONSERVATION DISTRICT D0073137 42500 2000001 4/18/2024 7,500.00 555170 ROGERS COUNTY CONSERVATION DISTRICT D0073162 42500 2000001 4/18/2024 7,500.00 555170 ROGERS COUNTY CONSERVATION DISTRICT D0073164 42500 2000001 4/18/2024 7,500.00 555170 ROGERS COUNTY CONSERVATION DISTRICT D0073164								
D073110 42500 2000001 4/12/2024 8,924.40 555170 PITTSEURG COUNTY CONSERVATION DISTRICT D0073112 42500 2000001 4/12/2024 2,500.00 555170 NOWATA COUNTY CONSERVATION DISTRICT D0073113 42500 2000001 4/18/2024 7,500.00 555170 NOWATA COUNTY CONSERVATION DISTRICT D0073134 42500 2000001 4/18/2024 7,500.00 555170 ROGERS COUNTY CONSERVATION DISTRICT D0073134 42500 2000001 4/18/2024 7,500.00 555170 ROGERS COUNTY CONSERVATION DISTRICT D0073132 42500 2000001 4/18/2024 1,500.00 555170 ROGERS COUNTY CONSERVATION DISTRICT D0073133 42500 2000001 4/18/2024 6,800.00 555170 ROGERS COUNTY CONSERVATION DISTRICT D0073161 42500 2000001 4/18/2024 3,560.00 S55170 RUPRE WASHTAL CONSERVATION DISTRICT D0073163 42500 2000001 4/18/2024 3,560.00 S55170 RUPRE WASHTAL CONSERVATION DISTRICT D0073164	00073111							
D0073112 42500 2000001 4/12/2024 6,000.00 555170 PITTSBURG COUNTY CONSERVATION DISTRICT D0073113 42500 2000001 4/18/2024 7,500.00 555170 ROGERS COUNTY CONSERVATION DISTRICT D0073136 42500 2000001 4/18/2024 7,500.00 555170 PAVES COUNTY CONSERVATION DISTRICT D0073131 42500 2000001 4/18/2024 1,608.00 555170 ROGERS COUNTY CONSERVATION DISTRICT D0073131 42500 2000001 4/18/2024 7,500.00 555170 ROGERS COUNTY CONSERVATION DISTRICT D0073132 42500 2000001 4/18/2024 6,800.00 555170 ROGERS COUNTY CONSERVATION DISTRICT D0073137 42500 2000001 4/18/2024 7,500.00 555170 ROGERS COUNTY CONSERVATION DISTRICT D0073131 42500 2000001 4/18/2024 3,560.00 555170 ROGERS COUNTY CONSERVATION DISTRICT D0073164 42500 2000001 4/18/2024 3,550.70 ELIS COUNTY CONSERVATION DISTRICT D0073167 42500								
D0073113 42500 2000001 4/12/2024 6,000.00 555170 NOWATA COUNTY CONSERVATION DISTRICT D0073136 42500 2000001 4/18/2024 7,500.00 555170 MAYES COUNTY CONSERVATION DISTRICT D0073134 42500 2000001 4/18/2024 1,608.00 555170 PAWNEE COUNTY CONSERVATION DISTRICT D0073131 42500 2000001 4/18/2024 7,500.00 555170 ROGERS COUNTY CONSERVATION DISTRICT D0073132 42500 2000001 4/18/2024 15,000.00 555170 ROGERS COUNTY CONSERVATION DISTRICT D0073133 42500 2000001 4/18/2024 7,500.00 555170 EAST CANADIAN COUNTY CONSERVATION DISTRICT D0073151 42500 2000001 4/18/2024 7,500.00 555170 UPPER WASHITA CONSERVATION DISTRICT D0073164 42500 2000001 4/18/2024 2,6341.64 555170 GARFIELD CO CONSERVATION DISTRICT D0073164 42500 2000001 4/18/2024 5,55170 GARFIELD CO CONSERVATION DISTRICT D0073164 42500								
D0073135 42500 2000001 4/18/2024 7,500.00 555170 ROGERS COUNTY CONSERVATION DISTRICT D0073136 42500 2000001 4/18/2024 7,500.00 555170 PAWNEE COUNTY CONSERVATION DISTRICT D0073131 42500 2000001 4/18/2024 7,500.00 555170 ROGERS COUNTY CONSERVATION DISTRICT D0073131 42500 2000001 4/18/2024 7,500.00 555170 ROGERS COUNTY CONSERVATION DISTRICT D0073132 42500 2000001 4/18/2024 6,800.00 555170 EAST CANDIAN COUNTY CONSERVATION DISTRICT D0073153 42500 2000001 4/18/2024 3,660.00 555170 ELLIS COUNTY CONSERVATION DISTRICT D0073162 42500 2000001 4/18/2024 3,651.70 ELLIS COUNTY CONSERVATION DISTRICT D0073163 42500 2000001 4/18/2024 3,551.70 ELLIS COUNTY CONSERVATION DISTRICT D0073164 42500 2000001 4/18/2024 3,551.70 GARPIELD CO CONSERVATION DISTRICT D0073166 42500 2000001 4/18/2024 <td></td> <td></td> <td></td> <td></td> <td></td> <td></td> <td></td> <td></td>								
D0073136 42500 2000001 4/18/2024 7,500.00 555170 MAYES COUNTY CONSERVATION DISTRICT D0073131 42500 2000001 4/18/2024 7,500.00 555170 ROGERS COUNTY CONSERVATION DISTRICT D0073137 42500 2000001 4/18/2024 4,000.00 555170 ROGERS COUNTY CONSERVATION DISTRICT D0073132 42500 2000001 4/18/2024 6,800.00 555170 ROGERS COUNTY CONSERVATION DISTRICT D0073132 42500 2000001 4/18/2024 7,500.00 555170 UPPER WASHITA CONSERVATION DISTRICT D0073165 42500 2000001 4/18/2024 3,960.00 555170 UPPER WASHITA CONSERVATION DISTRICT D0073163 42500 2000001 4/18/2024 26,311.64 555170 GARVIN CONSERVATION DISTRICT D0073164 42500 2000001 4/18/2024 2,55170 GARVIN CONSERVATION DISTRICT D0073164 42500 2000001 4/18/2024 2,560.00 555170 GARVIN CONSERVATION DISTRICT D0073164 42500 2000001	00073135		2000001					
D0073134 42500 200001 4/18/2024 1,608.00 555170 PAWNEE COUNTY CONSERVATION DISTRICT D0073131 42500 2000001 4/18/2024 4,000.00 555170 ROGERS COUNTY CONSERVATION DISTRICT D0073132 42500 2000001 4/18/2024 15,000.00 555170 EAST CANADIAN COUNTY CONSERVATION DISTRICT D0073133 42500 2000001 4/18/2024 7,500.00 555170 UPPER WASHITA CONSERVATION DISTRICT D0073161 42500 2000001 4/18/2024 7,500.00 555170 UPPER WASHITA CONSERVATION DISTRICT D0073162 42500 2000001 4/18/2024 2,6341.64 555170 GARVIN CONSERVATION DISTRICT D0073164 42500 2000001 4/18/2024 3,7500.00 555170 GARVIN CONSERVATION DISTRICT D0073164 42500 2000001 4/18/2024 5,360.00 555170 GARVIN CONSERVATION DISTRICT D0073164 42500 2000001 4/18/2024 5,360.00 555170 GARVIN CONSERVATION DISTRICT D0073176 42500 <td>00073136</td> <td></td> <td></td> <td></td> <td></td> <td></td> <td></td> <td></td>	00073136							
D0073131 42500 200001 4/18/2024 7,500.00 555170 ROGERS COUNTY CONSERVATION DISTRICT D0073132 42500 2000001 4/18/2024 15,000.00 555170 EAST CANADIAN COUNTY CONSERVATION DISTRICT D0073133 42500 2000001 4/18/2024 15,000.00 555170 ROGERS COUNTY CONSERVATION DISTRICT D0073163 42500 2000001 4/18/2024 2,500.00 555170 UPPER WASHITA CONSERVATION DISTRICT D0073161 42500 2000001 4/18/2024 2,53170 UPPER WASHITA CONSERVATION DISTRICT D0073163 42500 2000001 4/18/2024 2,53170 PITTSBURG COUNTY CONSERVATION DISTRICT D0073164 42500 2000001 4/18/2024 6,518.40 555170 HAPPER COUNTY CONSERVATION DISTRICT D0073164 42500 2000001 4/18/2024 3,560.00 555170 HAPPER COUNTY CONSERVATION DISTRICT D0073167 42500 2000001 4/18/2024 7,500.00 555170 CUSTER COUNTY CONSERVATION DISTRICT D0073177 42500 200000	00073134		2000001			555170		PAWNEE COUNTY CONSERVATION DISTRICT
D0073137 42500 2000001 4/18/2024 4,000.00 555170 ROGERS COUNTY CONSERVATION DISTRICT D0073133 42500 2000001 4/18/2024 15,000.00 555170 EAST CANADIAN COUNTY CONSERVATION DISTRICT D0073165 42500 2000001 4/18/2024 7,500.00 555170 UPPER WASHITA CONSERVATION DISTRICT D0073162 42500 2000001 4/18/2024 3,660.00 555170 ELLIS COUNTY CONSERVATION DISTRICT D0073162 42500 2000001 4/18/2024 3,660.00 555170 GARFIELD CO CONSERVATION DISTRICT D0073164 42500 2000001 4/18/2024 6,518.40 555170 GARVIN CONSERVATION DISTRICT D0073166 42500 2000001 4/18/2024 5,5170 HAPPER COUNTY CONSERVATION DISTRICT D0073164 42500 2000001 4/18/2024 5,5170 ATOKA COUNTY CONSERVATION DISTRICT D0073166 42500 2000001 4/18/2024 7,500.00 555170 ATOKA COUNTY CONSERVATION DISTRICT D0073170 42500 2000001 <t< td=""><td>00073131</td><td>42500</td><td></td><td></td><td></td><td></td><td></td><td>ROGERS COUNTY CONSERVATION DISTRICT</td></t<>	00073131	42500						ROGERS COUNTY CONSERVATION DISTRICT
00073132 42500 2000001 4/18/2024 15,000.00 555170 EAST CANADIAN COUNTY CONSERVATION DISTRICT 00073133 42500 2000001 4/18/2024 6,800.00 555170 UPPER WASHTA CONSERVATION DISTRICT 00073161 42500 2000001 4/18/2024 3,960.00 555170 UPPER WASHTA CONSERVATION DISTRICT 00073162 42500 2000001 4/18/2024 26,341.64 555170 GARFIELD CO CONSERVATION DISTRICT 00073163 42500 2000001 4/18/2024 37,500.00 555170 GARVIN CONSERVATION DISTRICT 00073164 42500 2000001 4/18/2024 555170 GARVIN CONSERVATION DISTRICT 00073164 42500 2000001 4/18/2024 5,5170 KINFISHERVATION DISTRICT 00073164 42500 2000001 4/18/2024 5,55170 KINFISHERVATION DISTRICT 00073167 42500 2000001 4/18/2024 7,500.00 555170 KINFISHER COUNTY CONSERVATION DISTRICT 00073170 42500 2000001 4/18/2024 7,500.00	00073137				4,000.00			ROGERS COUNTY CONSERVATION DISTRICT
D0073133 42500 200001 4/18/2024 6,800.00 555170 UPPER WASHITA CONSERVATION DISTRICT D0073165 42500 2000001 4/18/2024 7,500.00 555170 UPPER WASHITA CONSERVATION DISTRICT D0073161 42500 2000001 4/18/2024 3,960.00 555170 ELLIS COUNTY CONSERVATION DISTRICT D0073163 42500 2000001 4/18/2024 14,014.40 555170 GARFIELD CO CONSERVATION DISTRICT D0073164 42500 2000001 4/18/2024 6,518.40 555170 GARFIELD CO CONSERVATION DISTRICT D0073164 42500 2000001 4/18/2024 5,360.00 555170 ATOKA COUNTY CONSERVATION DISTRICT D0073164 42500 2000001 4/18/2024 7,500.00 555170 CUSTER COUNTY CONSERVATION DISTRICT D0073172 42500 2000001 4/18/2024 7,500.00 555170 CUSTER COUNTY CONSERVATION DISTRICT D0073175 42500 2000001 4/18/2024 7,500.00 555170 CUSTER COUNTY CONSERVATION DISTRICT D0073177	00073132		2000001	· · · ·	-			EAST CANADIAN COUNTY CONSERVATION DISTR
D0073171 42500 2000001 4/18/2024 3,960.00 555170 ELLIS COUNTY CONSERVATION DISTRICT D0073162 42500 2000001 4/18/2024 26,341.64 555170 PITTSBURG COUNTY CONSERVATION DISTRICT D0073163 42500 2000001 4/18/2024 37,500.00 555170 GARFIELD CO CONSERVATION DISTRICT D0073164 42500 2000001 4/18/2024 37,500.00 555170 GARVIN CONSERVATION DISTRICT D0073167 42500 2000001 4/18/2024 5,360.00 555170 KINGFISHER COUNTY CONSERVATION DISTRICT D0073167 42500 2000001 4/18/2024 7,500.00 555170 KINGFISHER COUNTY CONSERVATION DISTRICT D0073170 42500 2000001 4/18/2024 7,500.00 555170 CUSTER COUNTY CONSERVATION DISTRICT D0073172 42500 2000001 4/18/2024 7,500.00 555170 CUSTER COUNTY CONSERVATION DISTRICT D0073173 42500 2000001 4/18/2024 7,500.00 555170 CUSTER COUNTY CONSERVATION DISTRICT D0073173 <td>00073133</td> <td>42500</td> <td>2000001</td> <td>4/18/2024</td> <td></td> <td>555170</td> <td></td> <td>ROGERS COUNTY CONSERVATION DISTRICT</td>	00073133	42500	2000001	4/18/2024		555170		ROGERS COUNTY CONSERVATION DISTRICT
20073162 42500 2000001 4/18/2024 26,341.64 555170 PITTSBURG COUNTY CONSERVATION DISTRICT 20073163 42500 2000001 4/18/2024 14,014.40 555170 GARFIELD CO CONSERVATION DISTRICT 20073164 42500 2000001 4/18/2024 37,500.00 555170 GARVIN CONSERVATION DISTRICT 20073166 42500 2000001 4/18/2024 2,400.00 555170 ATOKA COUNTY CONSERVATION DISTRICT 20073167 42500 2000001 4/18/2024 5,360.00 555170 CUSTER COUNTY CONSERVATION DISTRICT 20073169 42500 2000001 4/18/2024 7,500.00 555170 CUSTER COUNTY CONSERVATION DISTRICT 20073170 42500 2000001 4/18/2024 7,500.00 555170 CUSTER COUNTY CONSERVATION DISTRICT 20073175 42500 2000001 4/18/2024 15,000.00 555170 CUSTER COUNTY CONSERVATION DISTRICT 20073177 42500 2000001 4/18/2024 15,000.00 555170 ATOKA COUNTY CONSERVATION DISTRICT 20073174	00073165				-			UPPER WASHITA CONSERVATION DISTRICT
D0073163 42500 200001 4/18/2024 14,014.40 555170 GARFIELD CO CONSERVATION DISTRICT D0073164 42500 2000001 4/18/2024 37,500.00 555170 GARVIN CONSERVATION DISTRICT D0073166 42500 2000001 4/18/2024 6,518.40 555170 HARPER COUNTY CONSERVATION DISTRICT D0073167 42500 2000001 4/18/2024 5,360.00 555170 KINGFISHER COUNTY CONSERVATION DISTRICT D0073168 42500 2000001 4/18/2024 3,553.91 555170 CUSTER COUNTY CONSERVATION DISTRICT D0073170 42500 2000001 4/18/2024 7,500.00 555170 CUSTER COUNTY CONSERVATION DISTRICT D0073171 42500 2000001 4/18/2024 15,000.00 555170 LINCOLN COUNTY CONSERVATION DISTRICT D0073173 42500 2000001 4/18/2024 7,500.00 555170 ATOKA COUNTY CONSERVATION DISTRICT D0073174 42500 2000001 4/18/2024 7,500.00 555170 OKMULGEE COUNTY CONSERVATION DISTRICT D0073174	00073171	42500	2000001	4/18/2024	3,960.00	555170		ELLIS COUNTY CONSERVATION DISTRICT
D0073164 42500 200001 4/18/2024 37,500.00 555170 GARVIN CONSERVATION DISTRICT D0073166 42500 2000001 4/18/2024 6,518.40 555170 ATOKA COUNTY CONSERVATION DISTRICT D0073167 42500 2000001 4/18/2024 2,400.00 555170 ATOKA COUNTY CONSERVATION DISTRICT D0073168 42500 2000001 4/18/2024 5,360.00 555170 CUSTER COUNTY CONSERVATION DISTRICT D0073167 42500 2000001 4/18/2024 7,500.00 555170 CUSTER COUNTY CONSERVATION DISTRICT D0073172 42500 2000001 4/18/2024 7,500.00 555170 LINCOLN COUNTY CONSERVATION DISTRICT D0073175 42500 2000001 4/18/2024 15,000.00 555170 ARBUCKLE CONSERVATION DISTRICT D0073174 42500 2000001 4/18/2024 7,500.00 555170 ATOKA COUNTY CONSERVATION DISTRICT D0073174 42500 2000001 4/18/2024 7,500.00 555170 ATOKA COUNTY CONSERVATION DISTRICT D0073174 4250	00073162	42500	2000001	4/18/2024	26,341.64	555170		PITTSBURG COUNTY CONSERVATION DISTRICT
D0073166 42500 200001 4/18/2024 6,518.40 555170 HARPER COUNTY CONSERVATION DISTRICT D0073167 42500 2000001 4/18/2024 2,400.00 555170 ATOKA COUNTY CONSERVATION DISTRICT D0073168 42500 2000001 4/18/2024 3,53.91 555170 CUSTER COUNTY CONSERVATION DISTRICT D0073169 42500 2000001 4/18/2024 3,553.91 555170 CUSTER COUNTY CONSERVATION DISTRICT D0073170 42500 2000001 4/18/2024 7,500.00 555170 LINCOLN COUNTY CONSERVATION DISTRICT D0073175 42500 2000001 4/18/2024 15,000.00 555170 ARBUCKLE CONSERVATION DISTRICT D0073174 42500 2000001 4/18/2024 15,000.00 555170 ATOKA COUNTY CONSERVATION DISTRICT D0073174 42500 2000001 4/18/2024 7,500.00 555170 ATOKA COUNTY CONSERVATION DISTRICT D0073174 42500 2000001 4/18/2024 7,500.00 555170 LOGAN COUNTY CONSERVATION DISTRICT D0073174 <t< td=""><td>00073163</td><td>42500</td><td>2000001</td><td>4/18/2024</td><td>14,014.40</td><td>555170</td><td></td><td>GARFIELD CO CONSERVATION DISTRICT</td></t<>	00073163	42500	2000001	4/18/2024	14,014.40	555170		GARFIELD CO CONSERVATION DISTRICT
D0073167 42500 200001 4/18/2024 2,400.00 555170 ATOKA COUNTY CONSERVATION DISTRICT D0073168 42500 2000001 4/18/2024 5,360.00 555170 KINGFISHER COUNTY CONSERVATION DISTRICT D0073169 42500 2000001 4/18/2024 3,553.91 555170 CUSTER COUNTY CONSERVATION DISTRICT D0073170 42500 2000001 4/18/2024 7,500.00 555170 CUSTER COUNTY CONSERVATION DISTRICT D0073172 42500 2000001 4/18/2024 7,500.00 555170 LINCOLN COUNTY CONSERVATION DISTRICT D0073175 42500 2000001 4/18/2024 15,000.00 555170 ATOKA COUNTY CONSERVATION DISTRICT D0073173 42500 2000001 4/18/2024 7,500.00 555170 ATOKA COUNTY CONSERVATION DISTRICT D0073174 42500 2000001 4/18/2024 7,500.00 555170 OKMULGEE COUNTY CONSERVATION DISTRICT D0073174 42500 2000001 4/18/2024 7,500.00 555170 LOGAN COUNTY CONSERVATION DISTRICT D0073180	00073164	42500	2000001	4/18/2024	37,500.00	555170		GARVIN CONSERVATION DISTRICT
D0073168 42500 200001 4/18/2024 5,360.00 555170 KINGFISHER COUNTY CONSERVATION DISTRICT D0073169 42500 2000001 4/18/2024 3,553.91 555170 CUSTER COUNTY CONSERVATION DISTRICT D0073170 42500 2000001 4/18/2024 7,500.00 555170 CUSTER COUNTY CONSERVATION DISTRICT D0073172 42500 2000001 4/18/2024 7,500.00 555170 LINCOLN COUNTY CONSERVATION DISTRICT D0073175 42500 2000001 4/18/2024 15,000.00 555170 ARBUCKLE CONSERVATION DISTRICT D0073174 42500 2000001 4/18/2024 15,000.00 555170 OKMULGEE COUNTY CONSERVATION DISTRICT D0073173 42500 2000001 4/18/2024 7,500.00 555170 WODDS COUNTY CONSERVATION DISTRICT D0073174 42500 2000001 4/18/2024 7,500.00 555170 LINGAN COUNTY CONSERVATION DISTRICT D0073174 42500 2000001 4/18/2024 7,500.00 555170 LOGAN COUNTY CONSERVATION DISTRICT D0073180	00073166	42500	2000001	4/18/2024	6,518.40	555170		HARPER COUNTY CONSERVATION DISTRICT
00073169 42500 200001 4/18/2024 3,553.91 555170 CUSTER COUNTY CONSERVATION DISTRICT 00073170 42500 2000001 4/18/2024 7,500.00 555170 CUSTER COUNTY CONSERVATION DISTRICT 00073172 42500 2000001 4/18/2024 7,500.00 555170 LINCOLN COUNTY CONSERVATION DISTRICT 00073175 42500 2000001 4/18/2024 15,000.00 555170 ARBUCKLE CONSERVATION DISTRICT 00073177 42500 2000001 4/18/2024 15,000.00 555170 ATOKA COUNTY CONSERVATION DISTRICT 00073179 42500 2000001 4/18/2024 7,500.00 555170 OKMULGEE COUNTY CONSERVATION DISTRICT 00073173 42500 2000001 4/18/2024 7,500.00 555170 WOODS COUNTY CONSERVATION DISTRICT 00073174 42500 2000001 4/18/2024 7,500.00 555170 LIGGAN COUNTY CONSERVATION DISTRICT 00073181 42500 2000001 4/18/2024 9,975.40 555170 TEXAS COUNTY CONSERVATION DISTRICT 00073244	00073167	42500	2000001	4/18/2024	2,400.00	555170		ATOKA COUNTY CONSERVATION DISTRICT
D0073170 42500 200001 4/18/2024 7,500.00 555170 CUSTER COUNTY CONSERVATION DISTRICT D0073172 42500 2000001 4/18/2024 7,500.00 555170 LINCOLN COUNTY CONSERVATION DISTRICT D0073175 42500 2000001 4/18/2024 15,000.00 555170 ARBUCKLE CONSERVATION DISTRICT D0073177 42500 2000001 4/18/2024 6,000.00 555170 ATOKA COUNTY CONSERVATION DISTRICT D0073179 42500 2000001 4/18/2024 7,500.00 555170 OKMULGEE COUNTY CONSERVATION DISTRICT D0073173 42500 2000001 4/18/2024 7,500.00 555170 WOODS COUNTY CONSERVATION DISTRICT D0073174 42500 2000001 4/18/2024 7,500.00 555170 LOGAN COUNTY CONSERVATION DISTRICT D0073176 42500 2000001 4/18/2024 7,500.00 555170 ATOKA COUNTY CONSERVATION DISTRICT D0073181 42500 2000001 4/18/2024 9,975.40 555170 WOODWARD COUNTY CONSERVATION DISTRICT D0073243	00073168	42500	2000001	4/18/2024	5,360.00	555170		KINGFISHER COUNTY CONSERVATION DISTRICT
20073172425002000014/18/20247,500.00555170LINCOLN COUNTY CONSERVATION DISTRICT20073175425002000014/18/202415,000.00555170ARBUCKLE CONSERVATION DISTRICT20073177425002000014/18/20246,000.00555170ATOKA COUNTY CONSERVATION DISTRICT20073179425002000014/18/202415,000.00555170OKMULGEE COUNTY CONSERVATION DISTRICT20073173425002000014/18/20247,500.00555170WOODS COUNTY CONSERVATION DISTRICT20073174425002000014/18/20247,500.00555170LOGAN COUNTY CONSERVATION DISTRICT20073176425002000014/18/20247,500.00555170ATOKA COUNTY CONSERVATION DISTRICT20073180425002000014/18/202410,506.94555170TEXAS COUNTY CONSERVATION DISTRICT20073181425002000014/18/20249,975.40555170WOODWARD COUNTY CONSERVATION DISTRICT20073243425002000014/23/20246,400.00555170LITTLE RIVER CONSERVATION DISTRICT20073244425002000014/23/20247,500.00555170PAYNE COUNTY CONSERVATION DISTRICT20073244425002000014/24/202411,568.00555170BEAVER COUNTY CONSERVATION DISTRICT20073286425002000014/24/202427,030.02555170SOUTH CADDO CONSERVATION DISTRICT20073286425002000014/24/20246,020.00555170N	00073169	42500	2000001	4/18/2024	3,553.91	555170		CUSTER COUNTY CONSERVATION DISTRICT
20073175 42500 200001 4/18/2024 15,000.00 555170 ARBUCKLE CONSERVATION DISTRICT 20073177 42500 2000001 4/18/2024 6,000.00 555170 ATOKA COUNTY CONSERVATION DISTRICT 20073179 42500 2000001 4/18/2024 15,000.00 555170 OKMULGEE COUNTY CONSERVATION DISTRICT 20073173 42500 2000001 4/18/2024 7,500.00 555170 WOODS COUNTY CONSERVATION DISTRICT 20073174 42500 2000001 4/18/2024 7,500.00 555170 LOGAN COUNTY CONSERVATION DISTRICT 20073176 42500 2000001 4/18/2024 7,500.00 555170 LOGAN COUNTY CONSERVATION DISTRICT 20073180 42500 2000001 4/18/2024 10,506.94 555170 TEXAS COUNTY CONSERVATION DISTRICT 20073243 42500 2000001 4/18/2024 9,975.40 555170 WOODWARD COUNTY CONSERVATION DISTRICT 20073243 42500 2000001 4/23/2024 15,000.00 555170 LITTLE RIVER CONSERVATION DISTRICT 20073244	00073170	42500	2000001	4/18/2024	7,500.00	555170		CUSTER COUNTY CONSERVATION DISTRICT
20073177425002000014/18/20246,000.00555170ATOKA COUNTY CONSERVATION DISTRICT20073179425002000014/18/202415,000.00555170OKMULGEE COUNTY CONSERVATION DISTRICT20073173425002000014/18/20247,500.00555170WOODS COUNTY CONSERVATION DISTRICT20073174425002000014/18/20247,500.00555170LOGAN COUNTY CONSERVATION DISTRICT20073176425002000014/18/20247,500.00555170ATOKA COUNTY CONSERVATION DISTRICT20073180425002000014/18/20247,500.00555170ATOKA COUNTY CONSERVATION DISTRICT20073181425002000014/18/20249,975.40555170WOODWARD COUNTY CONSERVATION DISTRICT20073243425002000014/23/20246,400.00555170LITTLE RIVER CONSERVATION DISTRICT20073244425002000014/23/202415,000.00555170PAYNE COUNTY CONSERVATION DISTRICT20073245425002000014/23/20247,500.00555170PAYNE COUNTY CONSERVATION DISTRICT20073284425002000014/24/202411,568.00555170BEAVER COUNTY CONSERVATION DISTRICT20073286425002000014/24/202427,030.02555170SOUTH CADDO CONS DISTRICT20073288425002000014/24/20246,020.00555170NORTH CADDO CONSERVATION DISTRICT20073283425002000014/24/20243,477.26555170NORTH CAD	00073172	42500	2000001	4/18/2024	7,500.00	555170		LINCOLN COUNTY CONSERVATION DISTRICT
D0073179425002000014/18/202415,000.00555170OKMULGEE COUNTY CONSERVATION DISTRICTD00731734250020000014/18/20247,500.00555170WOODS COUNTY CONSERVATION DISTRICTD00731744250020000014/18/20247,500.00555170LOGAN COUNTY CONSERVATION DISTRICTD00731764250020000014/18/20247,500.00555170ATOKA COUNTY CONSERVATION DISTRICTD00731804250020000014/18/202410,506.94555170TEXAS COUNTY CONSERVATION DISTRICTD00731814250020000014/18/20249,975.40555170WOODWARD COUNTY CONSERVATION DISTRICTD00732434250020000014/23/20246,400.00555170LITTLE RIVER CONSERVATION DISTRICTD00732444250020000014/23/202415,000.00555170PAYNE COUNTY CONSERVATION DISTRICTD00732454250020000014/23/20247,500.00555170HASKELL COUNTY CONSERVATION DISTRICTD00732444250020000014/24/20247,500.00555170PAYNE COUNTY CONSERVATION DISTRICTD00732454250020000014/24/202411,568.00555170BEAVER COUNTY CONSERVATION DISTRICTD00732864250020000014/24/202427,030.02555170SOUTH CADDO CONSERVATION DISTRICTD00732884250020000014/24/20246,020.00555170NORTH CADDO CONSERVATION DISTRICTD00732834250020000014/24/20243,477.26	00073175	42500	2000001	4/18/2024	15,000.00	555170		ARBUCKLE CONSERVATION DISTRICT
200731734250020000014/18/20247,500.00555170WOODS COUNTY CONSERVATION DISTRICT200731744250020000014/18/20247,500.00555170LOGAN COUNTY CONSERVATION DISTRICT200731764250020000014/18/20247,500.00555170ATOKA COUNTY CONSERVATION DISTRICT200731804250020000014/18/202410,506.94555170TEXAS COUNTY CONSERVATION DISTRICT200731814250020000014/18/20249,975.40555170WOODWARD COUNTY CONSERVATION DISTRICT200732434250020000014/23/20246,400.00555170LITTLE RIVER CONSERVATION DISTRICT200732444250020000014/23/202415,000.00555170PAYNE COUNTY CONSERVATION DISTRICT200732454250020000014/23/20247,500.00555170HASKELL COUNTY CONSERVATION DISTRICT200732844250020000014/24/202411,568.00555170HASKELL COUNTY CONSERVATION DISTRICT200732864250020000014/24/202427,030.02555170BEAVER COUNTY CONSERVATION DISTRICT200732884250020000014/24/20246,020.00555170NORTH CADDO CONSERVATION DISTRICT200732834250020000014/24/20246,020.00555170NORTH CADDO CONSERVATION DISTRICT200732834250020000014/24/20246,020.00555170NORTH CADDO CONSERVATION DISTRICT200732834250020000014/24/20243,477.2655	00073177	42500	2000001	4/18/2024	6,000.00	555170		ATOKA COUNTY CONSERVATION DISTRICT
D00731744250020000014/18/20247,500.00555170LOGAN COUNTY CONSERVATION DISTRICTD00731764250020000014/18/20247,500.00555170ATOKA COUNTY CONSERVATION DISTRICTD00731804250020000014/18/202410,506.94555170TEXAS COUNTY CONSERVATION DISTRICTD00731814250020000014/18/20249,975.40555170WOODWARD COUNTY CONSERVATION DISTRICTD00732434250020000014/23/20246,400.00555170LITTLE RIVER CONSERVATION DISTRICTD00732444250020000014/23/202415,000.00555170PAYNE COUNTY CONSERVATION DISTRICTD00732454250020000014/23/20247,500.00555170HASKELL COUNTY CONSERVATION DISTRICTD00732844250020000014/24/202411,568.00555170BEAVER COUNTY CONSERVATION DISTRICTD00732864250020000014/24/202427,030.02555170SOUTH CADDO CONS DISTRICTD00732884250020000014/24/20246,020.00555170NORTH CADDO CONSERVATION DISTRICTD00732834250020000014/24/20243,477.26555170NORTH CADDO CONSERVATION DISTRICT	00073179	42500	2000001	4/18/2024	15,000.00	555170		OKMULGEE COUNTY CONSERVATION DISTRICT
20073176 42500 200001 4/18/2024 7,500.00 555170 ATOKA COUNTY CONSERVATION DISTRICT 20073180 42500 2000001 4/18/2024 10,506.94 555170 TEXAS COUNTY CONSERVATION DISTRICT 20073181 42500 2000001 4/18/2024 9,975.40 555170 WOODWARD COUNTY CONSERVATION DISTRICT 20073243 42500 2000001 4/23/2024 6,400.00 555170 LITTLE RIVER CONSERVATION DISTRICT 20073244 42500 2000001 4/23/2024 15,000.00 555170 PAYNE COUNTY CONSERVATION DISTRICT 20073245 42500 2000001 4/23/2024 7,500.00 555170 HASKELL COUNTY CONSERVATION DISTRICT 20073245 42500 2000001 4/23/2024 7,500.00 555170 HASKELL COUNTY CONSERVATION DISTRICT 20073284 42500 2000001 4/24/2024 11,568.00 555170 BEAVER COUNTY CONSERVATION DISTRICT 20073286 42500 2000001 4/24/2024 27,030.02 555170 SOUTH CADDO CONS DISTRICT 20073288 <	00073173	42500	2000001	4/18/2024	7,500.00	555170		WOODS COUNTY CONSERVATION DISTRICT
00073180 42500 2000001 4/18/2024 10,506.94 555170 TEXAS COUNTY CONSERVATION DISTRICT 00073181 42500 2000001 4/18/2024 9,975.40 555170 WOODWARD COUNTY CONSERVATION DISTRICT 00073243 42500 2000001 4/23/2024 6,400.00 555170 LITTLE RIVER CONSERVATION DISTRICT 00073244 42500 2000001 4/23/2024 15,000.00 555170 PAYNE COUNTY CONSERVATION DISTRICT 00073245 42500 2000001 4/23/2024 7,500.00 555170 HASKELL COUNTY CONSERVATION DISTRICT 00073245 42500 2000001 4/24/2024 15,68.00 555170 HASKELL COUNTY CONSERVATION DISTRICT 00073284 42500 2000001 4/24/2024 11,568.00 555170 BEAVER COUNTY CONSERVATION DISTRICT 00073286 42500 2000001 4/24/2024 27,030.02 555170 SOUTH CADDO CONS DISTRICT 00073288 42500 2000001 4/24/2024 6,020.00 555170 NORTH CADDO CONSERVATION DISTRICT 00073283 <	00073174	42500	2000001	4/18/2024	7,500.00	555170		LOGAN COUNTY CONSERVATION DISTRICT
000731814250020000014/18/20249,975.40555170WOODWARD COUNTY CONSERVATION DISTRICT000732434250020000014/23/20246,400.00555170LITTLE RIVER CONSERVATION DISTRICT000732444250020000014/23/202415,000.00555170PAYNE COUNTY CONSERVATION DISTRICT000732454250020000014/23/20247,500.00555170HASKELL COUNTY CONSERVATION DISTRICT000732844250020000014/24/202411,568.00555170BEAVER COUNTY CONSERVATION DISTRICT000732864250020000014/24/202427,030.02555170SOUTH CADDO CONS DISTRICT000732884250020000014/24/20246,020.00555170NORTH CADDO CONSERVATION DISTRICT000732834250020000014/24/20243,477.26555170KONAWA CONSERVATION DISTRICT	00073176	42500	2000001	4/18/2024	7,500.00	555170		ATOKA COUNTY CONSERVATION DISTRICT
00073243 42500 2000001 4/23/2024 6,400.00 555170 LITTLE RIVER CONSERVATION DISTRICT 00073244 42500 2000001 4/23/2024 15,000.00 555170 PAYNE COUNTY CONSERVATION DISTRICT 00073245 42500 2000001 4/23/2024 7,500.00 555170 HASKELL COUNTY CONSERVATION DISTRICT 00073284 42500 2000001 4/24/2024 11,568.00 555170 BEAVER COUNTY CONSERVATION DISTRICT 00073286 42500 2000001 4/24/2024 27,030.02 555170 BEAVER COUNTY CONSERVATION DISTRICT 00073288 42500 2000001 4/24/2024 27,030.02 555170 SOUTH CADDO CONS DISTRICT 00073288 42500 2000001 4/24/2024 6,020.00 555170 NORTH CADDO CONSERVATION DISTRICT 00073283 42500 2000001 4/24/2024 3,477.26 555170 NORTH CADDO CONSERVATION DISTRICT	00073180	42500	2000001	4/18/2024	10,506.94	555170		TEXAS COUNTY CONSERVATION DISTRICT
D0073244 42500 2000001 4/23/2024 15,000.00 555170 PAYNE COUNTY CONSERVATION DISTRICT D0073245 42500 2000001 4/23/2024 7,500.00 555170 HASKELL COUNTY CONSERVATION DISTRICT D0073284 42500 2000001 4/24/2024 11,568.00 555170 BEAVER COUNTY CONSERVATION DISTRICT D0073286 42500 2000001 4/24/2024 27,030.02 555170 SOUTH CADDO CONS DISTRICT D0073288 42500 2000001 4/24/2024 6,020.00 555170 NORTH CADDO CONSERVATION DISTRICT D0073283 42500 2000001 4/24/2024 3,477.26 555170 NORTH CADDO CONSERVATION DISTRICT D0073283 42500 2000001 4/24/2024 3,477.26 555170 NORTH CADDO CONSERVATION DISTRICT	00073181	42500	2000001	4/18/2024	9,975.40	555170		WOODWARD COUNTY CONSERVATION DISTRICT
00073245 42500 2000001 4/23/2024 7,500.00 555170 HASKELL COUNTY CONSERVATION DISTRICT 00073284 42500 2000001 4/24/2024 11,568.00 555170 BEAVER COUNTY CONSERVATION DISTRICT 00073286 42500 2000001 4/24/2024 27,030.02 555170 SOUTH CADDO CONS DISTRICT 00073288 42500 2000001 4/24/2024 6,020.00 555170 NORTH CADDO CONSERVATION DISTRICT 00073283 42500 2000001 4/24/2024 3,477.26 555170 KONAWA CONSERVATION DISTRICT	00073243	42500	2000001	4/23/2024	6,400.00	555170		LITTLE RIVER CONSERVATION DISTRICT
D0073284 42500 2000001 4/24/2024 11,568.00 555170 BEAVER COUNTY CONSERVATION DISTRICT D0073286 42500 2000001 4/24/2024 27,030.02 555170 SOUTH CADDO CONS DISTRICT D0073288 42500 2000001 4/24/2024 6,020.00 555170 NORTH CADDO CONS DISTRICT D0073283 42500 2000001 4/24/2024 3,477.26 555170 NORTH CADDO CONSERVATION DISTRICT D0073283 42500 2000001 4/24/2024 3,477.26 555170 KONAWA CONSERVATION DISTRICT	00073244	42500	2000001	4/23/2024	15,000.00	555170		PAYNE COUNTY CONSERVATION DISTRICT
D0073284 42500 2000001 4/24/2024 11,568.00 555170 BEAVER COUNTY CONSERVATION DISTRICT D0073286 42500 2000001 4/24/2024 27,030.02 555170 SOUTH CADDO CONS DISTRICT D0073288 42500 2000001 4/24/2024 6,020.00 555170 NORTH CADDO CONS DISTRICT D0073283 42500 2000001 4/24/2024 3,477.26 555170 NORTH CADDO CONSERVATION DISTRICT D0073283 42500 2000001 4/24/2024 3,477.26 555170 KONAWA CONSERVATION DISTRICT	00073245	42500	2000001	4/23/2024	7,500.00	555170		HASKELL COUNTY CONSERVATION DISTRICT
D0073288 42500 2000001 4/24/2024 6,020.00 555170 NORTH CADDO CONSERVATION DISTRICT D0073283 42500 2000001 4/24/2024 3,477.26 555170 KONAWA CONSERVATION DISTRICT	00073284	42500	2000001	4/24/2024	11,568.00	555170		
00073283 42500 2000001 4/24/2024 3,477.26 555170 KONAWA CONSERVATION DISTRICT	00073286	42500	2000001	4/24/2024	27,030.02	555170		SOUTH CADDO CONS DISTRICT
	00073288	42500	2000001	4/24/2024	6,020.00	555170		NORTH CADDO CONSERVATION DISTRICT
0073285 42500 200001 4/24/2024 7,500.00 555170 CUSTER COUNTY CONSERVATION DISTRICT	00073283	42500	2000001	4/24/2024	3,477.26	555170		KONAWA CONSERVATION DISTRICT
	00073285	42500	2000001	4/24/2024	7,500.00	555170		CUSTER COUNTY CONSERVATION DISTRICT

Voucher	Fund	Department	Date	Amount	Account	Sub	Vendor Name
00073290	42500	2000001	4/24/2024	9,779.00	555170		NORTH CADDO CONSERVATION DISTRICT
00073287	42500	2000001	4/24/2024	7,500.00	555170		COMANCHE COUNTY CONSERVATION DISTRICT
00073289	42500	2000001	4/24/2024	6,224.40	555170		NORTH CADDO CONSERVATION DISTRICT
				769,813.91 I	Emergency Dr	ought R	Relief Cost Share
District Servi	ces						
00072834	19401	3000001	3/25/2024	592.00	555170	90	CANEY VALLEY CONSERVATION DISTRICT
00072840	40000	3000001	3/25/2024	3,357.57	555170	08	CHEROKEE COUNTY CONSERVATION DISTRICT
00072835	19401	3000001	3/25/2024	888.00	555170	90	MAJOR COUNTY CONSERVATION DISTRICT
00072836	19401	3000001	3/25/2024	296.00	555170	90	HASKELL COUNTY CONSERVATION DISTRICT
00072837	19401	3000001	3/25/2024	312.00	555170	90	KINGFISHER COUNTY CONSERVATION DISTRICT
00072838	19401	3000001	3/25/2024	3,069.45	555170	05	COTTON COUNTY CONSERVATION DISTRICT
00072839	19401	3000001	3/25/2024	3,591.47	555170	05	LOGAN COUNTY CONSERVATION DISTRICT
00072839	19401	3000001	3/25/2024	44.22	555170	69	LOGAN COUNTY CONSERVATION DISTRICT
00072839	19401	3000001	3/25/2024	270.68	555170	69	LOGAN COUNTY CONSERVATION DISTRICT
00072839	19401	3000001	3/25/2024	312.00	555170	74	LOGAN COUNTY CONSERVATION DISTRICT
00072840	19401	3000001	3/25/2024	223.78	555170	69	CHEROKEE COUNTY CONSERVATION DISTRICT
00072840	19401	3000001	3/25/2024	223.78	555170	69	CHEROKEE COUNTY CONSERVATION DISTRICT
00072840	19401	3000001	3/25/2024	52.17	555170	71	CHEROKEE COUNTY CONSERVATION DISTRICT
00072840	19401	3000001	3/25/2024	132.00	555170	72	CHEROKEE COUNTY CONSERVATION DISTRICT
00072840	19401	3000001	3/25/2024	592.00	555170	74	CHEROKEE COUNTY CONSERVATION DISTRICT
00072842	19401	3000001	3/25/2024	296.00	555170	90	TEXAS COUNTY CONSERVATION DISTRICT
00072844	19401	3000001	3/25/2024	829.00	555170	90	CREEK COUNTY CONSERVATION DISTRICT
00072845	19401	3000001	3/25/2024	296.00	555170	90	TALIHINA CONSERVATION DISTRICT
00072841	19401	3000001	3/25/2024	1,480.00	555170		ROGERS COUNTY CONSERVATION DISTRICT
00072843	19401	3000001	3/25/2024	1,776.00	555170	90	DEER CREEK CONSERVATION DISTRICT
00072849	19401	3000001	3/25/2024	296.00	555170	90	LOVE COUNTY CONSERVATION DISTRICT
00072855	19401	3000001	3/25/2024	470.00	555170	90	COMANCHE COUNTY CONSERVATION DISTRICT
00072846	19401	3000001	3/25/2024	592.00	555170	90	LITTLE RIVER CONSERVATION DISTRICT
00072854	19401	3000001	3/25/2024	1,184.00	555170	90	NOWATA COUNTY CONSERVATION DISTRICT
00072856	19401	3000001	3/25/2024	151.00	555170	90	SEMINOLE COUNTY CONSERVATION DISTRICT
00072857	19401	3000001	3/25/2024	296.00	555170	90	OKFUSKEE COUNTY CONSERVATION DISTRICT
00072858	19401	3000001	3/25/2024	592.00	555170	90	UPPER WASHITA CONSERVATION DISTRICT
00072860	19401	3000001	3/25/2024	875.24	555170		ELLIS COUNTY CONSERVATION DISTRICT
00072869	19401	3000001	3/25/2024	1,640.00	555170	74	CRAIG COUNTY CONSERVATION DISTRICT
00072859	19401	3000001	3/25/2024	296.00	555170	90	ELLIS COUNTY CONSERVATION DISTRICT
00072866	19401	3000001	3/25/2024	567.62	555170	99	NORTH CADDO CONSERVATION DISTRICT
00072873	19401	3000001	3/25/2024	3,052.81	555170	05	LEFLORE COUNTY CONSERVATION DISTRICT
00072873	19401	3000001	3/25/2024	3,183.68	555170	07	LEFLORE COUNTY CONSERVATION DISTRICT
00072873	19401	3000001	3/25/2024	5,646.71	555170	01	LEFLORE COUNTY CONSERVATION DISTRICT
00072873	19401	3000001	3/25/2024	3,939.36	555170	03	LEFLORE COUNTY CONSERVATION DISTRICT
00072878	19401	3000001	3/25/2024	78.25	555170	20	KAY COUNTY CONSERVATION DISTRICT
00072877	19401	3000001	3/25/2024	3,361.58	555170	05	SEQUOYAH COUNTY CONSERVATION DISTRICT
00072877	19401	3000001	3/25/2024	488.61	555170	12	SEQUOYAH COUNTY CONSERVATION DISTRICT
00072877	19401	3000001	3/25/2024	100.50	555170	69	SEQUOYAH COUNTY CONSERVATION DISTRICT
00072878	19401	3000001	3/25/2024	3,593.87	555170	07	KAY COUNTY CONSERVATION DISTRICT
00072878	19401	3000001	3/25/2024	3,219.77	555170	05	KAY COUNTY CONSERVATION DISTRICT
00072878	19401	3000001	3/25/2024	222.49	555170	30	KAY COUNTY CONSERVATION DISTRICT
00072878	19401	3000001	3/25/2024	96.19	555170	71	KAY COUNTY CONSERVATION DISTRICT
00072878	19401	3000001	3/25/2024	94.50	555170	81	KAY COUNTY CONSERVATION DISTRICT
00072878	19401	3000001	3/25/2024	269.13	555170	95	KAY COUNTY CONSERVATION DISTRICT
00072881	19401	3000001	3/25/2024	450.00	555170	63	WAGONER COUNTY CONSERVATION DIST NO 22
00072881	19401	3000001	3/25/2024	258.00	555170	68	WAGONER COUNTY CONSERVATION DIST NO 22
00072881	19401	3000001	3/25/2024	105.86	555170	69	WAGONER COUNTY CONSERVATION DIST NO 22

Voucher	Fund	Department	Date	Amount	Account	Sub	Vendor Name
00072882	19401	3000001	3/25/2024	500.00	555170	63	NOWATA COUNTY CONSERVATION DISTRICT
00072883	19401	300001	3/25/2024	3,217.59	555170	05	WOODWARD COUNTY CONSERVATION DISTRICT
00072879	19401	300001	3/25/2024	408.48	555170	28	TEXAS COUNTY CONSERVATION DISTRICT
00072879	19401	3000001	3/25/2024	615.36	555170	80	TEXAS COUNTY CONSERVATION DISTRICT
00072879	19401	3000001	3/25/2024	1,080.41	555170	81	TEXAS COUNTY CONSERVATION DISTRICT
00072879	19401	3000001	3/25/2024	3,070.82	555170	05	TEXAS COUNTY CONSERVATION DISTRICT
00072879	40000	3000001	3/25/2024	3,480.53	555170	08	TEXAS COUNTY CONSERVATION DISTRICT
00072880	19401	3000001	3/25/2024	707.96	555170		WAGONER COUNTY CONSERVATION DIST NO 22
00072881	19401	3000001	3/25/2024	114.92	555170	71	WAGONER COUNTY CONSERVATION DIST NO 22
00072881	19401	3000001	3/25/2024	5,804.38	555170	01	WAGONER COUNTY CONSERVATION DIST NO 22
00072881	19401	3000001	3/25/2024	3,072.16	555170	05	WAGONER COUNTY CONSERVATION DIST NO 22
00072882	19401	3000001	3/25/2024	952.00	555170	68	NOWATA COUNTY CONSERVATION DISTRICT
00072882	19401	3000001	3/25/2024	1.71	555170	71	NOWATA COUNTY CONSERVATION DISTRICT
00072883	19401	3000001	3/25/2024	1,372.54	555170	12	WOODWARD COUNTY CONSERVATION DISTRICT
00072884	19401	3000001	4/12/2024	894.00	555170	90	EAST CANADIAN COUNTY CONSERVATION DISTR
00072886	19401	3000001	3/25/2024	60.00	555170	60	TILLMAN COUNTY CONSERVATION DISTRICT
00072886	19401	3000001	3/25/2024	245.00	555170	62	TILLMAN COUNTY CONSERVATION DISTRICT
00072886	19401	3000001	3/25/2024	425.00	555170	63	TILLMAN COUNTY CONSERVATION DISTRICT
00072886	19401	3000001	3/25/2024	329.28	555170	71	TILLMAN COUNTY CONSERVATION DISTRICT
00072887	19401	3000001	3/25/2024	3,477.51	555170	07	SHAWNEE CONSERVATION DISTRICT
00072887	19401	3000001	3/25/2024	1,215.91	555170	02	SHAWNEE CONSERVATION DISTRICT
00072888	19401	3000001	3/25/2024	3,196.06	555170	05	GARVIN CONSERVATION DISTRICT
00072883	19401	3000001	3/25/2024	3,627.31	555170	09	WOODWARD COUNTY CONSERVATION DISTRICT
00072888	19401	3000001	3/25/2024	1,173.00	555170	84	GARVIN CONSERVATION DISTRICT
00072888	19401	3000001	3/25/2024	3,621.91	555170	06	GARVIN CONSERVATION DISTRICT
00072885	19401	3000001	3/25/2024	3,720.83	555170	05	CUSTER COUNTY CONSERVATION DISTRICT
00072885	19401	3000001	3/25/2024	3,474.07	555170	07	CUSTER COUNTY CONSERVATION DISTRICT
00072886	19401	3000001	3/25/2024	34.83	555170	72	TILLMAN COUNTY CONSERVATION DISTRICT
00072886	19401	3000001	3/25/2024	86.72	555170	79	TILLMAN COUNTY CONSERVATION DISTRICT
00072899	19401	3000001	3/25/2024	3,627.31	555170	06	HUGHES COUNTY CONSERVATION DIST
00072897	19401	3000001	3/25/2024	1,537.92	555170	03	HASKELL COUNTY CONSERVATION DISTRICT
00072897	19401	3000001	3/25/2024	238.00	555170	68	HASKELL COUNTY CONSERVATION DISTRICT
00072897	19401	3000001	3/25/2024	3,378.39	555170	05	HASKELL COUNTY CONSERVATION DISTRICT
00072897	40000	3000001	3/25/2024	2,648.42	555170	03	HASKELL COUNTY CONSERVATION DISTRICT
00072898	19401	3000001	3/25/2024	3,376.95	555170	05	GRANT COUNTY CONSERVATION DISTRICT
00072898	19401	3000001	3/25/2024	1,345.63	555170	94	GRANT COUNTY CONSERVATION DISTRICT
00072898	19401	3000001	3/25/2024	3,350.55	555170	07	GRANT COUNTY CONSERVATION DISTRICT
00072898	19401	3000001	3/25/2024	1,614.75	555170	94	GRANT COUNTY CONSERVATION DISTRICT
00072899	19401	3000001	3/25/2024	100.00	555170	63	HUGHES COUNTY CONSERVATION DIST
00072899	19401	3000001	3/25/2024	87.75	555170	71	HUGHES COUNTY CONSERVATION DIST
00072899	19401	3000001	3/25/2024	65.47	555170	80	HUGHES COUNTY CONSERVATION DIST
00072899	19401	3000001	3/25/2024	180.16	555170	80 81	
	19401 19401	3000001				81	HUGHES COUNTY CONSERVATION DIST
00072899			3/25/2024	26.14	555170 555170		HUGHES COUNTY CONSERVATION DIST
00072899	19401	3000001	3/25/2024	311.98	555170	90 05	HUGHES COUNTY CONSERVATION DIST
00072899	19401	3000001	3/25/2024	3,185.32	555170	05	HUGHES COUNTY CONSERVATION DIST
00072900	19401	3000001	3/26/2024	206.00	555170	74	CLEVELAND COUNTY CONSERVATION DISTRICT
00072900	19401	3000001	3/26/2024	4,078.18	555170	05	CLEVELAND COUNTY CONSERVATION DISTRICT
00072900	19401	3000001	3/26/2024	500.00	555170	65	CLEVELAND COUNTY CONSERVATION DISTRICT
00072900	19401	300001	3/26/2024	30.00	555170	71	CLEVELAND COUNTY CONSERVATION DISTRICT
00072901	19401	300001	3/25/2024	3,061.67	555170	05	DELAWARE CO CONSERVATION DISTRICT
00072901	19401	3000001	3/25/2024	24.79	555170	20	DELAWARE CO CONSERVATION DISTRICT
00072901	19401	3000001	3/25/2024	128.25	555170	42	DELAWARE CO CONSERVATION DISTRICT
00072901	19401	3000001	3/25/2024	78.00	555170	71	DELAWARE CO CONSERVATION DISTRICT
00072901	19401	3000001	3/25/2024	7.00	555170	79	DELAWARE CO CONSERVATION DISTRICT
00072901	19401	3000001	3/25/2024	8.66	555170	80	DELAWARE CO CONSERVATION DISTRICT

00072901 19401 3000001 3/25/2024 26.45 555170 82 DELAWARE CO CONSERVATION DISTRICT 00072901 19401 3000001 3/25/2024 1,59370 08 FAST CANADAR COUNTY CONSERVATION DISTR 00072902 19401 3000001 3/25/2024 1,590 555170 92 EAST CANADAR COUNTY CONSERVATION DISTR 00072902 19401 3000001 3/25/2024 75.00 555170 92 EAST CANADAR COUNTY CONSERVATION DISTR 00072902 19401 3000001 3/25/2024 75.00 555170 92 EAST CANADAR COUNTY CONSERVATION DISTR 00072902 19401 3000001 3/25/2024 4,476.80 555170 92 EAST CANADAR COUNTY CONSERVATION DISTR 00072903 19401 3000001 3/25/2024 4,476.80 555170 92 EAST CANADAR COUNTY CONSERVATION DISTRICT 00072903 19401 300001 3/25/2024 1,446.31 555170 93 STEPHENS COUNTY CONSERVATION DISTRICT 000072943 19401 300001 3/26/2024	Voucher	Fund	Department	Date	Amount	Account	Sub	Vendor Name
00072901 19401 3000001 3/25/2024 26.45 555170 82 DELAWARE CO CONSERVATION DISTRICT 00072901 19401 3000001 3/25/2024 1,590 555170 82 DELAWARE CO CONSERVATION DISTRICT 00072902 19401 3000001 3/25/2024 1500 555170 92 EAST CAMADAR COUNTY CONSERVATION DISTR 00072902 19401 3000001 3/25/2024 7500 555170 92 EAST CAMADAR COUNTY CONSERVATION DISTR 00072902 19401 3000001 3/25/2024 75.00 555170 92 EAST CAMADAR COUNTY CONSERVATION DISTR 00072902 19401 3000001 3/25/2024 4,46.63 555170 92 EAST CAMADAR COUNTY CONSERVATION DISTRICT 00072903 19401 3000001 3/25/2024 1,46.9 555170 92 EAST CAMADAR COUNTY CONSERVATION DISTRICT 00072903 19401 3000001 3/25/2024 1,46.7 555170 95 COUNTY CONSERVATION DISTRICT 000072903 19401 3000001 3/26/2024								
0007302 19401 300001 3/25/024 1,43.01 555170 70 PELAWARE CO CONSERVATION DISTRICT 0007302 19401 3000001 3/25/024 15.90 555170 81 EAST CAMADAN COUNTY CONSERVATION DISTRICT 0007302 19401 3000001 3/25/024 550170 92 EAST CAMADAN COUNTY CONSERVATION DISTRICT 0007302 19401 3000001 3/25/024 75.00 555170 92 EAST CAMADAN COUNTY CONSERVATION DISTRICT 0007302 19401 3000001 3/25/024 4,47.68 555170 92 EAST CAMADAN COUNTY CONSERVATION DISTRICT 00073031 19401 3000001 3/25/024 4,47.68 555170 95 STEPHEN COUNTY CONSERVATION DISTRICT 00073938 19401 3000011 3/26/024 4,54.3 555170 95 STEPHEN SOUNTY CONSERVATION DISTRICT 00073948 19401 3000011 3/26/024 4,84.3 555170 95 CALL COUNTY CONSERVATION DISTRICT 00073948 19401 3000011 3/26/024 3,89517 <td>00072900</td> <td>19401</td> <td>3000001</td> <td>3/26/2024</td> <td>4,092.90</td> <td>555170</td> <td>03</td> <td>CLEVELAND COUNTY CONSERVATION DISTRICT</td>	00072900	19401	3000001	3/26/2024	4,092.90	555170	03	CLEVELAND COUNTY CONSERVATION DISTRICT
00079202 19401 3000001 3/25/024 15.92.99 555170 08 FAST CANADNA COUNTY CONSERVATION DISTR 00079202 19401 3000001 3/25/024 15.00 555170 92 FAST CANADNA COUNTY CONSERVATION DISTR 00079202 19401 3000001 3/25/024 75.00 555170 92 FAST CANADNA COUNTY CONSERVATION DISTR 00079202 19401 3000001 3/25/024 47.60 555170 92 FAST CANADNA COUNTY CONSERVATION DISTR 00079203 19401 3000001 3/25/024 44.44 555170 95 STEPHEN COUNTY CONSERVATION DISTRCT 00079203 19401 3000001 3/25/024 14.4.99 555170 95 STEPHEN COUNTY CONSERVATION DISTRCT 00072930 19401 3000001 3/26/024 4.343 555170 95 STEPHENS COUNTY CONSERVATION DISTRCT 00072944 19401 3000001 3/26/024 4.5617 555170 95 COAL COUNTY CONSERVATION DISTRCT 00072944 19401 3000001 3/26/024	00072901	19401	3000001	3/25/2024	26.45	555170	82	DELAWARE CO CONSERVATION DISTRICT
00072902 19401 3000001 3/25/2024 15.90 555170 88 EAST CANADIAN COUNTY CONSERVATION DISTR 00072902 19401 3000001 3/25/2024 75.00 555170 92 EAST CANADIAN COUNTY CONSERVATION DISTR 00072902 19401 3000001 3/25/2024 75.00 555170 92 EAST CANADIAN COUNTY CONSERVATION DISTR 00072902 19401 3000001 3/25/2024 4,446.43 555170 92 EAST CANADIAN COUNTY CONSERVATION DISTRICT 00072903 19401 3000001 3/25/2024 1,4479 555170 93 STEPHENS COUNTY CONSERVATION DISTRICT 00072903 19401 3000001 3/25/2024 71.67 555170 94 ROGERS COUNTY CONSERVATION DISTRICT 00072945 19401 3000001 3/26/2024 1,614.75 555170 94 ROGERS COUNTY CONSERVATION DISTRICT 00072947 19401 3000001 3/26/2024 3,639.15 55170 95 ROGERS COUNTY CONSERVATION DISTRICT 00072947 19401 3000001 <td< td=""><td>00072901</td><td>19401</td><td>3000001</td><td>3/25/2024</td><td>1,143.01</td><td>555170</td><td>07</td><td>DELAWARE CO CONSERVATION DISTRICT</td></td<>	00072901	19401	3000001	3/25/2024	1,143.01	555170	07	DELAWARE CO CONSERVATION DISTRICT
00072902 19401 300001 3/25/024 55.00 555170 92 EAST CANADIAN COUNTY CONSERVATION DISTR 00072902 19401 3000001 3/25/024 75.00 555170 92 EAST CANADIAN COUNTY CONSERVATION DISTR 00072902 19401 3000001 3/25/024 4/6.68 555170 92 EAST CANADIAN COUNTY CONSERVATION DISTRICT 00072903 19401 3000001 3/25/024 4/4.6.80 555170 05 STEPHENS COUNTY CONSERVATION DISTRICT 00072903 19401 3000001 3/25/024 71.67 555170 71 STEPHENS COUNTY CONSERVATION DISTRICT 00072943 19401 3000001 3/25/024 71.67 555170 71 STEPHENS COUNTY CONSERVATION DISTRICT 00072945 19401 3000001 3/26/024 3.68.77 555170 75 COAL COUNTY CONSERVATION DISTRICT 00072947 19401 3000001 3/26/024 3.68.75 555170 65 COAL COUNTY CONSERVATION DISTRICT 00072946 19401 3000001 3/26/024	00072902	19401	3000001	3/25/2024	3,192.99	555170	08	EAST CANADIAN COUNTY CONSERVATION DISTR
00072902 19401 3000001 3/25/2024 75.00 555170 92 EAST CANADIAN COUNTY CONSERVATION DISTR 00072902 19401 3000001 3/25/2024 4,76.80 555170 92 EAST CANADIAN COUNTY CONSERVATION DISTRICT 00072903 19401 3000001 3/25/2024 4,46.43 555170 92 EAST CANADIAN COUNTY CONSERVATION DISTRICT 00072903 19401 3000001 3/25/2024 1,46.43 555170 20 STEPHENS COUNTY CONSERVATION DISTRICT 00072903 19401 3000001 3/25/2024 71.67 555170 98 ROGERS COUNTY CONSERVATION DISTRICT 00072945 19401 3000001 3/26/2024 3,66.75 555170 98 ROGERS COUNTY CONSERVATION DISTRICT 00072947 19401 3000001 3/26/2024 3,68.15 555170 98 ROGERS COUNTY CONSERVATION DISTRICT 00072947 19401 3000001 3/26/2024 3,68.35 555170 98 ROGERS COUNTY CONSERVATION DISTRICT 00072947 19401 3000001 <	00072902	19401	3000001	3/25/2024	15.90	555170	83	EAST CANADIAN COUNTY CONSERVATION DISTR
00072902 19401 3000001 3/25/2024 75.00 555170 92 EAST CANADIAN COUNTY CONSERVATION DISTRICT 00072902 19401 3000001 3/25/2024 74.80 555170 02 STEPHENS COUNTY CONSERVATION DISTRICT 00072903 19401 3000001 3/25/2024 14.46.63 555170 02 STEPHENS COUNTY CONSERVATION DISTRICT 00072903 19401 3000001 3/25/2024 71.67 555170 05 STEPHENS COUNTY CONSERVATION DISTRICT 00072903 19401 3000001 3/26/2024 71.67 555170 05 STEPHENS COUNTY CONSERVATION DISTRICT 00072945 19401 3000001 3/26/2024 16.41.75 555170 05 COAL COUNTY CONSERVATION DISTRICT 00072947 19401 3000001 3/26/2024 3.84.91 555170 05 CAAL COUNTY CONSERVATION DISTRICT 00072947 19401 3000001 3/26/2024 4.88.33 555170 05 CAAL COUNTY CONSERVATION DISTRICT 00072948 19401 3000001 3/26/2024<	00072902	19401	3000001	3/25/2024	50.00	555170	92	EAST CANADIAN COUNTY CONSERVATION DISTR
00072902 19401 3000001 3/25/2024 47.68 555170 92 EAST CANADAR ACOUNTY CONSERVATION DISTRICT 00072903 19401 3000001 3/25/2024 14.49 555170 20 STEPHENS COUNTY CONSERVATION DISTRICT 00072903 19401 3000001 3/25/2024 16.49 555170 20 STEPHENS COUNTY CONSERVATION DISTRICT 00072903 19401 3000001 3/25/2024 16.43 555170 83 STEPHENS COUNTY CONSERVATION DISTRICT 00072945 19401 3000001 3/25/2024 1.64.75 555170 95 ROGERS COUNTY CONSERVATION DISTRICT 00072947 19401 3000001 3/25/2024 3.69.15 555170 80 MARSHALL COUNTY CONSERVATION DISTRICT 00072947 19401 3000001 3/26/2024 3.89.15 555170 80 MARSHALL COUNTY CONSERVATION DISTRICT 00072947 19401 3000001 3/26/2024 3.89.15 85170 80 MARSHALL COUNTY CONSERVATION DISTRICT 00072948 19401 3000001 3/2	00072902	19401	3000001	3/25/2024	75.00	555170	92	EAST CANADIAN COUNTY CONSERVATION DISTR
00072903 19401 3000001 3/25/2024 4,476.80 S55170 00 STEPHENS COUNTY CONSERVATION DISTRICT 00072903 19401 3000001 3/25/2024 71.67 S55170 20 STEPHENS COUNTY CONSERVATION DISTRICT 00072903 19401 3000001 3/25/2024 71.67 S55170 71 STEPHENS COUNTY CONSERVATION DISTRICT 00072943 19401 3000001 3/25/2024 8.433 S55170 71 CIMARRON COUNTY CONSERVATION DISTRICT 00072944 19401 3000001 3/25/2024 3,667.76 S55170 98 ROERS COUNTY CONSERVATION DISTRICT 00072947 19401 3000001 3/26/2024 3,687.76 S55170 80 MASHALL COUNTY CONSERVATION DISTRICT 00072947 19401 3000001 3/26/2024 1949.8 S55170 80 MASHALL COUNTY CONSERVATION DISTRICT 00072948 19401 3000001 3/26/2024 109.58 S55170 80 MARRON COUNTY CONSERVATION DISTRICT 00072949 19401 3000001 3/26/2024	00072902	19401	3000001	3/25/2024	75.00	555170	92	EAST CANADIAN COUNTY CONSERVATION DISTR
00072903 19401 3000001 3/25/2024 4.446.43 555170 05 STEPHENS COUNTY CONSERVATION DISTRICT 00072903 19401 3000001 3/25/2024 71.67 S55170 21 STEPHENS COUNTY CONSERVATION DISTRICT 00072903 19401 3000001 3/25/2024 75.00 555170 83 STEPHENS COUNTY CONSERVATION DISTRICT 00072945 19401 3000001 3/25/2024 1.61.475 S55170 65 CONSERVATION DISTRICT 00072947 19401 3000001 3/25/2024 3.69.15 S55170 65 MARSHALL COUNTY CONSERVATION DISTRICT 00072947 19401 3000001 3/25/2024 3.89.15 S55170 65 MARSHALL COUNTY CONSERVATION DISTRICT 00072948 19401 3000001 3/25/2024 1.09.58 S55170 65 CIMAREON COUNTY CONSERVATION DISTRICT 00072948 19401 3000001 3/25/2024 1.44.64 S55170 65 CIMAREON COUNTY CONSERVATION DISTRICT 00072949 19401 3000001 3/25/2024	00072902	19401	3000001	3/25/2024	75.00	555170	92	EAST CANADIAN COUNTY CONSERVATION DISTR
00072903 19401 3000001 3/25/2024 71.67 S55170 70 STEPHENS COUNTY CONSERVATION DISTRICT 00072903 19401 3000001 3/25/2024 71.67 S55170 83 STEPHENS COUNTY CONSERVATION DISTRICT 00072948 19401 3000001 3/26/2024 1.61.475 S55170 94 ROGERS COUNTY CONSERVATION DISTRICT 00072947 19401 3000001 3/26/2024 3.667.76 S55170 55 COAL COUNTY CONSERVATION DISTRICT 00072947 19401 3000001 3/26/2024 3.667.76 S55170 65 MARSHALL COUNTY CONSERVATION DISTRICT 00072947 19401 3000001 3/26/2024 3.691.55 S55170 60 CAAL COUNTY CONSERVATION DISTRICT 00072948 19401 3000001 3/26/2024 3.693.55 555170 61 CIMARRON COUNTY CONSERVATION DISTRICT 00072948 19401 3000001 3/26/2024 3.604.55 555170 65 CIMARRON COUNTY CONSERVATION DISTRICT 00072949 19401 30000001 3/26	00072903	19401	3000001	3/25/2024	4,476.80	555170	02	STEPHENS COUNTY CONSERVATION DISTRICT
00072903 19401 3000001 3/25/2024 71.67 S55170 71 STEPHENS COUNTY CONSERVATION DISTRICT 00072948 19401 3000001 3/26/2024 16.41.75 S55170 71 CIMARRON COUNTY CONSERVATION DISTRICT 00072945 19401 3000001 3/26/2024 1.641.75 S55170 50 COLL COUNTY CONSERVATION DISTRICT 00072947 19401 3000001 3/26/2024 3.869.15 S55170 50 MARSHALL COUNTY CONSERVATION DISTRICT 00072947 19401 3000001 3/26/2024 3.849.15 S55170 60 MARSHALL COUNTY CONSERVATION DISTRICT 00072948 19401 3000001 3/26/2024 8.840 S55170 81 CIMARRON COUNTY CONSERVATION DISTRICT 00072948 19401 3000001 3/26/2024 1.99.8 S55170 82 CIMARRON COUNTY CONSERVATION DISTRICT 00072949 19401 3000001 3/26/2024 3.92.85 55170 82 CIMARRON COUNTY CONSERVATION DISTRICT 00072950 19401 3000001 3/2	00072903	19401	3000001	3/25/2024	4,446.43	555170	05	STEPHENS COUNTY CONSERVATION DISTRICT
0007293 19401 3000001 3/26/2024 57.00 555.170 83 STEPHEN COUNTY CONSERVATION DISTRICT 00072945 19401 3000001 3/26/2024 1,647.75 555.170 94 ROGERS COUNTY CONSERVATION DISTRICT 00072946 19401 3000001 3/26/2024 3,667.76 555.170 95 ROGERS COUNTY CONSERVATION DISTRICT 00072947 40000 3000001 3/26/2024 3,869.15 555.170 80 MARSHALL COUNTY CONSERVATION DISTRICT 00072948 19401 3000001 3/26/2024 28.24 555.170 80 MARSHALL COUNTY CONSERVATION DISTRICT 00072948 19401 3000001 3/26/2024 1.09.38 555.170 80 PUSHMATAHA CONSERVATION DISTRICT 00072949 19401 3000001 3/26/2024 1.40.46 555.170 50 CRAIG COUNTY CONSERVATION DISTRICT 00072950 19401 3000001 3/26/2024 1.44.64 555.170 50 CRAIG COUNTY CONSERVATION DISTRICT 00072950 19401 3000001 3/26/20	00072903	19401	3000001	3/25/2024	144.99	555170	20	STEPHENS COUNTY CONSERVATION DISTRICT
00072948 19401 3000001 3/26/2024 1.614.75 555170 94 ROGERS COUNTY CONSERVATION DISTRICT 00072946 19401 3000001 3/26/2024 3.667.76 555170 05 COAL COUNTY CONSERVATION DISTRICT 00072947 19401 3000001 3/26/2024 3.369.15 555170 05 MARSHALL COUNTY CONSERVATION DISTRICT 00072947 19401 3000001 3/26/2024 2.8.44 555170 80 PUSHMATAA CONSERVATION DISTRICT 0.4 00072948 19401 3000001 3/26/2024 109.58 555170 80 CIMARGNO COUNTY CONSERVATION DISTRICT 00072948 19401 3000001 3/26/2024 1.92.55 55170 05 CIMARGNO COUNTY CONSERVATION DISTRICT 00072949 19401 3000001 3/26/2024 1.44.64 555170 71 PUSHMATAHA CONSERVATION DISTRICT NO 44 00072950 19401 3000001 3/26/2024 5.8.50 55170 72 PUSHMATAHA CONSERVATION DISTRICT NO 44 00072950 19401 3000001	00072903	19401	3000001	3/25/2024	71.67	555170	71	STEPHENS COUNTY CONSERVATION DISTRICT
00072945 19401 3000001 3/26/2024 1,614.75 555170 05 COAL COUNTY CONSERVATION DISTRICT NO 19 00072947 19401 3000001 3/26/2024 3,667.76 555170 05 MARSHALL COUNTY CONSERVATION DISTRICT NO 19 00072947 40000 3000001 3/26/2024 3,480.35 555170 08 MARSHALL COUNTY CONSERVATION DISTRICT NO 44 00072948 19401 3000001 3/26/2024 603.33 555170 08 CIMARRON COUNTY CONSERVATION DISTRICT 00072948 19401 3000001 3/26/2024 1.09.58 555170 05 CIMARRON COUNTY CONSERVATION DISTRICT 00072949 19401 3000001 3/26/2024 4.297.65 555170 05 CRAIG COUNTY CONSERVATION DISTRICT NO 44 00072950 19401 3000001 3/26/2024 144.64 555170 71 PUSHMATAHA CONSERVATION DISTRICT NO 44 00072950 19401 3000001 3/26/2024 58.50 555170 82 PUSHMATAHA CONSERVATION DISTRICT NO 44 00072950 19401 300	00072903	19401	3000001	3/25/2024	57.00	555170	83	STEPHENS COUNTY CONSERVATION DISTRICT
00072946 19401 3000001 3/26/2024 3,69.15 555170 05 COAL COUNTY CONSERVATION DISTRICT NO 19 00072947 19401 3000001 3/26/2024 3,369.15 555170 05 MARSHALL COUNTY CONSERVATION DISTRICT 00072947 19401 3000001 3/26/2024 28.24 555170 80 PUSHMATAHA CONSERVATION DISTRICT 0.44 00072948 19401 3000001 3/26/2024 109.58 555170 82 CIMARRON COUNTY CONSERVATION DISTRICT 00072948 19401 3000001 3/26/2024 1.92.555170 05 CRAIG COUNTY CONSERVATION DISTRICT 00072949 19401 3000001 3/26/2024 1.44.64 555170 07 CRAIG COUNTY CONSERVATION DISTRICT NO 44 00072950 19401 3000001 3/26/2024 2.9.2 555170 80 PUSHMATAHA CONSERVATION DISTRICT NO 44 00072950 19401 3000001 3/26/2024 2.8.50 555170 82 PUSHMATAHA CONSERVATION DISTRICT NO 44 00072950 19401 3000001 3	00072948	19401	3000001	3/26/2024	84.33	555170	71	CIMARRON COUNTY CONSERVATION DISTRICT
00072947 19401 3000001 3/26/2024 3,369.15 555170 05 MARSHALL COUNTY CONSERVATION DISTRICT 00072947 40000 3000001 3/26/2024 63.93 555170 06 MARSHALL COUNTY CONSERVATION DISTRICT 00072948 19401 3000001 3/26/2024 603.93 555170 81 CIMARRON COUNTY CONSERVATION DISTRICT 00072948 19401 3000001 3/26/2024 3,350.08 555170 05 CIMARRON COUNTY CONSERVATION DISTRICT 00072949 19401 3000001 3/26/2024 4,497.65 555170 05 CRAIG COUNTY CONSERVATION DISTRICT 00072950 19401 3000001 3/26/2024 144.64 555170 71 PUSHMATAHA CONSERVATION DISTRICT NO 44 00072950 19401 3000001 3/26/2024 29.72 555170 80 PUSHMATAHA CONSERVATION DISTRICT NO 44 00072950 19401 3000001 3/26/2024 555170 82 PUSHMATAHA CONSERVATION DISTRICT NO 44 00072950 19401 3000001 3/26/2024 <t< td=""><td>00072945</td><td>19401</td><td>3000001</td><td>3/26/2024</td><td>1,614.75</td><td>555170</td><td>94</td><td>ROGERS COUNTY CONSERVATION DISTRICT</td></t<>	00072945	19401	3000001	3/26/2024	1,614.75	555170	94	ROGERS COUNTY CONSERVATION DISTRICT
00072947 4000 3000001 3/26/2024 3,480.33 SS5170 80 PUSHMATAHA CONSERVATION DISTRICT 00072950 19401 3000001 3/26/2024 28.24 SS5170 80 PUSHMATAHA CONSERVATION DISTRICT 00072948 19401 3000001 3/26/2024 109.58 SS5170 82 CIMARRON COUNTY CONSERVATION DISTRICT 00072948 19401 3000001 3/26/2024 4,297.65 S55170 05 CRAIG COUNTY CONSERVATION DISTRICT 00072949 19401 3000001 3/26/2024 144.64 S55170 05 CRAIG COUNTY CONSERVATION DISTRICT NO 44 00072950 19401 3000001 3/26/2024 144.64 S55170 80 PUSHMATAHA CONSERVATION DISTRICT NO 44 00072950 19401 3000001 3/26/2024 58.50 555170 80 PUSHMATAHA CONSERVATION DISTRICT NO 44 00072950 19401 3000001 3/26/2024 58.50 55170 80 PUSHMATAHA CONSERVATION DISTRICT NO 44 00072951 19401 3000001 3/26/2024 <td>00072946</td> <td>19401</td> <td>3000001</td> <td>3/26/2024</td> <td>3,667.76</td> <td>555170</td> <td>05</td> <td>COAL COUNTY CONSERVATION DISTRICT NO 19</td>	00072946	19401	3000001	3/26/2024	3,667.76	555170	05	COAL COUNTY CONSERVATION DISTRICT NO 19
00072950 19401 3000001 3/26/2024 28.24 555170 80 PUSHMATAHA CONSERVATION DISTRICT NO 44 00072948 19401 3000001 3/26/2024 603.93 555170 81 CIMARRON COUNTY CONSERVATION DISTRICT 00072948 19401 3000001 3/26/2024 3,350.08 555170 05 CRAIG COUNTY CONSERVATION DISTRICT 00072949 19401 3000001 3/26/2024 3,461.46 555170 05 CRAIG COUNTY CONSERVATION DISTRICT 00072950 19401 3000001 3/26/2024 144.64 555170 71 PUSHMATAHA CONSERVATION DISTRICT NO 44 00072950 19401 3000001 3/26/2024 29.72 555170 80 PUSHMATAHA CONSERVATION DISTRICT NO 44 00072950 19401 3000001 3/26/2024 58.50 555170 82 PUSHMATAHA CONSERVATION DISTRICT NO 44 00072950 19401 3000001 3/26/2024 3.88.0 555170 82 PUSHMATAHA CONSERVATION DISTRICT NO 44 00072951 19401 30000001 3/26	00072947	19401	3000001	3/26/2024	3,369.15	555170	05	MARSHALL COUNTY CONSERVATION DISTRICT
00072948 19401 3000001 3/26/2024 109.58 555170 81 CIMARRON COUNTY CONSERVATION DISTRICT 00072948 19401 3000001 3/26/2024 4.297.65 555170 62 CIMARRON COUNTY CONSERVATION DISTRICT 00072949 19401 3000001 3/26/2024 4.297.65 555170 05 CIMARRON COUNTY CONSERVATION DISTRICT 00072950 19401 3000001 3/26/2024 144.64 555170 71 PUSHMATAHA CONSERVATION DISTRICT NO 44 00072950 19401 3000001 3/26/2024 29.72 555170 82 PUSHMATAHA CONSERVATION DISTRICT NO 44 00072950 19401 3000001 3/26/2024 58.50 555170 82 PUSHMATAHA CONSERVATION DISTRICT NO 44 00072950 19401 3000001 3/26/2024 388.00 555170 82 PUSHMATAHA CONSERVATION DISTRICT NO 44 00072951 19401 3000001 3/26/2024 3,481.2 555170 82 PUSHMATAHA CONSERVATION DISTRICT NO 47 00072951 19401 3000001 <	00072947	40000	3000001	3/26/2024	3,480.53	555170	08	MARSHALL COUNTY CONSERVATION DISTRICT
00072948 19401 3000001 3/26/2024 109.58 555170 82 CIMARRON COUNTY CONSERVATION DISTRICT 00072948 19401 3000001 3/26/2024 3,850.08 555170 05 CIMARRON COUNTY CONSERVATION DISTRICT 00072949 19401 3000001 3/26/2024 3,461.46 555170 07 CRAIG COUNTY CONSERVATION DISTRICT NO 00072950 19401 3000001 3/26/2024 144.64 555170 07 PUSHMATAHA CONSERVATION DISTRICT NO 44 00072950 19401 3000001 3/26/2024 29.72 555170 82 PUSHMATAHA CONSERVATION DISTRICT NO 44 00072950 19401 3000001 3/26/2024 58.50 555170 82 PUSHMATAHA CONSERVATION DISTRICT NO 44 00072950 19401 3000001 3/26/2024 3.85.00 555170 82 PUSHMATAHA CONSERVATION DISTRICT NO 44 00072950 19401 3000001 3/26/2024 3.85.00 555170 82 PUSHMATAHA CONSERVATION DISTRICT 144	00072950	19401	3000001	3/26/2024	28.24	555170	80	PUSHMATAHA CONSERVATION DISTRICT NO 44
00072948 19401 3000001 3/26/2024 3,350.08 555170 05 CIMARRON COUNTY CONSERVATION DISTRICT 00072949 19401 3000001 3/26/2024 4,297.65 555170 05 CRAIG COUNTY CONSERVATION DISTRICT 00072950 19401 3000001 3/26/2024 144.64 555170 71 PUSHMATAHA CONSERVATION DISTRICT NO 44 00072950 19401 3000001 3/26/2024 124.64 555170 80 PUSHMATAHA CONSERVATION DISTRICT NO 44 00072950 19401 3000001 3/26/2024 58.50 555170 82 PUSHMATAHA CONSERVATION DISTRICT NO 44 00072950 19401 3000001 3/26/2024 58.50 555170 82 PUSHMATAHA CONSERVATION DISTRICT NO 44 00072950 19401 3000001 3/26/2024 3,481.22 555170 84 PUSHMATAHA CONSERVATION DISTRICT NO 47 00072951 19401 3000001 3/26/2024 3,481.22 555170 85 ADAIR COUNTY CONSERVATION DISTRICT NO 67 00072952 19401 3000001	00072948	19401	3000001	3/26/2024	603.93	555170	81	CIMARRON COUNTY CONSERVATION DISTRICT
00072949 19401 3000001 3/26/2024 4,297,65 555170 05 CRAIG COUNTY CONSERVATION DISTRICT 00072949 19401 3000001 3/26/2024 144.64 555170 07 CRAIG COUNTY CONSERVATION DISTRICT NO 44 00072950 19401 3000001 3/26/2024 144.64 555170 71 PUSHMATAHA CONSERVATION DISTRICT NO 44 00072950 19401 3000001 3/26/2024 58.50 555170 80 PUSHMATAHA CONSERVATION DISTRICT NO 44 00072950 19401 3000001 3/26/2024 58.50 555170 82 PUSHMATAHA CONSERVATION DISTRICT NO 44 00072950 19401 3000001 3/26/2024 388.00 555170 88 PUSHMATAHA CONSERVATION DISTRICT NO 44 00072951 19401 3000001 3/26/2024 3,481.02 555170 88 ADAIR COUNTY CONSERVATION DISTRICT NO 44 00072951 19401 3000001 3/26/2024 3,481.03 555170 05 ADAIR COUNTY CONSERVATION DISTRICT NO 47 00072952 19401 3000001	00072948	19401	3000001	3/26/2024	109.58	555170	82	CIMARRON COUNTY CONSERVATION DISTRICT
00072949 19401 3000001 3/26/2024 3,461.46 555170 07 CRAIG COUNTY CONSERVATION DISTRICT 00072950 19401 3000001 3/26/2024 144.64 555170 71 PUSHMATAHA CONSERVATION DISTRICT NO 44 00072950 19401 3000001 3/26/2024 29.72 555170 80 PUSHMATAHA CONSERVATION DISTRICT NO 44 00072950 19401 3000001 3/26/2024 58.50 555170 82 PUSHMATAHA CONSERVATION DISTRICT NO 44 00072950 40000 3000001 3/26/2024 4,146.81 555170 88 PUSHMATAHA CONSERVATION DISTRICT NO 44 00072951 40000 3000001 3/26/2024 385.00 555170 88 PUSHMATAHA CONSERVATION DISTRICT NO 44 00072951 40000 3000001 3/26/2024 3,480.03 555170 80 PUSHMATAHA CONSERVATION DISTRICT NO 47 00072951 40000 3000001 3/26/2024 3,58170 55 ADAIR COUNTY CONSERVATION DISTRICT NO 47 00072952 19401 3000001 3/26/2024	00072948	19401	3000001	3/26/2024	3,350.08	555170	05	CIMARRON COUNTY CONSERVATION DISTRICT
00072950 19401 3000001 3/26/2024 144.64 555170 71 PUSHMATAHA CONSERVATION DISTRICT NO 44 00072950 19401 3000001 3/26/2024 28.72 555170 80 PUSHMATAHA CONSERVATION DISTRICT NO 44 00072950 19401 3000001 3/26/2024 58.50 555170 82 PUSHMATAHA CONSERVATION DISTRICT NO 44 00072950 19401 3000001 3/26/2024 58.50 555170 82 PUSHMATAHA CONSERVATION DISTRICT NO 44 00072950 40000 3000001 3/26/2024 38.50 555170 82 PUSHMATAHA CONSERVATION DISTRICT NO 44 00072950 19401 3000001 3/26/2024 388.00 555170 80 ADAIR COUNTY CONSERVATION DISTRICT NO 44 00072951 40000 3000001 3/26/2024 3,652.86 555170 08 ADAIR COUNTY CONSERVATION DISTRICT NO 47 00072952 19401 3000001 3/26/2024 3,65170 05 ELLIS COUNTY CONSERVATION DISTRICT 06 00072952 19401 3000001 3/	00072949	19401	3000001	3/26/2024	4,297.65	555170	05	CRAIG COUNTY CONSERVATION DISTRICT
00072950 19401 3000001 3/26/2024 144.64 555170 71 PUSHMATAHA CONSERVATION DISTRICT NO 44 00072950 19401 3000001 3/26/2024 29.72 555170 82 PUSHMATAHA CONSERVATION DISTRICT NO 44 00072950 19401 3000001 3/26/2024 58.50 555170 82 PUSHMATAHA CONSERVATION DISTRICT NO 44 00072950 40000 3000001 3/26/2024 4,146.81 555170 82 PUSHMATAHA CONSERVATION DISTRICT NO 44 00072950 40000 3000001 3/26/2024 385.00 555170 82 PUSHMATAHA CONSERVATION DISTRICT NO 44 00072951 94001 3000001 3/26/2024 348.03 555170 82 PUSHMATAHA CONSERVATION DISTRICT NO 47 00072951 94001 3000001 3/26/2024 3,480.03 555170 82 PUSHMATAHA CONSERVATION DISTRICT NO 47 00072952 19401 3000001 3/26/2024 3,652.86 555170 52 ELLIS COUNTY CONSERVATION DISTRICT 64 00072952 19401 30	00072949	19401	3000001	3/26/2024	3,461.46	555170	07	CRAIG COUNTY CONSERVATION DISTRICT
00072950 19401 3000001 3/26/2024 29.72 555170 80 PUSHMATAHA CONSERVATION DISTRICT NO 44 00072950 19401 3000001 3/26/2024 58.50 555170 82 PUSHMATAHA CONSERVATION DISTRICT NO 44 00072950 40000 3000001 3/26/2024 4,146.81 555170 82 PUSHMATAHA CONSERVATION DISTRICT NO 44 00072950 19401 3000001 3/26/2024 3,85.00 555170 64 HARMON COUNTY CONSERVATION DISTRICT NO 44 00072951 19401 3000001 3/26/2024 3,480.30 555170 68 ADAIR COUNTY CONSERVATION DISTRICT NO 67 00072951 19401 3000001 3/26/2024 3,652.86 555170 05 ADAIR COUNTY CONSERVATION DISTRICT NO 67 00072952 19401 3000001 3/26/2024 5,641.03 555170 05 ELLIS COUNTY CONSERVATION DISTRICT 00072952 19401 3000001 3/26/2024 3,761.04 555170 05 HARMON COUNTY CONSERVATION DISTRICT 00072954 19401 3000001	00072950	19401	3000001	3/26/2024	144.64	555170	71	PUSHMATAHA CONSERVATION DISTRICT NO 44
00072950 19401 3000001 3/26/2024 58.50 555170 82 PUSHMATAHA CONSERVATION DISTRICT NO 44 00072950 19401 3000001 3/26/2024 4.146.81 555170 82 PUSHMATAHA CONSERVATION DISTRICT NO 44 00072950 19401 3000001 3/26/2024 4.146.81 555170 46 HARMON CONTY CONSERVATION DISTRICT 00072951 19401 3000001 3/26/2024 3.481.22 555170 08 PUSHMATAHA CONSERVATION DISTRICT NO 44 00072951 19401 3000001 3/26/2024 3.481.22 555170 08 ADAIR COUNTY CONSERVATION DISTRICT NO 67 00072952 19401 3000001 3/26/2024 3.682.86 555170 05 ELLIS COUNTY CONSERVATION DISTRICT 67 00072952 19401 3000001 3/26/2024 5.641.03 555170 01 ELLIS COUNTY CONSERVATION DISTRICT 00072952 19401 3000001 3/26/2024 3,716.04 555170 05 PAYNE COUNTY CONSERVATION DISTRICT 00072954 19401 300	00072950	19401	3000001	3/26/2024	144.64	555170	71	PUSHMATAHA CONSERVATION DISTRICT NO 44
00072950 19401 3000001 3/26/2024 58.50 555170 82 PUSHMATAHA CONSERVATION DISTRICT NO 44 00072950 40000 3000001 3/26/2024 385.00 555170 08 PUSHMATAHA CONSERVATION DISTRICT NO 44 00072951 19401 3000001 3/26/2024 3,481.22 555170 08 ADAIR COUNTY CONSERVATION DISTRICT NO 44 00072951 40000 3000001 3/26/2024 3,480.03 555170 08 ADAIR COUNTY CONSERVATION DISTRICT NO 67 00072951 19401 3000001 3/26/2024 3,682.86 555170 05 ADAIR COUNTY CONSERVATION DISTRICT 067 00072952 19401 3000001 3/26/2024 6,641.03 555170 05 ELLIS COUNTY CONSERVATION DISTRICT 00072952 19401 3000001 3/26/2024 3,716.04 555170 03 ELLIS COUNTY CONSERVATION DISTRICT 00072954 19401 3000001 3/26/2024 3,716.04 555170 02 HARMON COUNTY CONSERVATION DISTRICT 00072954 19401 3	00072950	19401	3000001	3/26/2024	29.72	555170	80	PUSHMATAHA CONSERVATION DISTRICT NO 44
00072950 40000 300001 3/26/2024 4,146.81 555170 08 PUSHMATAHA CONSERVATION DISTRICT NO 44 00072950 19401 3000001 3/26/2024 3,881.22 555170 08 PUSHMATAHA CONSERVATION DISTRICT NO 44 00072951 40000 3000001 3/26/2024 3,480.03 555170 08 ADAIR COUNTY CONSERVATION DISTRICT NO 67 00072951 19401 3000001 3/26/2024 3,652.86 555170 05 ADAIR COUNTY CONSERVATION DISTRICT NO 67 00072952 19401 3000001 3/26/2024 3,652.86 555170 05 ELLIS COUNTY CONSERVATION DISTRICT 00072952 19401 3000001 3/26/2024 5,641.03 555170 01 ELLIS COUNTY CONSERVATION DISTRICT 00072952 19401 3000001 3/26/2024 3,931.35 555170 03 ELLIS COUNTY CONSERVATION DISTRICT 00072954 19401 3000001 3/26/2024 3,765.08 555170 05 HARMON COUNTY CONSERVATION DISTRICT 00072954 19401 3000001	00072950	19401	3000001	3/26/2024	58.50	555170	82	PUSHMATAHA CONSERVATION DISTRICT NO 44
00072954 19401 3000001 3/26/2024 385.00 555170 46 HARMON COUNTY CONSERVATION DISTRICT 00072950 19401 3000001 3/26/2024 3,481.22 555170 08 PUSHMATAHA CONSERVATION DISTRICT NO 44 00072951 40000 3000001 3/26/2024 3,480.33 555170 08 ADAIR COUNTY CONSERVATION DISTRICT NO 67 00072951 19401 3000001 3/26/2024 3,287.6 555170 05 ADAIR COUNTY CONSERVATION DISTRICT 00072952 19401 3000001 3/26/2024 645.90 555170 01 ELLIS COUNTY CONSERVATION DISTRICT 00072952 19401 3000001 3/26/2024 3,781.35 555170 03 ELLIS COUNTY CONSERVATION DISTRICT 00072954 19401 3000001 3/26/2024 3,765.08 555170 02 HARMON COUNTY CONSERVATION DISTRICT 00072954 19401 3000001 3/26/2024 3,765.08 555170 05 HARMON COUNTY CONSERVATION DISTRICT 00072954 19401 3000001 3/26/	00072950	19401	3000001	3/26/2024	58.50	555170	82	PUSHMATAHA CONSERVATION DISTRICT NO 44
00072950 19401 3000001 3/26/2024 3,481.22 555170 08 PUSHMATAHA CONSERVATION DISTRICT NO 44 00072951 40000 3000001 3/26/2024 3,652.86 555170 08 ADAIR COUNTY CONSERVATION DISTRICT NO 67 00072951 19401 3000001 3/26/2024 3,652.86 555170 05 ADAIR COUNTY CONSERVATION DISTRICT 00072952 19401 3000001 3/26/2024 5,641.03 555170 01 ELLIS COUNTY CONSERVATION DISTRICT 00072952 19401 3000001 3/26/2024 5,641.03 555170 03 ELLIS COUNTY CONSERVATION DISTRICT 00072953 19401 3000001 3/26/2024 3,931.35 555170 03 ELLIS COUNTY CONSERVATION DISTRICT 00072954 19401 3000001 3/26/2024 3,765.08 555170 05 HARMON COUNTY CONSERVATION DISTRICT 00072954 19401 3000001 3/26/2024 126.48 555170 63 HARMON COUNTY CONSERVATION DISTRICT 00072954 19401 3000001 3/2	00072950	40000	3000001	3/26/2024	4,146.81	555170	08	PUSHMATAHA CONSERVATION DISTRICT NO 44
00072951 40000 300001 3/26/2024 3,480.03 555170 08 ADAIR COUNTY CONSERVATION DISTRICT NO 67 00072951 19401 3000001 3/26/2024 3,652.86 555170 05 ADAIR COUNTY CONSERVATION DISTRICT NO 67 00072952 19401 3000001 3/26/2024 3,298.76 555170 05 ELLIS COUNTY CONSERVATION DISTRICT 00072952 19401 3000001 3/26/2024 5,641.03 555170 01 ELLIS COUNTY CONSERVATION DISTRICT 00072952 19401 3000001 3/26/2024 3,931.35 555170 03 ELLIS COUNTY CONSERVATION DISTRICT 00072954 19401 3000001 3/26/2024 3,765.08 555170 02 HARMON COUNTY CONSERVATION DISTRICT 00072954 19401 3000001 3/26/2024 3,765.08 555170 05 HARMON COUNTY CONSERVATION DISTRICT 00072954 19401 3000001 3/26/2024 126.48 555170 74 HARMON COUNTY CONSERVATION DISTRICT 00072954 19401 3000001 3	00072954	19401	3000001	3/26/2024	385.00	555170	46	HARMON COUNTY CONSERVATION DISTRICT
00072951 19401 300001 3/26/2024 3,652.86 555170 05 ADAIR COUNTY CONSERVATION DISTRICT NO 67 00072952 19401 3000001 3/26/2024 645.90 555170 05 ELLIS COUNTY CONSERVATION DISTRICT 00072952 19401 3000001 3/26/2024 645.90 555170 01 ELLIS COUNTY CONSERVATION DISTRICT 00072952 19401 3000001 3/26/2024 3,931.35 555170 01 ELLIS COUNTY CONSERVATION DISTRICT 00072953 19401 3000001 3/26/2024 3,716.04 555170 02 HARMON COUNTY CONSERVATION DISTRICT 00072954 19401 3000001 3/26/2024 3,765.08 555170 05 HARMON COUNTY CONSERVATION DISTRICT 00072954 19401 3000001 3/26/2024 120.00 555170 05 HARMON COUNTY CONSERVATION DISTRICT 00072954 19401 3000001 3/26/2024 126.48 555170 71 HARMON COUNTY CONSERVATION DISTRICT 00072954 19401 3000001 3/26/2024 <td>00072950</td> <td>19401</td> <td>3000001</td> <td>3/26/2024</td> <td>3,481.22</td> <td>555170</td> <td>08</td> <td>PUSHMATAHA CONSERVATION DISTRICT NO 44</td>	00072950	19401	3000001	3/26/2024	3,481.22	555170	08	PUSHMATAHA CONSERVATION DISTRICT NO 44
00072952 19401 3000001 3/26/2024 3,298.76 555170 05 ELLIS COUNTY CONSERVATION DISTRICT 00072952 19401 3000001 3/26/2024 645.90 555170 12 ELLIS COUNTY CONSERVATION DISTRICT 00072952 19401 3000001 3/26/2024 5,641.03 555170 03 ELLIS COUNTY CONSERVATION DISTRICT 00072953 19401 3000001 3/26/2024 3,931.35 555170 05 PAYNE COUNTY CONSERVATION DISTRICT 00072954 19401 3000001 3/26/2024 3,765.08 555170 05 HARMON COUNTY CONSERVATION DISTRICT 00072954 19401 3000001 3/26/2024 210.00 555170 42 HARMON COUNTY CONSERVATION DISTRICT 00072954 19401 3000001 3/26/2024 126.48 555170 79 HARMON COUNTY CONSERVATION DISTRICT 00072954 19401 3000001 3/26/2024 105.00 555170 61 HARMON COUNTY CONSERVATION DISTRICT 00072954 19401 3000001 3/26/2024	00072951	40000	3000001	3/26/2024	3,480.03	555170	08	ADAIR COUNTY CONSERVATION DISTRICT NO 67
00072952 19401 3000001 3/26/2024 645.90 555170 12 ELLIS COUNTY CONSERVATION DISTRICT 00072952 19401 3000001 3/26/2024 5,641.03 555170 01 ELLIS COUNTY CONSERVATION DISTRICT 00072952 19401 3000001 3/26/2024 3,931.35 555170 03 ELLIS COUNTY CONSERVATION DISTRICT 00072953 19401 3000001 3/26/2024 3,716.04 555170 05 PAYNE COUNTY CONSERVATION DISTRICT 00072954 19401 3000001 3/26/2024 3,765.08 555170 05 HARMON COUNTY CONSERVATION DISTRICT 00072954 19401 3000001 3/26/2024 210.00 555170 05 HARMON COUNTY CONSERVATION DISTRICT 00072954 19401 3000001 3/26/2024 126.48 555170 79 HARMON COUNTY CONSERVATION DISTRICT 00072954 19401 3000001 3/26/2024 105.00 555170 63 HARMON COUNTY CONSERVATION DISTRICT 00072954 19401 3000001 3/26/2024	00072951	19401	3000001	3/26/2024	3,652.86	555170	05	ADAIR COUNTY CONSERVATION DISTRICT NO 67
00072952 19401 300001 3/26/2024 5,641.03 555170 01 ELLIS COUNTY CONSERVATION DISTRICT 00072952 19401 3000001 3/26/2024 3,931.35 555170 03 ELLIS COUNTY CONSERVATION DISTRICT 00072953 19401 3000001 3/26/2024 3,716.04 555170 05 PAYNE COUNTY CONSERVATION DISTRICT 00072954 19401 3000001 3/26/2024 3,765.08 555170 02 HARMON COUNTY CONSERVATION DISTRICT 00072954 19401 3000001 3/26/2024 210.00 555170 02 HARMON COUNTY CONSERVATION DISTRICT 00072954 19401 3000001 3/26/2024 210.00 555170 42 HARMON COUNTY CONSERVATION DISTRICT 00072954 19401 3000001 3/26/2024 126.48 555170 79 HARMON COUNTY CONSERVATION DISTRICT 00072954 19401 3000001 3/26/2024 105.00 555170 63 HARMON COUNTY CONSERVATION DISTRICT 00072955 19401 3000001 3/26/2024	00072952	19401	3000001	3/26/2024	3,298.76	555170	05	ELLIS COUNTY CONSERVATION DISTRICT
00072952 19401 3000001 3/26/2024 3,931.35 555170 03 ELLIS COUNTY CONSERVATION DISTRICT 00072953 19401 3000001 3/26/2024 3,716.04 555170 05 PAYNE COUNTY CONSERVATION DISTRICT 00072954 19401 3000001 3/26/2024 3,491.25 555170 02 HARMON COUNTY CONSERVATION DISTRICT 00072954 19401 3000001 3/26/2024 210.00 555170 05 HARMON COUNTY CONSERVATION DISTRICT 00072954 19401 3000001 3/26/2024 210.00 555170 42 HARMON COUNTY CONSERVATION DISTRICT 00072954 19401 3000001 3/26/2024 126.48 555170 79 HARMON COUNTY CONSERVATION DISTRICT 00072954 19401 3000001 3/26/2024 105.00 555170 61 HARMON COUNTY CONSERVATION DISTRICT 00072954 19401 3000001 3/26/2024 105.00 555170 63 HARMON COUNTY CONSERVATION DISTRICT 00072955 19401 3000001 3/26/2024	00072952	19401	3000001	3/26/2024	645.90	555170	12	ELLIS COUNTY CONSERVATION DISTRICT
00072953 19401 3000001 3/26/2024 3,716.04 555170 05 PAYNE COUNTY CONSERVATION DISTRICT 00072954 19401 3000001 3/26/2024 3,491.25 555170 02 HARMON COUNTY CONSERVATION DISTRICT 00072954 19401 3000001 3/26/2024 3,765.08 555170 05 HARMON COUNTY CONSERVATION DISTRICT 00072954 19401 3000001 3/26/2024 210.00 555170 42 HARMON COUNTY CONSERVATION DISTRICT 00072954 19401 3000001 3/26/2024 126.48 555170 79 HARMON COUNTY CONSERVATION DISTRICT 00072954 19401 3000001 3/26/2024 105.00 555170 61 HARMON COUNTY CONSERVATION DISTRICT 00072954 19401 3000001 3/26/2024 105.00 555170 63 HARMON COUNTY CONSERVATION DISTRICT 00072955 19401 3000001 3/26/2024 178.00 555170 68 OTTAWA COUNTY CONSERVATION DISTRICT 00072955 19401 3000001 3/26/2024	00072952	19401	3000001	3/26/2024	5,641.03	555170	01	ELLIS COUNTY CONSERVATION DISTRICT
00072954 19401 300001 3/26/2024 3,491.25 555170 02 HARMON COUNTY CONSERVATION DISTRICT 00072954 19401 300001 3/26/2024 3,765.08 555170 05 HARMON COUNTY CONSERVATION DISTRICT 00072954 19401 300001 3/26/2024 210.00 555170 42 HARMON COUNTY CONSERVATION DISTRICT 00072954 19401 300001 3/26/2024 126.48 555170 79 HARMON COUNTY CONSERVATION DISTRICT 00072954 19401 300001 3/26/2024 105.00 555170 61 HARMON COUNTY CONSERVATION DISTRICT 00072954 19401 300001 3/26/2024 105.00 555170 63 HARMON COUNTY CONSERVATION DISTRICT 00072955 19401 3000001 3/26/2024 113.52 555170 68 OTTAWA COUNTY CONSERVATION DISTRICT 00072955 19401 3000001 3/26/2024 4,057.68 555170 65 OTTAWA COUNTY CONSERVATION DISTRICT 00072955 19401 3000001 3/26/2024	00072952	19401	3000001	3/26/2024	3,931.35	555170	03	ELLIS COUNTY CONSERVATION DISTRICT
00072954 19401 300001 3/26/2024 3,765.08 555170 05 HARMON COUNTY CONSERVATION DISTRICT 00072954 19401 3000001 3/26/2024 210.00 555170 42 HARMON COUNTY CONSERVATION DISTRICT 00072954 19401 3000001 3/26/2024 126.48 555170 79 HARMON COUNTY CONSERVATION DISTRICT 00072954 19401 3000001 3/26/2024 900.00 555170 61 HARMON COUNTY CONSERVATION DISTRICT 00072954 19401 3000001 3/26/2024 105.00 555170 63 HARMON COUNTY CONSERVATION DISTRICT 00072954 19401 3000001 3/26/2024 113.52 555170 71 HARMON COUNTY CONSERVATION DISTRICT 00072955 19401 3000001 3/26/2024 278.00 555170 68 OTTAWA COUNTY CONSERVATION DISTRICT 00072955 19401 3000001 3/26/2024 100.00 555170 62 OTTAWA COUNTY CONSERVATION DISTRICT 00072955 19401 3000001 3/26/2024	00072953	19401	3000001	3/26/2024	3,716.04	555170	05	PAYNE COUNTY CONSERVATION DISTRICT
00072954 19401 300001 3/26/2024 210.00 555170 42 HARMON COUNTY CONSERVATION DISTRICT 00072954 19401 3000001 3/26/2024 126.48 555170 79 HARMON COUNTY CONSERVATION DISTRICT 00072954 19401 3000001 3/26/2024 900.00 555170 61 HARMON COUNTY CONSERVATION DISTRICT 00072954 19401 3000001 3/26/2024 105.00 555170 63 HARMON COUNTY CONSERVATION DISTRICT 00072954 19401 3000001 3/26/2024 113.52 555170 71 HARMON COUNTY CONSERVATION DISTRICT 00072955 19401 3000001 3/26/2024 278.00 555170 68 OTTAWA COUNTY CONSERVATION DISTRICT 00072955 19401 3000001 3/26/2024 4,057.68 555170 62 OTTAWA COUNTY CONSERVATION DISTRICT 00072955 19401 3000001 3/26/2024 550.00 555170 63 OTTAWA COUNTY CONSERVATION DISTRICT 00072955 19401 3000001 3/26/2024	00072954	19401	3000001	3/26/2024	3,491.25	555170	02	HARMON COUNTY CONSERVATION DISTRICT
00072954194013000013/26/2024126.4855517079HARMON COUNTY CONSERVATION DISTRICT00072954194013000013/26/2024900.0055517061HARMON COUNTY CONSERVATION DISTRICT00072954194013000013/26/2024105.0055517063HARMON COUNTY CONSERVATION DISTRICT00072954194013000013/26/2024113.5255517071HARMON COUNTY CONSERVATION DISTRICT00072955194013000013/26/2024278.0055517068OTTAWA COUNTY CONSERVATION DISTRICT00072955194013000013/26/20244,057.6855517005OTTAWA COUNTY CONSERVATION DISTRICT000729551940130000013/26/20244,057.6855517062OTTAWA COUNTY CONSERVATION DISTRICT000729551940130000013/26/2024550.0055517063OTTAWA COUNTY CONSERVATION DISTRICT000729551940130000013/26/2024475.7055517069OTTAWA COUNTY CONSERVATION DISTRICT000729551940130000013/26/202472.0055517071OTTAWA COUNTY CONSERVATION DISTRICT000729561940130000013/26/202472.0055517071OTTAWA COUNTY CONSERVATION DISTRICT000729561940130000013/26/202472.0055517071OTTAWA COUNTY CONSERVATION DISTRICT00072956194013000013/26/2024412.9655517055HARPER COUNTY CONSERVA	00072954	19401	3000001	3/26/2024	3,765.08	555170	05	HARMON COUNTY CONSERVATION DISTRICT
00072954 19401 3000001 3/26/2024 900.00 555170 61 HARMON COUNTY CONSERVATION DISTRICT 00072954 19401 3000001 3/26/2024 105.00 555170 63 HARMON COUNTY CONSERVATION DISTRICT 00072954 19401 3000001 3/26/2024 113.52 555170 71 HARMON COUNTY CONSERVATION DISTRICT 00072955 19401 3000001 3/26/2024 278.00 555170 68 OTTAWA COUNTY CONSERVATION DISTRICT 00072955 19401 3000001 3/26/2024 4,057.68 555170 05 OTTAWA COUNTY CONSERVATION DISTRICT 00072955 19401 3000001 3/26/2024 100.00 555170 62 OTTAWA COUNTY CONSERVATION DISTRICT 00072955 19401 3000001 3/26/2024 550.00 555170 63 OTTAWA COUNTY CONSERVATION DISTRICT 00072955 19401 3000001 3/26/2024 550.00 555170 63 OTTAWA COUNTY CONSERVATION DISTRICT 00072955 19401 3000001 3/26/2024	00072954	19401	3000001	3/26/2024	210.00	555170	42	HARMON COUNTY CONSERVATION DISTRICT
00072954 19401 3000001 3/26/2024 105.00 555170 63 HARMON COUNTY CONSERVATION DISTRICT 00072954 19401 3000001 3/26/2024 113.52 555170 71 HARMON COUNTY CONSERVATION DISTRICT 00072955 19401 3000001 3/26/2024 278.00 555170 68 OTTAWA COUNTY CONSERVATION DISTRICT 00072955 19401 3000001 3/26/2024 4,057.68 555170 05 OTTAWA COUNTY CONSERVATION DISTRICT 00072955 19401 3000001 3/26/2024 4,057.68 555170 05 OTTAWA COUNTY CONSERVATION DISTRICT 00072955 19401 3000001 3/26/2024 100.00 555170 62 OTTAWA COUNTY CONSERVATION DISTRICT 00072955 19401 3000001 3/26/2024 475.70 555170 63 OTTAWA COUNTY CONSERVATION DISTRICT 00072955 19401 3000001 3/26/2024 475.70 555170 69 OTTAWA COUNTY CONSERVATION DISTRICT 00072955 19401 3000001 3/26/2024	00072954	19401	3000001	3/26/2024	126.48	555170	79	HARMON COUNTY CONSERVATION DISTRICT
00072954 19401 3000001 3/26/2024 113.52 555170 71 HARMON COUNTY CONSERVATION DISTRICT 00072955 19401 3000001 3/26/2024 278.00 555170 68 OTTAWA COUNTY CONSERVATION DISTRICT 00072955 19401 3000001 3/26/2024 4,057.68 555170 65 OTTAWA COUNTY CONSERVATION DISTRICT 00072955 19401 3000001 3/26/2024 100.00 555170 62 OTTAWA COUNTY CONSERVATION DISTRICT 00072955 19401 3000001 3/26/2024 550.00 555170 63 OTTAWA COUNTY CONSERVATION DISTRICT 00072955 19401 3000001 3/26/2024 475.70 555170 69 OTTAWA COUNTY CONSERVATION DISTRICT 00072955 19401 3000001 3/26/2024 72.00 555170 69 OTTAWA COUNTY CONSERVATION DISTRICT 00072956 19401 3000001 3/26/2024 72.00 555170 71 OTTAWA COUNTY CONSERVATION DISTRICT 00072956 19401 3000001 3/26/2024	00072954	19401	3000001	3/26/2024	900.00	555170	61	HARMON COUNTY CONSERVATION DISTRICT
00072955 19401 300001 3/26/2024 278.00 555170 68 OTTAWA COUNTY CONSERVATION DISTRICT 00072955 19401 300001 3/26/2024 4,057.68 555170 05 OTTAWA COUNTY CONSERVATION DISTRICT 00072955 19401 300001 3/26/2024 100.00 555170 62 OTTAWA COUNTY CONSERVATION DISTRICT 00072955 19401 3000001 3/26/2024 550.00 555170 63 OTTAWA COUNTY CONSERVATION DISTRICT 00072955 19401 3000001 3/26/2024 475.70 555170 69 OTTAWA COUNTY CONSERVATION DISTRICT 00072955 19401 3000001 3/26/2024 72.00 555170 69 OTTAWA COUNTY CONSERVATION DISTRICT 00072956 19401 3000001 3/26/2024 72.00 555170 71 OTTAWA COUNTY CONSERVATION DISTRICT 00072956 19401 3000001 3/26/2024 3,590.96 555170 05 HARPER COUNTY CONSERVATION DISTRICT 00072956 19401 3000001 3/26/2024	00072954	19401	3000001	3/26/2024	105.00	555170	63	HARMON COUNTY CONSERVATION DISTRICT
00072955 19401 300001 3/26/2024 4,057.68 555170 05 OTTAWA COUNTY CONSERVATION DISTRICT 00072955 19401 3000001 3/26/2024 100.00 555170 62 OTTAWA COUNTY CONSERVATION DISTRICT 00072955 19401 3000001 3/26/2024 550.00 555170 63 OTTAWA COUNTY CONSERVATION DISTRICT 00072955 19401 3000001 3/26/2024 475.70 555170 69 OTTAWA COUNTY CONSERVATION DISTRICT 00072955 19401 3000001 3/26/2024 72.00 555170 69 OTTAWA COUNTY CONSERVATION DISTRICT 00072955 19401 3000001 3/26/2024 72.00 555170 71 OTTAWA COUNTY CONSERVATION DISTRICT 00072956 19401 3000001 3/26/2024 3,590.96 555170 05 HARPER COUNTY CONSERVATION DISTRICT 00072956 19401 3000001 3/26/2024 412.96 555170 12 HARPER COUNTY CONSERVATION DISTRICT	00072954	19401	3000001	3/26/2024	113.52	555170	71	HARMON COUNTY CONSERVATION DISTRICT
00072955 19401 300001 3/26/2024 100.00 555170 62 OTTAWA COUNTY CONSERVATION DISTRICT 00072955 19401 300001 3/26/2024 550.00 555170 63 OTTAWA COUNTY CONSERVATION DISTRICT 00072955 19401 300001 3/26/2024 475.70 555170 69 OTTAWA COUNTY CONSERVATION DISTRICT 00072955 19401 3000001 3/26/2024 72.00 555170 71 OTTAWA COUNTY CONSERVATION DISTRICT 00072956 19401 3000001 3/26/2024 3,590.96 555170 05 HARPER COUNTY CONSERVATION DISTRICT 00072956 19401 3000001 3/26/2024 412.96 555170 12 HARPER COUNTY CONSERVATION DISTRICT	00072955	19401	3000001	3/26/2024	278.00	555170	68	OTTAWA COUNTY CONSERVATION DISTRICT
00072955 19401 300001 3/26/2024 550.00 555170 63 OTTAWA COUNTY CONSERVATION DISTRICT 00072955 19401 3000001 3/26/2024 475.70 555170 69 OTTAWA COUNTY CONSERVATION DISTRICT 00072955 19401 3000001 3/26/2024 72.00 555170 71 OTTAWA COUNTY CONSERVATION DISTRICT 00072956 19401 3000001 3/26/2024 3,590.96 555170 05 HARPER COUNTY CONSERVATION DISTRICT 00072956 19401 3000001 3/26/2024 412.96 555170 12 HARPER COUNTY CONSERVATION DISTRICT	00072955	19401	3000001	3/26/2024	4,057.68	555170	05	OTTAWA COUNTY CONSERVATION DISTRICT
00072955 19401 300001 3/26/2024 475.70 555170 69 OTTAWA COUNTY CONSERVATION DISTRICT 00072955 19401 3000001 3/26/2024 72.00 555170 71 OTTAWA COUNTY CONSERVATION DISTRICT 00072956 19401 3000001 3/26/2024 3,590.96 555170 05 HARPER COUNTY CONSERVATION DISTRICT 00072956 19401 3000001 3/26/2024 412.96 555170 12 HARPER COUNTY CONSERVATION DISTRICT	00072955	19401	3000001	3/26/2024	100.00	555170	62	OTTAWA COUNTY CONSERVATION DISTRICT
00072955 19401 3000001 3/26/2024 72.00 555170 71 OTTAWA COUNTY CONSERVATION DISTRICT 00072956 19401 3000001 3/26/2024 3,590.96 555170 05 HARPER COUNTY CONSERVATION DISTRICT 00072956 19401 3000001 3/26/2024 412.96 555170 12 HARPER COUNTY CONSERVATION DISTRICT	00072955	19401	3000001	3/26/2024	550.00	555170	63	OTTAWA COUNTY CONSERVATION DISTRICT
00072955 19401 3000001 3/26/2024 72.00 555170 71 OTTAWA COUNTY CONSERVATION DISTRICT 00072956 19401 3000001 3/26/2024 3,590.96 555170 05 HARPER COUNTY CONSERVATION DISTRICT 00072956 19401 3000001 3/26/2024 412.96 555170 12 HARPER COUNTY CONSERVATION DISTRICT	00072955	19401	3000001	3/26/2024	475.70	555170	69	OTTAWA COUNTY CONSERVATION DISTRICT
00072956 19401 3000001 3/26/2024 3,590.96 555170 05 HARPER COUNTY CONSERVATION DISTRICT 00072956 19401 3000001 3/26/2024 412.96 555170 12 HARPER COUNTY CONSERVATION DISTRICT	00072955	19401	3000001		72.00	555170	71	OTTAWA COUNTY CONSERVATION DISTRICT
00072956 19401 3000001 3/26/2024 412.96 555170 12 HARPER COUNTY CONSERVATION DISTRICT	00072956						05	
	00072956						12	
	00072957	19401	3000001	3/26/2024	691.63	555170	84	KIOWA COUNTY CONSERVATION DISTRICT NO 76

Voucher	Fund	Department	Date	Amount	Account	Sub	Vendor Name
00072957	19401	3000001	3/26/2024	5,037.32	555170	06	KIOWA COUNTY CONSERVATION DISTRICT NO 76
00072957	19401	3000001	3/26/2024	3,479.30	555170	05	KIOWA COUNTY CONSERVATION DISTRICT NO 76
00072957	19401	3000001	3/26/2024	1,817.13	555170	94	KIOWA COUNTY CONSERVATION DISTRICT NO 76
00072958	19401	3000001	3/26/2024	118.00	555170	80	WOODS COUNTY CONSERVATION DISTRICT
00072958	19401	3000001	3/26/2024	46.11	555170	20	WOODS COUNTY CONSERVATION DISTRICT
00072958	19401	3000001	3/26/2024	117.02	555170	26	WOODS COUNTY CONSERVATION DISTRICT
00072958	19401	3000001	3/26/2024	100.00	555170	62	WOODS COUNTY CONSERVATION DISTRICT
00072958	19401	3000001	3/26/2024	102.29	555170	71	WOODS COUNTY CONSERVATION DISTRICT
00072958	19401	3000001	3/26/2024	22.43	555170	71	WOODS COUNTY CONSERVATION DISTRICT
00072958	19401	3000001	3/26/2024	29.63	555170 555170	80 81	WOODS COUNTY CONSERVATION DISTRICT
00072958 00072958	19401 19401	3000001 3000001	3/26/2024 3/26/2024	416.04 50.00	555170	92	WOODS COUNTY CONSERVATION DISTRICT WOODS COUNTY CONSERVATION DISTRICT
00072958	19401	3000001	3/26/2024	3,190.22	555170	05	WOODS COUNTY CONSERVATION DISTRICT
00072958	19401	3000001	3/26/2024	1,143.24	555170	94	WOODS COUNTY CONSERVATION DISTRICT
00072960	19401	3000001	3/26/2024	121.09	555170	26	ATOKA COUNTY CONSERVATION DISTRICT
00072959	19401	3000001	3/26/2024	3,431.83	555170	02	PITTSBURG COUNTY CONSERVATION DISTRICT
00072959	19401	3000001	3/26/2024	4,817.08	555170	05	PITTSBURG COUNTY CONSERVATION DISTRICT
00072959	40000	3000001	3/26/2024	3,593.83	555170	08	PITTSBURG COUNTY CONSERVATION DISTRICT
00072960	19401	3000001	3/26/2024	3,938.36	555170	05	ATOKA COUNTY CONSERVATION DISTRICT
00072960	19401	3000001	3/26/2024	3,377.67	555170	07	ATOKA COUNTY CONSERVATION DISTRICT
00072960	19401	3000001	3/26/2024	93.89	555170	60	ATOKA COUNTY CONSERVATION DISTRICT
00072960	19401	3000001	3/26/2024	90.00	555170	71	ATOKA COUNTY CONSERVATION DISTRICT
00072960	19401	3000001	3/26/2024	660.00	555170	84	ATOKA COUNTY CONSERVATION DISTRICT
00072962	19401	3000001	3/26/2024	3,367.90	555170	05	BEAVER COUNTY CONSERVATION DISTRICT
00072961	19401	3000001	3/26/2024	3,369.28	555170	05	UPPER WASHITA CONSERVATION DISTRICT
00072961	19401	3000001	3/26/2024	1,214.30	555170	12	UPPER WASHITA CONSERVATION DISTRICT
00072961	19401	3000001	3/26/2024	3,800.18	555170	06	UPPER WASHITA CONSERVATION DISTRICT
00072962	19401	3000001	3/26/2024	50.59	555170	80	BEAVER COUNTY CONSERVATION DISTRICT
00072962	19401	3000001	3/26/2024	92.09	555170	82	BEAVER COUNTY CONSERVATION DISTRICT
00072963	19401	3000001	3/26/2024	3,750.22	555170	05	LITTLE RIVER CONSERVATION DISTRICT
00072963	19401	3000001	3/26/2024	85.90	555170	26	LITTLE RIVER CONSERVATION DISTRICT
00072963	19401	3000001	3/26/2024	3,056.05	555170	02	LITTLE RIVER CONSERVATION DISTRICT
00072991	19401	300001	3/28/2024	2,699.86	555170	05	CREEK COUNTY CONSERVATION DISTRICT
00072991	19401	3000001	3/28/2024	3,362.67	555170	07	CREEK COUNTY CONSERVATION DISTRICT
00072991	19401	3000001	3/28/2024	1,817.13	555170	94	CREEK COUNTY CONSERVATION DISTRICT
00072991	19401	3000001	3/28/2024	116.54	555170	26	CREEK COUNTY CONSERVATION DISTRICT CREEK COUNTY CONSERVATION DISTRICT
00072991 00072991	19401 19401	3000001 3000001	3/28/2024	450.00 313.00	555170 555170	63 68	CREEK COUNTY CONSERVATION DISTRICT
00072991	19401 19401	3000001	3/28/2024 3/28/2024	89.00	555170	08 70	CREEK COUNTY CONSERVATION DISTRICT
00072991	19401 19401	3000001	3/28/2024	62.16	555170	70	CREEK COUNTY CONSERVATION DISTRICT
00072996	40000	3000001	3/28/2024	1,300.00	555170	/1	LINCOLN COUNTY CONSERVATION DISTRICT
00073001	40000 19401	3000001	3/29/2024	3,368.21	555170	05	ALFALFA COUNTY CONSERVATION DISTRICT
00073002	19401	3000001	3/29/2024	450.00	555170	63	MAYES COUNTY CONSERVATION DISTRICT
00073002	19401	3000001	3/29/2024	158.00	555170	63	MAYES COUNTY CONSERVATION DISTRICT
00073002	19401	3000001	3/29/2024	205.84	555170	69	MAYES COUNTY CONSERVATION DISTRICT
00073002	19401	3000001	3/29/2024	2.60	555170	80	MAYES COUNTY CONSERVATION DISTRICT
00073002	19401	3000001	3/29/2024	3,217.59	555170	05	MAYES COUNTY CONSERVATION DISTRICT
00073017	19401	3000001	4/2/2024	592.00	555170	90	OTTAWA COUNTY CONSERVATION DISTRICT
00073016	19401	3000001	4/2/2024	1,776.00	555170	90	PITTSBURG COUNTY CONSERVATION DISTRICT
00073012	19401	3000001	4/2/2024	755.00	555170	90	PONTOTOC COUNTY C D
00073013	19401	3000001	4/2/2024	900.00	555170	90	NORTH CADDO CONSERVATION DISTRICT
00073014	19401	3000001	4/2/2024	312.00	555170	90	WEST CADDO CONSERVATION DISTRICT
00073015	19401	3000001	4/2/2024	1,045.00	555170		PAYNE COUNTY CONSERVATION DISTRICT
00073020	19401	3000001	4/2/2024	4,035.54	555170	05	SOUTH CADDO CONS DISTRICT
00073020	19401	3000001	4/2/2024	1,085.11	555170	12	SOUTH CADDO CONS DISTRICT

00073019 19401 3000001 4/2/2024 296.00 555170 90 TILLMAN COUNTY CONSERVATION DISTRUT 00073021 19401 3000001 4/5/2024 3,143.42 555170 95 OKLAHOMA COUNTY CONSERVATION DISTRUT 00073047 19401 3000001 4/5/2024 3,759.67 555170 95 CENTRAL IN CANADIAN RIVER CONSERVATION DISTRUT 00073048 19401 3000001 4/5/2024 3,756.67 555170 95 OSAGE COUNTY CONSERVATION DISTRUT 00073049 19401 3000001 4/5/2024 73.61 555170 67 TULSA COUNTY CONSERVATION DISTRUT 00073049 19401 3000001 4/5/2024 73.21 555170 67 TULSA COUNTY CONSERVATION DISTRUT 00073049 19401 3000001 4/5/2024 51.42 55170 67 TULSA COUNTY CONSERVATION DISTRUT 00073049 19401 3000001 4/5/2024 51.43 55170 68 TULSA COUNTY CONSERVATION DISTRUT 00073050 19401 3000001 4/5/2024 3	Voucher	Fund	Department	Date	Amount	Account	Sub	Vendor Name
00073021 19401 3000001 4/2/2024 3,143.42 555170 05 OKLAHOMA COUNTY CONSERVATION DIST 00073047 19401 3000001 4/5/2024 3,549.91 555170 05 CENTRAL N CANADIAN RIVER CONSERVATION DIST 00073048 19401 3000001 4/5/2024 3,756.97 555170 05 OSAGE COUNTY CONSERVATION DISTRICT 00073049 19401 3000001 4/5/2024 3,756.67 555170 05 TULSA COUNTY CONSERVATION DISTRICT 00073049 19401 3000001 4/5/2024 73.21 555170 65 TULSA COUNTY CONSERVATION DISTRICT 00073049 19401 3000001 4/5/2024 1146.66 555170 67 TULSA COUNTY CONSERVATION DISTRICT 00073049 19401 3000001 4/5/2024 5174 55 7 7 TULSA COUNTY CONSERVATION DISTRICT 00073050 19401 3000001 4/5/2024 120.42 555170 80 MAIOR COUNTY CONSERVATION DISTRICT 00073050 19401 30000001 4/5/2024<								
0073047 19401 3000001 4/5/2024 3,799.96 555170 05 CENTRAL N CANADIAN RIVER CONSERVATION 0073047 19401 3000001 4/5/2024 3,756.57 050 CENTRAL N CANADIAN RIVER CONSERVATION 0073048 40000 3000001 4/5/2024 3,756.57 555170 05 OSAGE COUNTY CONSERVATION DISTRICT 0073049 19401 3000001 4/5/2024 12,966 555170 05 TULSA COUNTY CONSERVATION DISTRICT 0073049 19401 3000001 4/5/2024 126.66 555170 67 TULSA COUNTY CONSERVATION DISTRICT 0073049 19401 3000001 4/5/2024 116.66 555170 67 TULSA COUNTY CONSERVATION DISTRICT 0073050 19401 3000001 4/5/2024 13.815 555170 86 MAJOR COUNTY CONSERVATION DISTRICT 0073050 19401 3000001 4/5/2024 13.815 555170 86 MAJOR COUNTY CONSERVATION DISTRICT 0073050 19401 3000001 4/5/2024 13.812 555170<								
00073047 19401 3000001 4/5/2024 3,752.67 555170 09 CENTEAL CANADAN RIVER CONSERVATION DISTRICT 00073048 19401 3000001 4/5/2024 3,756.57 555170 05 OSAGE COUNTY CONSERVATION DISTRICT 00073049 19401 3000001 4/5/2024 3,756.57 555170 05 TULSA COUNTY CONSERVATION DISTRICT 00073049 19401 3000001 4/5/2024 73.21 555170 65 TULSA COUNTY CONSERVATION DISTRICT 00073049 19401 3000001 4/5/2024 17.42 555170 69 TULSA COUNTY CONSERVATION DISTRICT 00073049 19401 3000001 4/5/2024 5.5170 80 MAIOR COUNTY CONSERVATION DISTRICT 00073050 19401 3000001 4/5/2024 5.5170 84 MAIOR COUNTY CONSERVATION DISTRICT 00073050 19401 3000001 4/5/2024 1,481.21 555170 84 MAIOR COUNTY CONSERVATION DISTRICT 00073051 19401 3000001 4/5/2024 1,491.21 555170					-			
0073048 19401 3000001 4/5/2024 3,756.57 555170 05 OSAGE COUNTY CONSERVATION DISTRICT 00073049 19401 3000001 4/5/2024 3,756.57 555170 05 TULSA COUNTY CONSERVATION DISTRICT 00073049 19401 3000001 4/5/2024 120.43 555170 05 TULSA COUNTY CONSERVATION DISTRICT 00073049 19401 3000001 4/5/2024 17.42 555170 69 TULSA COUNTY CONSERVATION DISTRICT 00073049 19401 3000001 4/5/2024 517.42 555170 74 TULSA COUNTY CONSERVATION DISTRICT 00073050 19401 3000001 4/5/2024 517.42 555170 80 MAJOR COUNTY CONSERVATION DISTRICT 00073050 19401 3000001 4/5/2024 136.93 555170 80 MAJOR COUNTY CONSERVATION DISTRICT 00073050 19401 3000001 4/5/2024 3,60.36 55170 80 MAJOR COUNTY CONSERVATION DISTRICT 00073050 40000 3000001 4/5/2024 1,40.91.2					-			
0073048 40000 3000001 4/5/2024 3,756.57 555170 08 OSAGE COUNTY CONSERVATION DISTRICT 00073049 19401 3000001 4/5/2024 73.21 555170 05 TULSA COUNTY CONSERVATION DISTRICT 00073049 19401 3000001 4/5/2024 73.21 555170 65 TULSA COUNTY CONSERVATION DISTRICT 00073049 19401 3000001 4/5/2024 106.46 555170 69 TULSA COUNTY CONSERVATION DISTRICT 00073049 19401 3000001 4/5/2024 57.54 555170 69 TULSA COUNTY CONSERVATION DISTRICT 00073050 19401 3000001 4/5/2024 1,481.21 555170 84 MAJOR COUNTY CONSERVATION DISTRICT 00073050 19401 3000001 4/5/2024 1,492.21 555170 84 MAJOR COUNTY CONSERVATION DISTRICT 00073050 19401 3000001 4/5/2024 1,492.11 555170 84 MAJOR COUNTY CONSERVATION DISTRICT 00073051 40000 3000001 4/5/2024 3,060.5					-			
00073049 19401 3000001 4/5/2024 3,795.06 555170 05 TULSA COUNTY CONSERVATION DISTRICT 00073049 19401 3000001 4/5/2024 120.43 555170 65 TULSA COUNTY CONSERVATION DISTRICT 00073049 19401 3000001 4/5/2024 106.46 555170 69 TULSA COUNTY CONSERVATION DISTRICT 00073049 19401 3000001 4/5/2024 55170 69 TULSA COUNTY CONSERVATION DISTRICT 00073050 19401 3000001 4/5/2024 4,131.85 555170 80 MAJOR COUNTY CONSERVATION DISTRICT 00073050 19401 3000001 4/5/2024 4,131.85 555170 80 MAJOR COUNTY CONSERVATION DISTRICT 00073050 19401 3000001 4/5/2024 139.83 555170 80 MAJOR COUNTY CONSERVATION DISTRICT 00073057 40000 3000001 4/5/2024 2,000.00 555170 9 MAJOR COUNTY CONSERVATION DISTRICT 00073051 19401 3000001 4/5/2024 3,000.00 555					-			
00073049 19401 3000001 4/5/2024 72.21 S55170 65 TULSA COUNTY CONSERVATION DISTRICT 00073049 19401 3000001 4/5/2024 146.46 555170 65 TULSA COUNTY CONSERVATION DISTRICT 00073049 19401 3000001 4/5/2024 146.66 555170 69 TULSA COUNTY CONSERVATION DISTRICT 00073049 19401 3000001 4/5/2024 57.54 555170 05 MAIOR COUNTY CONSERVATION DISTRICT 00073050 19401 3000001 4/5/2024 4,131.85 555170 05 MAIOR COUNTY CONSERVATION DISTRICT 00073050 19401 3000001 4/5/2024 1,491.21 555170 90 MAIOR COUNTY CONSERVATION DISTRICT 00073056 40000 3000001 4/5/2024 2,000.00 555170 99 MAIOR COUNTY CONSERVATION DISTRICT 00073056 40000 3000001 4/5/2024 2,000.00 555170 99 MAIOR COUNTY CONSERVATION DISTRICT 00073061 19401 3000001 4/9/2024 480.0					-			
00073049 19401 3000001 4/5/2024 73.21 555170 65 TULSA COUNTY CONSERVATION DISTRICT 00073049 19401 3000001 4/5/2024 106.46 555170 69 TULSA COUNTY CONSERVATION DISTRICT 00073049 19401 3000001 4/5/2024 517.42 555170 74 TULSA COUNTY CONSERVATION DISTRICT 00073050 19401 3000001 4/5/2024 4,131.85 555170 05 MAIOR COUNTY CONSERVATION DISTRICT 00073050 19401 3000001 4/5/2024 4,149.21 555170 08 MAIOR COUNTY CONSERVATION DISTRICT 00073050 19401 3000001 4/5/2024 1,383 555170 98 MAIOR COUNTY CONSERVATION DISTRICT 00073057 40000 3000001 4/5/2024 2,000.00 555170 99 MAISTOR COUNTY CONSERVATION DISTRICT 00073054 40000 3000001 4/5/2024 3,400.00 555170 99 MAISTOR COUNTY CONSERVATION DISTRICT 00073061 19401 3000001 4/9/2024 3					-			
00073049 19401 3000001 4/5/2024 106.46 555170 69 TULSA COUNTY CONSERVATION DISTRICT 00073049 19401 3000001 4/5/2024 57.54 555170 69 TULSA COUNTY CONSERVATION DISTRICT 00073049 19401 3000001 4/5/2024 57.54 555170 80 TULSA COUNTY CONSERVATION DISTRICT 00073050 19401 3000001 4/5/2024 3,602.96 555170 80 MAIOR COUNTY CONSERVATION DISTRICT 00073050 19401 3000001 4/5/2024 1,49.121 555170 84 MAIOR COUNTY CONSERVATION DISTRICT 00073056 40000 3000001 4/5/2024 2,000.00 555170 99 MAIOR COUNTY CONSERVATION DISTRICT 00073054 40000 3000001 4/5/2024 3,400.00 555170 99 MAIOR COUNTY CONSERVATION DISTRICT 00073051 19401 3000001 4/9/2024 3,056.86 555170 60 NORTH CADDO CONSERVATION DISTRICT 00073061 19401 3000001 4/9/2024 176.								
0073049 19401 3000001 4/5/2024 114.6.06 555170 69 TULSA COUNTY CONSERVATION DISTRICT 00073049 19401 3000001 4/5/2024 57.54 555170 74 TULSA COUNTY CONSERVATION DISTRICT 00073050 19401 3000001 4/5/2024 4,131.85 555170 05 MAJOR COUNTY CONSERVATION DISTRICT 00073050 19401 3000001 4/5/2024 1,491.21 555170 84 MAJOR COUNTY CONSERVATION DISTRICT 00073050 40000 3000001 4/5/2024 1,39.83 555170 84 MAJOR COUNTY CONSERVATION DISTRICT 00073057 40000 3000001 4/5/2024 2,000.00 555170 99 MAJOR COUNTY CONSERVATION DISTRICT 00073061 19401 3000001 4/9/2024 3,655.68 555170 99 JOHNSTON COUNTY CONSERVATION DISTRICT 00073061 19401 3000001 4/9/2024 3,655.68 555170 60 NORTH CADDC CONSERVATION DISTRICT 00073061 19401 3000001 4/9/2024 <t< td=""><td></td><td></td><td></td><td></td><td></td><td></td><td></td><td></td></t<>								
00073049 19401 3000001 4/5/2024 517.42 555170 74 TULSA COUNTY CONSERVATION DISTRICT 00073049 19401 3000001 4/5/2024 57.54 555170 80 TULSA COUNTY CONSERVATION DISTRICT 00073050 19401 3000001 4/5/2024 1,601.2 555170 84 MAJOR COUNTY CONSERVATION DISTRICT 00073050 19401 3000001 4/5/2024 1,901.2 555170 84 MAJOR COUNTY CONSERVATION DISTRICT 00073056 40000 3000001 4/5/2024 2,000.00 555170 99 MAJOR COUNTY CONSERVATION DISTRICT 00073056 40000 3000001 4/5/2024 3,400.00 555170 99 JOHNSTON COUNTY CONSERVATION DISTRICT 00073061 19401 3000001 4/9/2024 480.00 555170 60 NORTH CADDC CONSERVATION DISTRICT 00073061 19401 3000001 4/9/2024 176.15 555170 61 NORTH CADDC CONSERVATION DISTRICT 00073061 19401 3000001 4/9/2024 133.8								
00073049 19401 3000001 4/5/2024 57.54 555170 80 TULSA COUNTY CONSERVATION DISTRICT 00073050 19401 3000001 4/5/2024 4,131.85 555170 05 MAJOR COUNTY CONSERVATION DISTRICT 00073050 19401 3000001 4/5/2024 1,491.21 555170 84 MAJOR COUNTY CONSERVATION DISTRICT 00073056 40000 3000001 4/5/2024 2,000.00 555170 99 MAJOR COUNTY CONSERVATION DISTRICT 00073057 40000 3000001 4/5/2024 2,000.00 555170 99 MAJOR COUNTY CONSERVATION DISTRICT 00073061 19401 3000001 4/9/2024 3,055.68 555170 60 NORTH CADDC CONSERVATION DISTRICT 00073061 19401 3000001 4/9/2024 176.15 555170 71 NORTH CADDC CONSERVATION DISTRICT 00073061 19401 3000001 4/9/2024 176.15 555170 71 NORTH CADDC CONSERVATION DISTRICT 00073061 19401 30000001 4/9/2024 137.								
00073050 19401 3000001 4/5/2024 4,131.85 555170 05 MAIOR COUNTY CONSERVATION DISTRICT 00073050 19401 3000001 4/5/2024 1,391.21 555170 84 MAIOR COUNTY CONSERVATION DISTRICT 00073050 40000 3000001 4/5/2024 1,393.3 555170 84 MAIOR COUNTY CONSERVATION DISTRICT 00073057 40000 3000001 4/5/2024 2,000.00 555170 99 MAIOR COUNTY CONSERVATION DISTRICT 00073057 40000 3000001 4/5/2024 2,000.00 555170 99 MAIOR COUNTY CONSERVATION DISTRICT 00073061 19401 3000001 4/9/2024 48.00 555170 60 NORTH CADDO CONSERVATION DISTRICT 00073061 19401 3000001 4/9/2024 176.15 555170 71 NORTH CADDO CONSERVATION DISTRICT 00073061 19401 3000001 4/9/2024 176.15 555170 72 NORTH CADDO CONSERVATION DISTRICT 00073061 19401 3000001 4/9/2024 176.15								
00073050 19401 3000001 4/5/2024 3,602.96 555170 08 MAIOR COUNTY CONSERVATION DISTRICT 00073050 19401 3000001 4/5/2024 1338.3 555170 84 MAIOR COUNTY CONSERVATION DISTRICT 00073056 40000 3000001 4/5/2024 2,000.00 555170 99 MAIOR COUNTY CONSERVATION DISTRICT 00073056 40000 3000001 4/5/2024 3,000.00 555170 99 MAIOR COUNTY CONSERVATION DISTRICT 00073061 19401 3000001 4/9/2024 48.00 555170 61 NORTH CADDO CONSERVATION DISTRICT 00073061 19401 3000001 4/9/2024 176.15 555170 63 NORTH CADDO CONSERVATION DISTRICT 00073061 19401 3000001 4/9/2024 176.15 555170 71 NORTH CADDO CONSERVATION DISTRICT 00073061 19401 3000001 4/9/2024 136.00 555170 72 NORTH CADDO CONSERVATION DISTRICT 00073061 19401 30000001 4/9/2024 137.45 <td></td> <td></td> <td></td> <td></td> <td></td> <td></td> <td></td> <td></td>								
00073050 19401 3000001 4/5/2024 1,491.21 555170 84 MAIOR COUNTY CONSERVATION DISTRICT 00073050 40000 3000001 4/5/2024 139.83 555170 99 WASHTA COUNTY CONSERVATION DISTRICT 00073057 40000 3000001 4/5/2024 2,000.00 555170 99 MAIOR COUNTY CONSERVATION DISTRICT 00073051 194001 3000001 4/5/2024 4,80.00 555170 60 NORTH CADDO CONSERVATION DISTRICT 00073061 19401 3000001 4/9/2024 450.00 555170 61 NORTH CADDO CONSERVATION DISTRICT 00073061 19401 3000001 4/9/2024 176.15 555170 71 NORTH CADDO CONSERVATION DISTRICT 00073061 19401 3000001 4/9/2024 176.15 555170 72 NORTH CADDO CONSERVATION DISTRICT 00073061 19401 3000001 4/9/2024 137.44 555170 81 NORTH CADDO CONSERVATION DISTRICT 00073061 19401 30000001 4/9/2024 137.44 </td <td></td> <td></td> <td></td> <td></td> <td></td> <td></td> <td></td> <td></td>								
00073050 40000 3000001 4/s/2024 139.83 555170 86 MAJOR COUNTY CONSERVATION DISTRICT 00073056 40000 3000001 4/s/2024 2,000.00 555170 99 WASHITA COUNTY CONSERVATION DISTRICT 00073057 40000 3000001 4/s/2024 3,400.00 555170 99 JAIOR COUNTY CONSERVATION DISTRICT 00073051 19401 3000001 4/s/2024 48.00 555170 60 NORTH CADDO CONSERVATION DISTRICT 00073061 19401 3000001 4/s/2024 176.15 555170 63 NORTH CADDO CONSERVATION DISTRICT 00073061 19401 3000001 4/s/2024 176.15 555170 72 NORTH CADDO CONSERVATION DISTRICT 00073061 19401 3000001 4/s/2024 137.44 555170 80 NORTH CADDO CONSERVATION DISTRICT 00073061 19401 3000001 4/s/2024 137.44 555170 80 NORTH CADDO CONSERVATION DISTRICT 00073061 19401 3000001 4/s/2024 135.55170 </td <td></td> <td></td> <td></td> <td></td> <td>-</td> <td></td> <td></td> <td></td>					-			
00073056 40000 3000001 4/5/2024 2,000.00 555170 99 WASHITA COUNTY CONSERVATION DISTRICT 00073057 40000 3000001 4/5/2024 2,000.00 555170 99 MAIOR COUNTY CONSERVATION DISTRICT 00073058 40000 3000001 4/9/2024 48.00 555170 60 NORTH CADDO CONSERVATION DISTRICT 00073061 19401 3000001 4/9/2024 450.00 555170 61 NORTH CADDO CONSERVATION DISTRICT 00073061 19401 3000001 4/9/2024 176.15 555170 71 NORTH CADDO CONSERVATION DISTRICT 00073061 19401 3000001 4/9/2024 137.44 555170 81 NORTH CADDO CONSERVATION DISTRICT 00073061 19401 3000001 4/9/2024 137.44 555170 81 NORTH CADDO CONSERVATION DISTRICT 00073061 19401 3000001 4/9/2024 59.35 555170 80 NORTH CADDO CONSERVATION DISTRICT 00073061 19401 3000001 4/9/2024 555170					-			
00073057 40000 300001 4/5/2024 2,000.00 555170 99 MAJOR COUNTY CONSERVATION DISTRICT 00073061 19401 3000001 4/5/2024 3,400.00 555170 60 NORTH CADDO CONSERVATION DISTRICT 00073061 19401 3000001 4/9/2024 48.00 555170 60 NORTH CADDO CONSERVATION DISTRICT 00073061 19401 3000001 4/9/2024 450.00 555170 63 NORTH CADDO CONSERVATION DISTRICT 00073061 19401 3000001 4/9/2024 136.00 555170 72 NORTH CADDO CONSERVATION DISTRICT 00073061 19401 3000001 4/9/2024 137.44 555170 80 NORTH CADDO CONSERVATION DISTRICT 00073061 19401 3000001 4/9/2024 535 555170 80 NORTH CADDO CONSERVATION DISTRICT 00073061 19401 3000001 4/9/2024 535 555170 81 NORTH CADDO CONSERVATION DISTRICT 00073061 19401 3000001 4/9/2024 555170 <t< td=""><td></td><td></td><td></td><td></td><td></td><td></td><td></td><td></td></t<>								
00073058 40000 300001 4/5/2024 3,400.00 555170 99 JOHNSTON COUNTY CONSERVATION DISTR 00073061 19401 3000001 4/9/2024 48.00 555170 60 NORTH CADDC CONSERVATION DISTRICT 00073061 19401 3000001 4/9/2024 450.00 555170 63 NORTH CADDC CONSERVATION DISTRICT 00073061 19401 3000001 4/9/2024 176.15 555170 71 NORTH CADDC CONSERVATION DISTRICT 00073061 19401 3000001 4/9/2024 136.00 555170 80 NORTH CADDC CONSERVATION DISTRICT 00073061 19401 3000001 4/9/2024 137.44 555170 81 NORTH CADDC CONSERVATION DISTRICT 00073061 19401 3000001 4/9/2024 59.55 555170 81 NORTH CADDC CONSERVATION DISTRICT 00073061 19401 3000001 4/9/2024 555170 10 NORTH CADDC CONSERVATION DISTRICT 00073062 19401 3000001 4/9/2024 5,622.80 555170					-			
00073061 19401 3000001 4/9/2024 48.00 555170 60 NORTH CADDO CONSERVATION DISTRICT 00073061 19401 3000001 4/9/2024 3,055,68 55170 63 NORTH CADDO CONSERVATION DISTRICT 00073061 19401 3000001 4/9/2024 176,15 555170 71 NORTH CADDO CONSERVATION DISTRICT 00073061 19401 3000001 4/9/2024 176,15 555170 72 NORTH CADDO CONSERVATION DISTRICT 00073061 19401 3000001 4/9/2024 137,44 555170 80 NORTH CADDO CONSERVATION DISTRICT 00073061 19401 3000001 4/9/2024 137,44 555170 81 NORTH CADDO CONSERVATION DISTRICT 00073061 19401 3000001 4/9/2024 138,83 555170 80 NORTH CADDO CONSERVATION DISTRICT 00073062 19401 3000001 4/9/2024 1,017.29 555170 12 NORTH FORK OF RED RIVER CONSERVATION DISTRICT 00073062 19401 3000001 4/9/2024 3,275					,			
00073061 19401 3000001 4/9/2024 3,055.68 555170 05 NORTH CADDO CONSERVATION DISTRICT 00073061 19401 3000001 4/9/2024 176.15 555170 71 NORTH CADDO CONSERVATION DISTRICT 00073061 19401 3000001 4/9/2024 176.15 555170 72 NORTH CADDO CONSERVATION DISTRICT 00073061 19401 3000001 4/9/2024 137.44 555170 80 NORTH CADDO CONSERVATION DISTRICT 00073061 19401 3000001 4/9/2024 137.44 555170 80 NORTH CADDO CONSERVATION DISTRICT 00073061 19401 3000001 4/9/2024 139.83 555170 80 NORTH CADDO CONSERVATION DISTRICT 00073061 40000 3000001 4/9/2024 1,017.29 555170 10 NORTH CADDO CONSERVATION DISTRICT 00073062 19401 3000001 4/9/2024 3,275.55 555170 10 NORTH FORK OF RED RIVER CONSERVATION DISTRICT 00073062 19401 3000001 4/9/2024 3					-			
00073061 19401 3000001 4/9/2024 450.00 555170 63 NORTH CADDO CONSERVATION DISTRICT 00073061 19401 3000001 4/9/2024 176.15 555170 71 NORTH CADDO CONSERVATION DISTRICT 00073061 19401 3000001 4/9/2024 136.00 555170 72 NORTH CADDO CONSERVATION DISTRICT 00073061 19401 3000001 4/9/2024 137.44 555170 81 NORTH CADDO CONSERVATION DISTRICT 00073061 19401 3000001 4/9/2024 5.9.35 555170 82 NORTH CADDO CONSERVATION DISTRICT 00073061 19401 3000001 4/9/2024 5,622.80 555170 86 NORTH CADDO CONSERVATION DISTRICT 00073062 19401 3000001 4/9/2024 5,622.80 555170 10 NORTH FORK OF RED RIVER CONSERVATION DISTRICT 00073062 19401 3000001 4/9/2024 3,275.55 555170 10 NORTH FORK OF RED RIVER CONSERVATION 00073063 19401 3000001 4/9/2024 <t< td=""><td></td><td></td><td></td><td></td><td></td><td></td><td></td><td></td></t<>								
00073061 19401 3000001 4/9/2024 176.15 555170 71 NORTH CADDO CONSERVATION DISTRICT 00073061 19401 3000001 4/9/2024 73.97 555170 80 NORTH CADDO CONSERVATION DISTRICT 00073061 19401 3000001 4/9/2024 73.97 555170 80 NORTH CADDO CONSERVATION DISTRICT 00073061 19401 3000001 4/9/2024 59.35 555170 82 NORTH CADDO CONSERVATION DISTRICT 00073061 19401 3000001 4/9/2024 5.92.80 555170 80 NORTH CADDO CONSERVATION DISTRICT 00073061 19401 3000001 4/9/2024 5.62.80 555170 10 NORTH CADDO CONSERVATION DISTRICT 00073062 19401 3000001 4/9/2024 1,017.29 555170 05 NORTH FORK OF RED RIVER CONSERVATION 00073062 19401 3000001 4/9/2024 3,766.83 555170 05 NORTH FORK OF RED RIVER CONSERVATION DISTRICT 00073063 19401 3000001 4/9/2024 3								
00073061 19401 3000001 4/9/2024 136.00 555170 72 NORTH CADDO CONSERVATION DISTRICT 00073061 19401 3000001 4/9/2024 73.97 555170 80 NORTH CADDO CONSERVATION DISTRICT 00073061 19401 3000001 4/9/2024 137.44 555170 81 NORTH CADDO CONSERVATION DISTRICT 00073061 19401 3000001 4/9/2024 53.55 555170 82 NORTH CADDO CONSERVATION DISTRICT 00073061 19401 3000001 4/9/2024 5,622.80 555170 01 NORTH CADDO CONSERVATION DISTRICT 00073062 19401 3000001 4/9/2024 3,275.55 555170 05 WEST CADDO CONSERVATION DISTRICT 00073062 19401 3000001 4/9/2024 3,561.32 555170 05 NORTH FORK OF RED RIVER CONSERVATION DISTRICT 00073063 19401 3000001 4/9/2024 3,561.32 555170 05 NORTH FORK OF RED RIVER CONSERVATION DISTRICT 00073063 19401 3000001 4/9/2024								
00073061 19401 3000001 4/9/2024 73.97 555170 80 NORTH CADDO CONSERVATION DISTRICT 00073061 19401 3000001 4/9/2024 137.44 555170 81 NORTH CADDO CONSERVATION DISTRICT 00073061 19401 3000001 4/9/2024 139.83 555170 82 NORTH CADDO CONSERVATION DISTRICT 00073061 19401 3000001 4/9/2024 5622.80 555170 01 NORTH CADDO CONSERVATION DISTRICT 00073065 19401 3000001 4/9/2024 4,092.41 555170 05 WEST CADDO CONSERVATION DISTRICT 00073062 19401 3000001 4/9/2024 3,275.55 555170 05 NORTH FORK OF RED RIVER CONSERVATION 00073062 19401 3000001 4/9/2024 3,561.32 555170 08 NORTH FORK OF RED RIVER CONSERVATION DISTRICT 00073063 19401 3000001 4/9/2024 3,561.32 555170 08 NORTH FORK OF RED RIVER CONSERVATION DISTRICT 00073063 19401 3000001 4/9/2024 <td></td> <td></td> <td></td> <td></td> <td></td> <td></td> <td></td> <td></td>								
00073061 19401 3000001 4/9/2024 137.44 555170 81 NORTH CADDO CONSERVATION DISTRICT 00073061 19401 3000001 4/9/2024 139.83 555170 82 NORTH CADDO CONSERVATION DISTRICT 00073061 19401 3000001 4/9/2024 139.83 555170 86 NORTH CADDO CONSERVATION DISTRICT 00073061 19401 3000001 4/9/2024 5,622.80 555170 01 NORTH CADDO CONSERVATION DISTRICT 00073062 19401 3000001 4/9/2024 1,017.29 555170 12 NORTH FORK OF RED RIVER CONSERVATION 00073062 19401 3000001 4/9/2024 3,275.55 555170 08 NORTH FORK OF RED RIVER CONSERVATION 00073063 19401 3000001 4/9/2024 3,564.32 555170 08 DEWEY COUNTY CONSERVATION DISTRICT 00073063 19401 3000001 4/9/2024 3,564.35 555170 08 DEWEY COUNTY CONSERVATION DISTRICT 00073064 19401 3000001 4/9/2024 2								
00073061 19401 3000001 4/9/2024 59.35 555170 82 NORTH CADDO CONSERVATION DISTRICT 00073061 40000 3000001 4/9/2024 139.83 555170 86 NORTH CADDO CONSERVATION DISTRICT 00073061 19401 3000001 4/9/2024 5,622.80 555170 01 NORTH CADDO CONSERVATION DISTRICT 00073062 19401 3000001 4/9/2024 1,017.29 555170 05 WEST CADDO CONSERVATION DISTRICT 00073062 19401 3000001 4/9/2024 3,275.55 555170 05 NORTH FORK OF RED RIVER CONSERVATION 00073062 19401 3000001 4/9/2024 3,561.32 555170 08 NORTH FORK OF RED RIVER CONSERVATION 00073063 19401 3000001 4/9/2024 3,706.83 555170 08 NORTH FORK OF RED RIVER CONSERVATION DISTRICT 00073063 19401 3000001 4/9/2024 3,706.83 555170 08 NORTH FORK OF RED RIVER CONSERVATION DISTRICT 00073064 19401 3000001 4/9/2								
00073061 40000 3000001 4/9/2024 139.83 555170 86 NORTH CADDO CONSERVATION DISTRICT 00073061 19401 3000001 4/9/2024 5,622.80 555170 01 NORTH CADDO CONSERVATION DISTRICT 00073062 19401 3000001 4/9/2024 1,017.29 555170 12 NORTH FORK OF RED RIVER CONSERVATION 00073062 19401 3000001 4/9/2024 3,275.55 555170 05 NORTH FORK OF RED RIVER CONSERVATION 00073062 19401 3000001 4/9/2024 3,275.55 555170 05 NORTH FORK OF RED RIVER CONSERVATION 00073063 19401 3000001 4/9/2024 3,564.32 555170 08 DEWEY COUNTY CONSERVATION DISTRICT 00073063 19401 3000001 4/9/2024 3,564.54 555170 08 DEWEY COUNTY CONSERVATION DISTRICT 00073064 19401 3000001 4/9/2024 2,798.90 555170 05 WASHITA COUNTY CONSERVATION DISTRICT 00073064 19401 3000001 4/9/2024								
00073061 19401 300001 4/9/2024 5,622.80 555170 01 NORTH CADDO CONSERVATION DISTRICT 00073065 19401 3000001 4/9/2024 4,092.41 555170 05 WEST CADDO CONSERVATION DISTRICT 00073062 19401 3000001 4/9/2024 3,275.55 555170 05 NORTH FORK OF RED RIVER CONSERVATION 00073062 19401 3000001 4/9/2024 3,275.55 555170 08 NORTH FORK OF RED RIVER CONSERVATION 00073063 19401 3000001 4/9/2024 3,561.32 555170 08 NORTH FORK OF RED RIVER CONSERVATION DISTRICT 00073063 19401 3000001 4/9/2024 3,364.94 555170 08 DEWEY COUNTY CONSERVATION DISTRICT 00073064 19401 3000001 4/9/2024 3,586.45 555170 09 DEWEY COUNTY CONSERVATION DISTRICT 00073064 19401 3000001 4/9/2024 2,798.90 555170 94 WASHITA COUNTY CONSERVATION DISTRICT 00073064 19401 3000001								
00073065 19401 3000001 4/9/2024 4,092.41 555170 05 WEST CADDO CONSERVATION DISTRICT 00073062 19401 3000001 4/9/2024 1,017.29 555170 12 NORTH FORK OF RED RIVER CONSERVATION 00073062 19401 3000001 4/9/2024 3,275.55 555170 05 NORTH FORK OF RED RIVER CONSERVATION 00073063 19401 3000001 4/9/2024 3,561.32 555170 08 NORTH FORK OF RED RIVER CONSERVATION DISTRICT 00073063 19401 3000001 4/9/2024 3,566.43 555170 08 DEWEY COUNTY CONSERVATION DISTRICT 00073063 19401 3000001 4/9/2024 3,586.45 555170 09 DEWEY COUNTY CONSERVATION DISTRICT 00073064 19401 3000001 4/9/2024 2,798.90 555170 05 WASHITA COUNTY CONSERVATION DISTRICT 00073064 19401 3000001 4/9/2024 2,045.35 555170 94 WASHITA COUNTY CONSERVATION DISTRICT 00073064 19401 3000001								
00073062 19401 3000001 4/9/2024 1,017.29 555170 12 NORTH FORK OF RED RIVER CONSERVATIO 00073062 19401 3000001 4/9/2024 3,275.55 555170 05 NORTH FORK OF RED RIVER CONSERVATIO 00073062 19401 3000001 4/9/2024 3,561.32 555170 08 NORTH FORK OF RED RIVER CONSERVATIO 00073063 19401 3000001 4/9/2024 3,564.33 555170 08 DEWEY COUNTY CONSERVATION DISTRICT 00073063 19401 3000001 4/9/2024 3,586.45 555170 09 DEWEY COUNTY CONSERVATION DISTRICT 00073064 19401 3000001 4/9/2024 2,798.90 555170 05 WASHITA COUNTY CONSERVATION DISTRICT 00073064 19401 3000001 4/9/2024 2,045.35 555170 94 WASHITA COUNTY CONSERVATION DISTRICT 00073064 19401 3000001 4/9/2024 2,045.35 555170 94 WASHITA COUNTY CONSERVATION DISTRICT 00073064 19401 3000001 4/9/2024 <td></td> <td></td> <td></td> <td></td> <td>-</td> <td></td> <td></td> <td></td>					-			
00073062 19401 300001 4/9/2024 3,275.55 555170 05 NORTH FORK OF RED RIVER CONSERVATION 00073062 19401 3000001 4/9/2024 3,561.32 555170 08 NORTH FORK OF RED RIVER CONSERVATION 00073063 19401 3000001 4/9/2024 3,706.83 555170 05 DEWEY COUNTY CONSERVATION DISTRICT 00073063 19401 3000001 4/9/2024 3,364.94 555170 08 DEWEY COUNTY CONSERVATION DISTRICT 00073063 19401 3000001 4/9/2024 3,586.45 555170 09 DEWEY COUNTY CONSERVATION DISTRICT 00073064 19401 3000001 4/9/2024 2,798.90 555170 94 WASHITA COUNTY CONSERVATION DISTRICT 00073064 19401 3000001 4/9/2024 2,045.35 555170 94 WASHITA COUNTY CONSERVATION DISTRICT 00073064 19401 3000001 4/9/2024 3,377.1 555170 77 WASHITA COUNTY CONSERVATION DISTRICT 00073065 19401 3000001 4/9/2024					-			
00073062194013000014/9/20243,561.3255517008NORTH FORK OF RED RIVER CONSERVATION00073063194013000014/9/20243,706.8355517005DEWEY COUNTY CONSERVATION DISTRICT00073063194013000014/9/20243,364.9455517008DEWEY COUNTY CONSERVATION DISTRICT00073063194013000014/9/20243,586.4555517009DEWEY COUNTY CONSERVATION DISTRICT00073064194013000014/9/20244,697.9055517005WASHITA COUNTY CONSERVATION DISTRICT000730641940130000014/9/20242,798.9055517094WASHITA COUNTY CONSERVATION DISTRICT000730641940130000014/9/20242,045.3555517094WASHITA COUNTY CONSERVATION DISTRICT000730641940130000014/9/2024139.8355517007WASHITA COUNTY CONSERVATION DISTRICT000730651940130000014/9/2024139.8355517071WEST CADDO CONSERVATION DISTRICT000730651940130000014/9/2024139.8355517086WEST CADDO CONSERVATION DISTRICT000730651940130000014/9/2024139.8355517080WEST CADDO CONSERVATION DISTRICT000730651940130000014/9/202413.8555517080WEST CADDO CONSERVATION DISTRICT000730651940130000014/9/202413.8555517081WEST CADDO CONSERVATION DISTRICT					-			
00073063 19401 3000001 4/9/2024 3,706.83 555170 05 DEWEY COUNTY CONSERVATION DISTRICT 00073063 19401 3000001 4/9/2024 3,364.94 555170 08 DEWEY COUNTY CONSERVATION DISTRICT 00073063 19401 3000001 4/9/2024 3,586.45 555170 09 DEWEY COUNTY CONSERVATION DISTRICT 00073064 19401 3000001 4/9/2024 2,798.90 555170 05 WASHITA COUNTY CONSERVATION DISTRICT 00073064 19401 3000001 4/9/2024 2,798.90 555170 94 WASHITA COUNTY CONSERVATION DISTRICT 00073064 19401 3000001 4/9/2024 2,045.35 555170 94 WASHITA COUNTY CONSERVATION DISTRICT 00073064 19401 3000001 4/9/2024 3,377.71 555170 77 WASHITA COUNTY CONSERVATION DISTRICT 00073065 19401 3000001 4/9/2024 139.83 555170 71 WEST CADDO CONSERVATION DISTRICT 00073065 19401 3000001 4/9/2024								
00073063194013000014/9/20243,364.9455517008DEWEY COUNTY CONSERVATION DISTRICT00073063194013000014/9/20243,586.4555517009DEWEY COUNTY CONSERVATION DISTRICT00073064194013000014/9/20244,697.9055517005WASHITA COUNTY CONSERVATION DISTRICT00073064194013000014/9/20242,798.9055517094WASHITA COUNTY CONSERVATION DISTRICT00073064194013000014/9/20242,045.3555517094WASHITA COUNTY CONSERVATION DISTRICT00073064194013000014/9/20243,377.7155517007WASHITA COUNTY CONSERVATION DISTRICT000730641940130000014/9/2024139.8355517071WEST CADDO CONSERVATION DISTRICT000730651940130000014/9/2024139.8355517086WEST CADDO CONSERVATION DISTRICT000730651940130000014/9/202475.6755517080WEST CADDO CONSERVATION DISTRICT000730651940130000014/9/2024119.2955517081WEST CADDO CONSERVATION DISTRICT000730651940130000014/9/2024138.8555517082WEST CADDO CONSERVATION DISTRICT000730651940130000014/9/2024119.2955517081WEST CADDO CONSERVATION DISTRICT000730651940130000014/9/2024182.3955517081SEMINOLE COUNTY CONSERVATION DISTRICT <td></td> <td></td> <td></td> <td></td> <td>-</td> <td></td> <td></td> <td></td>					-			
00073063194013000014/9/20243,586.4555517009DEWEY COUNTY CONSERVATION DISTRICT00073064194013000014/9/20244,697.9055517005WASHITA COUNTY CONSERVATION DISTRICT00073064194013000014/9/20242,798.9055517094WASHITA COUNTY CONSERVATION DISTRICT00073064194013000014/9/20242,045.3555517094WASHITA COUNTY CONSERVATION DISTRICT000730641940130000014/9/20243,377.7155517007WASHITA COUNTY CONSERVATION DISTRICT000730641940130000014/9/2024139.8355517071WEST CADDO CONSERVATION DISTRICT000730651940130000014/9/2024139.8355517071WEST CADDO CONSERVATION DISTRICT000730651940130000014/9/202475.6755517086WEST CADDO CONSERVATION DISTRICT000730651940130000014/9/2024119.2955517081WEST CADDO CONSERVATION DISTRICT000730651940130000014/9/2024119.2955517081WEST CADDO CONSERVATION DISTRICT000730661940130000014/9/20243.8555517082WEST CADDO CONSERVATION DISTRICT000730661940130000014/9/2024182.3955517081SEMINOLE COUNTY CONSERVATION DISTRICT000730661940130000014/9/202452.9955517005SEMINOLE COUNTY CONSERVATION DISTRICT <td></td> <td></td> <td></td> <td></td> <td>-</td> <td></td> <td></td> <td></td>					-			
00073064194013000014/9/20244,697.9055517005WASHITA COUNTY CONSERVATION DISTRI00073064194013000014/9/20242,798.9055517094WASHITA COUNTY CONSERVATION DISTRI00073064194013000014/9/20242,045.3555517094WASHITA COUNTY CONSERVATION DISTRI00073064194013000014/9/20243,377.7155517007WASHITA COUNTY CONSERVATION DISTRI000730641940130000014/9/2024139.8355517071WEST CADDO CONSERVATION DISTRI000730651940130000014/9/2024140.6955517071WEST CADDO CONSERVATION DISTRICT000730651940130000014/9/2024139.8355517086WEST CADDO CONSERVATION DISTRICT000730651940130000014/9/202475.6755517080WEST CADDO CONSERVATION DISTRICT000730651940130000014/9/2024119.2955517081WEST CADDO CONSERVATION DISTRICT000730651940130000014/9/20243.8555517082WEST CADDO CONSERVATION DISTRICT000730661940130000014/9/2024182.3955517081SEMINOLE COUNTY CONSERVATION DISTRICT000730661940130000014/9/2024182.3955517005SEMINOLE COUNTY CONSERVATION DISTRICT000730661940130000014/9/202452.9955517005SEMINOLE COUNTY CONSERVATION DISTRICT <t< td=""><td></td><td></td><td></td><td></td><td></td><td></td><td></td><td></td></t<>								
00073064194013000014/9/20242,798.9055517094WASHITA COUNTY CONSERVATION DISTRI00073064194013000014/9/20242,045.3555517094WASHITA COUNTY CONSERVATION DISTRI00073064194013000014/9/20243,377.7155517007WASHITA COUNTY CONSERVATION DISTRI00073064400003000014/9/2024139.8355517086WASHITA COUNTY CONSERVATION DISTRI000730651940130000014/9/2024140.6955517071WEST CADDO CONSERVATION DISTRICT000730654000030000014/9/2024139.8355517086WEST CADDO CONSERVATION DISTRICT000730651940130000014/9/202475.6755517080WEST CADDO CONSERVATION DISTRICT000730651940130000014/9/2024119.2955517081WEST CADDO CONSERVATION DISTRICT000730651940130000014/9/2024182.3955517082WEST CADDO CONSERVATION DISTRICT000730661940130000014/9/2024182.3955517081SEMINOLE COUNTY CONSERVATION DISTRICT000730661940130000014/9/202452.9955517020SEMINOLE COUNTY CONSERVATION DISTRICT000730661940130000014/9/202452.9955517020SEMINOLE COUNTY CONSERVATION DISTRICT000730661940130000014/9/202452.9955517020SEMINOLE COUNTY CONSERVATION DISTRICT </td <td></td> <td></td> <td></td> <td></td> <td></td> <td></td> <td></td> <td></td>								
00073064194013000014/9/20242,045.3555517094WASHITA COUNTY CONSERVATION DISTRICT00073064194013000014/9/20243,377.7155517007WASHITA COUNTY CONSERVATION DISTRICT00073064400003000014/9/2024139.8355517086WASHITA COUNTY CONSERVATION DISTRICT000730651940130000014/9/2024140.6955517071WEST CADDO CONSERVATION DISTRICT000730654000030000014/9/2024139.8355517086WEST CADDO CONSERVATION DISTRICT000730651940130000014/9/202475.6755517080WEST CADDO CONSERVATION DISTRICT000730651940130000014/9/2024119.2955517081WEST CADDO CONSERVATION DISTRICT000730651940130000014/9/202433.8555517082WEST CADDO CONSERVATION DISTRICT000730661940130000014/9/2024182.3955517081SEMINOLE COUNTY CONSERVATION DISTRICT000730661940130000014/9/202455.97005SEMINOLE COUNTY CONSERVATION DISTRICT000730661940130000014/9/202452.9955517020SEMINOLE COUNTY CONSERVATION DISTRICT000730661940130000014/9/202452.9955517020SEMINOLE COUNTY CONSERVATION DISTRICT000730661940130000014/9/202452.9955517020SEMINOLE COUNTY CONSERVATION DISTRICT <td></td> <td></td> <td></td> <td></td> <td></td> <td></td> <td></td> <td></td>								
00073064194013000014/9/20243,377.7155517007WASHITA COUNTY CONSERVATION DISTRICT000730644000030000014/9/2024139.8355517086WASHITA COUNTY CONSERVATION DISTRICT000730651940130000014/9/2024140.6955517071WEST CADDO CONSERVATION DISTRICT000730654000030000014/9/2024139.8355517086WEST CADDO CONSERVATION DISTRICT000730651940130000014/9/2024139.8355517086WEST CADDO CONSERVATION DISTRICT000730651940130000014/9/202475.6755517080WEST CADDO CONSERVATION DISTRICT000730651940130000014/9/2024119.2955517081WEST CADDO CONSERVATION DISTRICT000730661940130000014/9/2024182.3955517082WEST CADDO CONSERVATION DISTRICT000730661940130000014/9/2024182.3955517081SEMINOLE COUNTY CONSERVATION DISTRICT000730661940130000014/9/202452.9955517005SEMINOLE COUNTY CONSERVATION DISTRICT000730661940130000014/9/202452.9955517020SEMINOLE COUNTY CONSERVATION DISTRICT000730661940130000014/9/202452.9955517020SEMINOLE COUNTY CONSERVATION DISTRICT								
00073064 40000 300001 4/9/2024 139.83 555170 86 WASHITA COUNTY CONSERVATION DISTRICT 00073065 19401 3000001 4/9/2024 140.69 555170 71 WEST CADDO CONSERVATION DISTRICT 00073065 40000 3000001 4/9/2024 139.83 555170 86 WEST CADDO CONSERVATION DISTRICT 00073065 19401 3000001 4/9/2024 75.67 555170 80 WEST CADDO CONSERVATION DISTRICT 00073065 19401 3000001 4/9/2024 119.29 555170 81 WEST CADDO CONSERVATION DISTRICT 00073065 19401 3000001 4/9/2024 33.85 555170 81 WEST CADDO CONSERVATION DISTRICT 00073066 19401 3000001 4/9/2024 33.85 555170 82 WEST CADDO CONSERVATION DISTRICT 00073066 19401 3000001 4/9/2024 182.39 555170 81 SEMINOLE COUNTY CONSERVATION DISTRICT 00073066 19401 3000001 4/9/2024 182.39 <t< td=""><td></td><td></td><td></td><td></td><td></td><td></td><td></td><td></td></t<>								
00073065 19401 300001 4/9/2024 140.69 555170 71 WEST CADDO CONSERVATION DISTRICT 00073065 40000 3000001 4/9/2024 139.83 555170 86 WEST CADDO CONSERVATION DISTRICT 00073065 19401 3000001 4/9/2024 75.67 555170 80 WEST CADDO CONSERVATION DISTRICT 00073065 19401 3000001 4/9/2024 75.67 555170 81 WEST CADDO CONSERVATION DISTRICT 00073065 19401 3000001 4/9/2024 119.29 555170 81 WEST CADDO CONSERVATION DISTRICT 00073065 19401 3000001 4/9/2024 33.85 555170 82 WEST CADDO CONSERVATION DISTRICT 00073066 19401 3000001 4/9/2024 182.39 555170 81 SEMINOLE COUNTY CONSERVATION DISTRICT 00073066 19401 3000001 4/9/2024 4,190.05 555170 05 SEMINOLE COUNTY CONSERVATION DISTRICT 00073066 19401 3000001 4/9/2024 52.99								
00073065 40000 300001 4/9/2024 139.83 555170 86 WEST CADDO CONSERVATION DISTRICT 00073065 19401 3000001 4/9/2024 75.67 555170 80 WEST CADDO CONSERVATION DISTRICT 00073065 19401 3000001 4/9/2024 119.29 555170 81 WEST CADDO CONSERVATION DISTRICT 00073065 19401 3000001 4/9/2024 33.85 555170 82 WEST CADDO CONSERVATION DISTRICT 00073066 19401 3000001 4/9/2024 182.39 555170 81 SEMINOLE COUNTY CONSERVATION DISTRICT 00073066 19401 3000001 4/9/2024 182.39 555170 81 SEMINOLE COUNTY CONSERVATION DISTRICT 00073066 19401 3000001 4/9/2024 4,190.05 555170 05 SEMINOLE COUNTY CONSERVATION DISTRICT 00073066 19401 3000001 4/9/2024 52.99 555170 20 SEMINOLE COUNTY CONSERVATION DISTRICT								
00073065 19401 300001 4/9/2024 75.67 555170 80 WEST CADDO CONSERVATION DISTRICT 00073065 19401 3000001 4/9/2024 119.29 555170 81 WEST CADDO CONSERVATION DISTRICT 00073065 19401 3000001 4/9/2024 133.85 555170 82 WEST CADDO CONSERVATION DISTRICT 00073066 19401 3000001 4/9/2024 182.39 555170 81 SEMINOLE COUNTY CONSERVATION DISTRICT 00073066 19401 3000001 4/9/2024 182.39 555170 81 SEMINOLE COUNTY CONSERVATION DISTRICT 00073066 19401 3000001 4/9/2024 4,190.05 555170 05 SEMINOLE COUNTY CONSERVATION DISTRICT 00073066 19401 3000001 4/9/2024 52.99 555170 05 SEMINOLE COUNTY CONSERVATION DISTRICT								
00073065 19401 3000001 4/9/2024 119.29 555170 81 WEST CADDO CONSERVATION DISTRICT 00073065 19401 3000001 4/9/2024 33.85 555170 82 WEST CADDO CONSERVATION DISTRICT 00073066 19401 3000001 4/9/2024 182.39 555170 81 SEMINOLE COUNTY CONSERVATION DISTRICT 00073066 19401 3000001 4/9/2024 182.39 555170 81 SEMINOLE COUNTY CONSERVATION DISTRICT 00073066 19401 3000001 4/9/2024 4,190.05 555170 05 SEMINOLE COUNTY CONSERVATION DISTRICT 00073066 19401 3000001 4/9/2024 52.99 555170 05 SEMINOLE COUNTY CONSERVATION DISTRICT								
00073065 19401 300001 4/9/2024 33.85 555170 82 WEST CADDO CONSERVATION DISTRICT 00073066 19401 3000001 4/9/2024 182.39 555170 81 SEMINOLE COUNTY CONSERVATION DISTRICT 00073066 19401 3000001 4/9/2024 182.39 555170 81 SEMINOLE COUNTY CONSERVATION DISTR 00073066 19401 3000001 4/9/2024 4,190.05 555170 05 SEMINOLE COUNTY CONSERVATION DISTR 00073066 19401 3000001 4/9/2024 52.99 555170 20 SEMINOLE COUNTY CONSERVATION DISTR								
00073066 19401 3000001 4/9/2024 182.39 555170 81 SEMINOLE COUNTY CONSERVATION DISTR 00073066 19401 3000001 4/9/2024 4,190.05 555170 05 SEMINOLE COUNTY CONSERVATION DISTR 00073066 19401 3000001 4/9/2024 52.99 555170 05 SEMINOLE COUNTY CONSERVATION DISTR								
00073066 19401 3000001 4/9/2024 4,190.05 555170 05 SEMINOLE COUNTY CONSERVATION DISTR 00073066 19401 3000001 4/9/2024 52.99 555170 20 SEMINOLE COUNTY CONSERVATION DISTR								
00073066 19401 3000001 4/9/2024 52.99 555170 20 SEMINOLE COUNTY CONSERVATION DISTR								
					-			
10073066 19401 3000001 479/2024 X5.09 555170 &0.0000000000000000000000000000000000	00073066	19401 19401	3000001	4/9/2024 4/9/2024	85.09	555170	80	SEMINOLE COUNTY CONSERVATION DISTRICT
								SEMINOLE COUNTY CONSERVATION DISTRICT
								SEMINOLE COUNTY CONSERVATION DISTRICT
								SEMINOLE COUNTY CONSERVATION DISTRICT
								MURRAY COUNTY CONSERVATION DISTRICT
00073068 19401 3000001 4/9/2024 749.00 555170 74 MORRAY CONTECT								

00073069 00073070 00073071 00073071 00073070 00073070	19401 19401 19401 19401	3000001 3000001	4/9/2024				
00073070 00073071 00073071 00073070 00073070	19401 19401		4/9/2024				
00073071 00073071 00073070 00073070	19401	3000001	., .,	467.35	555170	74	ALFALFA COUNTY CONSERVATION DISTRICT
00073071 00073070 00073070			4/9/2024	600.00	555170	61	JACKSON COUNTY CONSERVATION DIST
00073070 00073070	19401	3000001	4/9/2024	525.00	555170	63	JACKSON COUNTY CONSERVATION DIST
00073070		3000001	4/9/2024	468.97	555170	20	JACKSON COUNTY CONSERVATION DIST
	19401	3000001	4/9/2024	190.28	555170	69	JACKSON COUNTY CONSERVATION DIST
	19401	3000001	4/9/2024	149.49	555170	71	JACKSON COUNTY CONSERVATION DIST
00073070	19401	3000001	4/9/2024	470.00	555170	74	JACKSON COUNTY CONSERVATION DIST
00073070	19401	3000001	4/9/2024	3,783.83	555170	02	JACKSON COUNTY CONSERVATION DIST
00073070	19401	3000001	4/9/2024	4,798.71	555170	05	JACKSON COUNTY CONSERVATION DIST
00073071	19401	3000001	4/9/2024	149.49	555170	71	JACKSON COUNTY CONSERVATION DIST
00073071	19401	3000001	4/9/2024	715.00	555170	76	JACKSON COUNTY CONSERVATION DIST
00073071	19401	3000001	4/9/2024	3,783.83	555170	02	JACKSON COUNTY CONSERVATION DIST
00073071	19401	3000001	4/9/2024	4,798.71	555170	05	JACKSON COUNTY CONSERVATION DIST
00073089	19401	3000001	4/12/2024	281.40	555170	91	CANEY VALLEY CONSERVATION DISTRICT
00073072	19401	3000001	4/9/2024	3,859.34	555170	02	JACKSON COUNTY CONSERVATION DIST
00073079	40000	3000001	4/9/2024	206.53	555170	99	NORTH FORK OF RED RIVER CONSERVATION
00073088	19401	3000001	4/12/2024	3,680.04	555170	05	CANEY VALLEY CONSERVATION DISTRICT
00073084	40000	3000001	4/12/2024	2,000.00	555170	99	MCINTOSH COUNTY CONSERVATION DISTRICT
00073085	40000	3000001	4/12/2024	2,500.00	555170		PAWNEE COUNTY CONSERVATION DISTRICT
00073086	40000	3000001	4/12/2024	750.00	555170		MURRAY COUNTY CONSERVATION DISTRICT
00073088	19401	3000001	4/12/2024	225.00	555170	83	CANEY VALLEY CONSERVATION DISTRICT
00073088	40000	3000001	4/12/2024	139.83	555170	86	CANEY VALLEY CONSERVATION DISTRICT
00073090	19401	3000001	4/12/2024	3,606.30	555170	07	LINCOLN COUNTY CONSERVATION DISTRICT
00073090	19401	3000001	4/12/2024	3,196.71	555170	05	LINCOLN COUNTY CONSERVATION DISTRICT
00073093	19401	3000001	4/12/2024	801.45	555170	69	CRAIG COUNTY CONSERVATION DISTRICT
00073090	19401	3000001	4/12/2024	49.95	555170	71	LINCOLN COUNTY CONSERVATION DISTRICT
00073091	40000	3000001	4/12/2024	1,000.00	555170	99	MCCLAIN COUNTY CONSERVATION DISTRICT
00073092	19401	3000001	4/12/2024	150.00	555170	63	OKMULGEE COUNTY CONSERVATION DISTRICT
00073092	19401	3000001	4/12/2024	350.00	555170	92	OKMULGEE COUNTY CONSERVATION DISTRICT
00073092	19401	3000001	4/12/2024	3,374.69	555170	05	OKMULGEE COUNTY CONSERVATION DISTRICT
00073092	19401	3000001	4/12/2024	1,143.24	555170	94	OKMULGEE COUNTY CONSERVATION DISTRICT
00073092	19401	3000001	4/12/2024	450.00	555170	63	OKMULGEE COUNTY CONSERVATION DISTRICT
00073093	19401	3000001	4/12/2024	4,297.65	555170	05	CRAIG COUNTY CONSERVATION DISTRICT
00073093	19401	3000001	4/12/2024	3,461.46	555170	07	CRAIG COUNTY CONSERVATION DISTRICT
00073093	40000	3000001	4/12/2024	139.83	555170	86	CRAIG COUNTY CONSERVATION DISTRICT
00073093	19401	3000001	4/12/2024	1,112.00	555170	68	CRAIG COUNTY CONSERVATION DISTRICT
00073094	19401	3000001	4/12/2024	95.07	555170	81	HUGHES COUNTY CONSERVATION DIST
00073094	19401	3000001	4/12/2024	87.75	555170	71	HUGHES COUNTY CONSERVATION DIST
00073094	19401	3000001	4/12/2024	183.46	555170	79	HUGHES COUNTY CONSERVATION DIST
00073094	19401	3000001	4/12/2024	54.66	555170	80	HUGHES COUNTY CONSERVATION DIST
00073094	19401	3000001	4/12/2024	51.04	555170	82	HUGHES COUNTY CONSERVATION DIST
00073094	40000	3000001	4/12/2024	139.83	555170	86	HUGHES COUNTY CONSERVATION DIST
00073094	19401	3000001	4/12/2024	3,185.32	555170	05	HUGHES COUNTY CONSERVATION DIST
00073094	19401	3000001	4/12/2024	3,627.31	555170	06	HUGHES COUNTY CONSERVATION DIST
00073094	19401	3000001	4/12/2024	350.00	555170	92	LATIMER COUNTY CONSERVATION DIST
00073095	19401	3000001	4/12/2024	1,543.80	555170	07	LATIMER COUNTY CONSERVATION DISTRICT
0073095	19401	3000001	4/12/2024	723.63	555170	95	LATIMER COUNTY CONSERVATION DISTRICT
00073095	40000	3000001	4/12/2024	139.83	555170	86	LATIMER COUNTY CONSERVATION DISTRICT
00073095	40000 19401	3000001	4/12/2024 4/12/2024	97.51	555170	80 82	
00073096	19401	3000001	4/12/2024	3,068.03	555170	05	TALIHINA CONSERVATION DISTRICT
00073096	19401	3000001	4/12/2024	123.86	555170	71	TALIHINA CONSERVATION DISTRICT
00073096	19401	3000001	4/12/2024	78.13	555170	80 80	TALIHINA CONSERVATION DISTRICT
00073097	40000	3000001	4/12/2024	139.83	555170	86	GRADY COUNTY CONSERVATION DIST
00073096	40000	3000001	4/12/2024	139.83	555170	86	
00073097	19401	3000001	4/12/2024	3,362.28	555170	05	GRADY COUNTY CONSERVATION DIST
00073097	19401	3000001	4/12/2024	4,319.78	555170	06	GRADY COUNTY CONSERVATION DIST

Voucher	Fund	Department	Date	Amount	Account	Sub	Vendor Name
00073097	19401	3000001	4/12/2024	2,583.60	555170	94	GRADY COUNTY CONSERVATION DIST
00073097	19401	3000001	4/12/2024	62.60	555170	71	GRADY COUNTY CONSERVATION DIST
00073098	19401	3000001	4/12/2024	3,598.13	555170	05	MCINTOSH COUNTY CONSERVATION DISTRICT
00073101	19401	3000001	4/12/2024	450.00	555170	63	MURRAY COUNTY CONSERVATION DISTRICT
00073099	19401	3000001	4/12/2024	3,372.23	555170	05	JEFFERSON COUNTY CONSERVATION DIST
00073100	19401	3000001	4/12/2024	200.00	555170	99	MURRAY COUNTY CONSERVATION DISTRICT
00073101	19401	3000001	4/12/2024	3,217.59	555170	05	MURRAY COUNTY CONSERVATION DISTRICT
00073101	19401	3000001	4/12/2024	4,517.74	555170	06	MURRAY COUNTY CONSERVATION DISTRICT
00073101	19401	3000001	4/12/2024	89.97	555170	20	MURRAY COUNTY CONSERVATION DISTRICT
00073101	19401	3000001	4/12/2024	231.82	555170	69 71	MURRAY COUNTY CONSERVATION DISTRICT
00073101	19401	3000001	4/12/2024	85.00	555170	71 79	MURRAY COUNTY CONSERVATION DISTRICT
00073101	19401 40000	3000001 3000001	4/12/2024 4/12/2024	353.10 139.83	555170 555170	79 86	MURRAY COUNTY CONSERVATION DISTRICT MURRAY COUNTY CONSERVATION DISTRICT
00073101						80 01	
00073101	19401	3000001	4/12/2024	5,819.66	555170		MURRAY COUNTY CONSERVATION DISTRICT
00073102	19401	3000001	4/12/2024	4,092.90	555170	03	CLEVELAND COUNTY CONSERVATION DISTRICT
00073102 00073102	19401	3000001	4/12/2024	4,078.18	555170	05 71	CLEVELAND COUNTY CONSERVATION DISTRICT CLEVELAND COUNTY CONSERVATION DISTRICT
	19401	3000001	4/12/2024	30.00	555170		
00073102 00073102	19401	3000001	4/12/2024	300.00	555170	92 86	CLEVELAND COUNTY CONSERVATION DISTRICT CLEVELAND COUNTY CONSERVATION DISTRICT
	40000	3000001	4/12/2024	139.83	555170		
00073123	19401	3000001	4/18/2024	50.00	555170	63 94	GARFIELD CO CONSERVATION DISTRICT DEWEY COUNTY CONSERVATION DISTRICT
00073121	19401	3000001	4/18/2024	2,798.90	555170		
00073120	19401	3000001	4/18/2024	4,025.36	555170	05	MCCLAIN COUNTY CONSERVATION DISTRICT
00073120	19401	3000001	4/18/2024	4,300.67 233.72	555170	06 79	MCCLAIN COUNTY CONSERVATION DISTRICT MCCLAIN COUNTY CONSERVATION DISTRICT
00073120	19401	3000001	4/18/2024		555170	82	
00073120	19401	3000001	4/18/2024	35.00	555170		MCCLAIN COUNTY CONSERVATION DISTRICT
00073120	19401	3000001	4/18/2024	250.00	555170	92	MCCLAIN COUNTY CONSERVATION DISTRICT
00073120	40000	3000001	4/18/2024	139.83	555170	86 05	MCCLAIN COUNTY CONSERVATION DISTRICT
00073122	19401	3000001	4/18/2024	3,064.74	555170	05 69	MUSKOGEE COUNTY CONSERVATION DISTRICT
00073123	19401 19401	3000001	4/18/2024	116.58 59.99	555170	71	GARFIELD CO CONSERVATION DISTRICT GARFIELD CO CONSERVATION DISTRICT
00073123 00073123	19401 19401	3000001 3000001	4/18/2024 4/18/2024	59.99 59.26	555170 555170	80	GARFIELD CO CONSERVATION DISTRICT
00073123	19401	3000001	4/18/2024	3,708.63	555170	08	GARFIELD CO CONSERVATION DISTRICT
00073123	19401 19401	3000001	4/18/2024	1,285.86	555170	12	GARFIELD CO CONSERVATION DISTRICT
00073123	40000	3000001	4/18/2024	1,285.80	555170	86	OKLAHOMA COUNTY CONSERVATION DISTRICT
00073124	40000 19401	3000001	4/18/2024	556.00	555170	68	CHEROKEE COUNTY CONSERVATION DISTRICT
00073127	19401	3000001	4/18/2024	52.17	555170	71	CHEROKEE COUNTY CONSERVATION DISTRICT
00073127	19401	3000001	4/18/2024	22.31	555170	83	CHEROKEE COUNTY CONSERVATION DISTRICT
00073127	40000	3000001	4/18/2024	139.83	555170	86	EAST CANADIAN COUNTY CONSERVATION DISTRICT
00073128	40000 19401	3000001	4/18/2024	3,143.42	555170	05	OKLAHOMA COUNTY CONSERVATION DISTR
00073124	19401	3000001	4/18/2024	3,143.42	555170	05	LOVE COUNTY CONSERVATION DISTRICT
00073125	19401 19401	3000001	4/18/2024	325.00	555170	92	LOVE COUNTY CONSERVATION DISTRICT
00073125	40000	3000001	4/18/2024	139.83	555170	92 86	LOVE COUNTY CONSERVATION DISTRICT
00073125	40000 19401	3000001	4/18/2024 4/18/2024	4,136.32	555170	80 05	COMANCHE COUNTY CONSERVATION DISTRICT
00073126	19401 19401	3000001	4/18/2024 4/18/2024	4,130.32 3,067.39	555170	05	COMANCHE COUNTY CONSERVATION DISTRICT
00073126	40000	3000001	4/18/2024 4/18/2024	3,067.39 139.83	555170	02 86	COMANCHE COUNTY CONSERVATION DISTRICT
00073126	40000 19401	3000001	4/18/2024 4/18/2024	3,357.57	555170	80 08	CHEROKEE COUNTY CONSERVATION DISTRICT
00073127	40000	3000001	4/18/2024	139.83	555170	86	CHEROKEE COUNTY CONSERVATION DISTRICT
00073127	40000 19401	3000001	4/18/2024 4/18/2024	68.00	555170	80 72	EAST CANADIAN COUNTY CONSERVATION DISTRICT
00073128	19401 19401	3000001	4/18/2024 4/18/2024	68.00 15.90	555170	83	EAST CANADIAN COUNTY CONSERVATION DISTR
			4/18/2024 4/18/2024				
00073128 00073128	19401 19401	3000001 3000001	4/18/2024 4/18/2024	50.00 75.00	555170 555170	92 92	EAST CANADIAN COUNTY CONSERVATION DISTR
							EAST CANADIAN COUNTY CONSERVATION DISTR
00073128	19401 19401	3000001	4/18/2024	75.00	555170	92	EAST CANADIAN COUNTY CONSERVATION DISTR
00073128	19401	3000001 3000001	4/18/2024	75.00	555170	92	EAST CANADIAN COUNTY CONSERVATION DISTR
00072120		50000011	4/18/2024	3,192.99	555170	08	EAST CANADIAN COUNTY CONSERVATION DISTR
00073128 00073128	19401 19401	3000001	4/18/2024	4,053.10	555170	06	EAST CANADIAN COUNTY CONSERVATION DISTR

Voucher	Fund	Department	Date	Amount	Account	Sub	Vendor Name
00073138	19401	3000001	4/18/2024	3,368.21	555170	05	ALFALFA COUNTY CONSERVATION DISTRICT
00073138	40000	3000001	4/18/2024	139.83	555170	86	ALFALFA COUNTY CONSERVATION DISTRICT
00073139	40000	3000001	4/18/2024	139.83	555170	86	NOWATA COUNTY CONSERVATION DISTRICT
00073140	19401	3000001	4/18/2024	4,186.34	555170	03	HASKELL COUNTY CONSERVATION DISTRICT
00073140	19401	3000001	4/18/2024	251.96	555170	24	HASKELL COUNTY CONSERVATION DISTRICT
00073140	40000	3000001	4/18/2024	139.83	555170	86	HASKELL COUNTY CONSERVATION DISTRICT
00073140	19401	3000001	4/18/2024	3,378.39	555170	05	HASKELL COUNTY CONSERVATION DISTRICT
00073142	19401	3000001	4/18/2024	219.59	555170	71	TILLMAN COUNTY CONSERVATION DISTRICT
00073141	19401	3000001	4/18/2024	3,069.45	555170	05	COTTON COUNTY CONSERVATION DISTRICT
00073141	40000	3000001	4/18/2024	139.83	555170	86	COTTON COUNTY CONSERVATION DISTRICT
00073142	19401	3000001	4/18/2024	2,078.18	555170	05	TILLMAN COUNTY CONSERVATION DISTRICT
00073142	19401	3000001	4/18/2024	450.00	555170	63	TILLMAN COUNTY CONSERVATION DISTRICT
00073142	19401	3000001	4/18/2024	89.00	555170	70	TILLMAN COUNTY CONSERVATION DISTRICT
00073142	19401	3000001	4/18/2024	19.31	555170	79	TILLMAN COUNTY CONSERVATION DISTRICT
00073142	19401	3000001	4/18/2024	317.28	555170	92	TILLMAN COUNTY CONSERVATION DISTRICT
00073142	40000	3000001	4/18/2024	139.83	555170	86	TILLMAN COUNTY CONSERVATION DISTRICT
00073144	40000	3000001	4/18/2024	139.83	555170	86	GRANT COUNTY CONSERVATION DISTRICT
00073143	19401	3000001	4/18/2024	3,369.28	555170	05	UPPER WASHITA CONSERVATION DISTRICT
00073143	19401	3000001	4/18/2024	2,144.39	555170	12	UPPER WASHITA CONSERVATION DISTRICT
00073143	19401	3000001	4/18/2024	3,800.18	555170	06	UPPER WASHITA CONSERVATION DISTRICT
00073144	19401	3000001	4/18/2024	3,376.95	555170	05	GRANT COUNTY CONSERVATION DISTRICT
00073144	19401	3000001	4/18/2024	3,350.55	555170	07	GRANT COUNTY CONSERVATION DISTRICT
00073148	19401	3000001	4/18/2024	1,221.22	555170	02	SHAWNEE CONSERVATION DISTRICT
00073145	19401	3000001	4/18/2024	3,431.83	555170	02	PITTSBURG COUNTY CONSERVATION DISTRICT
00073145	19401	3000001	4/18/2024	4,817.08	555170	05	PITTSBURG COUNTY CONSERVATION DISTRICT
00073145	40000	3000001	4/18/2024	3,593.83	555170	08	PITTSBURG COUNTY CONSERVATION DISTRICT
00073146	19401	3000001	4/18/2024	387.26	555170	91	NORTH CADDO CONSERVATION DISTRICT
00073147	19401	3000001	4/18/2024	4,364.97	555170	08	PONTOTOC COUNTY C D
00073147	19401	3000001	4/18/2024	100.00	555170	71	PONTOTOC COUNTY C D
00073147	19401	3000001	4/18/2024	214.84	555170	79	PONTOTOC COUNTY C D
00073147	40000	3000001	4/18/2024	139.83	555170	86	PONTOTOC COUNTY C D
00073147	19401	3000001	4/18/2024	3,615.36	555170	06	PONTOTOC COUNTY C D
00073148	19401	3000001	4/18/2024	1,923.00	555170	84	SHAWNEE CONSERVATION DISTRICT
00073148	19401	3000001	4/18/2024	3,477.51	555170	07	SHAWNEE CONSERVATION DISTRICT
00073149	19401	3000001	4/18/2024	169.81	555170	81	DEER CREEK CONSERVATION DISTRICT
00073149	19401	3000001	4/18/2024	3,217.59	555170	05	DEER CREEK CONSERVATION DISTRICT
00073149	19401	3000001	4/18/2024	59.46	555170	71	DEER CREEK CONSERVATION DISTRICT
00073149	19401	3000001	4/18/2024	55.00	555170	71	DEER CREEK CONSERVATION DISTRICT
00073149	19401	3000001	4/18/2024	89.50	555170	80	DEER CREEK CONSERVATION DISTRICT
00073151	40000	3000001	4/18/2024	139.83	555170	86	ROGERS COUNTY CONSERVATION DISTRICT
00073149	19401	3000001	4/18/2024	88.20	555170	82	DEER CREEK CONSERVATION DISTRICT
00073149	40000	3000001	4/18/2024	139.83	555170	86	DEER CREEK CONSERVATION DISTRICT
00073150	40000	3000001	4/18/2024	139.83	555170	86	GARVIN CONSERVATION DISTRICT
00073150	19401	3000001	4/18/2024	3,621.91	555170	06	GARVIN CONSERVATION DISTRICT
00073150	19401	3000001	4/18/2024	3,196.06	555170	05	GARVIN CONSERVATION DISTRICT
00073151	19401	3000001	4/18/2024	3,186.35	555170	08	ROGERS COUNTY CONSERVATION DISTRICT
00073151	40000	3000001	4/18/2024	3,930.37	555170	03	ROGERS COUNTY CONSERVATION DISTRICT
00073151	19401	3000001	4/18/2024	3,828.79	555170	07	ROGERS COUNTY CONSERVATION DISTRICT
00073151	19401	3000001	4/18/2024	5,461.25	555170	05	ROGERS COUNTY CONSERVATION DISTRICT
00073190	19401	3000001	4/19/2024	3,217.59	555170	05	WOODWARD COUNTY CONSERVATION DISTRICT
00073189	19401	3000001	4/19/2024	3,212.00	555170	05	NOBLE COUNTY CONSERVATION DISTRICT
00073189	19401	3000001	4/19/2024	450.00	555170	63	NOBLE COUNTY CONSERVATION DISTRICT
00073189	19401	3000001	4/19/2024	58.75	555170	71	NOBLE COUNTY CONSERVATION DISTRICT
00073189	19401	3000001	4/19/2024	185.70	555170	79	NOBLE COUNTY CONSERVATION DISTRICT
00073189	19401	3000001	4/19/2024	90.56	555170	92	NOBLE COUNTY CONSERVATION DISTRICT
00073189	19401	3000001	4/19/2024	4,042.04	555170	06	NOBLE COUNTY CONSERVATION DISTRICT

00073190 40000 3000001 4/19/2024 139.83 555170 86 WOODWARD COUNTY CONSERVATI 00073190 19401 3000001 4/19/2024 395.55170 55 WOODWARD COUNTY CONSERVATI 00073190 19401 3000001 4/19/2024 3,627.31 555170 95 WOODWARD COUNTY CONSERVATI 00073191 19401 3000001 4/19/2024 475.42 555170 81 CIMARRON COUNTY CONSERVATIO 00073191 19401 3000001 4/19/2024 175.2 555170 82 CIMARRON COUNTY CONSERVATIO 00073191 19401 3000001 4/19/2024 200.00 555170 86 CIMARRON COUNTY CONSERVATIO 00073192 19401 3000001 4/19/2024 3,739.59 555170 86 GREER COUNTY CONSERVATION DIS 00073192 19401 3000001 4/19/2024 139.83 555170 86 GREER COUNTY CONSERVATION DIS 00073192 19401 3000001 4/19/2024 139.83 555170 86 GREER C	ON DISTRICT ON DISTRICT
00073190 19401 3000001 4/19/2024 1,317.64 555170 12 WOODWARD COUNTY CONSERVATI 00073190 19401 3000001 4/19/2024 395.39 555170 09 WOODWARD COUNTY CONSERVATI 00073191 19401 3000001 4/19/2024 145.74 555170 71 CIMARRON COUNTY CONSERVATIO 00073191 19401 3000001 4/19/2024 175.22 555170 82 CIMARRON COUNTY CONSERVATIO 00073191 19401 3000001 4/19/2024 139.83 555170 86 CIMARRON COUNTY CONSERVATIO 00073192 19401 3000001 4/19/2024 3,739.59 555170 05 GREER COUNTY CONSERVATION DIS 00073192 19401 3000001 4/19/2024 3,739.59 555170 05 GREER COUNTY CONSERVATION DIS 00073192 19401 3000001 4/19/2024 125.00 555170 63 GREER COUNTY CONSERVATION DIS 00073192 19401 3000001 4/19/2024 125.00 555170	ON DISTRICT ON DISTRICT
00073190 19401 3000001 4/19/2024 395.39 555170 05 WOODWARD COUNTY CONSERVATIO 00073191 19401 3000001 4/19/2024 145.74 555170 91 CIMARRON COUNTY CONSERVATIO 00073191 19401 3000001 4/19/2024 147.542 555170 81 CIMARRON COUNTY CONSERVATIO 00073191 19401 3000001 4/19/2024 117.52 555170 82 CIMARRON COUNTY CONSERVATIO 00073192 19401 3000001 4/19/2024 139.83 555170 92 GREER COUNTY CONSERVATION DIS 00073192 19401 3000001 4/19/2024 3,739.59 555170 95 GREER COUNTY CONSERVATION DIS 00073192 19401 3000001 4/19/2024 186.75 555170 80 GREER COUNTY CONSERVATION DIS 00073192 19401 3000001 4/19/2024 139.83 555170 81 GREER COUNTY CONSERVATION DIS 00073193 19401 3000001 4/19/2024 139.83 555170 <td< td=""><td>ON DISTRICT</td></td<>	ON DISTRICT
00073190 19401 3000001 4/19/2024 3,627.31 555170 09 WOODWARD COUNTY CONSERVATIO 00073191 19401 3000001 4/19/2024 145.74 555170 81 CIMARRON COUNTY CONSERVATIO 00073191 19401 3000001 4/19/2024 117.52 555170 82 CIMARRON COUNTY CONSERVATIO 00073191 19401 3000001 4/19/2024 139.33 555170 82 CIMARRON COUNTY CONSERVATIO 00073191 19401 3000001 4/19/2024 3,739.59 555170 05 GREER COUNTY CONSERVATION DIS 00073192 19401 3000001 4/19/2024 3,739.59 555170 80 GREER COUNTY CONSERVATION DIS 00073192 19401 3000001 4/19/2024 136.55 180 GREER COUNTY CONSERVATION DIS 00073192 19401 3000001 4/19/2024 139.83 55170 63 GREER COUNTY CONSERVATION DIS 00073193 19401 3000001 4/19/2024 139.46.22 55170 60 <t< td=""><td></td></t<>	
00073191 19401 3000001 4/19/2024 145.74 555170 71 CIMARRON COUNTY CONSERVATION 00073191 19401 3000001 4/19/2024 175.22 555170 81 CIMARRON COUNTY CONSERVATION 00073191 19401 3000001 4/19/2024 139.33 555170 80 CIMARRON COUNTY CONSERVATION 00073192 19401 3000001 4/19/2024 3,350.08 555170 05 CIMARRON COUNTY CONSERVATION 00073192 19401 3000001 4/19/2024 3,739.59 555170 80 GREER COUNTY CONSERVATION DIS 00073192 19401 3000001 4/19/2024 3,739.59 555170 80 GREER COUNTY CONSERVATION DIS 00073192 19401 3000001 4/19/2024 139.83 555170 63 GREER COUNTY CONSERVATION DIS 00073192 19401 3000001 4/19/2024 139.83 555170 66 GREER COUNTY CONSERVATION DIS 00073193 19401 3000001 4/19/2024 139.83 555170	
00073191 19401 3000001 4/19/2024 475.42 555170 81 CIMARRON COUNTY CONSERVATION 00073191 19401 3000001 4/19/2024 117.52 555170 82 CIMARRON COUNTY CONSERVATION 00073191 40000 3000001 4/19/2024 139.83 555170 92 GREER COUNTY CONSERVATION 00073192 19401 3000001 4/19/2024 3,350.08 555170 05 CIMARRON COUNTY CONSERVATION DIS 00073192 19401 3000001 4/19/2024 186.75 555170 80 GREER COUNTY CONSERVATION DIS 00073192 19401 3000001 4/19/2024 125.00 555170 63 GREER COUNTY CONSERVATION DIS 00073192 19401 3000001 4/19/2024 139.63 555170 63 GREER COUNTY CONSERVATION DIS 00073193 19401 3000001 4/19/2024 139.63 555170 60 OKFUSKEE COUNTY CONSERVATION DIS 00073193 19401 3000001 4/19/2024 139.83 555170	ON DISTRICT
00073191 19401 3000001 4/19/2024 117.52 555170 82 CIMARRON COUNTY CONSERVATION 00073191 40000 3000001 4/19/2024 139.83 555170 86 CIMARRON COUNTY CONSERVATION 00073192 19401 3000001 4/19/2024 3,350.08 555170 05 CIMARRON COUNTY CONSERVATION DIS 00073192 19401 3000001 4/19/2024 3,739.59 555170 05 GREER COUNTY CONSERVATION DIS 00073192 19401 3000001 4/19/2024 186.75 555170 80 GREER COUNTY CONSERVATION DIS 00073192 19401 3000001 4/19/2024 125.00 555170 86 GREER COUNTY CONSERVATION DIS 00073192 19401 3000001 4/19/2024 139.83 555170 86 GREER COUNTY CONSERVATION DIS 00073193 19401 3000001 4/19/2024 139.83 555170 80 OKFUSKEE COUNTY CONSERVATION DIS 00073193 19401 3000001 4/19/2024 139.83 555170 <td>I DISTRICT</td>	I DISTRICT
00073191 40000 3000001 4/19/2024 139.83 555170 86 CIMARRON COUNTY CONSERVATION DIS 00073192 19401 3000001 4/19/2024 200.00 555170 92 GREER COUNTY CONSERVATION DIS 00073191 19401 3000001 4/19/2024 3,739.59 555170 05 CIMARRON COUNTY CONSERVATION DIS 00073192 19401 3000001 4/19/2024 3,749.59 555170 80 GREER COUNTY CONSERVATION DIS 00073192 19401 3000001 4/19/2024 125.00 555170 81 GREER COUNTY CONSERVATION DIS 00073192 19401 3000001 4/19/2024 139.83 555170 86 GREER COUNTY CONSERVATION DIS 00073193 19401 3000001 4/19/2024 4,36.82 555170 06 OKFUSKEE COUNTY CONSERVATION 00073193 19401 3000001 4/19/2024 139.83 555170 80 OKFUSKEE COUNTY CONSERVATION 00073193 19401 3000001 4/19/2024 139.83 555170 <td>I DISTRICT</td>	I DISTRICT
00073192 19401 3000001 4/19/2024 200.00 555170 92 GREER COUNTY CONSERVATION DIS 00073191 19401 3000001 4/19/2024 3,350.08 555170 05 CIMARRON COUNTY CONSERVATION DIS 00073192 19401 3000001 4/19/2024 3,735.9 555170 80 GREER COUNTY CONSERVATION DIS 00073192 19401 3000001 4/19/2024 186.75 555170 63 GREER COUNTY CONSERVATION DIS 00073192 19401 3000001 4/19/2024 125.00 555170 63 GREER COUNTY CONSERVATION DIS 00073192 40000 3000001 4/19/2024 4,336.82 555170 60 OKFUSKEE COUNTY CONSERVATION DIS 00073193 19401 3000001 4/19/2024 637.00 555170 80 OKFUSKEE COUNTY CONSERVATION 00073193 19401 3000001 4/19/2024 188.13 555170 80 OKFUSKEE COUNTY CONSERVATION 00073193 19401 3000001 4/19/2024 194.93.3 555170<	I DISTRICT
00073191 19401 3000001 4/19/2024 3,350.08 555170 05 CIMARRON COUNTY CONSERVATION 00073192 19401 3000001 4/19/2024 3,739.59 555170 05 GREER COUNTY CONSERVATION DIS 00073192 19401 3000001 4/19/2024 186.75 555170 80 GREER COUNTY CONSERVATION DIS 00073192 19401 3000001 4/19/2024 125.00 555170 63 GREER COUNTY CONSERVATION DIS 00073192 40000 3000001 4/19/2024 139.83 555170 66 OKFUSKEE COUNTY CONSERVATION DIS 00073193 19401 3000001 4/19/2024 3,524.88 555170 05 OKFUSKEE COUNTY CONSERVATION 00073193 19401 3000001 4/19/2024 139.83 555170 80 OKFUSKEE COUNTY CONSERVATION 00073193 19401 3000001 4/19/2024 139.83 555170 80 OKFUSKEE COUNTY CONSERVATION 00073193 19401 3000001 4/19/2024 139.83 555170	I DISTRICT
00073192 19401 300001 4/19/2024 3,739.59 555170 05 GREER COUNTY CONSERVATION DIS 00073192 19401 3000001 4/19/2024 186.75 555170 80 GREER COUNTY CONSERVATION DIS 00073192 19401 3000001 4/19/2024 125.00 555170 81 GREER COUNTY CONSERVATION DIS 00073192 19401 3000001 4/19/2024 125.00 555170 63 GREER COUNTY CONSERVATION DIS 00073193 19401 3000001 4/19/2024 4,336.82 555170 06 OKFUSKEE COUNTY CONSERVATION DIS 00073193 19401 3000001 4/19/2024 3,524.88 555170 80 OKFUSKEE COUNTY CONSERVATION 00073193 19401 3000001 4/19/2024 189.83 555170 80 OKFUSKEE COUNTY CONSERVATION 00073193 19401 3000001 4/19/2024 189.83 555170 80 OKFUSKEE COUNTY CONSERVATION DIST 00073194 19401 3000001 4/19/2024 139.83 555170 </td <td>TRICT</td>	TRICT
00073192 19401 3000001 4/19/2024 186.75 555170 80 GREER COUNTY CONSERVATION DIS 00073192 19401 3000001 4/19/2024 39.16 555170 81 GREER COUNTY CONSERVATION DIS 00073192 19401 3000001 4/19/2024 139.83 555170 63 GREER COUNTY CONSERVATION DIS 00073193 19401 3000001 4/19/2024 139.83 555170 66 GREER COUNTY CONSERVATION DIS 00073193 19401 3000001 4/19/2024 3,524.88 555170 60 OKFUSKEE COUNTY CONSERVATION 00073193 19401 3000001 4/19/2024 185.13 555170 80 OKFUSKEE COUNTY CONSERVATION 00073193 19401 3000001 4/19/2024 189.3 555170 80 OKFUSKEE COUNTY CONSERVATION DIST 00073193 40000 3000001 4/19/2024 3,298.76 555170 05 ELLIS COUNTY CONSERVATION DIST 00073194 19401 3000001 4/19/2024 3,931.35 555170	
00073192 19401 3000001 4/19/2024 39.16 555170 81 GREER COUNTY CONSERVATION DIS 00073192 19401 3000001 4/19/2024 125.00 555170 63 GREER COUNTY CONSERVATION DIS 00073192 40000 3000001 4/19/2024 139.83 555170 66 GREER COUNTY CONSERVATION DIS 00073193 19401 3000001 4/19/2024 4,336.82 555170 06 OKFUSKEE COUNTY CONSERVATION 00073193 19401 3000001 4/19/2024 637.00 555170 80 OKFUSKEE COUNTY CONSERVATION 00073193 19401 3000001 4/19/2024 139.83 555170 80 OKFUSKEE COUNTY CONSERVATION 00073193 19401 3000001 4/19/2024 139.83 555170 80 OKFUSKEE COUNTY CONSERVATION DIST 00073194 19401 3000001 4/19/2024 3,298.76 555170 55 ELLIS COUNTY CONSERVATION DIST 00073194 19401 3000001 4/19/2024 3,931.35 555170	
00073192 19401 3000001 4/19/2024 125.00 555170 63 GREER COUNTY CONSERVATION DIS 00073192 40000 3000001 4/19/2024 139.83 555170 86 GREER COUNTY CONSERVATION DIS 00073193 19401 3000001 4/19/2024 3,524.88 555170 06 OKFUSKEE COUNTY CONSERVATION 00073193 19401 3000001 4/19/2024 3,524.88 555170 80 OKFUSKEE COUNTY CONSERVATION 00073193 19401 3000001 4/19/2024 185.13 555170 80 OKFUSKEE COUNTY CONSERVATION 00073193 40000 3000001 4/19/2024 185.13 555170 80 OKFUSKEE COUNTY CONSERVATION DIST 00073194 19401 3000001 4/19/2024 1,30.71 555170 05 ELLIS COUNTY CONSERVATION DIST 00073194 19401 3000001 4/19/2024 3,98.76 555170 05 ELLIS COUNTY CONSERVATION DIST 00073194 19401 3000001 4/19/2024 3,931.35 555170<	
00073192 40000 300001 4/19/2024 139.83 555170 86 GREER COUNTY CONSERVATION DIS 00073193 19401 3000001 4/19/2024 4,336.82 555170 06 OKFUSKEE COUNTY CONSERVATION 00073193 19401 3000001 4/19/2024 637.00 555170 80 OKFUSKEE COUNTY CONSERVATION 00073193 19401 3000001 4/19/2024 637.00 555170 80 OKFUSKEE COUNTY CONSERVATION 00073193 19401 3000001 4/19/2024 185.13 555170 80 OKFUSKEE COUNTY CONSERVATION 00073194 19401 3000001 4/19/2024 198.83 555170 86 CREUS COUNTY CONSERVATION DIST 00073194 19401 3000001 4/19/2024 3,298.76 555170 07 GREER COUNTY CONSERVATION DIST 00073194 19401 3000001 4/19/2024 139.83 555170 05 ELLIS COUNTY CONSERVATION DIST 00073194 19401 3000001 4/19/2024 3,981.35 555170	TRICT
00073193 19401 300001 4/19/2024 4,336.82 555170 06 OKFUSKEE COUNTY CONSERVATION 00073193 19401 300001 4/19/2024 3,524.88 555170 05 OKFUSKEE COUNTY CONSERVATION 00073193 19401 3000001 4/19/2024 637.00 555170 80 OKFUSKEE COUNTY CONSERVATION 00073193 19401 3000001 4/19/2024 139.83 555170 82 OKFUSKEE COUNTY CONSERVATION 00073194 19401 3000001 4/19/2024 139.83 555170 12 ELLIS COUNTY CONSERVATION DIST 00073194 19401 3000001 4/19/2024 1,30.71 555170 05 ELLIS COUNTY CONSERVATION DIST 00073194 19401 3000001 4/19/2024 3,298.76 555170 05 ELLIS COUNTY CONSERVATION DIST 00073194 19401 3000001 4/19/2024 5,641.03 555170 01 ELLIS COUNTY CONSERVATION DIST 00073194 19401 3000001 4/19/2024 3,931.35 555170 <td>TRICT</td>	TRICT
00073193 19401 3000001 4/19/2024 3,524.88 555170 05 OKFUSKEE COUNTY CONSERVATION 00073193 19401 3000001 4/19/2024 637.00 555170 80 OKFUSKEE COUNTY CONSERVATION 00073193 19401 3000001 4/19/2024 185.13 555170 82 OKFUSKEE COUNTY CONSERVATION 00073194 19401 3000001 4/19/2024 198.83 555170 12 ELLIS COUNTY CONSERVATION 00073192 19401 3000001 4/19/2024 1,30.71 555170 07 GREER COUNTY CONSERVATION DISTI 00073194 19401 3000001 4/19/2024 1,39.83 555170 05 ELLIS COUNTY CONSERVATION DISTI 00073194 19401 3000001 4/19/2024 3,298.76 555170 05 ELLIS COUNTY CONSERVATION DISTI 00073194 19401 3000001 4/19/2024 5,641.03 555170 01 ELLIS COUNTY CONSERVATION DISTI 00073196 19401 3000001 4/19/2024 3,931.35 555170<	
00073193 19401 3000001 4/19/2024 637.00 555170 80 OKFUSKEE COUNTY CONSERVATION 00073193 19401 3000001 4/19/2024 185.13 555170 82 OKFUSKEE COUNTY CONSERVATION 00073193 40000 3000001 4/19/2024 139.83 555170 86 OKFUSKEE COUNTY CONSERVATION DIST 00073194 19401 3000001 4/19/2024 1,130.71 555170 07 GREER COUNTY CONSERVATION DIST 00073194 19401 3000001 4/19/2024 3,298.76 555170 05 ELLIS COUNTY CONSERVATION DIST 00073194 19401 3000001 4/19/2024 139.83 555170 05 ELLIS COUNTY CONSERVATION DIST 00073194 19401 3000001 4/19/2024 3,691.3 555170 01 ELLIS COUNTY CONSERVATION DIST 00073194 19401 3000001 4/19/2024 3,691.3 555170 03 ELLIS COUNTY CONSERVATION DIST 00073195 19401 3000001 4/19/2024 3,69.13 5551	DISTRICT
00073193 19401 300001 4/19/2024 185.13 555170 82 OKFUSKEE COUNTY CONSERVATION 00073193 40000 300001 4/19/2024 139.83 555170 12 ELLIS COUNTY CONSERVATION DIST 00073194 19401 3000001 4/19/2024 968.85 555170 12 ELLIS COUNTY CONSERVATION DIST 00073192 19401 3000001 4/19/2024 1,30.71 555170 07 GREER COUNTY CONSERVATION DIST 00073194 19401 3000001 4/19/2024 3,298.76 555170 05 ELLIS COUNTY CONSERVATION DIST 00073194 40000 3000001 4/19/2024 5,641.03 555170 01 ELLIS COUNTY CONSERVATION DIST 00073194 40000 3000001 4/19/2024 3,981.35 555170 03 ELLIS COUNTY CONSERVATION DIST 00073195 19401 3000001 4/19/2024 3,981.35 555170 03 ELLIS COUNTY CONSERVATION DIST 00073196 19401 3000001 4/19/2024 3,480.53 555	
00073193 40000 300001 4/19/2024 139.83 555170 86 OKFUSKEE COUNTY CONSERVATION 00073194 19401 300001 4/19/2024 968.85 555170 12 ELLIS COUNTY CONSERVATION DIST 00073192 19401 300001 4/19/2024 1,130.71 555170 07 GREER COUNTY CONSERVATION DIST 00073194 19401 3000001 4/19/2024 3,298.76 555170 05 ELLIS COUNTY CONSERVATION DIST 00073194 40000 3000001 4/19/2024 139.83 555170 05 ELLIS COUNTY CONSERVATION DIST 00073194 19401 3000001 4/19/2024 5,641.03 555170 01 ELLIS COUNTY CONSERVATION DIST 00073194 40000 3000001 4/19/2024 3,931.35 555170 03 ELLIS COUNTY CONSERVATION DIST 00073195 19401 3000001 4/19/2024 269.13 555170 03 MARSHALL COUNTY CONSERVATION DIST 00073196 19401 3000001 4/19/2024 3,480.53 55	DISTRICT
000731941940130000014/19/2024968.8555517012ELLIS COUNTY CONSERVATION DIST000731921940130000014/19/20241,130.7155517007GREER COUNTY CONSERVATION DIST000731941940130000014/19/20243,298.7655517005ELLIS COUNTY CONSERVATION DIST000731944000030000014/19/2024139.8355517086ELLIS COUNTY CONSERVATION DIST000731941940130000014/19/20245,641.0355517001ELLIS COUNTY CONSERVATION DIST000731944000030000014/19/20242,69.1355517003ELLIS COUNTY CONSERVATION DIST000731951940130000014/19/20242,69.1355517008MARSHALL COUNTY CONSERVATION DIST000731961940130000014/19/20243,480.5355517008MARSHALL COUNTY CONSERVATION000731961940130000014/19/20243,369.1555517005MARSHALL COUNTY CONSERVATION000731961940130000014/19/2024139.8355517005MARSHALL COUNTY CONSERVATION000731971940130000014/19/20243,713.2855517055ELLIS COUNTY CONSERVATION000731991940130000014/19/20243,772.435551705BLAINE COUNTY CONSERVATION000732001940130000014/19/20243,551.9355517094BLAINE COUNTY CONSERVATION0007320019401	DISTRICT
000731921940130000014/19/20241,130.7155517007GREER COUNTY CONSERVATION DIST000731941940130000014/19/20243,298.7655517005ELLIS COUNTY CONSERVATION DIST000731944000030000014/19/2024139.8355517086ELLIS COUNTY CONSERVATION DIST000731941940130000014/19/20245,641.0355517001ELLIS COUNTY CONSERVATION DIST000731944000030000014/19/20243,931.3555517003ELLIS COUNTY CONSERVATION DIST000731951940130000014/19/2024269.1355517094MARSHALL COUNTY CONSERVATION DIST000731961940130000014/19/20243,480.5355517008MARSHALL COUNTY CONSERVATION000731961940130000014/19/2024139.8355517005MARSHALL COUNTY CONSERVATION000731961940130000014/19/2024139.8355517005MARSHALL COUNTY CONSERVATION000731971940130000014/19/20243,713.2855517069MUSKOGEE COUNTY CONSERVATION000731991940130000014/19/20243,72.4355517005BLAINE COUNTY CONSERVATION000732001940130000014/19/20243,551.9355517094BLAINE COUNTY CONSERVATION000732001940130000014/19/20243,713.2855517005BLAINE COUNTY CONSERVATION0007320019401<	
000731941940130000014/19/20243,298.7655517005ELLIS COUNTY CONSERVATION DISTI000731944000030000014/19/2024139.8355517086ELLIS COUNTY CONSERVATION DISTI000731941940130000014/19/20245,641.0355517001ELLIS COUNTY CONSERVATION DISTI000731944000030000014/19/20243,931.3555517003ELLIS COUNTY CONSERVATION DISTI000731951940130000014/19/2024269.1355517094MARSHALL COUNTY CONSERVATION000731961940130000014/19/20243,480.5355517008MARSHALL COUNTY CONSERVATION000731961940130000014/19/20243,369.1555517005MARSHALL COUNTY CONSERVATION000731961940130000014/19/2024139.8355517005MARSHALL COUNTY CONSERVATION000731961940130000014/19/2024139.8355517005MARSHALL COUNTY CONSERVATION000731971940130000014/19/2024139.8355517005PAWNEE COUNTY CONSERVATION000732051940130000014/19/20243,713.2855517005PAWNEE COUNTY CONSERVATION000732001940130000014/19/20243,772.4355517005BLAINE COUNTY CONSERVATION000732001940130000014/19/20243,551.9355517009BLAINE COUNTY CONSERVATION0007320019401300	
00073194400003000014/19/2024139.8355517086ELLIS COUNTY CONSERVATION DIST00073194194013000014/19/20245,641.0355517001ELLIS COUNTY CONSERVATION DIST00073194400003000014/19/20243,931.3555517003ELLIS COUNTY CONSERVATION DIST000731951940130000014/19/2024269.1355517094MARSHALL COUNTY CONSERVATION000731961940130000014/19/20243,480.5355517008MARSHALL COUNTY CONSERVATION000731961940130000014/19/20243,369.1555517005MARSHALL COUNTY CONSERVATION000731961940130000014/19/2024139.8355517005MARSHALL COUNTY CONSERVATION000731961940130000014/19/2024139.8355517005MARSHALL COUNTY CONSERVATION000731971940130000014/19/2024553.505551705PAWNEE COUNTY CONSERVATION DIST000732051940130000014/19/20243,713.2855517069MUSKOGEE COUNTY CONSERVATION000732001940130000014/19/20243,772.4355517005BLAINE COUNTY CONSERVATION DIST000732001940130000014/19/20243,551.9355517094BLAINE COUNTY CONSERVATION DIST000732001940130000014/19/20243,551.9355517009BLAINE COUNTY CONSERVATION DIST0007320019401 </td <td></td>	
000731941940130000014/19/20245,641.0355517001ELLIS COUNTY CONSERVATION DISTI000731944000030000014/19/20243,931.3555517003ELLIS COUNTY CONSERVATION DISTI000731951940130000014/19/2024269.1355517094MARSHALL COUNTY CONSERVATION000731961940130000014/19/20243,480.5355517008MARSHALL COUNTY CONSERVATION000731961940130000014/19/20243,369.1555517005MARSHALL COUNTY CONSERVATION000731961940130000014/19/2024139.8355517005MARSHALL COUNTY CONSERVATION000731964000030000014/19/2024139.8355517086MARSHALL COUNTY CONSERVATION000731971940130000014/19/2024353.50555170ELLIS COUNTY CONSERVATION DISTI000732351940130000014/19/20243,713.2855517005PAWNEE COUNTY CONSERVATION DISTI000732001940130000014/19/20243,772.4355517005BLAINE COUNTY CONSERVATION DISTI000732001940130000014/19/20243,772.4355517005BLAINE COUNTY CONSERVATION DISTI000732001940130000014/19/20243,551.9355517094BLAINE COUNTY CONSERVATION DISTI000732001940130000014/19/20243,551.9355517009BLAINE COUNTY CONSERVATION DISTI000732001	RICT
00073194400003000014/19/20243,931.3555517003ELLIS COUNTY CONSERVATION DISTI00073195194013000014/19/2024269.1355517094MARSHALL COUNTY CONSERVATION000731961940130000014/19/20243,480.5355517008MARSHALL COUNTY CONSERVATION000731961940130000014/19/20243,369.1555517005MARSHALL COUNTY CONSERVATION000731961940130000014/19/2024139.8355517005MARSHALL COUNTY CONSERVATION000731964000030000014/19/2024139.8355517086MARSHALL COUNTY CONSERVATION000731971940130000014/19/20243,713.28555170ELLIS COUNTY CONSERVATIONDISTI000731991940130000014/19/2024318.2555517069MUSKOGEE COUNTY CONSERVATIONDISTI000732001940130000014/19/20243,772.4355517005BLAINE COUNTY CONSERVATIONDISTI000732001940130000014/19/20243,551.9355517094BLAINE COUNTY CONSERVATIONDISTI000732001940130000014/19/20243,551.9355517094BLAINE COUNTY CONSERVATIONDISTI000732001940130000014/19/20243,551.9355517094BLAINE COUNTY CONSERVATIONDISTI000732001940130000014/19/20243,551.9355517094BLAINE COUNTY CONSE	RICT
000731951940130000014/19/2024269.1355517094MARSHALL COUNTY CONSERVATION000731961940130000014/19/20243,480.5355517008MARSHALL COUNTY CONSERVATION000731961940130000014/19/20243,369.1555517005MARSHALL COUNTY CONSERVATION000731964000030000014/19/2024139.8355517005MARSHALL COUNTY CONSERVATION000731971940130000014/19/2024553.50555170ELLIS COUNTY CONSERVATION DIST000732351940130000014/19/20243,713.2855517005PAWNEE COUNTY CONSERVATION DIST000731991940130000014/19/2024318.2555517069MUSKOGEE COUNTY CONSERVATION DIST000732001940130000014/19/20243,772.4355517005BLAINE COUNTY CONSERVATION DIST000732001940130000014/19/20243,551.9355517094BLAINE COUNTY CONSERVATION DIST000732001940130000014/19/20243,551.9355517094BLAINE COUNTY CONSERVATION DIST000732001940130000014/19/20243,551.9355517094BLAINE COUNTY CONSERVATION DIST	
00073196 19401 3000001 4/19/2024 3,480.53 555170 08 MARSHALL COUNTY CONSERVATION 00073196 19401 3000001 4/19/2024 3,369.15 555170 05 MARSHALL COUNTY CONSERVATION 00073196 40000 3000001 4/19/2024 139.83 555170 05 MARSHALL COUNTY CONSERVATION 00073197 19401 3000001 4/19/2024 553.50 555170 ELLIS COUNTY CONSERVATION DIST 00073197 19401 3000001 4/23/2024 3,713.28 555170 05 PAWNEE COUNTY CONSERVATION DIST 00073199 19401 3000001 4/19/2024 318.25 555170 05 PAWNEE COUNTY CONSERVATION DIST 00073200 19401 3000001 4/19/2024 3,772.43 555170 69 MUSKOGEE COUNTY CONSERVATION DIST 00073200 19401 3000001 4/19/2024 3,772.43 555170 05 BLAINE COUNTY CONSERVATION DIST 00073200 19401 3000001 4/19/2024 2,045.35 555170	
00073196 19401 300001 4/19/2024 3,369.15 555170 05 MARSHALL COUNTY CONSERVATION 00073196 40000 300001 4/19/2024 139.83 555170 86 MARSHALL COUNTY CONSERVATION 00073197 19401 3000001 4/19/2024 553.50 555170 ELLIS COUNTY CONSERVATION DIST 00073197 19401 3000001 4/23/2024 3,713.28 555170 05 PAWNEE COUNTY CONSERVATION DIST 00073199 19401 3000001 4/19/2024 318.25 555170 69 MUSKOGEE COUNTY CONSERVATION DIST 00073200 19401 3000001 4/19/2024 3,772.43 555170 05 BLAINE COUNTY CONSERVATION DIST 00073200 19401 3000001 4/19/2024 3,772.43 555170 05 BLAINE COUNTY CONSERVATION DIST 00073200 19401 3000001 4/19/2024 2,045.35 555170 94 BLAINE COUNTY CONSERVATION DIST 00073200 19401 3000001 4/19/2024 3,551.93 555170	
00073196 40000 3000001 4/19/2024 139.83 555170 86 MARSHALL COUNTY CONSERVATION COUNTY CONSERVATION DIST 00073197 19401 3000001 4/19/2024 553.50 555170 ELLIS COUNTY CONSERVATION DIST 00073197 19401 3000001 4/23/2024 3,713.28 555170 05 PAWNEE COUNTY CONSERVATION DIST 00073199 19401 3000001 4/19/2024 318.25 555170 69 MUSKOGEE COUNTY CONSERVATION DIST 00073200 19401 3000001 4/19/2024 3,772.43 555170 69 MUSKOGEE COUNTY CONSERVATION DIST 00073200 19401 3000001 4/19/2024 3,772.43 555170 05 BLAINE COUNTY CONSERVATION DIST 00073200 19401 3000001 4/19/2024 2,045.35 555170 94 BLAINE COUNTY CONSERVATION DIST 00073200 19401 3000001 4/19/2024 3,551.93 555170 09 BLAINE COUNTY CONSERVATION DIST	
00073197 19401 300001 4/19/2024 553.50 555170 ELLIS COUNTY CONSERVATION DISTINATION DISTINATION 00073235 19401 3000001 4/23/2024 3,713.28 555170 05 PAWNEE COUNTY CONSERVATION DISTINATION 00073199 00073200 19401 3000001 4/19/2024 318.25 555170 69 MUSKOGEE COUNTY CONSERVATION DISTINATION 00073200 19401 3000001 4/19/2024 3,772.43 555170 05 BLAINE COUNTY CONSERVATION DISTINATION 00073200 19401 3000001 4/19/2024 2,045.35 555170 94 BLAINE COUNTY CONSERVATION DISTINATION 00073200 19401 3000001 4/19/2024 3,551.93 555170 94 BLAINE COUNTY CONSERVATION DISTINATION 00073200 19401 3000001 4/19/2024 3,551.93 555170 94 BLAINE COUNTY CONSERVATION DISTINATION	
00073235 19401 3000001 4/23/2024 3,713.28 555170 05 PAWNEE COUNTY CONSERVATION DE 00073199 19401 3000001 4/19/2024 318.25 555170 69 MUSKOGEE COUNTY CONSERVATION DE 00073200 19401 3000001 4/19/2024 3,772.43 555170 05 BLAINE COUNTY CONSERVATION DE 00073200 19401 3000001 4/19/2024 2,045.35 555170 94 BLAINE COUNTY CONSERVATION DE 00073200 19401 3000001 4/19/2024 3,551.93 555170 94 BLAINE COUNTY CONSERVATION DE 00073200 19401 3000001 4/19/2024 3,551.93 555170 94 BLAINE COUNTY CONSERVATION DE	
00073199 19401 3000001 4/19/2024 318.25 555170 69 MUSKOGEE COUNTY CONSERVATION 00073200 19401 3000001 4/19/2024 3,772.43 555170 05 BLAINE COUNTY CONSERVATION DIS 00073200 19401 3000001 4/19/2024 2,045.35 555170 94 BLAINE COUNTY CONSERVATION DIS 00073200 19401 3000001 4/19/2024 3,551.93 555170 94 BLAINE COUNTY CONSERVATION DIS 00073200 19401 3000001 4/19/2024 3,551.93 555170 09 BLAINE COUNTY CONSERVATION DIS	
00073200 19401 3000001 4/19/2024 3,772.43 555170 05 BLAINE COUNTY CONSERVATION DIS 00073200 19401 3000001 4/19/2024 2,045.35 555170 94 BLAINE COUNTY CONSERVATION DIS 00073200 19401 3000001 4/19/2024 3,551.93 555170 94 BLAINE COUNTY CONSERVATION DIS	
00073200 19401 3000001 4/19/2024 2,045.35 555170 94 BLAINE COUNTY CONSERVATION DIS 00073200 19401 3000001 4/19/2024 3,551.93 555170 09 BLAINE COUNTY CONSERVATION DIS	
00073200 19401 3000001 4/19/2024 3,551.93 555170 09 BLAINE COUNTY CONSERVATION DIS	
00073201 19401 3000001 4/19/2024 3,551.93 555170 09 BLAINE COUNTY CONSERVATION DIS	
00073204 40000 3000001 4/19/2024 6,420.00 555170 GARFIELD CO CONSERVATION DISTR	ICT
00073205 40000 3000001 4/19/2024 400.00 555170 99 GARVIN CONSERVATION DISTRICT	
00073206 40000 3000001 4/19/2024 1,000.00 555170 99 SEMINOLE COUNTY CONSERVATION	
00073207 40000 3000001 4/19/2024 666.66 555170 99 CIMARRON COUNTY CONSERVATION	
00073208 40000 3000001 4/19/2024 2,000.00 555170 99 CUSTER COUNTY CONSERVATION DI	
00073209 40000 3000001 4/19/2024 1,000.00 555170 99 HARMON COUNTY CONSERVATION	
00073210 40000 3000001 4/19/2024 5,000.00 555170 PAWNEE COUNTY CONSERVATION D	
00073229 40000 3000001 4/23/2024 2,000.00 555170 99 PAYNE COUNTY CONSERVATION DIS	
00073230 40000 3000001 4/23/2024 353.94 555170 99 PAWNEE COUNTY CONSERVATION D	
00073231 19401 3000001 4/23/2024 5,037.32 555170 06 KIOWA COUNTY CONSERVATION DIS	
00073231 19401 3000001 4/23/2024 3,479.30 555170 05 KIOWA COUNTY CONSERVATION DIS	
00073232 19401 3000001 4/23/2024 3,361.58 555170 05 SEQUOYAH COUNTY CONSERVATION	
00073232 19401 3000001 4/23/2024 1,143.24 555170 94 SEQUOYAH COUNTY CONSERVATION	
00073232 40000 3000001 4/23/2024 139.83 555170 86 SEQUOYAH COUNTY CONSERVATION	
00073232 19401 3000001 4/23/2024 678.20 555170 12 SEQUOYAH COUNTY CONSERVATION	
00073233 19401 3000001 4/23/2024 124.37 555170 26 WOODS COUNTY CONSERVATION D	STRICT
00073233 19401 3000001 4/23/2024 102.29 555170 71 WOODS COUNTY CONSERVATION D	
00073233 19401 3000001 4/23/2024 115.00 555170 80 WOODS COUNTY CONSERVATION D	

0007323 19401 3000001 4/3/2024 195.30 555170 81. WODDS COUNTY CONSERVATION DISTRICT 0007333 19401 3000001 4/3/2024 355170 80. WODDS COUNTY CONSERVATION DISTRICT 0007334 19401 3000001 4/3/2024 355170 80. ARBUCKLE CONSERVATION DISTRICT 0007324 19401 3000001 4/3/2024 452.51 555170 71. ARBUCKLE CONSERVATION DISTRICT 0007324 19401 3000001 4/3/2024 555170 71. ARBUCKLE CONSERVATION DISTRICT 0007324 19401 3000001 4/3/2024 193.44 555170 72. ARBUCKLE CONSERVATION DISTRICT 0007324 19401 3000001 4/3/2024 193.45 55170 80. ARBUCKLE CONSERVATION DISTRICT 0007324 19401 3000001 4/3/2024 138.38 55170 80. ARBUCKLE CONSERVATION DISTRICT 00073235 19401 3000001 4/3/2024 27.80 55170 90. ARBUCKLE CONSERVATION DISTRICT </th <th>Voucher</th> <th>Fund</th> <th>Department</th> <th>Date</th> <th>Amount</th> <th>Account</th> <th>Sub</th> <th>Vendor Name</th>	Voucher	Fund	Department	Date	Amount	Account	Sub	Vendor Name
0007323 19401 3000001 4/3/2024 195.30 555170 81. WODDS COUNTY CONSERVATION DISTRICT 0007333 19401 3000001 4/3/2024 355170 65. WODDS COUNTY CONSERVATION DISTRICT 0007324 19401 3000001 4/3/2024 355170 72. ARBUCKLE CONSERVATION DISTRICT 0007324 19401 3000001 4/3/2024 452.51 555170 71. ARBUCKLE CONSERVATION DISTRICT 0007324 19401 3000001 4/3/2024 555170 71. ARBUCKLE CONSERVATION DISTRICT 0007324 19401 3000001 4/3/2024 193.43 555170 72. ARBUCKLE CONSERVATION DISTRICT 0007324 19401 3000001 4/3/2024 193.43 55170 80. ARBUCKLE CONSERVATION DISTRICT 0007324 19401 3000001 4/3/2024 193.43 55170 80. ARBUCKLE CONSERVATION DISTRICT 0007324 19401 3000001 4/3/2024 27.80 55170 80. ARBUCKLE CONSERVATION DISTRICT <td></td> <td></td> <td></td> <td></td> <td></td> <td></td> <td></td> <td></td>								
0007323 14000 3000001 4/3/3/024 139.83 55170 66 WOODS COUNTY CONSERVATION DISTRICT 0007323 149d1 3000001 4/3/3/024 3.455.86 555170 08 REUCKLE CONSERVATION DISTRICT 00073234 149d1 3000001 4/3/3/024 4.52.1 555170 2 ARBUCKLE CONSERVATION DISTRICT 00073234 149d1 3000001 4/3/3/024 65.95 555170 7 ARBUCKLE CONSERVATION DISTRICT 00073234 149d1 3000001 4/3/3/024 555170 8 ARBUCKLE CONSERVATION DISTRICT 00073234 149d1 3000001 4/3/3/024 138.85 555170 6 ARBUCKLE CONSERVATION DISTRICT 00073234 149d1 3000011 4/3/3/024 318.38 555170 6 ARBUCKLE CONSERVATION DISTRICT 00073235 149d1 3000011 4/3/3/024 318.38 555170 6 ARBUCKLE CONSERVATION DISTRICT 00073235 149d1 3000011 4/3/3/024 35107 6 PAWIEE COUNTY CONSERV	00073233	19401	3000001	4/23/2024	29.74	555170	80	WOODS COUNTY CONSERVATION DISTRICT
00079324 19401 3000001 4/37,024 3,22.47 555170 05 WOODS COUNTY CONSERVATION DISTRICT 0007324 19401 3000001 4/37,024 5,55170 20 ARBUCKLE CONSERVATION DISTRICT 0007324 19401 3000001 4/37,024 45,251 555170 71 ARBUCKLE CONSERVATION DISTRICT 0007324 19401 3000011 4/37,024 27,369 555170 72 ARBUCKLE CONSERVATION DISTRICT 0007324 19401 3000011 4/37,024 27,380 555170 80 ARBUCKLE CONSERVATION DISTRICT 0007324 19401 3000001 4/37,024 139,83 555170 80 ARBUCKLE CONSERVATION DISTRICT 0007324 19401 3000001 4/37,024 319,83 555170 80 ARBUCKLE CONSERVATION DISTRICT 00073235 19401 3000001 4/37,024 22,80 PAWNEE CONSERVATION DISTRICT 00073235 19401 3000001 4/37,024 32,80 PS5170 80 PAWNEE CONSERVATION DISTRICT	00073233	19401	3000001	4/23/2024	95.30	555170	81	WOODS COUNTY CONSERVATION DISTRICT
0007324 19401 3000001 4/23/024 3,483.66 553170 0.8 ABBUCKLE CONSERVATION DISTRICT 0007324 19401 3000001 4/23/024 452.1 555170 7.1 ABBUCKLE CONSERVATION DISTRICT 00073241 19401 3000001 4/23/024 553170 7.2 ABBUCKLE CONSERVATION DISTRICT 00073234 19401 3000001 4/23/024 553170 8.0 ABBUCKLE CONSERVATION DISTRICT 00073234 19401 3000001 4/23/024 38.83 555170 8.0 ABBUCKLE CONSERVATION DISTRICT 00073234 19401 3000001 4/23/024 38.83 555170 60 ABBUCKLE CONSERVATION DISTRICT 00073235 19401 3000001 4/23/024 32.80 555170 80 APABUE COUNTY CONSERVATION DISTRICT 00073235 19401 3000001 4/23/024 32.80 555170 80 APABUE COUNTY CONSERVATION DISTRICT 00073245 19401 3000001 4/23/024 32.55170 80 PAVMEE COUNTY CONSERVATION DISTRICT	00073233	40000	3000001	4/23/2024	139.83	555170	86	WOODS COUNTY CONSERVATION DISTRICT
0007324 19401 3000001 4/23/024 553170 20 ARBUCKE CONSERVATION DISTRICT 0007324 19401 3000001 4/23/024 86.99 555170 71 ARBUCKE CONSERVATION DISTRICT 0007324 19401 3000001 4/23/024 555170 72 ARBUCKE CONSERVATION DISTRICT 0007324 19401 3000001 4/23/024 159.38 555170 80 ARBUCKE CONSERVATION DISTRICT 00073234 19401 3000001 4/23/024 38.87 555170 66 ARBUCKE CONSERVATION DISTRICT 00073235 19401 3000001 4/23/024 38.88 555170 67 ARBUCKE CONSERVATION DISTRICT 00073235 19401 3000001 4/23/024 318.38 555170 87 PAWNEE COUNTY CONSERVATION DISTRICT 0007325 19401 3000001 4/23/024 134.38 555170 87 PAWNEE COUNTY CONSERVATION DISTRICT 0007325 19401 3000001 4/23/024 39.40 555170 87 PAWNEE COUNTY CONSERVATION DI	00073233	19401	3000001	4/23/2024	3,222.47	555170	05	WOODS COUNTY CONSERVATION DISTRICT
0007324 19401 3000011 4/23/024 45.21 555170 71 ABBUCKLE CONSERVATION DISTRICT 0007324 19401 3000001 4/23/024 273.09 555170 72 ABBUCKLE CONSERVATION DISTRICT 0007324 19401 3000001 4/23/024 103.94 555170 82 ABBUCKLE CONSERVATION DISTRICT 0007324 19401 3000001 4/23/024 138.83 555170 64 ABBUCKLE CONSERVATION DISTRICT 00073234 19401 3000001 4/23/024 3.88.3 555170 65 ABBUCKLE CONSERVATION DISTRICT 00073235 19401 3000001 4/23/024 3.88.3 555170 80 PAWNEE COUNTY CONSERVATION DISTRICT 00073235 19401 3000001 4/23/024 193.83 555170 80 PAWNEE COUNTY CONSERVATION DISTRICT 00073255 19401 3000001 4/23/024 325.00 55170 80 PAWNEE COUNTY CONSERVATION DISTRICT 00073248 19401 3000001 4/23/024 325.55170 80	00073234	19401	3000001	4/23/2024	3,485.86	555170	08	ARBUCKLE CONSERVATION DISTRICT
0007324 19401 3000001 4/23/2024 86.99 555170 71 ARBUCKLE CONSERVATION DISTRICT 00073234 19401 3000001 4/23/2024 57.38 555170 80 ARBUCKLE CONSERVATION DISTRICT 00073234 19401 3000001 4/23/2024 119.9.3 555170 80 ARBUCKLE CONSERVATION DISTRICT 00073234 19401 3000001 4/23/2024 3.88.76 555170 80 ARBUCKLE CONSERVATION DISTRICT 00073235 19401 3000001 4/23/2024 3.88.76 555170 80 ARBUCKLE CONSERVATION DISTRICT 00073235 19401 3000001 4/23/2024 3.28.00 555170 80 PAWNEE COUNTY CONSERVATION DISTRICT 00073235 19401 3000001 4/23/2024 19.11 555170 80 PAWNEE COUNTY CONSERVATION DISTRICT 00073235 19401 3000001 4/23/2024 19.400 555170 80 PAWNEE COUNTY CONSERVATION DISTRICT 00073248 19401 3000001 4/23/2024 19.40	00073234	19401	3000001	4/23/2024	52.51	555170	20	ARBUCKLE CONSERVATION DISTRICT
00072324 19401 3000001 4/23/2024 273.09 555170 82 ARBUCKLE CONSERVATION DISTRICT 00073234 19401 3000001 4/23/2024 198.38 555170 82 ARBUCKLE CONSERVATION DISTRICT 00073234 19401 3000001 4/23/2024 138.87 555170 86 ARBUCKLE CONSERVATION DISTRICT 00073235 19401 3000001 4/23/2024 3.216.27 555170 80 ARBUCKLE CONSERVATION DISTRICT 00073235 19401 3000001 4/23/2024 3.210.27 555170 80 PAWNEE COUNTY CONSERVATION DISTRICT 00073235 19401 3000001 4/23/2024 325.00 555170 80 PAWNEE COUNTY CONSERVATION DISTRICT 00073248 19401 3000001 4/23/2024 3.55170 80 TEAS COUNTY CONSERVATION DISTRICT 00073246 19401 3000001 4/23/2024 3.55170 80 TEAS COUNTY CONSERVATION DISTRICT 00073246 19401 3000001 4/23/2024 3.55170 80 TEAS COUNTY CON	00073234	19401	3000001	4/23/2024	45.21	555170	71	ARBUCKLE CONSERVATION DISTRICT
00073234 19401 3000001 4/73/2024 57.38 S55170 80 ARBUCKLE CONSERVATION DISTRICT 00073234 19401 3000001 4/73/2024 139.83 S55170 80 ARBUCKLE CONSERVATION DISTRICT 00073234 19401 3000001 4/73/2024 3,2127 S55170 80 ARBUCKLE CONSERVATION DISTRICT 00073235 19401 3000001 4/73/2024 3,2127 S55170 80 ARBUCKLE CONSERVATION DISTRICT 00073235 19401 3000001 4/73/2024 2,780 555170 80 PAWNEE COUNTY CONSERVATION DISTRICT 00073255 19401 3000001 4/73/2024 19.93 S55170 80 PAWNEE COUNTY CONSERVATION DISTRICT 00073254 19401 3000001 4/73/2024 3,765.08 S55170 80 FAKAS COUNTY CONSERVATION DISTRICT 00073248 19401 3000001 4/73/2024 3,765.08 S55170 80 TEXAS COUNTY CONSERVATION DISTRICT 00073246 19401 3000001 4/73/2024 3,765.08	00073234	19401	3000001	4/23/2024	86.99	555170	71	ARBUCKLE CONSERVATION DISTRICT
00073234 19401 3000001 4/32/2024 199.44 555170 86 ARBUCKLE CONSERVATION DISTRICT 00073234 19401 3000001 4/32/2024 3,858.76 555170 66 ARBUCKLE CONSERVATION DISTRICT 00073234 19401 3000001 4/32/2024 3,838 555170 67 ARBUCKLE CONSERVATION DISTRICT 00073235 19401 3000001 4/32/2024 27.80 555170 80 PAWNEE COUNTY CONSERVATION DISTRICT 00073235 19401 3000001 4/32/2024 27.80 555170 82 PAWNEE COUNTY CONSERVATION DISTRICT 00073235 19401 3000001 4/32/2024 27.66 555170 86 PAWNEE COUNTY CONSERVATION DISTRICT 00073248 40000 3000001 4/23/2024 3,765.08 555170 86 TARAS COUNTY CONSERVATION DISTRICT 00073246 19401 3000001 4/23/2024 3,765.08 555170 65 TARAS COUNTY CONSERVATION DISTRICT 00073246 19401 3000001 4/23/2024 3,755.08<	00073234	19401	3000001	4/23/2024	273.09	555170	72	ARBUCKLE CONSERVATION DISTRICT
00072324 40000 3000001 4/3/2024 3.88.7 555170 66 ARBUCKLE CONSERVATION DISTRICT 00073234 19401 3000001 4/3/2024 3.88.7 555170 65 ARBUCKLE CONSERVATION DISTRICT 00073235 19401 3000001 4/3/2024 13.8.8 555170 80 PAWNEE COUNTY CONSERVATION DISTRICT 00073235 19401 3000001 4/3/2024 15.11 555170 82 PAWNEE COUNTY CONSERVATION DISTRICT 00073235 19401 3000001 4/3/2024 15.11 555170 80 PAWNEE COUNTY CONSERVATION DISTRICT 00073248 19401 3000001 4/3/2024 2.574.66 555170 80 FEXAS COUNTY CONSERVATION DISTRICT 00073246 19401 3000001 4/3/2024 3.765.08 555170 60 HARMON COUNTY CONSERVATION DISTRICT 00073246 19401 3000001 4/3/2024 3.765.08 555170 65 HARMON COUNTY CONSERVATION DISTRICT 00073246 19401 3000001 4/3/2024 3.765.08 </td <td>00073234</td> <td>19401</td> <td>3000001</td> <td>4/23/2024</td> <td>57.38</td> <td>555170</td> <td>80</td> <td>ARBUCKLE CONSERVATION DISTRICT</td>	00073234	19401	3000001	4/23/2024	57.38	555170	80	ARBUCKLE CONSERVATION DISTRICT
00073234 19401 3000001 4/32/024 3,887.6 555170 60 ARBUCKLE CONSERVATION DISTRICT 00073235 19401 3000001 4/32/024 218.38 555170 80 PAWNEE COUNTY CONSERVATION DISTRICT 00073235 19401 3000001 4/32/024 27.80 555170 80 PAWNEE COUNTY CONSERVATION DISTRICT 00073235 19401 3000001 4/32/024 325.00 555170 80 PAWNEE COUNTY CONSERVATION DISTRICT 00073235 19401 3000001 4/32/024 325.00 555170 80 PAWNEE COUNTY CONSERVATION DISTRICT 00073234 40000 3000001 4/32/024 3.070.82 555170 60 RARMON COUNTY CONSERVATION DISTRICT 00073246 19401 3000001 4/32/024 3.765.08 555170 60 HARMON COUNTY CONSERVATION DISTRICT 00073246 19401 3000001 4/32/024 3.765.08 555170 60 HARMON COUNTY CONSERVATION DISTRICT 00073246 19401 3000001 4/32/024 3.	00073234	19401	3000001	4/23/2024	109.94	555170	82	ARBUCKLE CONSERVATION DISTRICT
00073235 19401 3000001 4/3/2024 3210.27 555170 69 ARRUCKE CONSREVATION DISTRICT 00073235 19401 3000001 4/32/024 318.8 555170 80 PAWNEE COUNTY CONSREVATION DISTRICT 00073235 19401 3000001 4/32/024 27.80 555170 82 PAWNEE COUNTY CONSREVATION DISTRICT 00073235 19401 3000001 4/32/024 325.00 555170 82 PAWNEE COUNTY CONSREVATION DISTRICT 00073235 40000 3000001 4/32/024 325.00 55170 99 OSAGE COUNTY CONSREVATION DISTRICT 00073248 40000 3000001 4/23/024 3.765.08 555170 60 HARMON COUNTY CONSREVATION DISTRICT 00073246 19401 3000001 4/23/024 3.765.08 555170 60 HARMON COUNTY CONSREVATION DISTRICT 00073246 19401 3000001 4/23/024 139.83 555170 69 HARMON COUNTY CONSREVATION DISTRICT 00073247 19401 3000001 4/23/024 139.83 </td <td>00073234</td> <td>40000</td> <td>3000001</td> <td>4/23/2024</td> <td>139.83</td> <td>555170</td> <td>86</td> <td>ARBUCKLE CONSERVATION DISTRICT</td>	00073234	40000	3000001	4/23/2024	139.83	555170	86	ARBUCKLE CONSERVATION DISTRICT
00073235 19401 3000001 4/23/2024 27.80 555170 69 PAWNEE COUNTY CONSERVATION DISTRICT 00073235 19401 3000001 4/23/2024 27.80 555170 80 PAWNEE COUNTY CONSERVATION DISTRICT 00073235 19401 3000001 4/23/2024 325.00 555170 80 PAWNEE COUNTY CONSERVATION DISTRICT 00073235 19401 3000001 4/23/2024 325.00 555170 99 OSAGE COUNTY CONSERVATION DISTRICT 00073248 19401 3000001 4/23/2024 3,070.82 555170 05 TEXAS COUNTY CONSERVATION DISTRICT 00073246 19401 3000001 4/23/2024 3,070.82 555170 05 TEXAS COUNTY CONSERVATION DISTRICT 00073246 19401 3000001 4/23/2024 448.90 555170 69 HARMON COUNTY CONSERVATION DISTRICT 00073246 19401 3000001 4/23/2024 383.83 555170 65 PAWNE COUNTY CONSERVATION DISTRICT 00073247 19401 3000001 4/23/2024	00073234	19401	3000001	4/23/2024	3,858.76	555170	06	ARBUCKLE CONSERVATION DISTRICT
00073235 19401 3000001 4/23/2024 19.11 S55170 80 PAWNEE COUNTY CONSERVATION DISTRICT 00073235 19401 3000001 4/23/2024 19.11 S55170 82 PAWNEE COUNTY CONSERVATION DISTRICT 00073235 40000 3000001 4/23/2024 139.83 S55170 86 PAWNEE COUNTY CONSERVATION DISTRICT 00073234 40000 3000001 4/23/2024 3,670.82 S55170 08 FEXAS COUNTY CONSERVATION DISTRICT 00073246 19401 3000001 4/23/2024 3,761.82 S55170 05 HARMON COUNTY CONSERVATION DISTRICT 00073246 19401 3000001 4/23/2024 3,765.08 S55170 05 HARMON COUNTY CONSERVATION DISTRICT 00073246 19401 3000001 4/23/2024 139.83 S55170 05 HARMON COUNTY CONSERVATION DISTRICT 00073247 19401 3000001 4/23/2024 139.83 S55170 05 FAVE COUNTY CONSERVATION DISTRICT 00073241 19401 3000001 4/23/2024	00073234	19401	3000001	4/23/2024	3,210.27	555170	05	ARBUCKLE CONSERVATION DISTRICT
00073235 19401 3000001 4/23/2024 19.11 555170 82 PAWREE COUNTY CONSERVATION DISTRICT 00073235 19401 3000001 4/23/2024 325.00 555170 86 PAWREE COUNTY CONSERVATION DISTRICT 00073238 40000 3000001 4/23/2024 3,940.00 555170 99 OSAGE COUNTY CONSERVATION DISTRICT 00073248 19401 3000001 4/23/2024 3,970.82 555170 05 TEXAS COUNTY CONSERVATION DISTRICT 00073246 19401 3000001 4/23/2024 3,970.82 555170 05 HARMON COUNTY CONSERVATION DISTRICT 00073246 19401 3000001 4/23/2024 438.93 555170 05 HARMON COUNTY CONSERVATION DISTRICT 00073247 19401 3000001 4/23/2024 139.83 555170 05 PAYNE COUNTY CONSERVATION DISTRICT 00073247 19401 3000001 4/23/2024 139.83 555170 05 PAYNE COUNTY CONSERVATION DISTRICT 00073248 19401 3000001 4/23/2024	00073235	19401	3000001	4/23/2024	318.38	555170	69	PAWNEE COUNTY CONSERVATION DISTRICT
0073235 19401 3000001 4/23/2024 325.00 555170 92 PAWNEE COUNTY CONSERVATION DISTRICT 00073235 40000 3000001 4/23/2024 9,440.00 555170 98 FXARE COUNTY CONSERVATION DISTRICT 00073238 40000 3000001 4/23/2024 2,574.66 555170 05 TEXAS COUNTY CONSERVATION DISTRICT 00073248 19401 3000001 4/23/2024 3,476.66 555170 05 TEXAS COUNTY CONSERVATION DISTRICT 00073246 19401 3000001 4/23/2024 3,476.08 555170 05 HARMON COUNTY CONSERVATION DISTRICT 00073246 19401 3000001 4/23/2024 139.83 555170 65 HARMON COUNTY CONSERVATION DISTRICT 00073247 40000 3000001 4/23/2024 139.83 555170 55 FXAS COUNTY CONSERVATION DISTRICT 00073250 19401 3000001 4/23/2024 398.3 555170 55 TEXAS COUNTY CONSERVATION DISTRICT 00073250 19401 3000001 4/23/2024	00073235	19401	3000001	4/23/2024	27.80	555170	80	PAWNEE COUNTY CONSERVATION DISTRICT
00073235 4000 3000001 4/23/2024 139.83 555170 96 PAPRLE COUNTY CONSERVATION DISTRICT 00073238 40000 3000001 4/23/2024 2,574.65 555170 95 TEXAS COUNTY CONSERVATION DISTRICT 00073248 19401 3000001 4/23/2024 3,070.82 555170 05 TEXAS COUNTY CONSERVATION DISTRICT 00073246 19401 3000001 4/23/2024 3,765.08 555170 05 HARMON COUNTY CONSERVATION DISTRICT 00073246 19401 3000001 4/23/2024 3,765.08 555170 05 HARMON COUNTY CONSERVATION DISTRICT 00073247 19401 3000001 4/23/2024 3,716.04 555170 05 PAYNE COUNTY CONSERVATION DISTRICT 00073250 19401 3000001 4/23/2024 3,83.0 555170 05 KONAWA CONSERVATION DISTRICT 00073250 19401 3000001 4/23/2024 3,83.0 555170 05 KONAWA CONSERVATION DISTRICT 00073251 19401 3000001 4/23/2024 13	00073235	19401	3000001	4/23/2024	19.11	555170	82	PAWNEE COUNTY CONSERVATION DISTRICT
00073238 40000 3000001 4/23/2024 9,40.00 S55170 99 OSAGE COUNTY CONSERVATION DISTRICT 00073248 40000 3000001 4/23/2024 2,574.66 S55170 08 TEXAS COUNTY CONSERVATION DISTRICT 00073246 19401 3000001 4/23/2024 3,401.25 S55170 05 HARMON COUNTY CONSERVATION DISTRICT 00073246 19401 3000001 4/23/2024 3,765.08 S55170 05 HARMON COUNTY CONSERVATION DISTRICT 00073246 40000 3000001 4/23/2024 139.83 S55170 05 PAYNE COUNTY CONSERVATION DISTRICT 00073247 40000 3000001 4/23/2024 139.83 S55170 95 TEXAS COUNTY CONSERVATION DISTRICT 00073247 19401 3000001 4/23/2024 139.83 S55170 95 TEXAS COUNTY CONSERVATION DISTRICT 00073250 19401 3000001 4/23/2024 139.83 S55170 95 KTAS COUNTY CONSERVATION DISTRICT 00073251 19401 3000001 4/23/2024	00073235	19401	3000001	4/23/2024	325.00	555170	92	PAWNEE COUNTY CONSERVATION DISTRICT
00073248 40000 3000001 4/23/2024 2,574.66 S55170 08 TEXAS COUNTY CONSERVATION DISTRICT 00073248 19401 3000001 4/23/2024 3,070.82 S55170 05 TEXAS COUNTY CONSERVATION DISTRICT 00073246 19401 3000001 4/23/2024 3,65.08 S55170 05 HARMON COUNTY CONSERVATION DISTRICT 00073246 19401 3000001 4/23/2024 3,76.08 S55170 05 HARMON COUNTY CONSERVATION DISTRICT 00073247 19401 3000001 4/23/2024 3,716.04 S55170 05 HARMON COUNTY CONSERVATION DISTRICT 00073247 19401 3000001 4/23/2024 398.378 S55170 05 KONAWA CONSERVATION DISTRICT 00073250 19401 3000001 4/23/2024 139.83 S55170 05 KONAWA CONSERVATION DISTRICT 00073251 19401 3000001 4/23/2024 139.83 S55170 05 KONAWA CONSERVATION DISTRICT 00073251 19401 3000001 4/23/2024 139.83 </td <td>00073235</td> <td>40000</td> <td>3000001</td> <td>4/23/2024</td> <td>139.83</td> <td>555170</td> <td>86</td> <td>PAWNEE COUNTY CONSERVATION DISTRICT</td>	00073235	40000	3000001	4/23/2024	139.83	555170	86	PAWNEE COUNTY CONSERVATION DISTRICT
00073248 19401 300001 4/23/2024 3,070.82 \$55170 05 TEXAS COUNTY CONSERVATION DISTRICT 00073246 19401 3000001 4/23/2024 3,491.25 \$55170 02 HARMON COUNTY CONSERVATION DISTRICT 00073246 19401 3000001 4/23/2024 448.90 \$55170 69 HARMON COUNTY CONSERVATION DISTRICT 00073247 19401 3000001 4/23/2024 139.83 \$55170 69 HARMON COUNTY CONSERVATION DISTRICT 00073247 19401 3000001 4/23/2024 139.83 \$55170 86 HARMON COUNTY CONSERVATION DISTRICT 00073250 19401 3000001 4/23/2024 139.83 \$55170 68 KONAWA CONSERVATION DISTRICT 00073250 19401 3000001 4/23/2024 139.83 \$55170 68 MAVES COUNTY CONSERVATION DISTRICT 00073251 19401 3000001 4/23/2024 121.75 555170 68 MAYES COUNTY CONSERVATION DISTRICT 00073251 19401 3000001 4/23/2024 2	00073238	40000	3000001	4/23/2024	9,440.00	555170	99	OSAGE COUNTY CONSERVATION DISTRICT
00073246 19401 3000001 4/23/2024 3,491.25 555170 02 HARMON COUNTY CONSERVATION DISTRICT 00073246 19401 3000001 4/23/2024 448.90 555170 69 HARMON COUNTY CONSERVATION DISTRICT 00073246 40000 3000001 4/23/2024 139.83 555170 66 HARMON COUNTY CONSERVATION DISTRICT 00073247 19401 3000001 4/23/2024 139.83 555170 65 PAYNE COUNTY CONSERVATION DISTRICT 00073247 19401 3000001 4/23/2024 139.83 555170 65 PAYNE COUNTY CONSERVATION DISTRICT 00073250 19401 3000001 4/23/2024 139.83 555170 65 KONAWA CONSERVATION DISTRICT 00073251 19401 3000001 4/23/2024 1217.52 555170 68 MAYES COUNTY CONSERVATION DISTRICT 00073251 19401 3000001 4/23/2024 205.69 555170 69 MAYES COUNTY CONSERVATION DISTRICT 00073251 19401 3000001 4/23/2024 13	00073248	40000	3000001	4/23/2024	2,574.66	555170	08	TEXAS COUNTY CONSERVATION DISTRICT
00073246 19401 3000001 4/23/2024 3,765.08 555170 05 HARMON COUNTY CONSERVATION DISTRICT 00073246 19401 3000001 4/23/2024 139.83 555170 65 HARMON COUNTY CONSERVATION DISTRICT 00073247 19401 3000001 4/23/2024 139.83 555170 86 HARMON COUNTY CONSERVATION DISTRICT 00073247 19401 3000001 4/23/2024 139.83 555170 86 PAYNE COUNTY CONSERVATION DISTRICT 00073250 19401 3000001 4/23/2024 139.83 555170 86 KONAWA CONSERVATION DISTRICT 00073250 19401 3000001 4/23/2024 121.752 555170 86 KONAWA CONSERVATION DISTRICT 00073251 19401 3000001 4/23/2024 206.36 555170 69 MAYES COUNTY CONSERVATION DISTRICT 00073251 19401 3000001 4/23/2024 205.69 555170 69 MAYES COUNTY CONSERVATION DISTRICT 00073251 19401 3000001 4/23/2024 3055.170	00073248	19401	3000001	4/23/2024	3,070.82	555170	05	TEXAS COUNTY CONSERVATION DISTRICT
00073246 19401 3000001 4/23/2024 448.90 555170 69 HARMON COUNTY CONSERVATION DISTRICT 00073246 40000 3000001 4/23/2024 139.83 555170 65 PAYNE COUNTY CONSERVATION DISTRICT 00073247 40000 3000001 4/23/2024 139.83 555170 86 PAYNE COUNTY CONSERVATION DISTRICT 00073247 40000 3000001 4/23/2024 139.83 555170 86 PAYNE COUNTY CONSERVATION DISTRICT 00073250 19401 3000001 4/23/2024 139.83 555170 55 KONAWA CONSERVATION DISTRICT 00073250 19401 3000001 4/23/2024 121.7.52 555170 68 MAVES COUNTY CONSERVATION DISTRICT 00073251 19401 3000001 4/23/2024 206.36 555170 69 MAYES COUNTY CONSERVATION DISTRICT 00073251 19401 3000001 4/23/2024 30.55170 64 MAYES COUNTY CONSERVATION DISTRICT 00073251 19401 3000001 4/23/2024 30.55170 6	00073246	19401	3000001	4/23/2024	3,491.25	555170	02	HARMON COUNTY CONSERVATION DISTRICT
00073246 40000 3000001 4/23/2024 139.83 555170 86 HARMON COUNTY CONSERVATION DISTRICT 00073247 19401 3000001 4/23/2024 139.83 555170 86 PAYNE COUNTY CONSERVATION DISTRICT 00073247 19401 3000001 4/23/2024 983.78 555170 95 TEXAS COUNTY CONSERVATION DISTRICT 00073250 19401 3000001 4/23/2024 139.83 555170 95 KONAWA CONSERVATION DISTRICT 00073250 19401 3000001 4/23/2024 121.7.52 555170 12 KONAWA CONSERVATION DISTRICT 00073251 19401 3000001 4/23/2024 206.36 555170 68 MAYES COUNTY CONSERVATION DISTRICT 00073251 19401 3000001 4/23/2024 205.69 555170 69 MAYES COUNTY CONSERVATION DISTRICT 00073251 19401 3000001 4/23/2024 139.83 555170 69 MAYES COUNTY CONSERVATION DISTRICT 00073251 19401 3000001 4/23/2024 139.83	00073246	19401	3000001	4/23/2024	3,765.08	555170	05	HARMON COUNTY CONSERVATION DISTRICT
00073247 19401 3000001 4/23/2024 3,716.04 555170 05 PAYNE COUNTY CONSERVATION DISTRICT 00073247 40000 3000001 4/23/2024 139.83 555170 95 TEXAS COUNTY CONSERVATION DISTRICT 00073250 19401 3000001 4/23/2024 3,034.08 555170 05 KONAWA CONSERVATION DISTRICT 00073250 19401 3000001 4/23/2024 139.83 555170 12 KONAWA CONSERVATION DISTRICT 00073251 19401 3000001 4/23/2024 206.36 555170 68 MAYES COUNTY CONSERVATION DISTRICT 00073251 19401 3000001 4/23/2024 206.36 555170 69 MAYES COUNTY CONSERVATION DISTRICT 00073251 19401 3000001 4/23/2024 139.83 555170 68 MAYES COUNTY CONSERVATION DISTRICT 00073251 19401 3000001 4/23/2024 139.83 555170 60 MAYES COUNTY CONSERVATION DISTRICT 00073251 19401 3000001 4/23/2024 139.61 <td>00073246</td> <td>19401</td> <td>3000001</td> <td>4/23/2024</td> <td>448.90</td> <td>555170</td> <td>69</td> <td>HARMON COUNTY CONSERVATION DISTRICT</td>	00073246	19401	3000001	4/23/2024	448.90	555170	69	HARMON COUNTY CONSERVATION DISTRICT
00073247 40000 3000001 4/23/2024 139.83 555170 86 PAYNE COUNTY CONSERVATION DISTRICT 00073248 19401 3000001 4/23/2024 983.78 555170 05 KCMAWA CONSERVATION DISTRICT 00073250 19401 3000001 4/23/2024 139.83 555170 86 KOMAWA CONSERVATION DISTRICT 00073250 19401 3000001 4/23/2024 1217.52 555170 68 MAYES COUNTY CONSERVATION DISTRICT 00073251 19401 3000001 4/23/2024 205.69 555170 69 MAYES COUNTY CONSERVATION DISTRICT 00073251 19401 3000001 4/23/2024 139.83 555170 69 MAYES COUNTY CONSERVATION DISTRICT 00073251 19401 3000001 4/23/2024 139.83 555170 05 LITTLE RIVER CONSERVATION DISTRICT 00073251 19401 3000001 4/23/2024 139.83 555170 02 INTLE RIVER CONSERVATION DISTRICT 00073251 19401 3000001 4/23/2024 196.10	00073246	40000	3000001	4/23/2024	139.83	555170	86	HARMON COUNTY CONSERVATION DISTRICT
00073248 19401 3000001 4/23/2024 983.78 555170 95 TEXAS COUNTY CONSERVATION DISTRICT 00073250 19401 3000001 4/23/2024 139.83 555170 15 KONAWA CONSERVATION DISTRICT 00073250 19401 3000001 4/23/2024 139.83 555170 12 KONAWA CONSERVATION DISTRICT 00073251 19401 3000001 4/23/2024 205.69 555170 68 MAYES COUNTY CONSERVATION DISTRICT 00073251 19401 3000001 4/23/2024 205.69 555170 69 MAYES COUNTY CONSERVATION DISTRICT 00073254 19401 3000001 4/23/2024 3,750.22 555170 65 LITTLE RIVER CONSERVATION DISTRICT 00073254 19401 3000001 4/23/2024 3,750.22 555170 05 LITTLE RIVER CONSERVATION DISTRICT 00073251 19401 3000001 4/23/2024 139.83 555170 02 LITTLE RIVER CONSERVATION DISTRICT 00073251 19401 3000001 4/23/2024 1555170 <td>00073247</td> <td>19401</td> <td>3000001</td> <td>4/23/2024</td> <td>3,716.04</td> <td>555170</td> <td>05</td> <td>PAYNE COUNTY CONSERVATION DISTRICT</td>	00073247	19401	3000001	4/23/2024	3,716.04	555170	05	PAYNE COUNTY CONSERVATION DISTRICT
00073250 19401 3000001 4/23/2024 3,034.08 555170 05 KONAWA CONSERVATION DISTRICT 00073250 40000 3000001 4/23/2024 139.83 555170 86 KONAWA CONSERVATION DISTRICT 00073251 19401 3000001 4/23/2024 121.7.52 555170 68 MAYES COUNTY CONSERVATION DISTRICT 00073251 19401 3000001 4/23/2024 206.36 555170 69 MAYES COUNTY CONSERVATION DISTRICT 00073251 19401 3000001 4/23/2024 139.83 555170 69 MAYES COUNTY CONSERVATION DISTRICT 00073254 40000 3000001 4/23/2024 139.83 555170 60 MAYES COUNTY CONSERVATION DISTRICT 00073251 19401 3000001 4/23/2024 139.83 555170 20 MAYES COUNTY CONSERVATION DISTRICT 00073251 19401 3000001 4/23/2024 139.43 555170 20 MAYES COUNTY CONSERVATION DISTRICT 00073251 19401 3000001 4/23/2024 160.00 <td>00073247</td> <td>40000</td> <td>3000001</td> <td>4/23/2024</td> <td>139.83</td> <td>555170</td> <td>86</td> <td>PAYNE COUNTY CONSERVATION DISTRICT</td>	00073247	40000	3000001	4/23/2024	139.83	555170	86	PAYNE COUNTY CONSERVATION DISTRICT
00073250 40000 3000001 4/23/2024 139.83 555170 86 KONAWA CONSERVATION DISTRICT 00073250 19401 3000001 4/23/2024 834.00 555170 68 MAYES COUNTY CONSERVATION DISTRICT 00073251 19401 3000001 4/23/2024 206.36 555170 69 MAYES COUNTY CONSERVATION DISTRICT 00073251 19401 3000001 4/23/2024 205.69 555170 69 MAYES COUNTY CONSERVATION DISTRICT 00073251 19401 3000001 4/23/2024 139.83 555170 86 MAYES COUNTY CONSERVATION DISTRICT 00073249 19401 3000001 4/23/2024 139.83 555170 05 LITTLE RIVER CONSERVATION DISTRICT 00073249 19401 3000001 4/23/2024 219.42 555170 02 LITTLE RIVER CONSERVATION DISTRICT 00073251 19401 3000001 4/23/2024 260 555170 24 MAYES COUNTY CONSERVATION DISTRICT 00073251 19401 3000001 4/23/2024 2.60	00073248	19401	3000001	4/23/2024	983.78	555170	95	TEXAS COUNTY CONSERVATION DISTRICT
00073250 19401 3000001 4/23/2024 1,217.52 555170 12 KONAWA CONSERVATION DISTRICT 00073251 19401 3000001 4/23/2024 206.36 555170 69 MAYES COUNTY CONSERVATION DISTRICT 00073251 19401 3000001 4/23/2024 206.36 555170 69 MAYES COUNTY CONSERVATION DISTRICT 00073251 19401 3000001 4/23/2024 139.83 555170 65 LITTLE RIVER CONSERVATION DISTRICT 00073249 19401 3000001 4/23/2024 139.83 555170 05 LITTLE RIVER CONSERVATION DISTRICT 00073249 19401 3000001 4/23/2024 19.943 555170 02 LITTLE RIVER CONSERVATION DISTRICT 00073251 19401 3000001 4/23/2024 19.942 555170 02 MAYES COUNTY CONSERVATION DISTRICT 00073251 19401 3000001 4/23/2024 19.942 555170 02 MAYES COUNTY CONSERVATION DISTRICT 00073251 19401 3000001 4/23/2024 19.945	00073250	19401	3000001	4/23/2024	3,034.08	555170	05	KONAWA CONSERVATION DISTRICT
00073251 19401 3000001 4/23/2024 834.00 555170 68 MAYES COUNTY CONSERVATION DISTRICT 00073251 19401 3000001 4/23/2024 205.69 555170 69 MAYES COUNTY CONSERVATION DISTRICT 00073251 19401 3000001 4/23/2024 139.83 555170 69 MAYES COUNTY CONSERVATION DISTRICT 00073254 19401 3000001 4/23/2024 139.83 555170 05 LITTLE RIVER CONSERVATION DISTRICT 00073249 19401 3000001 4/23/2024 3,750.22 555170 02 LITTLE RIVER CONSERVATION DISTRICT 00073251 19401 3000001 4/23/2024 219.42 555170 02 LITTLE RIVER CONSERVATION DISTRICT 00073251 19401 3000001 4/23/2024 219.42 555170 20 MAYES COUNTY CONSERVATION DISTRICT 00073251 19401 3000001 4/23/2024 160.00 555170 72 MAYES COUNTY CONSERVATION DISTRICT 00073251 19401 3000001 4/23/2024	00073250	40000	3000001	4/23/2024	139.83	555170	86	KONAWA CONSERVATION DISTRICT
00073251 19401 3000001 4/23/2024 206.36 555170 69 MAYES COUNTY CONSERVATION DISTRICT 00073251 19401 3000001 4/23/2024 205.69 555170 69 MAYES COUNTY CONSERVATION DISTRICT 00073251 40000 3000001 4/23/2024 3750.22 555170 86 MAYES COUNTY CONSERVATION DISTRICT 00073249 19401 3000001 4/23/2024 3750.22 555170 86 LITLE RIVER CONSERVATION DISTRICT 00073249 19401 3000001 4/23/2024 139.33 555170 20 LITLE RIVER CONSERVATION DISTRICT 00073251 19401 3000001 4/23/2024 219.42 555170 20 MAYES COUNTY CONSERVATION DISTRICT 00073251 19401 3000001 4/23/2024 160.00 555170 24 MAYES COUNTY CONSERVATION DISTRICT 00073251 19401 3000001 4/23/2024 3,00.00 555170 80 MAYES COUNTY CONSERVATION DISTRICT 00073251 19401 3000001 4/23/2024 3	00073250	19401	3000001	4/23/2024	1,217.52	555170	12	KONAWA CONSERVATION DISTRICT
00073251 19401 3000001 4/23/2024 205.69 555170 69 MAYES COUNTY CONSERVATION DISTRICT 00073251 40000 3000001 4/23/2024 139.83 555170 86 MAYES COUNTY CONSERVATION DISTRICT 00073249 19401 3000001 4/23/2024 3,750.22 555170 05 LITTLE RIVER CONSERVATION DISTRICT 00073249 19401 3000001 4/23/2024 3056.05 555170 20 LITTLE RIVER CONSERVATION DISTRICT 00073251 19401 3000001 4/23/2024 219.42 555170 20 MAYES COUNTY CONSERVATION DISTRICT 00073251 19401 3000001 4/23/2024 96.10 555170 24 MAYES COUNTY CONSERVATION DISTRICT 00073251 19401 3000001 4/23/2024 2.60 555170 72 MAYES COUNTY CONSERVATION DISTRICT 00073251 19401 3000001 4/23/2024 3.05.05 555170 92 MAYES COUNTY CONSERVATION DISTRICT 00073252 19401 3000001 4/23/2024 3	00073251	19401	3000001	4/23/2024	834.00	555170	68	MAYES COUNTY CONSERVATION DISTRICT
00073251 40000 3000001 4/23/2024 139.83 555170 86 MAYES COUNTY CONSERVATION DISTRICT 00073249 19401 3000001 4/23/2024 139.83 555170 05 LITTLE RIVER CONSERVATION DISTRICT 00073249 40000 3000001 4/23/2024 139.83 555170 02 LITTLE RIVER CONSERVATION DISTRICT 00073251 19401 3000001 4/23/2024 219.42 555170 20 MAYES COUNTY CONSERVATION DISTRICT 00073251 19401 3000001 4/23/2024 219.42 555170 20 MAYES COUNTY CONSERVATION DISTRICT 00073251 19401 3000001 4/23/2024 2.60 555170 20 MAYES COUNTY CONSERVATION DISTRICT 00073251 19401 3000001 4/23/2024 2.60 555170 80 MAYES COUNTY CONSERVATION DISTRICT 00073251 19401 3000001 4/23/2024 3,050.65 555170 5 MAYES COUNTY CONSERVATION DISTRICT 00073252 19401 3000001 4/23/2024 3,555	00073251	19401	3000001	4/23/2024	206.36	555170	69	MAYES COUNTY CONSERVATION DISTRICT
00073249 19401 300001 4/23/2024 3,750.22 555170 05 LITTLE RIVER CONSERVATION DISTRICT 00073249 4000 300001 4/23/2024 139.83 555170 02 LITTLE RIVER CONSERVATION DISTRICT 00073249 19401 3000001 4/23/2024 219.42 555170 02 LITTLE RIVER CONSERVATION DISTRICT 00073251 19401 3000001 4/23/2024 219.42 555170 24 MAYES COUNTY CONSERVATION DISTRICT 00073251 19401 3000001 4/23/2024 160.00 555170 72 MAYES COUNTY CONSERVATION DISTRICT 00073251 19401 3000001 4/23/2024 2.60 555170 80 MAYES COUNTY CONSERVATION DISTRICT 00073251 19401 3000001 4/23/2024 3.00.00 555170 92 MAYES COUNTY CONSERVATION DISTRICT 00073252 19401 3000001 4/23/2024 3.55170 15 HARPER COUNTY CONSERVATION DISTRICT 00073252 19401 3000001 4/23/2024 139.83 55	00073251	19401	3000001	4/23/2024	205.69	555170	69	MAYES COUNTY CONSERVATION DISTRICT
00073249 40000 300001 4/23/2024 139.83 555170 86 LITLE RIVER CONSERVATION DISTRICT 00073249 19401 3000001 4/23/2024 3,056.05 555170 02 LITTLE RIVER CONSERVATION DISTRICT 00073251 19401 3000001 4/23/2024 219.42 555170 20 MAYES COUNTY CONSERVATION DISTRICT 00073251 19401 3000001 4/23/2024 96.10 555170 24 MAYES COUNTY CONSERVATION DISTRICT 00073251 19401 3000001 4/23/2024 2.60 555170 80 MAYES COUNTY CONSERVATION DISTRICT 00073251 19401 3000001 4/23/2024 3.60 555170 80 MAYES COUNTY CONSERVATION DISTRICT 00073252 19401 3000001 4/23/2024 3.215.85 555170 55 HARPER COUNTY CONSERVATION DISTRICT 00073252 19401 3000001 4/23/2024 139.83 555170 55 HARPER COUNTY CONSERVATION DISTRICT 00073253 19401 3000001 4/23/2024 155	00073251	40000	3000001	4/23/2024	139.83	555170	86	MAYES COUNTY CONSERVATION DISTRICT
00073249 19401 3000001 4/23/2024 3,056.05 555170 02 LITTLE RIVER CONSERVATION DISTRICT 00073251 19401 3000001 4/23/2024 219.42 555170 20 MAYES COUNTY CONSERVATION DISTRICT 00073251 19401 3000001 4/23/2024 96.10 555170 24 MAYES COUNTY CONSERVATION DISTRICT 00073251 19401 3000001 4/23/2024 2.60 555170 72 MAYES COUNTY CONSERVATION DISTRICT 00073251 19401 3000001 4/23/2024 2.60 555170 80 MAYES COUNTY CONSERVATION DISTRICT 00073251 19401 3000001 4/23/2024 3,215.85 555170 05 MAYES COUNTY CONSERVATION DISTRICT 00073252 19401 3000001 4/23/2024 1,39.83 555170 05 HARPER COUNTY CONSERVATION DISTRICT 00073252 19401 3000001 4/23/2024 1,534.01 555170 12 COAL COUNTY CONSERVATION DISTRICT 00073253 19401 3000001 4/23/2024	00073249	19401	3000001	4/23/2024	3,750.22	555170	05	LITTLE RIVER CONSERVATION DISTRICT
00073251 19401 3000001 4/23/2024 219.42 555170 20 MAYES COUNTY CONSERVATION DISTRICT 00073251 19401 3000001 4/23/2024 96.10 555170 24 MAYES COUNTY CONSERVATION DISTRICT 00073251 19401 3000001 4/23/2024 160.00 555170 72 MAYES COUNTY CONSERVATION DISTRICT 00073251 19401 3000001 4/23/2024 2.60 555170 80 MAYES COUNTY CONSERVATION DISTRICT 00073251 19401 3000001 4/23/2024 3.215.85 555170 92 MAYES COUNTY CONSERVATION DISTRICT 00073252 19401 3000001 4/23/2024 3,215.85 555170 05 MARPER COUNTY CONSERVATION DISTRICT 00073252 19401 3000001 4/23/2024 139.83 555170 12 COAL COUNTY CONSERVATION DISTRICT 00073252 19401 3000001 4/23/2024 1534.01 555170 12 COAL COUNTY CONSERVATION DISTRICT 00073251 19401 3000001 4/23/2024 1	00073249	40000	3000001	4/23/2024	139.83	555170	86	LITTLE RIVER CONSERVATION DISTRICT
00073251194013000014/23/202496.1055517024MAYES COUNTY CONSERVATION DISTRICT00073251194013000014/23/2024160.0055517072MAYES COUNTY CONSERVATION DISTRICT00073251194013000014/23/20242.6055517080MAYES COUNTY CONSERVATION DISTRICT00073251194013000014/23/2024300.0055517092MAYES COUNTY CONSERVATION DISTRICT00073251194013000014/23/20243,215.8555517005MAYES COUNTY CONSERVATION DISTRICT00073252194013000014/23/20243,590.9655517005HARPER COUNTY CONSERVATION DISTRICT00073252194013000014/23/2024139.8355517012COAL COUNTY CONSERVATION DISTRICT NO 1900073253194013000014/23/20241,534.0155517012HARPER COUNTY CONSERVATION DISTRICT NO 1900073253194013000014/23/20243,667.7655517012HARPER COUNTY CONSERVATION DISTRICT NO 19000732531940130000014/23/2024139.8355517005COAL COUNTY CONSERVATION DISTRICT NO 19000732541940130000014/23/2024139.8355517005OTTAWA COUNTY CONSERVATION DISTRICT000732541940130000014/23/2024139.8355517005OTTAWA COUNTY CONSERVATION DISTRICT000732541940130000014/23/202472.0055517071OTTAWA	00073249	19401	3000001	4/23/2024	3,056.05	555170	02	LITTLE RIVER CONSERVATION DISTRICT
00073251 19401 300001 4/23/2024 160.00 555170 72 MAYES COUNTY CONSERVATION DISTRICT 00073251 19401 3000001 4/23/2024 2.60 555170 80 MAYES COUNTY CONSERVATION DISTRICT 00073251 19401 3000001 4/23/2024 300.00 555170 92 MAYES COUNTY CONSERVATION DISTRICT 00073251 19401 3000001 4/23/2024 3,215.85 555170 05 MAYES COUNTY CONSERVATION DISTRICT 00073252 19401 3000001 4/23/2024 3,590.96 555170 05 HARPER COUNTY CONSERVATION DISTRICT 00073252 40000 3000001 4/23/2024 1,534.01 555170 12 COAL COUNTY CONSERVATION DISTRICT NO 19 00073253 19401 3000001 4/23/2024 695.51 555170 12 HARPER COUNTY CONSERVATION DISTRICT NO 19 00073253 19401 3000001 4/23/2024 139.83 555170 05 COAL COUNTY CONSERVATION DISTRICT NO 19 00073254 19401 3000001 4/23/202	00073251	19401	3000001		219.42	555170	20	MAYES COUNTY CONSERVATION DISTRICT
00073251 19401 3000001 4/23/2024 2.60 555170 80 MAYES COUNTY CONSERVATION DISTRICT 00073251 19401 3000001 4/23/2024 300.00 555170 92 MAYES COUNTY CONSERVATION DISTRICT 00073251 19401 3000001 4/23/2024 3,215.85 555170 05 MAYES COUNTY CONSERVATION DISTRICT 00073252 19401 3000001 4/23/2024 3,590.96 555170 05 HARPER COUNTY CONSERVATION DISTRICT 00073252 40000 3000001 4/23/2024 139.83 555170 12 COAL COUNTY CONSERVATION DISTRICT 19 00073253 19401 3000001 4/23/2024 1,534.01 555170 12 COAL COUNTY CONSERVATION DISTRICT 19 00073253 19401 3000001 4/23/2024 695.51 555170 12 HARPER COUNTY CONSERVATION DISTRICT NO 19 00073253 19401 3000001 4/23/2024 139.83 555170 05 COAL COUNTY CONSERVATION DISTRICT NO 19 00073254 19401 <td< td=""><td>00073251</td><td>19401</td><td>3000001</td><td>4/23/2024</td><td>96.10</td><td>555170</td><td>24</td><td>MAYES COUNTY CONSERVATION DISTRICT</td></td<>	00073251	19401	3000001	4/23/2024	96.10	555170	24	MAYES COUNTY CONSERVATION DISTRICT
00073251194013000014/23/2024300.0055517092MAYES COUNTY CONSERVATION DISTRICT00073251194013000014/23/20243,215.8555517005MAYES COUNTY CONSERVATION DISTRICT00073252194013000014/23/20243,590.9655517005HARPER COUNTY CONSERVATION DISTRICT00073252400003000014/23/2024139.8355517086HARPER COUNTY CONSERVATION DISTRICT000732531940130000014/23/20241,534.0155517012COAL COUNTY CONSERVATION DISTRICT NO 19000732531940130000014/23/2024695.5155517012HARPER COUNTY CONSERVATION DISTRICT000732531940130000014/23/20243,667.7655517005COAL COUNTY CONSERVATION DISTRICT NO 19000732531940130000014/23/2024139.8355517005COAL COUNTY CONSERVATION DISTRICT NO 19000732541940130000014/23/2024139.8355517086CUSTER COUNTY CONSERVATION DISTRICT000732541940130000014/23/2024139.8355517005OTTAWA COUNTY CONSERVATION DISTRICT000732541940130000014/23/202472.0055517071OTTAWA COUNTY CONSERVATION DISTRICT000732541940130000014/23/202472.0055517079OTTAWA COUNTY CONSERVATION DISTRICT00073254194013000014/23/2024169.3155517079OTTAW	00073251	19401	3000001	4/23/2024	160.00	555170	72	MAYES COUNTY CONSERVATION DISTRICT
00073251194013000014/23/20243,215.8555517005MAYES COUNTY CONSERVATION DISTRICT00073252194013000014/23/20243,590.9655517005HARPER COUNTY CONSERVATION DISTRICT00073252400003000014/23/2024139.8355517086HARPER COUNTY CONSERVATION DISTRICT000732531940130000014/23/20241,534.0155517012COAL COUNTY CONSERVATION DISTRICT NO 19000732531940130000014/23/2024695.5155517012HARPER COUNTY CONSERVATION DISTRICT000732531940130000014/23/20243,667.7655517005COAL COUNTY CONSERVATION DISTRICT NO 19000732531940130000014/23/2024139.8355517005COAL COUNTY CONSERVATION DISTRICT NO 19000732541940130000014/23/2024139.8355517086CUSTER COUNTY CONSERVATION DISTRICT000732541940130000014/23/2024139.8355517005OTTAWA COUNTY CONSERVATION DISTRICT000732541940130000014/23/202472.0055517071OTTAWA COUNTY CONSERVATION DISTRICT000732541940130000014/23/202472.0055517079OTTAWA COUNTY CONSERVATION DISTRICT000732541940130000014/23/2024169.3155517079OTTAWA COUNTY CONSERVATION DISTRICT	00073251	19401	3000001	4/23/2024	2.60	555170	80	MAYES COUNTY CONSERVATION DISTRICT
00073252 19401 3000001 4/23/2024 3,590.96 555170 05 HARPER COUNTY CONSERVATION DISTRICT 00073252 40000 3000001 4/23/2024 139.83 555170 86 HARPER COUNTY CONSERVATION DISTRICT 00073253 19401 3000001 4/23/2024 1,534.01 555170 12 COAL COUNTY CONSERVATION DISTRICT NO 19 00073253 19401 3000001 4/23/2024 695.51 555170 12 HARPER COUNTY CONSERVATION DISTRICT NO 19 00073253 19401 3000001 4/23/2024 3,667.76 555170 05 COAL COUNTY CONSERVATION DISTRICT NO 19 00073253 40000 3000001 4/23/2024 139.83 555170 05 COAL COUNTY CONSERVATION DISTRICT NO 19 00073253 40000 3000001 4/23/2024 139.83 555170 86 CUSTER COUNTY CONSERVATION DISTRICT NO 19 00073254 19401 3000001 4/23/2024 139.83 555170 86 CUSTER COUNTY CONSERVATION DISTRICT 00073254 19401 3000001	00073251	19401	3000001	4/23/2024	300.00	555170	92	MAYES COUNTY CONSERVATION DISTRICT
00073252 40000 300001 4/23/2024 139.83 555170 86 HARPER COUNTY CONSERVATION DISTRICT 00073253 19401 300001 4/23/2024 1,534.01 555170 12 COAL COUNTY CONSERVATION DISTRICT NO 19 00073252 19401 3000001 4/23/2024 695.51 555170 12 HARPER COUNTY CONSERVATION DISTRICT NO 19 00073253 19401 3000001 4/23/2024 3,667.76 555170 05 COAL COUNTY CONSERVATION DISTRICT NO 19 00073253 40000 3000001 4/23/2024 139.83 555170 05 COAL COUNTY CONSERVATION DISTRICT NO 19 00073253 40000 3000001 4/23/2024 139.83 555170 86 COAL COUNTY CONSERVATION DISTRICT NO 19 00073254 40000 3000001 4/23/2024 139.83 555170 86 CUSTER COUNTY CONSERVATION DISTRICT 00073254 19401 3000001 4/23/2024 139.83 555170 05 OTTAWA COUNTY CONSERVATION DISTRICT 00073254 19401 3000001 <	00073251	19401	3000001	4/23/2024	3,215.85	555170	05	MAYES COUNTY CONSERVATION DISTRICT
00073253 19401 3000001 4/23/2024 1,534.01 555170 12 COAL COUNTY CONSERVATION DISTRICT NO 19 00073252 19401 3000001 4/23/2024 695.51 555170 12 HARPER COUNTY CONSERVATION DISTRICT 00073253 19401 3000001 4/23/2024 3,667.76 555170 05 COAL COUNTY CONSERVATION DISTRICT NO 19 00073253 40000 3000001 4/23/2024 139.83 555170 86 COAL COUNTY CONSERVATION DISTRICT NO 19 00073255 40000 3000001 4/23/2024 139.83 555170 86 CUSTER COUNTY CONSERVATION DISTRICT NO 19 00073254 19401 3000001 4/23/2024 139.83 555170 05 OTTAWA COUNTY CONSERVATION DISTRICT 00073254 19401 3000001 4/23/2024 72.00 555170 05 OTTAWA COUNTY CONSERVATION DISTRICT 00073254 19401 3000001 4/23/2024 72.00 555170 71 OTTAWA COUNTY CONSERVATION DISTRICT 00073254 19401 3000001 4	00073252						05	HARPER COUNTY CONSERVATION DISTRICT
00073252 19401 3000001 4/23/2024 695.51 555170 12 HARPER COUNTY CONSERVATION DISTRICT 00073253 19401 3000001 4/23/2024 3,667.76 555170 05 COAL COUNTY CONSERVATION DISTRICT NO 19 00073253 40000 3000001 4/23/2024 139.83 555170 86 COAL COUNTY CONSERVATION DISTRICT NO 19 00073255 40000 3000001 4/23/2024 139.83 555170 86 CUSTER COUNTY CONSERVATION DISTRICT NO 19 00073254 19401 3000001 4/23/2024 4,057.68 555170 05 OTTAWA COUNTY CONSERVATION DISTRICT 00073254 19401 3000001 4/23/2024 72.00 555170 71 OTTAWA COUNTY CONSERVATION DISTRICT 00073254 19401 3000001 4/23/2024 72.00 555170 71 OTTAWA COUNTY CONSERVATION DISTRICT 00073254 19401 3000001 4/23/2024 169.31 555170 79 OTTAWA COUNTY CONSERVATION DISTRICT	00073252	40000	3000001	4/23/2024	139.83		86	HARPER COUNTY CONSERVATION DISTRICT
00073253 19401 300001 4/23/2024 3,667.76 555170 05 COAL COUNTY CONSERVATION DISTRICT NO 19 00073253 40000 3000001 4/23/2024 139.83 555170 86 COAL COUNTY CONSERVATION DISTRICT NO 19 00073255 40000 3000001 4/23/2024 139.83 555170 86 CUSTER COUNTY CONSERVATION DISTRICT NO 19 00073254 19401 3000001 4/23/2024 139.83 555170 86 CUSTER COUNTY CONSERVATION DISTRICT 00073254 19401 3000001 4/23/2024 72.00 555170 05 OTTAWA COUNTY CONSERVATION DISTRICT 00073254 19401 3000001 4/23/2024 72.00 555170 71 OTTAWA COUNTY CONSERVATION DISTRICT 00073254 19401 3000001 4/23/2024 169.31 555170 79 OTTAWA COUNTY CONSERVATION DISTRICT	00073253	19401	3000001		1,534.01	555170	12	COAL COUNTY CONSERVATION DISTRICT NO 19
00073253 40000 300001 4/23/2024 139.83 555170 86 COAL COUNTY CONSERVATION DISTRICT NO 19 00073255 40000 3000001 4/23/2024 139.83 555170 86 CUSTER COUNTY CONSERVATION DISTRICT NO 19 00073254 19401 3000001 4/23/2024 139.83 555170 05 OTTAWA COUNTY CONSERVATION DISTRICT 00073254 19401 3000001 4/23/2024 72.00 555170 71 OTTAWA COUNTY CONSERVATION DISTRICT 00073254 19401 3000001 4/23/2024 169.31 555170 79 OTTAWA COUNTY CONSERVATION DISTRICT 00073254 19401 3000001 4/23/2024 169.31 555170 79 OTTAWA COUNTY CONSERVATION DISTRICT	00073252	19401	3000001	4/23/2024	695.51	555170	12	HARPER COUNTY CONSERVATION DISTRICT
00073255 40000 3000001 4/23/2024 139.83 555170 86 CUSTER COUNTY CONSERVATION DISTRICT 00073254 19401 3000001 4/23/2024 4,057.68 555170 05 OTTAWA COUNTY CONSERVATION DISTRICT 00073254 19401 3000001 4/23/2024 72.00 555170 71 OTTAWA COUNTY CONSERVATION DISTRICT 00073254 19401 3000001 4/23/2024 169.31 555170 79 OTTAWA COUNTY CONSERVATION DISTRICT	00073253	19401	3000001		3,667.76	555170	05	COAL COUNTY CONSERVATION DISTRICT NO 19
00073254 19401 3000001 4/23/2024 4,057.68 555170 05 OTTAWA COUNTY CONSERVATION DISTRICT 00073254 19401 3000001 4/23/2024 72.00 555170 71 OTTAWA COUNTY CONSERVATION DISTRICT 00073254 19401 3000001 4/23/2024 169.31 555170 79 OTTAWA COUNTY CONSERVATION DISTRICT	00073253	40000	3000001		139.83	555170	86	COAL COUNTY CONSERVATION DISTRICT NO 19
00073254 19401 3000001 4/23/2024 72.00 555170 71 OTTAWA COUNTY CONSERVATION DISTRICT 00073254 19401 3000001 4/23/2024 169.31 555170 79 OTTAWA COUNTY CONSERVATION DISTRICT	00073255	40000	3000001	4/23/2024	139.83	555170	86	CUSTER COUNTY CONSERVATION DISTRICT
00073254 19401 3000001 4/23/2024 169.31 555170 79 OTTAWA COUNTY CONSERVATION DISTRICT	00073254		3000001		4,057.68	555170	05	OTTAWA COUNTY CONSERVATION DISTRICT
	00073254	19401	3000001	4/23/2024	72.00	555170	71	OTTAWA COUNTY CONSERVATION DISTRICT
00073254 19401 3000001 4/23/2024 275.00 555170 92 OTTAWA COUNTY CONSERVATION DISTRICT	00073254							
	00073254	19401	3000001	4/23/2024	275.00	555170	92	OTTAWA COUNTY CONSERVATION DISTRICT

00073254 4000 3000001 4/23/024 139.83 55170 66 OTTAWA COUNTY CONSERVATION DISTRICT 00073255 19401 3000001 4/23/024 3/74.07 55170 07 CUSTR COUNTY CONSERVATION DISTRICT 00073257 19401 3000001 4/23/024 3/51.07 55170 07 CUSTR COUNTY CONSERVATION DISTRICT 00073257 19401 3000001 4/23/024 3/53.07 63 LOGAN COUNTY CONSERVATION DISTRICT 00073257 19401 3000001 4/23/024 12.84.3 55170 94 SA6E COUNTY CONSERVATION DISTRICT 00073256 19401 3000001 4/23/024 12.84.5 55170 71 KINRISPHER COUNTY CONSERVATION DISTRICT 00073256 19401 3000001 4/23/024 13.84.3 55170 80 KINRISPHER COUNTY CONSERVATION DISTRICT 00073256 19401 3000001 4/23/024 36.75.57 55170 80 KA6E COUNTY CONSERVATION DISTRICT 00073259 19401 3000001 4/23/024 36.75.57	Voucher	Fund	Department	Date	Amount	Account	Sub	Vendor Name
0071255 19401 3000001 4/23/024 3.720.83 55170 05 CUSTER COUNTY CONSERVATION DISTRICT 0071255 19401 3000001 4/23/024 3.591.47 555170 05 LOCAN COUNTY CONSERVATION DISTRICT 0071257 19401 3000001 4/23/024 4.50.00 555170 65 LOCAN COUNTY CONSERVATION DISTRICT 0071358 40000 3000001 4/23/024 139.83 555170 65 KINGEISHER COUNTY CONSERVATION DISTRICT 0071356 19401 3000001 4/23/024 139.83 555170 65 KINGEISHER COUNTY CONSERVATION DISTRICT 00713256 19401 3000001 4/23/024 136.24 555170 81 KINGEISHER COUNTY CONSERVATION DISTRICT 0071258 19401 3000001 4/23/024 136.24 555170 81 KINGEISHER COUNTY CONSERVATION DISTRICT 0072259 19401 3000001 4/23/024 3,76.57 55170 81 KINGEISHER COUNTY CONSERVATION DISTRICT 0073259 19401 3000001 4/23/024								
0072255 19401 3000001 4/23/2024 3,720,83 551/70 05 CUSTER COUNTY CONSERVATION DISTRICT 00723257 19401 3000001 4/23/2024 3,591,47 551,70 05 LOCAN COUNTY CONSERVATION DISTRICT 00723257 19401 3000001 4/23/2024 450,00 5551,70 65 LOCAN COUNTY CONSERVATION DISTRICT 00723254 19401 3000001 4/23/2024 139,83 5551,70 65 KINGFISHER COUNTY CONSERVATION DISTRICT 00723256 19401 3000001 4/23/2024 128,46 5551,70 65 KINGFISHER COUNTY CONSERVATION DISTRICT 00723256 19403 3000001 4/23/2024 13,52,71 551,70 81 KINGFISHER COUNTY CONSERVATION DISTRICT 0072325 19403 3000001 4/23/2024 3,55,75 551,70 81 KINGFISHER COUNTY CONSERVATION DISTRICT 0072329 19401 3000001 4/23/2024 3,55,57 551,70 81 KINGFISHER COUNTY CONSERVATION DISTRICT 0072329 19401 3000001	00073254	40000	3000001	4/23/2024	139.83	555170	86	OTTAWA COUNTY CONSERVATION DISTRICT
0072355 19401 3000001 4/23/2024 3.941.07 55370 07 CUSTER COLUPT CONSERVATION DISTRICT 0072357 19401 3000001 4/23/2024 450.00 555170 63 IGGAN COLUPT CONSERVATION DISTRICT 0073257 19401 3000001 4/23/2024 2.368.30 555170 64 IGGAN COLUPT CONSERVATION DISTRICT 00073255 40400 3000001 4/23/2024 1.38.3 555170 54 IGGAN COLUPT CONSERVATION DISTRICT 00073256 19401 3000001 4/23/2024 128.46 555170 51 ININGFIGHE COUNTY CONSERVATION DISTRICT 00073254 19401 3000001 4/23/2024 3.555170 51 ININGFIGHE COUNTY CONSERVATION DISTRICT 00073259 19401 3000001 4/23/2024 3.555170 55 16 ILEGRE COUNTY CONSERVATION DISTRICT 00073259 19401 3000001 4/23/2024 3.555170 5 55 555770 5 555770 5 555770 5 555770 5 555770								
00072327 19401 3000001 4/23/2024 3.591.47 553170 05 10CAN COUNTY CONSERVATION DISTRICT 00072357 40000 3000001 4/23/2024 139.83 555170 85 10CAN COUNTY CONSERVATION DISTRICT 00073258 19401 3000001 4/23/2024 139.83 555170 05 KINGFISHE COUNTY CONSERVATION DISTRICT 00073256 19401 3000001 4/23/2024 139.83 555170 05 KINGFISHE COUNTY CONSERVATION DISTRICT 00073256 19401 3000001 4/23/2024 139.83 555170 81 KINGFISHE COUNTY CONSERVATION DISTRICT 00073255 19401 3000001 4/23/2024 135.57 55170 81 KINGFISHE COUNTY CONSERVATION DISTRICT 00073259 19401 3000001 4/23/2024 13.83.8 555170 81 KINGFISHE COUNTY CONSERVATION DISTRICT 00073259 19401 3000001 4/23/2024 13.83.8 555170 81 LEICHE COUNTY CONSERVATION DISTRICT 00072259 19401 3000001 4/23/			3000001		-	555170		
0007257 19401 3000011 4/12/2024 450.00 55170 63 IOGAN COUNTY CONSERVATION DISTRICT 0007255 40000 3000011 4/12/2024 2,268.30 55170 74 IOGAN COUNTY CONSERVATION DISTRICT 0007255 19401 3000001 4/12/2024 129.83 55170 71 KINGFISHE COUNTY CONSERVATION DISTRICT 0007255 19401 3000001 4/12/2024 128.46 555170 71 KINGFISHE COUNTY CONSERVATION DISTRICT 0007255 19401 3000001 4/12/2024 3,765.7 555170 80 KINGFISHE COUNTY CONSERVATION DISTRICT 00072529 19401 3000001 4/12/2024 3,755.7 555170 61 LEFLORE COUNTY CONSERVATION DISTRICT 00072529 19401 3000001 4/12/2024 3,755.77 55170 75 55570 76 LEFLORE COUNTY CONSERVATION DISTRICT 00073258 19401 3000001 4/12/2024 3,755.77 55170 75 55570 75 55570 55570 55570 55570					-		05	
00072325 40000 3000001 4/23/2024 139.83 555170 46 COGAN COUNTY CONSERVATION DISTRICT 00073256 19401 3000001 4/23/2024 139.83 555170 45 KINGFISHER COUNTY CONSERVATION DISTRICT 00073256 19401 3000001 4/23/2024 122.46 555170 71 KINGFISHER COUNTY CONSERVATION DISTRICT 00073256 19401 3000001 4/23/2024 122.46 555170 80 KINGFISHER COUNTY CONSERVATION DISTRICT 00073258 19401 3000001 4/23/2024 3,756.57 555170 80 CAGE COUNTY CONSERVATION DISTRICT 00073259 19401 3000001 4/23/2024 3,838 555170 80 EFEQRE COUNTY CONSERVATION DISTRICT 00073259 19401 3000001 4/23/2024 3,838 555170 81 EFEQRE COUNTY CONSERVATION DISTRICT 00073259 19401 3000001 4/23/2024 3,838 55170 91 EFEQRE COUNTY CONSERVATION DISTRICT 00073260 19401 3000001 4/23/2024					-			
0072325 40000 3000001 4/23/2024 2.368.30 555170 94 OSAGE COUNTY CONSERVATION DISTRICT 0073256 19401 3000001 4/23/2024 139.83 555170 65 KINGFISHER COUNTY CONSERVATION DISTRICT 00073256 19401 3000001 4/23/2024 128.46 555170 71 KINGFISHER COUNTY CONSERVATION DISTRICT 00073256 19401 3000001 4/23/2024 162.74 555170 81 KINGFISHER COUNTY CONSERVATION DISTRICT 00073259 19401 3000001 4/23/2024 33.83 555170 85 LEFLORE COUNTY CONSERVATION DISTRICT 00073259 19401 3000001 4/23/2024 33.83 555170 85 LEFLORE COUNTY CONSERVATION DISTRICT 00073259 19401 3000001 4/23/2024 31.83.68 555170 86 LEFLORE COUNTY CONSERVATION DISTRICT 00073259 19401 3000001 4/23/2024 33.83.65 55170 96 ATCKA COUNTY CONSERVATION DISTRICT 00073259 19401 3000001 4/23/20								
0072325 19401 3000001 4/23/2024 1328 555170 05 KINGFISHER COUNTY CONSERVATION DISTRICT 0072325 19401 3000001 4/23/2024 128.46 555170 71 KINGFISHER COUNTY CONSERVATION DISTRICT 00073256 19401 3000001 4/23/2024 186.274 555170 86 KINGFISHER COUNTY CONSERVATION DISTRICT 00073256 19401 3000001 4/23/2024 3,755.57 55170 86 CONSERVATION DISTRICT 00073259 19401 3000001 4/23/2024 138.88 555170 86 CONSERVATION DISTRICT 00073259 19401 3000001 4/23/2024 138.88 555170 86 LEFLORE COUNTY CONSERVATION DISTRICT 00073259 19401 3000001 4/23/2024 296.13 555170 94 LEFLORE COUNTY CONSERVATION DISTRICT 00073259 19401 3000001 4/23/2024 3,752.67 555170 94 LEFLORE COUNTY CONSERVATION DISTRICT 00073250 19401 3000001 4/23/2024 3,572.6								
00073256 40000 3000001 4/23/024 139.83 5551/0 86 KINGFISHE COUNTY CONSERVATION DISTRICT 00073256 19401 3000001 4/23/024 136.23 5551/0 80 KINGFISHE COUNTY CONSERVATION DISTRICT 00073256 19401 3000001 4/23/024 136.75 5551/0 80 KINGFISHE COUNTY CONSERVATION DISTRICT 00073259 19401 3000001 4/23/024 3,755.75 5551/0 80 EFLORE COUNTY CONSERVATION DISTRICT 00073259 19401 3000001 4/23/024 3,183.68 5551/0 80 EFLORE COUNTY CONSERVATION DISTRICT 00073259 19401 3000001 4/23/024 3,183.68 5551/0 94 EFLORE COUNTY CONSERVATION DISTRICT 00073259 19401 3000001 4/23/024 3,172.67 5551/0 94 EFLORE COUNTY CONSERVATION DISTRICT 00073250 19401 3000001 4/23/024 3,393.36 5551/0 94 EFLORE COUNTY CONSERVATION DISTRICT 00073260 19401 3000001 4/23/024 </td <td></td> <td></td> <td></td> <td></td> <td>-</td> <td></td> <td></td> <td></td>					-			
0072256 19401 3000001 4/23/2024 128.46 555170 80 KINGFISHER COUNTY CONSERVATION DISTRICT 00723256 19401 3000001 4/23/2024 162.74 555170 81 KINGFISHER COUNTY CONSERVATION DISTRICT 00723256 19401 3000001 4/23/2024 3,756.57 555170 81 KINGFISHER COUNTY CONSERVATION DISTRICT 00072329 19401 3000001 4/23/2024 138.88 555170 81 EFLORE COUNTY CONSERVATION DISTRICT 00072329 19401 3000001 4/23/2024 138.88 555170 26 AFOA COUNTY CONSERVATION DISTRICT 00073259 19401 3000001 4/23/2024 139.83 555170 26 SAGE COUNTY CONSERVATION DISTRICT 00073259 19401 3000001 4/23/2024 39.83 555170 26 SAGE COUNTY CONSERVATION DISTRICT 00073259 19401 3000001 4/23/2024 39.83 555170 0 LEFLORE COUNTY CONSERVATION DISTRICT 00073260 19401 3000001 4/23/2024								
0073256 19401 3000001 4/3/2024 162.74 555170 80 KINGFJERG COUNTY CONSERVATION DISTRICT 00073258 19401 3000001 4/23/2024 3,756.75 555170 80 SCAGE COUNTY CONSERVATION DISTRICT 00073259 19401 3000001 4/23/2024 3,756.75 755170 80 EFLORE COUNTY CONSERVATION DISTRICT 00073259 19401 3000001 4/23/2024 3,183.86 555170 90 LEFLORE COUNTY CONSERVATION DISTRICT 00073259 19401 3000001 4/23/2024 3,183.68 555170 94 LEFLORE COUNTY CONSERVATION DISTRICT 00073250 19401 3000001 4/23/2024 3,953.75 555170 94 LEFLORE COUNTY CONSERVATION DISTRICT 00073250 19401 3000001 4/23/2024 3,983.65 555170 94 LEFLORE COUNTY CONSERVATION DISTRICT 00073260 19401 3000001 4/23/2024 3,983.65 555170 94 ATOA A COUNTY CONSERVATION DISTRICT 00073260 19401 3000001 4/2								
0073256 19401 3000001 4/3/2024 152.74 555.70 81 KINCE/SHE OUNTY CONSERVATION DISTRICT 0073258 19401 3000001 4/3/2024 3,555.87 555.170 86 CEFLORE COUNTY CONSERVATION DISTRICT 00073259 19401 3000001 4/3/2024 138.88 555.170 86 LEFLORE COUNTY CONSERVATION DISTRICT 00073259 19401 3000001 4/3/2024 138.88 555.170 26 ATOA COUNTY CONSERVATION DISTRICT 00073259 19401 3000001 4/3/2024 3,75.67 555.170 26 ATOA COUNTY CONSERVATION DISTRICT 00073259 19401 3000001 4/3/2024 3,75.67 555.170 60 SAGE COUNTY CONSERVATION DISTRICT 00073259 19401 3000001 4/3/2024 3,393.86 555170 04 LEFLORE COUNTY CONSERVATION DISTRICT 00073260 19401 3000001 4/3/2024 3,393.86 555170 04 ATOA COUNTY CONSERVATION DISTRICT 00073260 19401 3000001 4/3/2024								
0073258 40000 3000001 4/23/2024 3,756.57 55170 08 OSAGE COUNTY CONSERVATION DISTRICT 00073259 19401 3000001 4/23/2024 3,838 555170 05 LEFLORE COUNTY CONSERVATION DISTRICT 00073259 19401 3000001 4/23/2024 3,838 555170 96 LEFLORE COUNTY CONSERVATION DISTRICT 00073259 19401 3000001 4/23/2024 13,75.67 555170 26 ATOKA COUNTY CONSERVATION DISTRICT 00073258 19401 3000001 4/23/2024 13,838 555170 01 LEFLORE COUNTY CONSERVATION DISTRICT 00073250 19401 3000001 4/23/2024 13,933.65 555170 01 LEFLORE COUNTY CONSERVATION DISTRICT 00073260 19401 3000001 4/23/2024 3,933.65 555170 07 ATOKA COUNTY CONSERVATION DISTRICT 00073260 19401 3000001 4/23/2024 1,54.75 55170 07 ATOKA COUNTY CONSERVATION DISTRICT 00073260 19401 3000001 4/23/2024								
00073259 19401 3000001 4/23/2024 3,05,81 555170 05 LFLORE COUNTY CONSERVATION DISTRICT 00073259 19401 3000001 4/23/2024 3,18,86 555170 07 LEFLORE COUNTY CONSERVATION DISTRICT 00073259 19401 3000001 4/23/2024 3,75,67 555170 05 ATOKA COUNTY CONSERVATION DISTRICT 00073250 19401 3000001 4/23/2024 3,75,67 555170 05 OSAGE COUNTY CONSERVATION DISTRICT 00073250 19401 3000001 4/23/2024 3,938,36 555170 03 LEFLORE COUNTY CONSERVATION DISTRICT 00073250 19401 3000001 4/23/2024 3,938,36 555170 04 ATOKA COUNTY CONSERVATION DISTRICT 00073260 19401 3000001 4/23/2024 3,937,67 555170 07 ATOKA COUNTY CONSERVATION DISTRICT 00073260 19401 3000001 4/23/2024 1943,83 555170 71 ATOKA COUNTY CONSERVATION DISTRICT 00073261 19401 3000001 4/23/2024 <td></td> <td></td> <td></td> <td>· · · ·</td> <td></td> <td></td> <td></td> <td></td>				· · · ·				
00073259 40000 3000001 4/23/024 313.83 555170 86 LEFLORE COUNTY CONSERVATION DISTRICT 00073259 19401 3000001 4/23/024 3,183.68 555170 97 LEFLORE COUNTY CONSERVATION DISTRICT 00073250 19401 3000001 4/23/2024 137.67 555170 95 DSAGE COUNTY CONSERVATION DISTRICT 00073258 40000 3000001 4/23/2024 139.83 555170 03 LEFLORE COUNTY CONSERVATION DISTRICT 00073258 19401 3000001 4/23/2024 3,93.36 555170 03 LEFLORE COUNTY CONSERVATION DISTRICT 00073250 19401 3000001 4/23/2024 3,93.36 555170 03 LEFLORE COUNTY CONSERVATION DISTRICT 00073260 19401 3000001 4/23/2024 1,51.47 555170 04 ATOKA COUNTY CONSERVATION DISTRICT 00073261 19401 3000001 4/23/2024 15.28 55170 71 ATOKA COUNTY CONSERVATION DISTRICT 00073261 19401 3000001 4/23/2024					-			
0073259 19401 3000001 4/23/2024 3,183.68 55170 07 EFLORE COUNTY CONSERVATION DISTRICT 00073250 19401 3000001 4/23/2024 147.67 555170 26 ATOKA COUNTY CONSERVATION DISTRICT 00073258 19401 3000001 4/23/2024 3,752.67 555170 26 ASOKA COUNTY CONSERVATION DISTRICT 00073258 19401 3000001 4/23/2024 5,64.71 555170 03 EFLORE COUNTY CONSERVATION DISTRICT 00073250 19401 3000001 4/23/2024 3,939.36 555170 03 ATOKA COUNTY CONSERVATION DISTRICT 00073260 19401 3000001 4/23/2024 3,937.67 555170 04 ATOKA COUNTY CONSERVATION DISTRICT 00073260 19401 3000001 4/23/2024 19.08 55170 71 ATOKA COUNTY CONSERVATION DISTRICT 00073261 19401 3000001 4/23/2024 19.08 55170 71 ATOKA COUNTY CONSERVATION DISTRICT 00073261 19401 3000001 4/23/2024 <					-			
00073259 19401 3000001 4/23/2024 296.13 555170 94 LEFLORE COUNTY CONSERVATION DISTRICT 00073250 19401 3000001 4/23/2024 147.67 555170 26 ATOKA COUNTY CONSERVATION DISTRICT 00073258 40000 3000001 4/23/2024 139.83 555170 66 CSAGE COUNTY CONSERVATION DISTRICT 00073259 19401 3000001 4/23/2024 3,939.36 555170 03 LEFLORE COUNTY CONSERVATION DISTRICT 00073260 19401 3000001 4/23/2024 3,938.36 555170 05 ATOKA COUNTY CONSERVATION DISTRICT 00073260 19401 3000001 4/23/2024 1,614.75 555170 74 ATOKA COUNTY CONSERVATION DISTRICT 00073260 19401 3000001 4/23/2024 1,515.75 74 ATOKA COUNTY CONSERVATION DISTRICT 00073260 19401 3000001 4/23/2024 1,524.55 75170 74 ATOKA COUNTY CONSERVATION DISTRICT 00073261 19401 3000001 4/23/2024 97.03								
00073260 19401 3000001 4/23/2024 147.67 555170 26 ATOKA COUNTY CONSERVATION DISTRICT 00073258 19401 3000001 4/23/2024 3,752.67 555170 05 DSAGE COUNTY CONSERVATION DISTRICT 00073258 19401 3000001 4/23/2024 5,646.71 555170 03 LEFLORE COUNTY CONSERVATION DISTRICT 00073256 19401 3000001 4/23/2024 3,393.36 555170 03 ATOKA COUNTY CONSERVATION DISTRICT 00073260 19401 3000001 4/23/2024 3,377.67 555170 07 ATOKA COUNTY CONSERVATION DISTRICT 00073260 19401 3000001 4/23/2024 90.00 555170 71 ATOKA COUNTY CONSERVATION DISTRICT 00073261 19401 3000001 4/23/2024 19.38 555170 71 ATOKA COUNTY CONSERVATION DISTRICT 00073261 19401 3000001 4/23/2024 19.39 555170 71 ATOKA COUNTY CONSERVATION DISTRICT 00073261 19401 3000001 4/23/2024					-			
0073258 19401 3000001 4/23/2024 3,752.67 555170 05 05AGE COUNTY CONSERVATION DISTRICT 00073259 19401 3000001 4/23/2024 3,933.65 555170 03 LEFLORE COUNTY CONSERVATION DISTRICT 00073259 19401 3000001 4/23/2024 3,933.66 555170 03 LEFLORE COUNTY CONSERVATION DISTRICT 00073260 19401 3000001 4/23/2024 3,937.67 555170 07 ATOKA COUNTY CONSERVATION DISTRICT 00073260 19401 3000001 4/23/2024 16.14.75 555170 07 ATOKA COUNTY CONSERVATION DISTRICT 00073260 19401 3000001 4/23/2024 215.28 555170 74 ATOKA COUNTY CONSERVATION DISTRICT 00073261 19401 3000001 4/23/2024 97.03 55170 74 KAYCA COUNTY CONSERVATION DISTRICT 00073261 19401 3000001 4/23/2024 97.93 55170 75 KAYC COUNTY CONSERVATION DISTRICT 00073261 19401 3000001 4/23/2024								
00073258 40000 3000001 4/23/2024 139.83 555170 66 0SAGE COUNTY CONSERVATION DISTRICT 00073259 19401 3000001 4/23/2024 5,946.71 555170 01 LEFLORE COUNTY CONSERVATION DISTRICT 00073250 19401 3000001 4/23/2024 3,938.36 555170 05 ATOKA COUNTY CONSERVATION DISTRICT 00073260 19401 3000001 4/23/2024 3,977.67 555170 74 ATOKA COUNTY CONSERVATION DISTRICT 00073260 19401 3000001 4/23/2024 190.00 555170 74 ATOKA COUNTY CONSERVATION DISTRICT 00073260 19401 3000001 4/23/2024 19.83 555170 74 ATOKA COUNTY CONSERVATION DISTRICT 00073261 19401 3000001 4/23/2024 19.83 555170 26 KAY COUNTY CONSERVATION DISTRICT 00073261 19401 3000001 4/23/2024 19.935 55170 26 KAY COUNTY CONSERVATION DISTRICT 00073261 19401 3000001 4/23/2024 1								
00073259 19401 3000001 4/23/2024 5,646.71 555170 01 LEFLORE COUNTY CONSERVATION DISTRICT 00073259 19401 3000001 4/23/2024 3,933.86 555170 05 ATOKA COUNTY CONSERVATION DISTRICT 00073260 19401 3000001 4/23/2024 3,937.67 555170 07 ATOKA COUNTY CONSERVATION DISTRICT 00073260 19401 3000001 4/23/2024 1,614.75 555170 94 ATOKA COUNTY CONSERVATION DISTRICT 00073260 19401 3000001 4/23/2024 1215.28 555170 75 ATOKA COUNTY CONSERVATION DISTRICT 00073261 19401 3000001 4/23/2024 97.03 555170 76 KAY COUNTY CONSERVATION DISTRICT 00073261 19401 3000001 4/23/2024 104.40 555170 76 KAY COUNTY CONSERVATION DISTRICT 00073261 19401 3000001 4/23/2024 194.95 555170 76 KAY COUNTY CONSERVATION DISTRICT 00073261 19401 3000001 4/23/2024 <t< td=""><td></td><td></td><td></td><td></td><td>-</td><td></td><td></td><td></td></t<>					-			
00073259 19401 3000001 4/23/2024 3,939.36 555170 03 LEFLORE COUNTY CONSERVATION DISTRICT 00073260 19401 3000001 4/23/2024 3,377.67 555170 07 ATOKA COUNTY CONSERVATION DISTRICT 00073260 19401 3000001 4/23/2024 1,514.75 555170 07 ATOKA COUNTY CONSERVATION DISTRICT 00073260 19401 3000001 4/23/2024 1,512.85 555170 74 ATOKA COUNTY CONSERVATION DISTRICT 00073261 19401 3000001 4/23/2024 215.28 555170 71 KAY COUNTY CONSERVATION DISTRICT 00073261 19401 3000001 4/23/2024 66.25 555170 26 KAY COUNTY CONSERVATION DISTRICT 00073261 19401 3000001 4/23/2024 87.79 555170 26 KAY COUNTY CONSERVATION DISTRICT 00073261 19401 3000001 4/23/2024 87.79 55170 76 KAY COUNTY CONSERVATION DISTRICT 00073261 19401 3000001 4/23/2024 87.7								
00073260 19401 3000001 4/23/2024 3,938.36 555170 05 ATOKA COUNTY CONSERVATION DISTRICT 00073260 19401 3000001 4/23/2024 1,614.75 555170 94 ATOKA COUNTY CONSERVATION DISTRICT 00073260 19401 3000001 4/23/2024 1,614.75 555170 74 ATOKA COUNTY CONSERVATION DISTRICT 00073260 19401 3000001 4/23/2024 125.28 555170 75 ATOKA COUNTY CONSERVATION DISTRICT 00073260 19401 3000001 4/23/2024 193.83 555170 70 ATOKA COUNTY CONSERVATION DISTRICT 00073261 19401 3000001 4/23/2024 66.25 555170 26 KAY COUNTY CONSERVATION DISTRICT 00073261 19401 3000001 4/23/2024 87.79 555170 67 KAY COUNTY CONSERVATION DISTRICT 00073261 19401 3000001 4/23/2024 3,593.87 555170 67 KAY COUNTY CONSERVATION DISTRICT 00073261 19401 3000001 4/23/2024 3,					-			
00073260 19401 3000001 4/23/2024 3,377.67 555170 07 ATOKA COUNTY CONSERVATION DISTRICT 00073260 19401 3000001 4/23/2024 1,614.75 555170 74 ATOKA COUNTY CONSERVATION DISTRICT 00073260 19401 3000001 4/23/2024 215.28 555170 79 ATOKA COUNTY CONSERVATION DISTRICT 00073261 19401 3000001 4/23/2024 70.3 555170 70 KAY COUNTY CONSERVATION DISTRICT 00073261 19401 3000001 4/23/2024 66.25 555170 20 KAY COUNTY CONSERVATION DISTRICT 00073261 19401 3000001 4/23/2024 87.79 555170 81 KAY COUNTY CONSERVATION DISTRICT 00073261 19401 3000001 4/23/2024 139.83 555170 81 KAY COUNTY CONSERVATION DISTRICT 00073261 19401 3000001 4/23/2024 3593.87 55170 81 KAY COUNTY CONSERVATION DISTRICT 00073271 19401 3000001 4/23/2024 3593.87					-			
00073260 19401 3000001 4/23/2024 1,614.75 555170 94 ATOKA COUNTY CONSERVATION DISTRICT 00073260 19401 3000001 4/23/2024 215.28 555170 77 ATOKA COUNTY CONSERVATION DISTRICT 00073260 40000 3000001 4/23/2024 139.83 555170 78 ATOKA COUNTY CONSERVATION DISTRICT 00073261 19401 3000001 4/23/2024 66.25 555170 20 KAY COUNTY CONSERVATION DISTRICT 00073261 19401 3000001 4/23/2024 69.95 555170 26 KAY COUNTY CONSERVATION DISTRICT 00073261 19401 3000001 4/23/2024 89.95 555170 81 KAY COUNTY CONSERVATION DISTRICT 00073261 19401 3000001 4/23/2024 3,593.87 555170 86 KAY COUNTY CONSERVATION DISTRICT 00073261 19401 3000001 4/23/2024 3,593.87 555170 75 KAY COUNTY CONSERVATION DISTRICT 00073271 19401 3000001 4/24/2024 613.61 <td></td> <td></td> <td></td> <td></td> <td>-</td> <td></td> <td></td> <td></td>					-			
00073260 19401 3000001 4/23/2024 90.00 555170 71 ATOKA COUNTY CONSERVATION DISTRICT 00073260 19401 3000001 4/23/2024 215.28 555170 86 ATOKA COUNTY CONSERVATION DISTRICT 00073261 19401 3000001 4/23/2024 97.03 555170 71 KAY COUNTY CONSERVATION DISTRICT 00073261 19401 3000001 4/23/2024 66.25 555170 26 KAY COUNTY CONSERVATION DISTRICT 00073261 19401 3000001 4/23/2024 87.79 555170 67 KAY COUNTY CONSERVATION DISTRICT 00073261 19401 3000001 4/23/2024 87.79 555170 81 KAY COUNTY CONSERVATION DISTRICT 00073261 19401 3000001 4/23/2024 3,593.87 555170 81 KAY COUNTY CONSERVATION DISTRICT 00073261 19401 3000001 4/24/2024 63.61 555170 71 SCUNTY CONSERVATION DISTRICT 00073271 19401 3000001 4/24/2024 18.48 <td< td=""><td>00073260</td><td></td><td></td><td></td><td>3,377.67</td><td></td><td></td><td>ATOKA COUNTY CONSERVATION DISTRICT</td></td<>	00073260				3,377.67			ATOKA COUNTY CONSERVATION DISTRICT
00073260 19401 3000001 4/23/2024 215.28 555170 79 ATOKA COUNTY CONSERVATION DISTRICT 00073261 19401 3000001 4/23/2024 97.03 555170 20 KAY COUNTY CONSERVATION DISTRICT 00073261 19401 3000001 4/23/2024 97.03 555170 20 KAY COUNTY CONSERVATION DISTRICT 00073261 19401 3000001 4/23/2024 194.40 555170 26 KAY COUNTY CONSERVATION DISTRICT 00073261 19401 3000001 4/23/2024 139.83 555170 81 KAY COUNTY CONSERVATION DISTRICT 00073261 19401 3000001 4/23/2024 139.83 555170 86 KAY COUNTY CONSERVATION DISTRICT 00073261 19401 3000001 4/23/2024 3,593.87 555170 12 SOUTH CADDO CONS DISTRICT 00073271 19401 3000001 4/24/2024 46.59 555170 12 SOUTH CADDO CONS DISTRICT 00073273 19401 3000001 4/24/2024 18.64 555170 </td <td>00073260</td> <td>19401</td> <td>3000001</td> <td>4/23/2024</td> <td>1,614.75</td> <td>555170</td> <td>94</td> <td>ATOKA COUNTY CONSERVATION DISTRICT</td>	00073260	19401	3000001	4/23/2024	1,614.75	555170	94	ATOKA COUNTY CONSERVATION DISTRICT
00073260 40000 3000001 4/23/2024 139.83 555170 86 ATOKA COUNTY CONSERVATION DISTRICT 00073261 19401 3000001 4/23/2024 66.25 555170 20 KAY COUNTY CONSERVATION DISTRICT 00073261 19401 3000001 4/23/2024 104.40 555170 26 KAY COUNTY CONSERVATION DISTRICT 00073261 19401 3000001 4/23/2024 87.79 555170 67 KAY COUNTY CONSERVATION DISTRICT 00073261 19401 3000001 4/23/2024 37.99 555170 81 KAY COUNTY CONSERVATION DISTRICT 00073261 19401 3000001 4/23/2024 3,593.87 555170 12 SOUTH CONSERVATION DISTRICT 00073261 19401 3000001 4/24/2024 613.61 555170 12 SOUTH CONSERVATION DISTRICT 00073271 19401 3000001 4/24/2024 18.64 555170 12 SOUTH CONSERVATION DISTRICT 00073273 19401 3000001 4/24/2024 18.64 555170 <td>00073260</td> <td>19401</td> <td>3000001</td> <td>4/23/2024</td> <td>90.00</td> <td>555170</td> <td>71</td> <td>ATOKA COUNTY CONSERVATION DISTRICT</td>	00073260	19401	3000001	4/23/2024	90.00	555170	71	ATOKA COUNTY CONSERVATION DISTRICT
00073261 19401 3000001 4/23/2024 97.03 555170 71 KAY COUNTY CONSERVATION DISTRICT 00073261 19401 3000001 4/23/2024 66.25 555170 26 KAY COUNTY CONSERVATION DISTRICT 00073261 19401 3000001 4/23/2024 104.40 555170 26 KAY COUNTY CONSERVATION DISTRICT 00073261 19401 3000001 4/23/2024 87.79 555170 81 KAY COUNTY CONSERVATION DISTRICT 00073261 19401 3000001 4/23/2024 3,593.87 555170 86 KAY COUNTY CONSERVATION DISTRICT 00073261 19401 3000001 4/23/2024 3,593.87 555170 86 KAY COUNTY CONSERVATION DISTRICT 00073271 19401 3000001 4/24/2024 613.61 555170 12 SOUTH CADDO CONS BIVATION DISTRICT 00073273 19401 3000001 4/24/2024 18.64 555170 82 DELAWARE CO CONSERVATION DISTRICT 00073273 19401 3000001 4/24/2024 1,983.555170 <td>00073260</td> <td>19401</td> <td>3000001</td> <td>4/23/2024</td> <td>215.28</td> <td>555170</td> <td>79</td> <td>ATOKA COUNTY CONSERVATION DISTRICT</td>	00073260	19401	3000001	4/23/2024	215.28	555170	79	ATOKA COUNTY CONSERVATION DISTRICT
00073261 19401 3000001 4/23/2024 66.25 555170 20 KAY COUNTY CONSERVATION DISTRICT 00073261 19401 3000001 4/23/2024 194.40 555170 26 KAY COUNTY CONSERVATION DISTRICT 00073261 19401 3000001 4/23/2024 19.95 555170 67 KAY COUNTY CONSERVATION DISTRICT 00073261 19401 3000001 4/23/2024 13.983 555170 86 KAY COUNTY CONSERVATION DISTRICT 00073261 19401 3000001 4/23/2024 3.593.87 555170 05 KAY COUNTY CONSERVATION DISTRICT 00073261 19401 3000001 4/24/2024 613.61 555170 05 KAY COUNTY CONSERVATION DISTRICT 00073271 19401 3000001 4/24/2024 64.59 555170 05 CENTRAL N CANDAUAN RIVER CONSERVATION DISTRICT 00073273 19401 3000001 4/24/2024 18.64 555170 80 DELAWARE CO CONSERVATION DISTRICT 00073273 19401 3000001 4/24/2024 19.83	00073260	40000	3000001	4/23/2024	139.83	555170	86	ATOKA COUNTY CONSERVATION DISTRICT
00073261 19401 300001 4/23/2024 104.40 555170 26 KAY COUNTY CONSERVATION DISTRICT 00073261 19401 3000001 4/23/2024 87.79 555170 81 KAY COUNTY CONSERVATION DISTRICT 00073261 19401 3000001 4/23/2024 87.79 555170 81 KAY COUNTY CONSERVATION DISTRICT 00073261 19401 3000001 4/23/2024 3,593.87 555170 07 KAY COUNTY CONSERVATION DISTRICT 00073261 19401 3000001 4/23/2024 3,219.77 555170 05 KAY COUNTY CONSERVATION DISTRICT 00073274 19401 3000001 4/24/2024 18.64 555170 12 SOUTH CADD CONS DISTRICT 00073273 19401 3000001 4/24/2024 18.64 555170 80 DELAWARE CO CONSERVATION DISTRICT 00073273 19401 3000001 4/24/2024 1,83.0 555170 80 DELAWARE CO CONSERVATION DISTRICT 00073273 19401 3000001 4/24/2024 1,14.30	00073261	19401	3000001	4/23/2024	97.03	555170	71	KAY COUNTY CONSERVATION DISTRICT
00073261 19401 300001 4/23/2024 99.95 555170 67 KAY COUNTY CONSERVATION DISTRICT 00073261 19401 3000001 4/23/2024 139.83 555170 81 KAY COUNTY CONSERVATION DISTRICT 00073261 19401 3000001 4/23/2024 3.93.87 555170 86 KAY COUNTY CONSERVATION DISTRICT 00073261 19401 3000001 4/23/2024 3.293.87 555170 05 KAY COUNTY CONSERVATION DISTRICT 00073274 19401 3000001 4/24/2024 613.61 555170 93 CENTRAL N CANADIAN RIVER CONSERVATION DISTRICT 00073273 19401 3000001 4/24/2024 18.64 555170 80 DELAWARE CO CONSERVATION DISTRICT 00073273 19401 3000001 4/24/2024 13.9.83 555170 80 DELAWARE CO CONSERVATION DISTRICT 00073273 19401 3000001 4/24/2024 1,43.01 555170 80 DELAWARE CO CONSERVATION DISTRICT 00073273 19401 3000001 4/24/2024 <td< td=""><td>00073261</td><td>19401</td><td>3000001</td><td>4/23/2024</td><td>66.25</td><td>555170</td><td>20</td><td>KAY COUNTY CONSERVATION DISTRICT</td></td<>	00073261	19401	3000001	4/23/2024	66.25	555170	20	KAY COUNTY CONSERVATION DISTRICT
00073261 19401 300001 4/23/2024 87.79 555170 81 KAY COUNTY CONSERVATION DISTRICT 00073261 40000 300001 4/23/2024 3,593.87 555170 86 KAY COUNTY CONSERVATION DISTRICT 00073261 19401 3000001 4/23/2024 3,593.87 555170 07 KAY COUNTY CONSERVATION DISTRICT 00073274 19401 3000001 4/24/2024 613.61 555170 05 KAY COUNTY CONSERVATION DISTRICT 00073271 19401 3000001 4/24/2024 18.64 555170 80 DELAWARE CO CONSERVATION DISTRICT 00073273 19401 3000001 4/24/2024 18.64 555170 80 DELAWARE CO CONSERVATION DISTRICT 00073273 19401 3000001 4/24/2024 1,43.01 555170 80 DELAWARE CO CONSERVATION DISTRICT 00073273 19401 3000001 4/24/2024 1,48.01 555170 70 DELAWARE CO CONSERVATION DISTRICT 00073273 19401 3000001 4/24/2024 1,48.00.00 <td>00073261</td> <td>19401</td> <td>3000001</td> <td>4/23/2024</td> <td>104.40</td> <td>555170</td> <td>26</td> <td>KAY COUNTY CONSERVATION DISTRICT</td>	00073261	19401	3000001	4/23/2024	104.40	555170	26	KAY COUNTY CONSERVATION DISTRICT
00073261 4000 300001 4/23/2024 139.83 555170 86 KAY COUNTY CONSERVATION DISTRICT 00073261 19401 3000001 4/23/2024 3,593.87 555170 07 KAY COUNTY CONSERVATION DISTRICT 00073261 19401 3000001 4/24/2024 3,219.77 555170 05 KAY COUNTY CONSERVATION DISTRICT 00073274 19401 3000001 4/24/2024 46.90 555170 93 CENTRAL N CANADIAN RIVER CONSERVATION DISTRICT 00073273 19401 3000001 4/24/2024 18.64 555170 80 DELAWARE CO CONSERVATION DISTRICT 00073273 19401 3000001 4/24/2024 139.83 555170 80 DELAWARE CO CONSERVATION DISTRICT 00073273 19401 3000001 4/24/2024 1,143.01 555170 70 DELAWARE CO CONSERVATION DISTRICT 00073269 40000 3000001 4/24/2024 1,800.00 555170 70 DELAWARE CO CONSERVATION DISTRICT 00073273 19401 3000001 4/24/2024	00073261	19401	3000001	4/23/2024	99.95	555170	67	KAY COUNTY CONSERVATION DISTRICT
00073261 19401 300001 4/23/2024 3,593.87 555170 07 KAY COUNTY CONSERVATION DISTRICT 00073261 19401 300001 4/24/2024 613.61 555170 05 KAY COUNTY CONSERVATION DISTRICT 00073274 19401 3000001 4/24/2024 613.61 555170 93 CENTRAL N CANADIAN RIVER CONSERVATION 00073273 19401 3000001 4/24/2024 18.64 555170 80 DELAWARE CO CONSERVATION DISTRICT 00073273 19401 3000001 4/24/2024 18.64 555170 82 DELAWARE CO CONSERVATION DISTRICT 00073273 19401 3000001 4/24/2024 139.83 555170 86 DELAWARE CO CONSERVATION DISTRICT 00073269 40000 3000001 4/24/2024 1,800.00 555170 07 DELAWARE CO CONSERVATION DISTRICT 00073273 19401 3000001 4/24/2024 1,800.00 555170 05 DELAWARE CO CONSERVATION DISTRICT 00073273 19401 3000001 4/24/2024 1,800.	00073261	19401	3000001	4/23/2024	87.79	555170	81	KAY COUNTY CONSERVATION DISTRICT
00073261 19401 300001 4/23/2024 3,219.77 555170 05 KAY COUNTY CONSERVATION DISTRICT 00073274 19401 3000001 4/24/2024 613.61 555170 12 SOUTH CADDO CONS DISTRICT 00073271 19401 3000001 4/24/2024 46.90 555170 93 CENTRAL N CANADIAN RIVER CONSERVATION 00073273 19401 3000001 4/24/2024 18.64 555170 80 DELAWARE CO CONSERVATION DISTRICT 00073273 19401 3000001 4/24/2024 26.45 555170 82 DELAWARE CO CONSERVATION DISTRICT 00073273 19401 3000001 4/24/2024 1,43.01 555170 82 DELAWARE CO CONSERVATION DISTRICT 00073270 40000 3000001 4/24/2024 1,40.00 555170 07 DELAWARE CO CONSERVATION DISTRICT 00073273 19401 3000001 4/24/2024 1,800.00 555170 07 DELAWARE CO CONSERVATION DISTRICT 00073273 19401 3000001 4/24/2024 112.2	00073261	40000	3000001	4/23/2024	139.83	555170	86	KAY COUNTY CONSERVATION DISTRICT
00073274 19401 300001 4/24/2024 613.61 555170 12 SOUTH CADDO CONS DISTRICT 00073271 19401 3000001 4/24/2024 46.90 555170 93 CENTRAL N CANADIAN RIVER CONSERVATION 00073273 19401 3000001 4/24/2024 18.64 555170 80 DELAWARE CO CONSERVATION DISTRICT 00073273 19401 3000001 4/24/2024 139.83 555170 82 DELAWARE CO CONSERVATION DISTRICT 00073273 40000 3000001 4/24/2024 1,43.01 555170 86 DELAWARE CO CONSERVATION DISTRICT 00073279 40000 3000001 4/24/2024 1,000.00 555170 70 BEAVER COUNTY CONSERVATION DISTRICT 00073270 40000 3000001 4/24/2024 1,800.00 555170 BEAVER COUNTY CONSERVATION DISTRICT 00073273 19401 3000001 4/24/2024 312.22 555170 91 WEST CADDO CONSERVATION DISTRICT 00073273 19401 3000001 4/24/2024 11.18 555170	00073261	19401	3000001	4/23/2024	3,593.87	555170	07	KAY COUNTY CONSERVATION DISTRICT
00073271 19401 300001 4/24/2024 46.90 555170 93 CENTRAL N CANADIAN RIVER CONSERVATION 00073273 19401 300001 4/24/2024 18.64 555170 80 DELAWARE CO CONSERVATION DISTRICT 00073273 19401 3000001 4/24/2024 26.45 555170 82 DELAWARE CO CONSERVATION DISTRICT 00073273 19401 3000001 4/24/2024 139.83 555170 82 DELAWARE CO CONSERVATION DISTRICT 00073273 19401 3000001 4/24/2024 1,43.01 555170 07 DELAWARE CO CONSERVATION DISTRICT 00073270 40000 3000001 4/24/2024 1,600.00 555170 BEAVER COUNTY CONSERVATION DISTRICT 00073272 19401 3000001 4/24/2024 12.22 555170 91 WEST CADDO CONSERVATION DISTRICT 00073273 19401 3000001 4/24/2024 11.18 555170 55 DELAWARE CO CONSERVATION DISTRICT 00073273 19401 3000001 4/24/2024 1,276.66 555	00073261	19401	3000001	4/23/2024	3,219.77	555170	05	KAY COUNTY CONSERVATION DISTRICT
00073273 19401 300001 4/24/2024 18.64 555170 80 DELAWARE CO CONSERVATION DISTRICT 00073273 19401 3000001 4/24/2024 26.45 555170 82 DELAWARE CO CONSERVATION DISTRICT 00073273 40000 3000001 4/24/2024 139.83 555170 86 DELAWARE CO CONSERVATION DISTRICT 00073273 19401 3000001 4/24/2024 1,143.01 555170 07 DELAWARE CO CONSERVATION DISTRICT 00073269 40000 3000001 4/24/2024 1,000.00 555170 07 DELAWARE CO CONSERVATION DISTRICT 00073270 40000 3000001 4/24/2024 1,800.00 555170 BEAVER COUNTY CONSERVATION DISTRICT 00073273 19401 3000001 4/24/2024 312.22 555170 05 DELAWARE CO CONSERVATION DISTRICT 00073273 19401 3000001 4/24/2024 1.118 555170 05 DELAWARE CO CONSERVATION DISTRICT 00073273 19401 3000001 4/24/2024 1.2666 55	00073274	19401	3000001	4/24/2024	613.61	555170	12	SOUTH CADDO CONS DISTRICT
00073273 19401 300001 4/24/2024 18.64 555170 80 DELAWARE CO CONSERVATION DISTRICT 00073273 19401 3000001 4/24/2024 26.45 555170 82 DELAWARE CO CONSERVATION DISTRICT 00073273 40000 3000001 4/24/2024 139.83 555170 86 DELAWARE CO CONSERVATION DISTRICT 00073273 19401 3000001 4/24/2024 1,143.01 555170 07 DELAWARE CO CONSERVATION DISTRICT 00073269 40000 3000001 4/24/2024 1,000.00 555170 07 DELAWARE CO CONSERVATION DISTRICT 00073270 40000 3000001 4/24/2024 1,800.00 555170 BEAVER COUNTY CONSERVATION DISTRICT 00073273 19401 3000001 4/24/2024 312.22 555170 05 DELAWARE CO CONSERVATION DISTRICT 00073273 19401 3000001 4/24/2024 1.118 555170 05 DELAWARE CO CONSERVATION DISTRICT 00073273 19401 3000001 4/24/2024 1.2666 55	00073271	19401	3000001	4/24/2024	46.90	555170	93	CENTRAL N CANADIAN RIVER CONSERVATION
00073273400003000014/24/2024139.8355517086DELAWARE CO CONSERVATION DISTRICT00073273194013000014/24/20241,143.0155517007DELAWARE CO CONSERVATION DISTRICT00073269400003000014/24/20241,000.00555170BEAVER COUNTY CONSERVATION DISTRICT00073270400003000014/24/20241,800.00555170BEAVER COUNTY CONSERVATION DISTRICT00073272194013000014/24/2024312.2255517091WEST CADDO CONSERVATION DISTRICT00073273194013000014/24/202411.1855517005DELAWARE CO CONSERVATION DISTRICT00073273194013000014/24/20241,276.6655517037DELAWARE CO CONSERVATION DISTRICT00073273194013000014/24/20241,276.6655517037DELAWARE CO CONSERVATION DISTRICT00073273194013000014/24/202478.0055517063DELAWARE CO CONSERVATION DISTRICT00073273194013000014/24/202478.0055517071DELAWARE CO CONSERVATION DISTRICT000732741940130000014/24/2024116.2855517079DELAWARE CO CONS DISTRICT000732741940130000014/24/2024139.8355517075SOUTH CADDO CONS DISTRICT000732751940130000014/24/202471.6755517071STEPHENS COUNTY CONSERVATION DISTRICT0007327519401 </td <td>00073273</td> <td>19401</td> <td>3000001</td> <td></td> <td>18.64</td> <td></td> <td>80</td> <td>DELAWARE CO CONSERVATION DISTRICT</td>	00073273	19401	3000001		18.64		80	DELAWARE CO CONSERVATION DISTRICT
00073273 19401 300001 4/24/2024 1,143.01 555170 07 DELAWARE CO CONSERVATION DISTRICT 00073269 40000 300001 4/24/2024 1,000.00 555170 BEAVER COUNTY CONSERVATION DISTRICT 00073270 40000 300001 4/24/2024 1,800.00 555170 BEAVER COUNTY CONSERVATION DISTRICT 00073272 19401 300001 4/24/2024 312.22 555170 91 WEST CADDO CONSERVATION DISTRICT 00073273 19401 300001 4/24/2024 3,061.67 555170 05 DELAWARE CO CONSERVATION DISTRICT 00073273 19401 300001 4/24/2024 11.18 555170 23 DELAWARE CO CONSERVATION DISTRICT 00073273 19401 300001 4/24/2024 1,276.66 555170 37 DELAWARE CO CONSERVATION DISTRICT 00073273 19401 300001 4/24/2024 78.00 555170 71 DELAWARE CO CONSERVATION DISTRICT 00073273 19401 3000001 4/24/2024 78.00 555170	00073273	19401	3000001	4/24/2024	26.45	555170	82	DELAWARE CO CONSERVATION DISTRICT
00073269400003000014/24/20241,000.00555170BEAVER COUNTY CONSERVATION DISTRICT00073270400003000014/24/20241,800.00555170BEAVER COUNTY CONSERVATION DISTRICT00073272194013000014/24/2024312.2255517091WEST CADDO CONSERVATION DISTRICT00073273194013000014/24/20243,061.6755517005DELAWARE CO CONSERVATION DISTRICT00073273194013000014/24/202411.1855517023DELAWARE CO CONSERVATION DISTRICT00073273194013000014/24/20241,276.6655517037DELAWARE CO CONSERVATION DISTRICT00073273194013000014/24/2024450.0055517063DELAWARE CO CONSERVATION DISTRICT00073273194013000014/24/202478.0055517071DELAWARE CO CONSERVATION DISTRICT00073273194013000014/24/2024116.2855517079DELAWARE CO CONSERVATION DISTRICT00073274194013000014/24/2024139.8355517005SOUTH CADDO CONS DISTRICT00073274194013000014/24/202413.8355517071STEPHENS COUNTY CONSERVATION DISTRICT00073275194013000014/24/202471.6755517071STEPHENS COUNTY CONSERVATION DISTRICT00073275194013000014/24/202471.6755517071STEPHENS COUNTY CONSERVATION DISTRICT00073275<	00073273	40000	3000001	4/24/2024	139.83	555170	86	DELAWARE CO CONSERVATION DISTRICT
00073269400003000014/24/20241,000.00555170BEAVER COUNTY CONSERVATION DISTRICT00073270400003000014/24/20241,800.00555170BEAVER COUNTY CONSERVATION DISTRICT00073272194013000014/24/2024312.2255517091WEST CADDO CONSERVATION DISTRICT00073273194013000014/24/20243,061.6755517005DELAWARE CO CONSERVATION DISTRICT00073273194013000014/24/202411.1855517023DELAWARE CO CONSERVATION DISTRICT00073273194013000014/24/20241,276.6655517037DELAWARE CO CONSERVATION DISTRICT00073273194013000014/24/2024450.0055517063DELAWARE CO CONSERVATION DISTRICT00073273194013000014/24/202478.0055517071DELAWARE CO CONSERVATION DISTRICT00073273194013000014/24/2024116.2855517079DELAWARE CO CONSERVATION DISTRICT00073274194013000014/24/2024139.8355517005SOUTH CADDO CONS DISTRICT00073274194013000014/24/202413.8355517071STEPHENS COUNTY CONSERVATION DISTRICT00073275194013000014/24/202471.6755517071STEPHENS COUNTY CONSERVATION DISTRICT00073275194013000014/24/202471.6755517071STEPHENS COUNTY CONSERVATION DISTRICT00073275<	00073273	19401	3000001		1,143.01	555170	07	DELAWARE CO CONSERVATION DISTRICT
00073270400003000014/24/20241,800.00555170BEAVER COUNTY CONSERVATION DISTRICT00073272194013000014/24/2024312.2255517091WEST CADDO CONSERVATION DISTRICT00073273194013000014/24/20243,061.6755517005DELAWARE CO CONSERVATION DISTRICT00073273194013000014/24/202411.1855517023DELAWARE CO CONSERVATION DISTRICT00073273194013000014/24/20241,276.6655517037DELAWARE CO CONSERVATION DISTRICT00073273194013000014/24/2024450.0055517063DELAWARE CO CONSERVATION DISTRICT00073273194013000014/24/202478.0055517071DELAWARE CO CONSERVATION DISTRICT00073273194013000014/24/2024116.2855517079DELAWARE CO CONSERVATION DISTRICT00073274194013000014/24/20244,035.5455517005SOUTH CADDO CONS DISTRICT00073274194013000014/24/2024139.8355517005SOUTH CADDO CONS DISTRICT00073275194013000014/24/202471.6755517071STEPHENS COUNTY CONSERVATION DISTRICT00073275194013000014/24/202471.6755517071STEPHENS COUNTY CONSERVATION DISTRICT00073275194013000014/24/202471.6755517002STEPHENS COUNTY CONSERVATION DISTRICT					-			
000732721940130000014/24/2024312.2255517091WEST CADDO CONSERVATION DISTRICT000732731940130000014/24/20243,061.6755517005DELAWARE CO CONSERVATION DISTRICT000732731940130000014/24/202411.1855517023DELAWARE CO CONSERVATION DISTRICT000732731940130000014/24/20241,276.6655517037DELAWARE CO CONSERVATION DISTRICT000732731940130000014/24/2024450.0055517063DELAWARE CO CONSERVATION DISTRICT000732731940130000014/24/202478.0055517071DELAWARE CO CONSERVATION DISTRICT000732731940130000014/24/2024116.2855517079DELAWARE CO CONSERVATION DISTRICT000732741940130000014/24/20244,035.5455517005SOUTH CADDO CONS DISTRICT00073274400003000014/24/2024139.8355517071STEPHENS COUNTY CONSERVATION DISTRICT000732751940130000014/24/202471.6755517071STEPHENS COUNTY CONSERVATION DISTRICT000732751940130000014/24/202471.6755517002STEPHENS COUNTY CONSERVATION DISTRICT000732751940130000014/24/202471.6755517002STEPHENS COUNTY CONSERVATION DISTRICT					-			
00073273194013000014/24/20243,061.6755517005DELAWARE CO CONSERVATION DISTRICT00073273194013000014/24/202411.1855517023DELAWARE CO CONSERVATION DISTRICT00073273194013000014/24/20241,276.6655517037DELAWARE CO CONSERVATION DISTRICT00073273194013000014/24/2024450.0055517063DELAWARE CO CONSERVATION DISTRICT00073273194013000014/24/202478.0055517071DELAWARE CO CONSERVATION DISTRICT00073273194013000014/24/2024116.2855517079DELAWARE CO CONSERVATION DISTRICT00073274194013000014/24/20244,035.5455517005SOUTH CADDO CONS DISTRICT00073274400003000014/24/2024139.8355517071STEPHENS COUNTY CONSERVATION DISTRICT000732751940130000014/24/202471.6755517071STEPHENS COUNTY CONSERVATION DISTRICT000732751940130000014/24/202471.6755517002STEPHENS COUNTY CONSERVATION DISTRICT					-		91	
00073273 19401 300001 4/24/2024 11.18 555170 23 DELAWARE CO CONSERVATION DISTRICT 00073273 19401 3000001 4/24/2024 1,276.66 555170 37 DELAWARE CO CONSERVATION DISTRICT 00073273 19401 3000001 4/24/2024 450.00 555170 63 DELAWARE CO CONSERVATION DISTRICT 00073273 19401 3000001 4/24/2024 78.00 555170 71 DELAWARE CO CONSERVATION DISTRICT 00073273 19401 3000001 4/24/2024 116.28 555170 79 DELAWARE CO CONSERVATION DISTRICT 00073274 19401 3000001 4/24/2024 4,035.54 555170 05 SOUTH CADDO CONS DISTRICT 00073274 19401 3000001 4/24/2024 139.83 555170 05 SOUTH CADDO CONS DISTRICT 00073275 19401 3000001 4/24/2024 71.67 555170 71 STEPHENS COUNTY CONSERVATION DISTRICT 00073275 19401 3000001 4/24/2024 71.67 <td< td=""><td></td><td></td><td></td><td></td><td></td><td></td><td></td><td></td></td<>								
00073273 19401 300001 4/24/2024 1,276.66 555170 37 DELAWARE CO CONSERVATION DISTRICT 00073273 19401 3000001 4/24/2024 450.00 555170 63 DELAWARE CO CONSERVATION DISTRICT 00073273 19401 3000001 4/24/2024 78.00 555170 71 DELAWARE CO CONSERVATION DISTRICT 00073273 19401 3000001 4/24/2024 116.28 555170 79 DELAWARE CO CONSERVATION DISTRICT 00073274 19401 3000001 4/24/2024 4,035.54 555170 05 SOUTH CADDO CONS DISTRICT 00073274 40000 3000001 4/24/2024 139.83 555170 86 SOUTH CADDO CONS DISTRICT 00073275 19401 3000001 4/24/2024 71.67 555170 71 STEPHENS COUNTY CONSERVATION DISTRICT 00073275 19401 3000001 4/24/2024 71.67 555170 02 STEPHENS COUNTY CONSERVATION DISTRICT 00073275 19401 3000001 4/24/2024 555170								
00073273 19401 300001 4/24/2024 450.00 555170 63 DELAWARE CO CONSERVATION DISTRICT 00073273 19401 3000001 4/24/2024 78.00 555170 71 DELAWARE CO CONSERVATION DISTRICT 00073273 19401 3000001 4/24/2024 116.28 555170 79 DELAWARE CO CONSERVATION DISTRICT 00073274 19401 3000001 4/24/2024 4,035.54 555170 05 SOUTH CADDO CONS DISTRICT 00073274 40000 3000001 4/24/2024 139.83 555170 86 SOUTH CADDO CONS DISTRICT 00073275 19401 3000001 4/24/2024 71.67 555170 71 STEPHENS COUNTY CONSERVATION DISTRICT 00073275 19401 3000001 4/24/2024 71.67 555170 02 STEPHENS COUNTY CONSERVATION DISTRICT 00073275 19401 3000001 4/24/2024 4,476.80 555170 02 STEPHENS COUNTY CONSERVATION DISTRICT								
00073273 19401 300001 4/24/2024 78.00 555170 71 DELAWARE CO CONSERVATION DISTRICT 00073273 19401 3000001 4/24/2024 116.28 555170 79 DELAWARE CO CONSERVATION DISTRICT 00073274 19401 3000001 4/24/2024 4,035.54 555170 05 SOUTH CADDO CONS DISTRICT 00073274 40000 3000001 4/24/2024 139.83 555170 86 SOUTH CADDO CONS DISTRICT 00073275 19401 3000001 4/24/2024 71.67 555170 71 STEPHENS COUNTY CONSERVATION DISTRICT 00073275 19401 3000001 4/24/2024 71.67 555170 71 STEPHENS COUNTY CONSERVATION DISTRICT 00073275 19401 3000001 4/24/2024 71.67 555170 02 STEPHENS COUNTY CONSERVATION DISTRICT					-			
00073273 19401 3000001 4/24/2024 116.28 555170 79 DELAWARE CO CONSERVATION DISTRICT 00073274 19401 3000001 4/24/2024 4,035.54 555170 05 SOUTH CADDO CONS DISTRICT 00073274 40000 3000001 4/24/2024 139.83 555170 86 SOUTH CADDO CONS DISTRICT 00073275 19401 3000001 4/24/2024 71.67 555170 71 STEPHENS COUNTY CONSERVATION DISTRICT 00073275 19401 3000001 4/24/2024 4,476.80 555170 02 STEPHENS COUNTY CONSERVATION DISTRICT								
00073274 19401 300001 4/24/2024 4,035.54 555170 05 SOUTH CADDO CONS DISTRICT 00073274 40000 3000001 4/24/2024 139.83 555170 86 SOUTH CADDO CONS DISTRICT 00073275 19401 3000001 4/24/2024 71.67 555170 71 STEPHENS COUNTY CONSERVATION DISTRICT 00073275 19401 3000001 4/24/2024 4,476.80 555170 02 STEPHENS COUNTY CONSERVATION DISTRICT								
00073274 40000 300001 4/24/2024 139.83 555170 86 SOUTH CADDO CONS DISTRICT 00073275 19401 300001 4/24/2024 71.67 555170 71 STEPHENS COUNTY CONSERVATION DISTRICT 00073275 19401 300001 4/24/2024 4,476.80 555170 02 STEPHENS COUNTY CONSERVATION DISTRICT								
00073275 19401 3000001 4/24/2024 71.67 555170 71 STEPHENS COUNTY CONSERVATION DISTRICT 00073275 19401 3000001 4/24/2024 4,476.80 555170 02 STEPHENS COUNTY CONSERVATION DISTRICT					-			
00073275 19401 3000001 4/24/2024 4,476.80 555170 02 STEPHENS COUNTY CONSERVATION DISTRICT								
	00073275	19401 19401	3000001 3000001	4/24/2024 4/24/2024	-		02	
00073275 19401 3000001 4/24/2024 4,446.43 555170 05 STEPHENS COUNTY CONSERVATION DISTRICT	00073273	19401	2000001	4 / 24/ 2024	4,440.43	2221/0	05	STELLENS COUNTE CONSERVATION DISTRICT

Voucher	Fund	Department	Date	Amount	Account	Sub	Vendor Name
00073275	19401	3000001	4/24/2024	50.00	555170	63	STEPHENS COUNTY CONSERVATION DISTRICT
00073275	19401	3000001	4/24/2024	57.00	555170	83	STEPHENS COUNTY CONSERVATION DISTRICT
00073275	40000	3000001	4/24/2024	139.83	555170	86	STEPHENS COUNTY CONSERVATION DISTRICT
00073276	19401	3000001	4/24/2024	3,367.90	555170	05	BEAVER COUNTY CONSERVATION DISTRICT
00073276	19401	3000001	4/24/2024	300.00	555170	62	BEAVER COUNTY CONSERVATION DISTRICT
00073276	19401	3000001	4/24/2024	68.00	555170	72	BEAVER COUNTY CONSERVATION DISTRICT
00073276	19401	3000001	4/24/2024	47.54	555170	80	BEAVER COUNTY CONSERVATION DISTRICT
00073276	19401	3000001	4/24/2024	92.09	555170	82	BEAVER COUNTY CONSERVATION DISTRICT
00073276	40000	3000001	4/24/2024	139.83	555170	86	BEAVER COUNTY CONSERVATION DISTRICT
00073276	19401	3000001	4/24/2024	160.00	555170	12	BEAVER COUNTY CONSERVATION DISTRICT
00073059	19401	3000005	4/11/2024	72.63	536140		BANK OF AMERICA NA
00073117	19401	3000005	4/19/2024	225.48	534290		OFFICE OF MANAGEMENT & ENTERPRISE SVCS
00073117	19401	3000005	4/19/2024	729.00	532142		OFFICE OF MANAGEMENT & ENTERPRISE SVCS
00073198	19401	3000005	4/19/2024	216.48	533120		COMDATA INC
00073198	19401	3000005	4/19/2024	252.03	534290		COMDATA INC
PAYROLL				37,015.13	511110		DIV PAYROLL - MAR MAIN & SUPPLEMENTAL, APR MAIN
				<u> </u>			
				969,688.37 L	District Servic	es	
Land Manag	ement						
00072973	19401	4000001	3/26/2024	151.00	555170	97	ELLIS COUNTY CONSERVATION DISTRICT
00072974	19401	4000001	3/26/2024	534.00	555170	97	HASKELL COUNTY CONSERVATION DISTRICT
00073059	19401	4000001	4/11/2024	772.32	541180		BANK OF AMERICA NA
00073059	19401	4000001	4/11/2024	79.68	536140		BANK OF AMERICA NA
00073059	19401	4000001	4/11/2024	76.18	541180		BANK OF AMERICA NA
00073198	19401	4000001	4/19/2024	5,528.08	534290		COMDATA INC
00073198	19401	4000001	4/19/2024	643.12	533120		COMDATA INC
00073291	19401	4000001	4/24/2024	361.50	555170	97	ROGERS COUNTY CONSERVATION DISTRICT
00072989	19401	4000002	3/27/2024	93.64	555170		CENTRAL N CANADIAN RIVER CONSERVATION
00073029	19401	4000002	4/3/2024	136.31	555170	97	BLAINE COUNTY CONSERVATION DISTRICT
00073059	19401	4000002	4/11/2024	1,476.35	533120		BANK OF AMERICA NA
00073077	19401	4000002	4/9/2024	339.87	555170	97	DEWEY COUNTY CONSERVATION DISTRICT
00073078	19401	4000002	4/9/2024	1,200.00	555170	97	MAJOR COUNTY CONSERVATION DISTRICT
00073076	19401	4000002	4/9/2024	45,000.00	555170	97	MAJOR COUNTY CONSERVATION DISTRICT
00073202	19401	4000002	4/19/2024	2,555.41	555170	97	WOODWARD COUNTY CONSERVATION DISTRICT
00073203	19401	4000002	4/19/2024	3,002.40	555170	97	WOODWARD COUNTY CONSERVATION DISTRICT
00073228	19401	4000002	4/23/2024	5,424.00	555170	97	WOODWARD COUNTY CONSERVATION DISTRICT
00072988	19401	4000002	3/27/2024	75,200.00	555170	57	JOHNSTON COUNTY CONSERVATION DISTRICT
00072388	19401	4000005	4/18/2024	75,200.00	555170	97	ALFALFA COUNTY CONSERVATION DISTRICT
PAYROLL	10401	1000000	1/ 10/ 2024	76,823.28	511110	57	DIV PAYROLL - MAR MAIN & SUPPLEMENTAL, APR MAIN
I MINOLE				,0,025.20	511110		

294,597.14 Land Management

Water Quality

00072904	40000	5000001	3/25/2024	88.50	521120	SHAW, KIMBERLY R
00072905	40000	5000001	3/25/2024	19.50	521120	NGUYEN,BRIANT
00072906	40000	5000001	3/25/2024	88.50	521120	RAMMING, JASON M
00073003	40000	5000001	3/29/2024	88.50	521120	SWANSON, JAKE RYLEY
00073004	40000	5000001	3/29/2024	88.50	521120	MOORE, LEONARD I
00073006	40000	5000001	4/2/2024	200.00	555170	CENTRAL N CANADIAN RIVER CONSERVATION
00073007	40000	5000001	4/2/2024	1,349.95	555170	CREEK COUNTY CONSERVATION DISTRICT
00073033	40000	5000001	4/3/2024	73.50	521120	NGUYEN,BRIANT
00073036	40000	5000001	4/3/2024	19,800.00	515290	DEPT OF AGRICULTURE FOOD & FORESTRY

Voucher	Fund	Department	Date	Amount	Account	Sub	Vendor Name
		•					
00073059	40000	5000001	4/11/2024	57.86	537190		BANK OF AMERICA NA
00073059	40000	5000001	4/11/2024	125.46	522130		BANK OF AMERICA NA
00073059	40000	5000001	4/11/2024	5,734.00	522131		BANK OF AMERICA NA
00073059	40000	5000001	4/11/2024	2,975.00	522150		BANK OF AMERICA NA
00073059	40000	5000001	4/11/2024	77.90	533180		BANK OF AMERICA NA
00073059	40000	500001	4/11/2024	102.09	536140		BANK OF AMERICA NA
00073059	40000	5000001	4/11/2024	942.30	537170		BANK OF AMERICA NA
00073059	40000	5000001	4/11/2024	14.49	542120		BANK OF AMERICA NA
00073059	40000	5000001	4/11/2024	214.00	522131		BANK OF AMERICA NA
00073059	40000	5000001	4/11/2024	500.00	522150		BANK OF AMERICA NA
00073059	40000	5000001	4/11/2024	86.92	536190		BANK OF AMERICA NA
00073059	24500	5000001	4/11/2024	2,277.00	515320		BANK OF AMERICA NA
00073082	40000	5000001	4/12/2024	400.00	555170		
00073115	40000	5000001	4/12/2024	88.50	521120		
00073117	40000	5000001	4/19/2024	226.10	534290		OFFICE OF MANAGEMENT & ENTERPRISE SVCS
00073117	40000	5000001	4/19/2024	500.35	532142		OFFICE OF MANAGEMENT & ENTERPRISE SVCS
00073183	40000	5000001	4/19/2024	106.50	521120		TIBBITS, JEFFREY BURTON
00073182	40000	5000001	4/19/2024	117.50	521120		BOND, REBECCA E
00073184	40000	5000001	4/19/2024	177.00	521120		
00073185	40000	5000001	4/19/2024	88.50	521120		
00073186	40000	5000001	4/19/2024	88.50	521120		SWANSON, JAKE RYLEY
00073188	40000	5000001	4/19/2024	147.00	521120		SHAW, KIMBERLY R
00073198	40000	5000001	4/19/2024	2,690.92	534290		
00073198	40000	5000001	4/19/2024	2,659.01	533120		COMDATA INC
00073263	40000	5000001	4/23/2024	88.50	521120		CARTER, NATHAN R
00073265	40000	5000001	4/23/2024	176.50	521120		
00073264	40000	5000001	4/23/2024	147.00	521120		RAMMING, JASON M
PAYROLL				338,644.25	511110		DIV PAYROLL - MAR MAIN & SUPPLEMENTAL, APR MAIN
				381,250.10 I	Nater Quality		
Wetlands							
PAYROLL		500002		26,508.73	511110		DIV PAYROLL - MAR MAIN & SUPPLEMENTAL, APR MAIN
				26,508.73 I	Netlands		
Soil Health							
00073059	19401	500003	4/11/2024	217.98	533220		BANK OF AMERICA NA
00073059	19401	5000003	4/11/2024	106.83	522131		BANK OF AMERICA NA
00073059	19401 19401	5000003	4/11/2024	1,032.07	536190		BANK OF AMERICA NA
00073039	24500	5000003	4/11/2024	1,032.07	555170		GARFIELD CO CONSERVATION DISTRICT
00073198	24300 19401	5000003	4/12/2024	1,000.00	534290		COMDATA INC
00073198	19401	5000003	4/19/2024	289.45	533120		COMDATAINC
PAYROLL	15401	5000005	4/15/2024	118,673.76	511110		DIV PAYROLL - MAR MAIN & SUPPLEMENTAL, APR MAIN
				110,075.70	511110		
				122,789.52 S	Soil Health		
Cost Share - L	ocally Led.						
00072964	25000	5000004	3/26/2024	22,500.00	555170		ELLIS COUNTY CONSERVATION DISTRICT
	25000	5000004	3/26/2024	7,500.00	FFF170		
00072966	25000	300004	5/20/2024	7,500.00	555170		CLEVELAND COUNTY CONSERVATION DISTRICT
00072966 00072965	25000	5000004	3/26/2024	15,000.00	555170		TEXAS COUNTY CONSERVATION DISTRICT

Voucher	Fund	Department	Date	Amount	Account	Sub	Vendor Name
00072976	25000	5000004	3/27/2024	3,000.00	555170		LATIMER COUNTY CONSERVATION DISTRICT
00072977	25000	5000004	3/27/2024	3,800.00	555170		SHAWNEE CONSERVATION DISTRICT
0072978	25000	5000004	3/27/2024	5,000.00	555170		KIOWA COUNTY CONSERVATION DISTRICT NO 76
0072979	25000	5000004	3/27/2024	961.14	555170		LOVE COUNTY CONSERVATION DISTRICT
0072981	25000	5000004	3/27/2024	3,166.00	555170		COTTON COUNTY CONSERVATION DISTRICT
0072980	25000	5000004	3/27/2024	3,000.00	555170		LATIMER COUNTY CONSERVATION DISTRICT
0072982	25000	5000004	3/27/2024	2,460.36	555170		LEFLORE COUNTY CONSERVATION DISTRICT
0072994	25000	5000004	3/28/2024	3,166.00	555170		COTTON COUNTY CONSERVATION DISTRICT
0072995	25000	5000004	3/28/2024	2,000.00	555170		BRYAN CONSERVATION DISTRICT
0073009	25000	5000004	4/2/2024	3,460.61	555170		MURRAY COUNTY CONSERVATION DISTRICT
0073008	25000	5000004	4/2/2024	3,166.00	555170		COTTON COUNTY CONSERVATION DISTRICT
0073010	25000	5000004	4/2/2024	7,436.21	555170		MARSHALL COUNTY CONSERVATION DISTRICT
0073052	25000	5000004	4/5/2024	7,500.00	555170		MAJOR COUNTY CONSERVATION DISTRICT
0073051	25000	5000004	4/5/2024	3,287.46	555170		HARMON COUNTY CONSERVATION DISTRICT
0073054	25000	5000004	4/5/2024	6,072.78	555170	99	PAYNE COUNTY CONSERVATION DISTRICT
0073075	25000	5000004	4/9/2024	6,842.64	555170		NORTH FORK OF RED RIVER CONSERVATION
0073103	25000	5000004	4/12/2024	5,000.00	555170		BEAVER COUNTY CONSERVATION DISTRICT
0073104	25000	5000004	4/12/2024	4,763.26	555170		OKLAHOMA COUNTY CONSERVATION DISTRICT
0073129	25000	5000004	4/18/2024	6,290.06	555170		EAST CANADIAN COUNTY CONSERVATION DISTR
0073130	25000	5000004	4/18/2024	3,000.00	555170		CRAIG COUNTY CONSERVATION DISTRICT
0073152	25000	5000004	4/18/2024	3,000.00	555170		LATIMER COUNTY CONSERVATION DISTRICT
0073153	25000	5000004	4/18/2024	7,500.00	555170		JOHNSTON COUNTY CONSERVATION DISTRICT
0073220	25000	5000004	4/19/2024	4,124.29	555170		JOHNSTON COUNTY CONSERVATION DISTRICT
0073211	25000	5000004	4/19/2024	4,000.00	555170		WEST CADDO CONSERVATION DISTRICT
0073212	25000	5000004	4/19/2024	5,895.18	555170		JOHNSTON COUNTY CONSERVATION DISTRICT
0073214	25000	5000004	4/19/2024	7,500.00	555170		COMANCHE COUNTY CONSERVATION DISTRICT
0073218	25000	5000004	4/19/2024	3,492.62	555170		OKMULGEE COUNTY CONSERVATION DISTRICT
0073223	25000	5000004	4/19/2024	11,367.00	555170		WOODWARD COUNTY CONSERVATION DISTRICT
0073213	25000	5000004	4/19/2024	3,126.07	555170		STEPHENS COUNTY CONSERVATION DISTRICT
0073217	25000	5000004	4/19/2024	5,000.00	555170		WAGONER COUNTY CONSERVATION DISTINCT
0073222	25000	5000004	4/19/2024	15,000.00	555170		ARBUCKLE CONSERVATION DISTRICT
0073215	25000	5000004	4/19/2024	3,800.00	555170		UPPER WASHITA CONSERVATION DISTRICT
0073216	25000	5000004	4/19/2024	3,800.00	555170		OKFUSKEE COUNTY CONSERVATION DISTRICT
0073210	25000	5000004	4/19/2024	2,568.75	555170		GARFIELD CO CONSERVATION DISTRICT
0073221	25000	5000004	4/19/2024	7,500.00	555170		JOHNSTON COUNTY CONSERVATION DISTRICT
0073239	25000	5000004	4/23/2024	3,000.00	555170		HASKELL COUNTY CONSERVATION DISTRICT
0073240	25000	5000004	4/23/2024	11,142.97	555170		WOODS COUNTY CONSERVATION DISTRICT
0073240	25000	5000004	4/23/2024	9,930.79	555170		PAYNE COUNTY CONSERVATION DISTRICT
0073241	25000	5000004	4/23/2024	5,490.50	555170		MAYES COUNTY CONSERVATION DISTRICT
0073242	25000	5000004	4/23/2024 4/24/2024	5,490.50 4,607.00	555170	99	PAYNE COUNTY CONSERVATION DISTRICT
0073277	25000	5000004	4/24/2024 4/24/2024	4,807.00 2,812.50	555170	55	NOBLE COUNTY CONSERVATION DISTRICT
							CHECOTAH CONSERVATION DISTRICT
0073279 0073280	25000	5000004	4/24/2024 4/24/2024	2,375.00	555170		
	25000	5000004		3,166.00	555170		COTTON COUNTY CONSERVATION DISTRICT
0073281	25000	5000004	4/24/2024	7,500.00	555170		PONTOTOC COUNTY C D
0073282	25000	5000004	4/24/2024	2,166.74	555170		STEPHENS COUNTY CONSERVATION DISTRICT

271,237.93 Cost Share - Locally Led

Cost Share - Prior WS Illinois River

00073005	25000	5000006	4/2/2024	100.00	555170	ADAIR COUNTY CONSERVATION DISTRICT NO 67

100.00 Cost Share - Prior WS Illinois River

Voucher	Fund	Department	Date	Amount	Account	Sub	Vendor Name
Office of Geo	ographic &	Tech Services					
00073035	24500	6000001	4/3/2024	363.37	521110		CHARLES BRADY III
00073034	24500	6000001	4/3/2024	131.50	521120		WILLOUGHBY,SHELLIE D
00073046	19401	6000001	4/5/2024	18.76	521210		SHARP, WILLIAM M
00073046	19401	6000001	4/5/2024	261.50	521230		SHARP, WILLIAM M
00073046	19401	6000001	4/5/2024	135.00	521250		SHARP, WILLIAM M
00073055	24500	6000001	4/5/2024	2,735.00	515660	62	MICHAEL BAKER INTERNATIONAL INC
00073055	24500	6000001	4/5/2024	7,866.00	515660	62	MICHAEL BAKER INTERNATIONAL INC
00073055	24500	6000001	4/5/2024	19,362.00	515660	62	MICHAEL BAKER INTERNATIONAL INC
00073055	24500	6000001	4/5/2024	1,368.00	515660	62	MICHAEL BAKER INTERNATIONAL INC
00073055	24500	6000001	4/5/2024	9,681.00	515660	62	MICHAEL BAKER INTERNATIONAL INC
00073055	24500	6000001	4/5/2024	3,282.00	515660	62	MICHAEL BAKER INTERNATIONAL INC
00073055	24500	6000001	4/5/2024	6,454.00	515660	62	MICHAEL BAKER INTERNATIONAL INC
00073059	24500	6000001	4/11/2024	642.00	522131	62	BANK OF AMERICA NA
00073198	19401	6000001	4/19/2024	123.57	534290		COMDATA INC
PAYROLL		6000001		45,156.03	511110		DIV PAYROLL - MAR MAIN & SUPPLEMENTAL, APR MAIN
				97,579.73	Office of Geog	graphic o	& Tech Services
ISD Data Pro	ocessing						
00073038	19401	8800010	4/4/2024	938.90	532170	21	US FLEET TRACKING LLC
00073038	19401	8800010	4/4/2024	175.80	532170	41	US FLEET TRACKING LLC
00073038	19401	8800010	4/4/2024	43.95	532170	53	US FLEET TRACKING LLC
00073038	19401	8800010	4/4/2024	359.40	532170	11	US FLEET TRACKING LLC
00073059	19401	8800010	4/11/2024	1,424.70	515360	64	BANK OF AMERICA NA
00073059	19401	8800010	4/11/2024	38.52	531130	41	BANK OF AMERICA NA
00073059	19401	8800010	4/11/2024	54.68	531110	64	BANK OF AMERICA NA
00073059	19401	8800010	4/11/2024	300.50	533150	64	BANK OF AMERICA NA
00073059	19401	8800010	4/11/2024	647.87	541120	64	BANK OF AMERICA NA
00073059	19401	8800010	4/11/2024	670.06	536150	41	BANK OF AMERICA NA
00073059	19401	8800010	4/11/2024	744.76	531130	21	BANK OF AMERICA NA
00073059	19401	8800010	4/11/2024	203.63	536150	21	BANK OF AMERICA NA
00073059	19401	8800010	4/11/2024	532.17	531130	35	BANK OF AMERICA NA
00073059	19401	8800010	4/11/2024	186.08	536150	35	BANK OF AMERICA NA
00073059	40000	8800010	4/11/2024	545.16	532170	51	BANK OF AMERICA NA
00073059	40000	8800010	4/11/2024	466.22	531130	51	BANK OF AMERICA NA
00073059	40000	8800010	4/11/2024	40.95	536150	51	BANK OF AMERICA NA
00073059	19401	8800010	4/11/2024	139.96	531130	14	BANK OF AMERICA NA
00073059	40000	8800010	4/11/2024	541.23	531130	35	BANK OF AMERICA NA
00073059	19401	8800010	4/11/2024	153.52	531130	11	BANK OF AMERICA NA
00073059	19401	8800010	4/11/2024	502.24	536150	11	BANK OF AMERICA NA
00073083	19401	8800010	4/12/2024	562.50	515360	11	KOCH COMMUNICATIONS LLC
00073083	19401	8800010	4/12/2024	105.00	515380	11	KOCH COMMUNICATIONS LLC
00073266	19401	8800010	4/24/2024	4,174.16	515370	11	OFFICE OF MANAGEMENT & ENTERPRISE SVCS
00073266	19401	8800010	4/24/2024	2,010.00	515370	14	OFFICE OF MANAGEMENT & ENTERPRISE SVCS

15,561.96 ISD Data Processing

4,111,404.84 TOTAL CLAIMS AND PAYROLL

					Department-			
Cardholder	Date	Amount	Payee	Fund-Class	Program	Account	Sub	Description
Administratio	on							
								STAPLES Office supplies Partial receipts-
Bitseedy	3/4/2024	5.00) STAPLES	1000-19401	1000001-NP000	536140		#7625814685 total \$254.21
Bitseedy	3/4/2024	240.21	STAPLES	1000-19401	1000001-NP000	536140		STAPLES Office supplies Partial receipts-
Diseedy	5/4/2024	243.2		1000-13401		550140		#7625814685 Total 254.21
Bitseedy	3/5/2024	538.95	5 PIKEPASS RECYCLING	1000-19401	1000001-NP000	522113		Monthly Agency Pike Pass on Owned Vehicles- Feb 2024
Bitseedy	3/6/2024	19.99	GANNETT NEWSPRPR CN	1000-19401	1000001-NP000	531170		THe Oklahoman-J. Searock
Bitseedy	3/6/2024		EMBASSY SUITES OKLAHOMA	1000-19401	1000001-NP000	522131		EMBASSY SUITES OKLAHOMA - Gary Crawley
Bitseedy	3/6/2024		EMBASSY SUITES OKLAHOMA	1000-19401	1000001-NP000	522131		EMBASSY SUITES OKLAHOMA - Grant Victor
Bitseedy	3/18/2024) STAPLES	1000-19401	1000001-NP000	536140		Staples - Admin office supplies-#768428906-
Bitseedy	3/22/2024		YOTEL WASHINGTON DC	1000-19401	1000001-NP000	522130		YOTEL WASHINGTON DC - NACD Fly-in-D.
Bitseedy	3/25/2024		YOTEL WASHINGTON DC	1000-19401	1000001-NP000	522130		YOTEL WASHINGTON DC - NACD Fly-in-T. Lam
Bitseedy	3/27/2024) LEE Tulsa World	1000-19401	1000001-NP000	531170		LEE Tulsa World - Monthly Subscription-PIO-
Bitseedy	3/27/2024) FASTSIGNS	1000-19401	1000001-NP000	515990		3 Vehicle decal Removal; quote \$325; to receive
Bitseedy	3/28/2024		DCAM CENTRAL PRINTING	1000-19401	1000001-NP000	531150		CENTRAL PRINTING - Custom Folders for
Bitseedy	3/29/2024	195.00	FASTSIGNS	1000-19401	1000001-NP000	515990		Credit-for the 3 Vehicle Sticker Removal
		6,315.42	Administration					
Watershed O	perations & M	laintenance R	ehabilitation					
								RESIDENCE INN OKLAHOMA - Credit-Tom
Bitseedy	3/7/2024	15.54	RESIDENCE INN OKLAHOMA	1000-19401	2000001-B0201	522131		Goode 2/25/24
Bitseedy	3/11/2024	246.10	HOMES TO SUITES BY HILTON	1000-19401	2000001-B0201	522130		HOMES TO SUITES BY HILTON-Round Rock TX
Dilacedy	0/11/2024	240.10		1000-10401	2000001-20201	022100		Tammy Sawatzky
Bitseedy	3/11/2024	123.05	5 EMBASSY SUITES	1000-19401	2000001-B0201	522130		MISSED CANCELLATION- Tammy Sawatzky- Round Rock, Tx
Bitseedy	3/11/2024	246.10	HOMES TO SUITES BY HILTON	1000-19401	2000001-B0201	522130		Round Rock Texas-Tom Goode
Porter	3/6/2024	321.00	COMFORT INN AND SUITES	1000-19401	2000001-NP000	522131		Atoka OK, 3 night hotel, G.Moore 1 night to be
								credited Atoka OK, 3 night hotel, J.Pelley 1 night to be
Porter	3/6/2024	321.00) COMFORT INN AND SUITES	1000-19401	2000001-NP000	522131		credited
Porter	3/6/2024	321 00) COMFORT INN AND SUITES	1000-19401	2000001-NP000	522131		Atoka OK, 3 night hotel, K.McGregor 1 night to be
. 51.01	0,0/2024	021.00		1000 10401	2000001-141 000	022101		credited
Porter	3/6/2024	321.00) COMFORT INN AND SUITES	1000-19401	2000001-NP000	522131		Atoka OK, 3 night hotel, H.Bay 1 night to be
								credited

	Date	Amount	Payee	Fund-Class	Program	Account	Sub Description
							Atoka OK 2 night batal D Adama 1 night ta ba
Porter	3/6/2024	321.00	COMFORT INN AND SUITES	1000-19401	2000001-NP000	522131	Atoka OK, 3 night hotel, R.Adams 1 night to be credited
Porter	3/6/2024	321.00	COMFORT INN AND SUITES	1000-19401	2000001-NP000	522131	Atoka OK, 3 night hotel,K.Wyche 1 night to be credited
Porter	3/11/2024	200.00	THE ASSOCIATION OF COUNTY	1000-19401	2000001-NP000	542120	Assn of County Commissioners OK 2024 Directories
Porter	3/12/2024	107.00	COMFORT INN AND SUITES	1000-19401	2000001-NP000	522131	Atoka OK, Wyche credit 1 night
Porter	3/12/2024	107.00	COMFORT INN AND SUITES	1000-19401	2000001-NP000	522131	Atoka OK, Moore credit 1 night
Porter	3/12/2024	107.00	COMFORT INN AND SUITES	1000-19401	2000001-NP000	522131	Atoka OK, Adams credit 1 night
Porter	3/12/2024	107.00	COMFORT INN AND SUITES	1000-19401	2000001-NP000	522131	Atoka OK, Bay credit 1 night
Porter	3/12/2024	107.00	COMFORT INN AND SUITES	1000-19401	2000001-NP000	522131	Atoka OK, McGregor credit 1 night
Porter	3/12/2024	107.00	COMFORT INN AND SUITES	1000-19401	2000001-NP000	522131	Atoka OK, Pelley credit 1 night
Porter	3/14/2024	98.06	STAPLES	1000-19401	2000001-NP000	536130	Staples monitor stand, coimputer cooling stand
Porter	3/28/2024	64.91	OKLAHOMANATURALGAS	1000-19401	2000001-NP000	531360	ONG March 2024 utility service Pauls Valley shop
Porter	3/28/2024	208.44	OKLAHOMANATURALGAS	1000-19401	2000001-NP000	531360	ONG March 2024 utility service Clinton shop
Porter	3/28/2024	78.07	TPG PaulsValleyUtilities	1000-19401	2000001-NP000	531350	PVMA March 2024 utility service Pauls Valley
Porter	3/28/2024		OG&E/USPAYMENTSBILLPAY	1000-19401	2000001-NP000	531370	OG&E March 2024 Utility service Pauls Valley
Porter	3/29/2024	28.12	PSO TELPAY	1000-19401	2000001-NP000	531370	PSO March 2024 Utility service Clinton Shop
		2,652.21	Watershed Operations & Mainten	ance Rehabil	itation		
Field Services	S						
Welborn	3/4/2024	72.63	Staples Inc VT	1000-19401	3000005-NP000	536140	Staples Inc VT - Monitor Stand for Desktop
		72.63	Field Services				
Land Manage	ment						
Moseley	3/11/2024	770 30	AMZN Mktp US RN2I00A51	1000-19401	4000001-B0202	541180	Topcon laser level, 25' measure mark fiberglass
Moseley	3/8/2024		AMZN Mktp US RZ2WZ3WE1	1000-19401	4000001-NP000	541180	Aluminum tripod for topcon laser level
Moseley	3/8/2024		STAPLES	1000-19401	4000001-NP000	536140	LM office supplies - pocket folders, brochure
Moseley	3/4/2024		WARREN CAT-PARTS STORE	1000-19401	4000002-B0202	533120	windshield wiper arm replacement OCC-25
Moseley	3/6/2024		WARREN CAT	1000-19401	4000002-B0202 4000002-B0202	533120	Mulcher teeth replacement OCC-25
Moseley	3/13/2024	,	WARREN CAT	1000-19401	4000002-B0202 4000002-B0202	533120	Coupling for hydraulic hose OCC-25
NOGOLOY							Credit for coupling for hydraulic hose
Moseley	3/14/2024	00.04	WARREN CAT	1000-19401	4000002-B0202	533120	

2,404.53 Land Management

Cardholder	Date	Amount	Payee	Fund-Class	Department- Program	Account	Sub	Description
Water Quality								
								AMAZON.COM RZ6GP8DH1 - Supervisory
Baker	3/6/2024	14.49	AMAZON.COM RZ6GP8DH1	1000-40000	5000001-B0201	542120		Training book (23-2)
Baker	3/7/2024	15.00) 4TE QUALITY WATER BY CULL	1000-40000	5000001-B0201	536140		4TE QUALITY WATER BY CULL - Bristow Drinking Water (IDC)
Baker	3/8/2024	4,664.00) ST. CRISPIN'S EPISCOPAL	1000-40000	5000001-B0201	522131		ST. CRISPIN'S EPISCOPAL - WQ Retreat
Baker	3/13/2024	64.59) EUREKA WATER COMPANY	1000-40000	5000001-B0201	536140		Drinking Water for staff and guests main office
Baker	3/21/2024) 4TE QUALITY WATER BY CULL	1000-40000	5000001-B0201	536140		(IDC) Drinking Water For Bristow Office (IDC)
Baker	3/27/2024	125.00) OKLAHOMA CLEAN LAKES A	1000-40000	5000001-B0201	522150		OKLAHOMA CLEAN LAKES A - RBond Speaker Reg. (23-4)
Baker	3/27/2024	1,250.00) OKLAHOMA CLEAN LAKES A	1000-40000	5000001-B0201	522150		OKLAHOMA CLEAN LAKES A - Employee
Dantzler-Kyer	3/27/2024	1.000.00) OKLAHOMA CLEAN LAKES A	1000-40000	5000001-B0201	522150		Registration OK Clean Lakes&Watershed Assn Conf 4/10-
Grzeskiewicz	3/20/2024	2 277 0) HYPED VISUALS	1000-24500	5000001-B0201	515320		11/24 Reg for WQ staff HYPED VISUALS - video editing for TNC econ
		,						studies LOVE'S #0865 INSIDE - Purchase ICE FOR
Leckband	3/5/2024	5.58	5 LOVE'S #0865 INSIDE	1000-40000	5000001-B0201	537190		SAMPLES
Leckband	3/6/2024	3.89	ONOCO - TRIPLE T 5	1000-40000	5000001-B0201	537190		CONOCO - TRIPLE T 5 - Purchase ICE FOR SAMPLES
Leckband	3/7/2024	107.00) HOLIDAY INN EXPRESS & SU	1000-40000	5000001-B0201	522131		1 nt lodging J Leckband LODGING FOR WATER SAMPLING
Leckband	3/13/2024	4.58	3 PHILLIPS 66 - COWBOY TRAV	1000-40000	5000001-B0201	537190		PHILLIPS 66 - COWBOY TRAV - Purchase ICE FOR SAMPLES
Leckband	3/26/2024	5.5	5 LOVE'S #0486 INSIDE	1000-40000	5000001-B0201	537190		LOVE'S #0486 INSIDE - Purchase ICE FOR
Leckband	3/27/2024	5.5	5 LOVE'S #0486 INSIDE	1000-40000	5000001-B0201	537190		SAMPLES LOVE'S #0486 INSIDE - Purchase ICE FOR
								SAMPLES C.Miller-191166; 1 Night-GSA Rate; Holiday Inn-
Miller	3/4/2024	107.00) HOLIDAY INN EXPRESS & SU	1000-40000	5000001-B0201	522131		Tahlequah C.Miller-191166; 1 Night-GSA Rate; Holiday Inn-
Miller	3/4/2024	107.00) HOLIDAY INN EXPRESS	1000-40000	5000001-B0201	522131		Tulsa
Miller	3/11/2024	107.00) HOLIDAY INN EXP & SUITES	1000-40000	5000001-B0201	522131		C.Miller-191166; 1 Night-GSA Rate; Holiday Inn- Tulsa
Miller	3/13/2024	600.00) SUSTAINABLE FORESTRY INI	1000-40000	5000001-B0201	522150		Project WET Coordinator's Conference Registration Fee

Cardholder	Date	Amount	Payee	Fund-Class	Department- Program	Account	Sub	Description
Carunolder	Date	Amount	rayee	1 010-01055	riogram	Account	505	Description
Miller	3/28/2024	107.00) HOLIDAY INN EXPRESS & SU	1000-40000	5000001-B0201	522131		C.Miller 1 Night-GSA Rate; Holiday Inn- Tahlequah; ITEC Training
Nguyen	3/27/2024	107.00) HOLIDAY INN EXP & SUITES	1000-40000	5000001-B0201	522131		1nt, Woodward, GSA rate, Briant N. Harper Co. Natl Resource Day
Ramming	3/5/2024	3.69	9 PHILLIPS 66 - HUTCH118	1000-40000	5000001-B0201	537190		PHILLIPS 66 - HUTCH118 - ice for samples
Ramming	3/6/2024	1.99	9 PHILLIPS 66 - ASAP GENERA	1000-40000	5000001-B0201	537190		PHILLIPS 66 - ASAP GENERA - ice for samples
Ramming	3/7/2024	107.00) HAMPTON INN & SUITES WOOD	1000-40000	5000001-B0201	522131		1nt in woodward for Jason R and Jake S for rb sampling
Ramming	3/21/2024	942.30	ULINE SHIP SUPPLIES	1000-40000	5000001-B0201	537170		water sampling jugs for RB sampling
Ramming	3/28/2024	107.00) HOLIDAY INN EXPRESS	1000-40000	5000001-B0201	522131		1 nt in Poteau at GSA rate for Leonard M for RB sampling
Shaw	3/14/2024	107.00) HOLIDAY INN EXP & SUITES	1000-40000	5000001-B0201	522131		HOLIDAY INN Woodward - GSA Rate - 1nt K Shaw March 12th
Swanson	3/5/2024		3 CONOCO - JIFFY TRIP 140	1000-40000	5000001-B0201	537190		2 Bags of Ice For Samples
Swanson	3/12/2024		3 PHILLIPS 66 - JIFFY TRIP	1000-40000	5000001-B0201	537190		2 Bags of Ice For Samples
Swanson	3/26/2024	11.10) LOVE'S #0274 INSIDE	1000-40000	5000001-B0201	537190		4 Bags of Ice For Samples 1 Night, McAlester, GSA Rate, Jake S RB
Swanson	3/28/2024	l 107.00) HOLIDAY INN EXPRESS & SU	1000-40000	5000001-B0201	522131		Sampling
Tibbits	3/21/2024	125.46	6 HAMPTON INN & SUITES L	1000-40000	5000001-B0201	522130		JTibbits Purchased one night stay for Ogallala Summit.
Tramell	3/11/2024	77.90) SOUTH CENTRAL INDUSTRIE	1000-40000	5000001-B0201	533180		Janitorial supplies
Bond	3/11/2024	107.00) ARTESIAN HOTEL	1000-40000	5000001-B0202	522131		1 nt Sulphur GSA rate, R. Bond-Murray County CD Annual Dinner
Bond	3/22/2024	86.92	2 AMZN Mktp US RH43G56W2	1000-40000	5000001-B0202	536190		Purchase-Leather cord for Incredible Journey bracelets
Bond	3/26/2024	100.00) PAYPAL NORTHAMERIC	1000-40000	5000001-B0202	522150		Registration N. Carter; NANFA Anl Meeting; Broken Bow; June 6-9
Bond	3/26/2024	100.00) PAYPAL NORTHAMERIC	1000-40000	5000001-B0202	522150		Registration B. Nguyen; NANFA Anl Meeting; Broken Bow; June 6-9
Bond	3/26/2024	100.00) PAYPAL NORTHAMERIC	1000-40000	5000001-B0202	522150		Registration K. Shaw; NANFA Anl Meeting; Broken Bow; June 6-9
Bond	3/26/2024	100.00) PAYPAL NORTHAMERIC	1000-40000	5000001-B0202	522150		Registration C. Miller; NANFA Anl Meeting; Broken Bow; June 6-9
Bond	3/26/2024	l 100.00) PAYPAL NORTHAMERIC	1000-40000	5000001-B0202	522150		Registration R. Bond; NANFA Anl Meeting; Broken Bow: June 6-9
Bond	3/27/2024	l 107.00) LAKE MURRAY LODGE	1000-40000	5000001-B0202	522131		1 nt, GSA rate, C. Cheadle, Love CCD NRD, May 2
Grzeskiewicz	3/6/2024	613.75	5 RAINFALLSIMULATOR.COM	1000-19401	5000003-B0201	536190		RAINFALLSIMULATOR.COM - tabletop rainfall demo kit

Cardholder	Date	Amount	Payee	Fund-Class	Department- Program	Account	Sub	Description
Grzeskiewicz	3/6/2024	124.97	USU AGCLASSROOMSTORE	1000-19401	5000003-B0201	536190		USU AGCLASSROOMSTORE - Marcus soil triangle demo supplies
Grzeskiewicz	3/7/2024	141.52	2 FORESTRY SUPPLIERS INC	1000-19401	5000003-B0201	536190		FORESTRY SUPPLIERS INC - Marcus herbarium demo supplies
Grzeskiewicz	3/11/2024	58.64	IN HERBARIUM SUPPLY LLC	1000-19401	5000003-B0201	536190		IN HERBARIUM SUPPLY LLC - Marcus demo
Grzeskiewicz	3/11/2024	93.19	AMZN Mktp US RN2D76HU2	1000-19401	5000003-B0201	536190		AMZN Mktp US RN2D76HU2 - Marcus demo supplies
Grzeskiewicz	3/11/2024	58.65	AMZN Mktp US	1000-19401	5000003-B0201	536190		AMZN Mktp US - Credit for damaged order
Grzeskiewicz	3/12/2024	15.54	HOMEWOOD SUITES	1000-19401	5000003-B0201	522131		HOMEWOOD SUITES - tax refund meg OACD hotel
Grzeskiewicz	3/14/2024	58.65	5 AMZN Mktp US R60497012	1000-19401	5000003-B0201	536190		AMZN Mktp US R60497012 - Marcus demo supplies
Grzeskiewicz	3/26/2024	122.37	THE PENNINGTON INN	1000-19401	5000003-B0201	522131		THE PENNINGTON INN - Blane land & range hotel
Grzeskiewicz	3/29/2024	217.98	3 TRACTOR SUPPLY #1242	1000-19401	5000003-B0201	533220		TRACTOR SUPPLY #1242 - rainfall sim trailer battery & locks
		14,463.90) Water Quality					
Office of Geog	raphic & Te	ch Services						
Willoughby	3/4/2024	321.00	HOLIDAY INN EXPRESS & SU	1000-24500	6000001-NP000	522131	62	3 nt GSA rate 911 GIS Training Lawton Hotel Charles Brady
Willoughby	3/4/2024	321.00) HOLIDAY INN EXPRESS & SU	1000-24500	6000001-NP000	522131	62	3 nt GSA rate 911 GIS Training Lawton Hotel Shellie Willoughby
		642.00) Office of Geographic & Tech Se	rvices				
ISD Data Proc	essing							
Bitseedy	3/4/2024	153.52	2 AT&T PAYMENT	1000-19401	8800010-NP000	531130	11	AT&T PAYMENT - Monthly Agency Cell Phone Bill 02.13.24-Admin
Bitseedy	3/25/2024	502.24	VALLEY LASER	1000-19401	8800010-NP000	536150	11	VALLEY LASER - Ink Cartridge-J. Stewart and D. Uranga
Bitseedy	3/4/2024	139.96	3 AT&T PAYMENT	1000-19401	8800010-B0202	531130	14	AT&T PAYMENT - Monthly Agency Cell Phone Bill 02.13.24-OGI
Bitseedy	3/4/2024	4 744.76	AT&T PAYMENT	1000-19401	8800010-B0201	531130	21	AT&T PAYMENT - Monthly Agency Cell Phone Bill 02.13.24-CPD

Cardholder	Date	Amount	Payee	Fund-Class	Department- Program	Account	Sub	Description
Porter	3/8/2024	203.63	3 AMZN Mktp US RZ81O8W11	1000-19401	8800010-B0201	536150	21	Amazon 16,32,64 GB flashdrives 10 each, field data transfer
Bitseedy	3/4/2024	41.23	3 AT&T PAYMENT	1000-40000	8800010-B0202	531130	35	AT&T PAYMENT - Monthly Agency Cell Phone 02.13.24-DS Swine
Bitseedy	3/4/2024	532.17	7 AT&T PAYMENT	1000-19401	8800010-B0202	531130	35	AT&T PAYMENT - Monthly Agency Cell Phone Bill 02.13.24-DS
Bitseedy	3/18/2024	500.00) HOGEYE	1000-40000	8800010-B0202	531130	35	HOGEYE - DS Monthly Hog Trap Camera Payments NE 03/17/24
Welborn	3/15/2024	186.08	3 VALLEY LASER	1000-19401	8800010-B0202	536150	35	VALLEY LASER - Toner for copier-Lisa Grey ADC
Bitseedy	3/4/2024	38.52	2 AT&T PAYMENT	1000-19401	8800010-B0202	531130	41	AT&T PAYMENT - Monthly Agency Cell Phone Bill 02.13.24-LMD
Moseley	3/28/2024	335.03	3 VALLEY LASER	1000-19401	8800010-B0202	536150	41	HP printer toner cartridges (black, cyan, yellow)
Moseley	3/28/2024	335.03	3 VALLEY LASER	1000-19401	8800010-B0202	536150	41	Printer toner cartridges (black, cyan, magenta)
Baker	3/20/2024	24.99	AMAZON.COM R600596K1	1000-40000	8800010-B0201	536150	51	AMAZON.COM Replacement Mouse for MDK Work Station (23-2)
Bitseedy	3/4/2024	403.62	2 AT&T PAYMENT	1000-40000	8800010-B0201	531130	51	AT&T PAYMENT - Monthly Agency Cell Phone Bill 02.13.24-WQ
Bond	3/4/2024	15.96	6 AMZN Mktp US RN88B5190	1000-40000	8800010-B0201	536150	51	AMZN Mktp US - Purchase-Shoulder straps for field tablets
Dantzler-Kyer	3/22/2024	545.16	5 ZOOM.US 888-799-9666	1000-40000	8800010-B0201	532170	51	Zoom license upgrades & addition of 2 new licensesm 23-2
Tramell	3/11/2024	62.60) ATT BILL PAYMENT	1000-40000	8800010-B0201	531130	51	Monthly internet for Brooks Tramell at Cherokee CCD
Willoughby	3/12/2024	1,424.70) PINNACLE BUSINESS SYSTEMS	1000-19401	8800010-NP000	515360	64	PINNACLE BUSINESS SYSTEMS - ComputerEquipment OGI
Willoughby	3/26/2024	647.87	7 PINNACLE BUSINESS SYSTEMS	1000-19401	8800010-NP000	541120	64	PINNACLE BUSINESS SYSTEMS - ComputerEquipment OGI
Willoughby	3/26/2024	300.50) PINNACLE BUSINESS SYSTEMS	1000-19401	8800010-NP000	533150	64	PINNACLE BUSINESS SYSTEMS - ComputerEquipment OGI
Willoughby	3/26/2024	54.68	3 PINNACLE BUSINESS SYSTEMS	1000-19401	8800010-NP000	531110	64	PINNACLE BUSINESS SYSTEMS - ComputerEquipment OGI

7,192.25 ISD Data Processing

33,742.94 Total Purchases

OKLAHOMA CONSERVATION COMMISSION PROGRAM REVENUE SUMMARY MARCH 2024

		PERIOD	YEAR TO DATE
DIVISION		RECEIPTS	REVENUE
ADMINISTRATION	10	71,310.54	105,150.23
CONSERVATION PROGRAMS*	20	8,100.00	18,068,188.23
DISTRICTS	30	626,192.79	2,513,562.45
LAND MANAGEMENT	40	-	-
WATER QUALITY	50	294,367.11	3,278,506.04
GIS	60	-	65,972.85
IT / GIS	88	-	-
TOTAL DIVISIONS		999,970.44	24,031,379.80
APPROPRIATED FUNDS		2,377,288.00	21,395,592.00
		2,011,200.00	21,000,002.00
AGENCY TOTAL		3,377,258.44	45,426,971.80
	Relief Funds		



State of Oklahoma Allotment Budget and Available Cash As Of April 23,2024

4/23/2024 09:34:20 AM Page 1

<u>Business</u> <u>Unit</u>

64500

Available Cas	Allotment Budget	<u>Prior Yr Exp</u>	Current Yr Exp	Encumbered	Pre Encumbered	Allocations	<u>Bud Ref</u>	<u>Dept</u>	<u>Class</u>
566,525.9									91
	.69	327,918.19	.00	.00	.00	327,918.88	22	40	19102
	.00	890.41	.00	.01	.00	890.42	22	88	19102
	.00	362,769.67	355,664.09	.00	.00	718,433.76	23	40	19112
	.01	10,759.23	321,740.76	.00	.00	332,500.00	23	50	19112
	.00	.00	15,499.99	.01	.00	15,500.00	23	88	19112
	.00	.00	139,162.00	566,525.94	.00	705,687.94	24	40	19122
0.0	.70	702,337.50	832,066.84	566,525.96	-	2,100,931.00			92
	56.02	1,385,517.00	744,912.98	.00	.00	2,130,486.00	23	20	19211
2,484,426.5	56.02	1,385,517.00	744,912.98			2,130,486.00			193
	.00	858,162.99	72,935.00	.02	.00	931,098.01	23	10	19301
	.00	6,092,577.18	883,078.88	.02	.00	6,975,656.08	23	20	19301
	.00	6,108,098.88	1,046,489.11	.01	.00	7,154,588.00	23	30	19301
	.00	471,367.49	9,373.42	.03	.00	480,740.94	23	40	19301
	.00	1,128,337.82	289,561.16	.02	.00	1,417,899.00	23	50	19301
	.00	316,031.44	9,256.55	.01	.00	325,288.00	23	60	19301
	.00	126,255.37	21,141.83	.00	2.80	147,400.00	23	88	19301
	.00	.00	131,450.99	.00	.00	131,450.99	24	10	19311
	.00	.00	88,503.92	.00	.00	88,503.92	24	20	19311
	2,484,423.65	.00	25,939.41	.00	.00	2,510,363.06	24	40	19311
	2,484,423.65	15,100,831.17	2,577,730.27	.11	2.80	20,162,988.00			



State of Oklahoma Allotment Budget and Available Cash As Of April 23,2024

4/23/2024 09:34:20 AM Page 2

<u>Business</u> <u>Unit</u>	<u>Class</u>	<u>Dept</u>	Bud Ref	Allocations	Pre Encumbered	Encumbered	Current Yr Exp	<u>Prior Yr Exp</u>	Allotment Budget	Available Cash
64500	194									7,764,386.86
	19401	10	24	1,293,209.00	45,171.00	226,094.22	860,060.12	.00	161,883.66	
	19401	20	24	8,226,797.00	.00	4,052,792.10	3,968,721.42	.00	205,283.48	
	19401	30	24	9,286,644.00	.00	2,200,769.32	6,953,185.26	.00	132,689.42	
	19401	40	24	7,105,762.00	1,864,839.29	2,267,569.88	2,524,510.57	.00	448,842.26	
	19401	50	24	2,002,899.00	.00	381,802.72	1,366,645.73	.00	254,450.55	
	19401	60	24	312,593.00	.00	57,671.90	211,331.84	.00	43,589.26	
	19401	88	24	299,550.00	.00	95,165.87	124,038.20	.00	80,345.93	
	200			28,527,454.00	1,910,010.29	9,281,866.01	16,008,493.14		1,327,084.56	203,802.39
	205									86,581.05
	20500	60	22	9,370.00	.00	1,452.29	.00	2,339.16	5,578.55	
	20500	60	23	800.00	.00	300.00	.00	.00	500.00	
	20500	60	24	800.00	.00	300.00	.00	.00	500.00	
	210			10,970.00	-	2,052.29	_	2,339.16	6,578.55	7.40
	215									0.40
	220									17,615.83
	22000	50	22	15,000.00	.00	1,000.00	.00	.00	14,000.00	
	22000	50	23	15,000.00	.00	415.00	.00	2,585.00	12,000.00	
	22000	50	24	15,000.00	.00	13,000.00	.00	.00	2,000.00	
				45,000.00	-	14,415.00	-	2,585.00	28,000.00	



State of Oklahoma Allotment Budget and Available Cash As Of April 23,2024

4/23/2024 09:34:20 AM Page 3

Business <u>Unit</u>

<u>Business</u> <u>Unit</u>	<u>Class</u>	<u>Dept</u>	Bud Ref	Allocations	Pre Encumbered	Encumbered	Current Yr Exp	<u>Prior Yr Exp</u>	Allotment Budget	Available Cash
64500	245									494,934.62
	24500	10	22	2,000.00	.00	.00	.00	.00	2,000.00	
	24500	10	23	4,000.00	.00	.00	(3,507.12)	3,507.12	4,000.00	
	24500	20	22	135,237.00	.00	15,437.65	.00	26,250.25	93,549.10	
	24500	30	22	11,000.00	.00	.00	.00	10,561.96	438.04	
	24500	40	22	500.00	.00	.00	.00	447.83	52.17	
	24500	40	23	100.00	.00	32.24	.00	67.76	.00	
	24500	50	22	331,451.39	.00	(52.85)	37,711.13	135,185.20	158,607.91	
	24500	50	23	341,611.00	.00	30,199.56	122,581.24	188,704.16	126.04	
	24500	50	24	573,397.00	.00	339,570.45	127,211.04	.00	106,615.51	
	24500	60	23	153,822.00	.00	.00	(5,452.05)	41,645.50	117,628.55	
	24500	60	24	201,068.00	.00	73,220.00	119,891.72	.00	7,956.28	
	24500	88	22	48,000.00	.00	.00	.00	11,378.28	36,621.72	
	24500	88	23	38,000.00	.00	.00	202.50	21,977.25	15,820.25	
	24500	88	24	28,000.00	.00	21,118.75	6,881.25	.00	.00	
	250			1,868,186.39		479,525.80	405,519.71	439,725.31	543,415.57	6,375,711.33
	25000	20	22	40,983.00	.00	.00	.00	.00	40,983.00	
	25000	20	23	40,983.00	.00	.00	3,000.00	.00	37,983.00	
	25000	30	22	840,000.00	.00	.00	.00	776,244.34	63,755.66	
	25000	30	23	788,310.00	.00	.00	(178,863.66)	759,738.21	207,435.45	
	25000	30	24	788,310.00	.00	475,432.87	238,323.94	.00	74,553.19	
	25000	50	22	3,794,659.00	.00	805,273.59	(207,063.95)	2,886,049.54	310,399.82	



State of Oklahoma Allotment Budget and Available Cash As Of April 23,2024

4/23/2024 09:34:20 AM Page 4

Business Unit

64500

<u>Class</u>	<u>Dept</u>	Bud Ref	<u>Allocations</u>	Pre Encumbered	Encumbered	Current Yr Exp	<u>Prior Yr Exp</u>	Allotment Budget	<u>Available Cash</u>
250									6,375,711.33
25000	50	23	5,100,000.00	.00	3,037,921.25	176,998.71	1,782,760.11	102,319.93	
25000	50	24	5,136,200.00	.00	3,501,556.76	1,587,091.76	.00	47,551.48	
255			16,529,445.00		7,820,184.47	1,619,486.80	6,204,792.20	884,981.53	0.00
25500	10	22	138,000.00	.00	.00	.00	138,000.00	.00	
25500	10	23	189,660.00	.00	.00	.00	189,660.00	.00	
400			327,660.00				327,660.00		14,553,923.13
40000	10	22	147,189.20	.00	10,932.20	.00	105,733.89	30,523.11	
40000	10	23	150,015.00	.00	10,657.02	(39,852.08)	85,851.04	93,359.02	
40000	10	24	76,200.00	.00	10,071.97	37,238.08	.00	28,889.95	
40000	20	22	5,654,953.00	.00	86,000.53	.00	196,814.37	5,372,138.10	
40000	20	23	21,607,092.00	.00	421,186.91	6,593.93	137,099.19	21,042,211.97	
40000	20	24	23,951,065.00	.00	735,167.21	519,297.88	.00	22,696,599.91	
40000	30	22	2,160,523.86	.00	51,997.05	.00	1,150,940.76	957,586.05	
40000	30	23	2,339,664.00	.00	100,123.07	(188,963.85)	1,222,578.65	1,205,926.13	
40000	30	24	1,440,162.00	.00	560,673.07	634,652.02	.00	244,836.91	
40000	40	22	4,164,511.55	.00	83,450.57	.00	676,124.63	3,404,936.35	
40000	40	23	30,240.00	.00	.01	.00	.00	30,239.99	
40000	50	22	2,905,111.81	.00	197,370.78	207,163.95	2,191,742.21	308,834.87	
40000	50	23	3,055,349.00	.00	432,047.95	(95,800.69)	2,296,601.39	422,500.35	
40000	50	24	3,040,236.00	.00	1,113,057.09	1,594,664.21	.00	332,514.70	



State of Oklahoma Allotment Budget and Available Cash As Of April 23,2024

4/23/2024 09:34:20 AM Page 5

<u>Business</u> <u>Unit</u>	<u>Class</u>	<u>Dept</u>	Bud Ref	Allocations	Pre Encumbered	Encumbered	Current Yr Exp	<u>Prior Yr Exp</u>	Allotment Budget	Available Cash
64500										
01200	400									14,553,923.13
	40000	60	22	363,586.90	.00	500.00	.00	180,551.37	182,535.53	
	40000	88	22	420,895.00	.00	3,955.01	10,340.68	304,043.16	102,556.15	
	40000	88	23	355,194.00	.00	37,772.01	106,400.50	141,867.97	69,153.52	
	40000	88	24	202,854.00	.00	158,000.14	40,077.24	.00	4,776.62	
				72,064,842.32		4,012,962.59	2,831,811.87	8,689,948.63	56,530,119.23	
	415									0.52
	424									0.69
	425									14,813,539.03
	42500	20	23	24,500,000.00	.00	4,624,850.31	1,360,458.75	18,511,690.94	3,000.00	
	42500	20	24	22,988,309.00	.00	14,804,909.86	6,822,940.45	.00	1,360,458.69	
	700			47,488,309.00	-	19,429,760.17	8,183,399.20	18,511,690.94	1,363,458.69	538,938.84
	70000	30	22	450,000.00	.00	9,157.00	.00	313,630.71	127,212.29	
	70000	30	23	418,000.00	.00	2,832.27	23,039.76	366,184.56	25,943.41	
	70000	30	24	502,000.00	.00	89,091.69	380,908.31	.00	32,000.00	
	994		_	1,370,000.00		101,080.96	403,948.07	679,815.27	185,155.70	(21.31)
Business Ur	nit Totals			192,626,271.71	1,910,013.09	41,708,373.36	33,607,368.88	52,047,242.18	63,353,274.20	47,900,373.30



State of Oklahoma Allotment Budget and Available Cash As Of April 23,2024

4/23/2024 09:34:20 AM Page 6

Business

<u>Unit</u>	<u>Class</u>	<u>Dept</u> <u>B</u> ı	ud Ref <u>A</u>	Allocations	Pre Encumbered	<u>Encumbered</u>	<u>Current Yr Exp</u>	<u>Prior Yr Exp</u>	Allotment Budget	<u>Available Cash</u>
Grand Totals			192,6	526,271.71	1,910,013.09	41,708,373.36	33,607,368.88	52,047,242.18	63,353,274.20	47,900,373.30

OCC AGREEMENTS FOR CONSIDERATION

OCC ID	PARTY	NO	PURPOSE	AMENDMENT PURPOSE	BEGIN DATE	END DATE	AMOUNT TO OCC	AMOUNT FROM OCC	FUNDING SOURCE
а	Dewey County Conservation District	OCC-845	To provide funding to the district for unpaved roads project within the conservation district boundaries for County Commissioner District 3.		5/6/2024	5/6/2025		\$75,200	GR
b	Harper County Conservation District	OCC-846	To provide funding to the district for unpaved roads project within the conservation district boundaries for County Commissioner District 3.		5/6/2024	5/6/2025		\$75,200.00	GR
С	Kiamichi Conservation District	OCC-847	To provide funding to the district for unpaved roads project within the conservation district boundaries for Choctaw County Commissioner District 1.		5/6/2024	5/6/2025		\$59,353.90	GR
d	Seminole County Conservation District	OCC-848	To provide funding to the district for unpaved roads project within the conservation district boundaries for County Commissioner District 3.		5/6/2024	5/6/2025		\$75,200	GR

OCC ID	PARTY	NO	PURPOSE	AMENDMENT PURPOSE	BEGIN DATE	END DATE	AMOUNT TO OCC	AMOUNT FROM OCC	FUNDING SOURCE
e	Oklahoma County Conservation District and International Crane Foundation	OCC-849	To support a Wetlands Conservation Coordinator position with OCC. Purpose of the position is to develop programmatic capacity and deliver technical and financial assistance for voluntary wetland restoration.		6/1/2024	5/31/2025	\$30,000		Internationa l Crane Foundation
f	OK Office of Emergency Management 911 Management Authority	OCC-850	To create the call taking boundaries for each public agency certified by the 911 Management Authority based on the information certified to the OK Tax Commission.		7/1/2024	6/30/2025	\$20,000		OK 911 Mngt Authority (state)
g	OK Office of Emergency Management 911 Management Authority	OCC-851	To provide funds for the Commission to operate and maintain the NG911 State Repository.		7/1/2024	6/30/2025	\$24,000		OK 911 Mngt Authority (state)
h	Garfield County Conservation District	OCC-810	To cooperate on the General Mills Soil Health Project through support of soil health mentoring for producers, cover crop implementation and general assistance on outreach for the program.	Adding funds for cover crop seed project and extending time.	9/1/2023	6/30/2025		\$71,000	Fund 245 / GR

Recommendation for Appointment of Conservation District Director

District	First Name	Last Name	Succeeds	Term Expires	Number of Meetings	Position Number
Cleveland County	Jerry	Calvert		6/30/2026	19/21	А
Creek County	Donald	Stephens		6/30/2026	19/20	А
Grady County	Oscar	Nelson		6/30/2026	18/20	А
Kiamichi	James	Bodine		6/30/2026	19/20	А
Mayes County	Jerry	Koelsch		6/30/2026	18/19	А
North Fork of Red River	Kathy	Carter		6/30/2026	19/20	А
Osage County	David	Chambers		6/30/2026	12/21*	А
Payne County	Jake	Linneman		6/30/2026	15/22*	А
Rogers County	Lyle	Blakley		6/30/2026	19/21	А
South Caddo	Ron	Walzer		6/30/2026	17/21	А
Woods County	Deb	Kimbro		6/30/2026	18/19	А

*Did not meet 75% meeting attendance requirement



Osage County Conservation District 1000 W. Main, Ste. 102 P.O. Box 937 Pawhuska, Oklahoma 74056 918 287-3570 Ext. 3

April 9, 2024

To whom it may concern:

Osage County Conservation District Board voted to reappoint David Chambers for another term at our March 12, 2024 regular scheduled meeting. Due to personal circumstances David Chambers was unable to attend our monthly board meetings and fell below the 75% attendance. We fell that David Chambers is an important member of our Board and would like to recommend him again for reappointment.

Thank you,

March. Ka

Osage County Conservation District Board of Directors

> ~Board of Directors ~ Matthew Kane, Sarah Vap, David Chambers, Ray Henderson, Jackson Drummond

PAYNE COUNTY CONSERVATION DISTRICT 2600 S. MAIN, SUITE C STILLWATER, OK 74074 1-405-612-2723

April 11, 2024

To Whom It May Concern,

We the Payne County Conservation District Board want to express our support for Jake Linneman serving as a board member. Although Jake did not make 75% of the meeting in during his term he serves as a valuable member of our board. Jake works a full-time job with Indigo who works with farms in helping with regenerative ag and other conservation practices. He has worked with our District Manager Anita Kaufman to help build and maintain a Pollinator Plot and a experimental Cover Crop. Although Jake may not make every meeting, he goes out of his way to be involved beyond meetings. We are submitting this with our recommendation of reappointment and look forward to Jake serving on the board for many years to come.

We appreciate your assistance in this matter.

If you have any questions, please reach out to Chairman Robert Priess.

Rober

Chairman Payne County Conservation District



Dear Neighbor,

The Oklahoma Conservation Commission, Oklahoma Association of Conservation Districts, and Garfield County Conservation District are excited to announce the second annual Crossroads Conference to be held July 30, 2024, at Autry Technology Center in Enid, OK. Our vision for this event, held at the crossroads of our nation, is to bring agricultural producers together to support and teach one another at the intersection of multiple production systems, whether crop, livestock, or urban agriculture.

We're excited to build on the momentum of last year's inaugural event, but we can't do it alone. The support of partner organizations and local businesses like you is integral to the success of the Crossroads Conference. We ask that you please review the sponsorship packages below and help us we endeavor to build one of the state's premier regenerative agriculture events.

For more information or to become a sponsor, contact Calvina at <u>garfieldccd@conservation.ok.gov</u> or (580) 237-4321.

Thank you for your consideration. We hope to see you in Enid!

Sincerely,

Meg Greski

Meg Greski, Soil Health Program Coordinator Oklahoma Conservation Commission

Presenting Sponsor: \$3000

- Representative can give a presentation before a keynote session (up to 5 min)
- Premier trade show table/booth placement with 2 staff members
- 2 additional tickets to conference
- Advertising in program
- Advertising on flyer

Gold Sponsor: \$1500

- Trade show table/booth with 2 staff members
- 2 additional tickets to conference
- Advertising in program
- Advertising on flyer

Silver Sponsor: \$500

- Trade show table/booth with 2 staff members
- Advertising in program



GENERAL COUNSEL April 2024 Summary

Meetings Attended:

🏶 April 1	Commission Meeting – OKC, OK
🏶 April 3	Scraper Hollow Meeting – TEAMS
🏶 April 12	Scraper Hollow Landowner (Riddle) Meeting – TEAMS
🏶 April 16	Employee Handbook Update & Revision Meeting – TEAMS
🏶 April 17	NRCS/OCC PDM Meeting – Stillwater, OK
🏶 April 17	Mandatory Workplace Harassment Training – OKC, OK
🏶 April 18	WEAVER Meeting – TEAMS
🏶 April 22	Boiling Springs Site 1 Meeting - TEAMS
🏶 April 23	Sallisaw 33 Update – TEAMS
🏶 April 23	Completed Mandatory Security Awareness Training – Online Course
🏶 April 25	Employee Handbook Update & Revision Meeting – TEAMS

Conservation District Issues:

Responded to issues and questions for or on behalf of the following conservation districts:

Adair CCD, Comanche CCD, Creek CCD, East Canadian CD, Garvin CCD, Grady CCD, Kingfisher, Latimer CCD, Little River CD, Love CCD, McClain CCD, Noble County CD, Sequoyah CCD, and Wagoner County CD

Responded to questions or issues by conservation districts regarding the following topics:

Responded to: a question regarding: FMLA, employee's ability to run for public office, boring requirements under Numu Creek channel easement and improvements, finalized draft Bloodborne Pathogens Exposure Control Plan, Hazard Communication Plan, & Chemical Inventory List in response to OK Dept. Labor inspection violation report, finalized an Assumption of the Risks and Released of Liability Agreement for the Board, followed up on NextEra project near dams, drafted an easement, work on responding to questions regarding mitigation agreement for landowner and district, responded to a question on a wind energy project, assisted on 2 call Okie tickets with district, advanced issue on Sallisaw Site 33, and assisted with inspection by state PEOSH compliance officer, looked at executive session for EQIP contracts, directors seeking elected office, directors ability to receive per diem, confidentiality regarding resumes of students for scholarships

Rehabilitation and Repair Projects:

- Sallisaw Creek Site 33 OWRB has filed the State's Report on Settlement and requested the appeal case continue. Since that time Taylor's wanted to make a counter proposal but we have not received anything in writing. Taylor's Response brief is due to the appeals court in mid-May.
- Lower Bayou Site 12 We are currently engaged in the development of the permanent ingress/egress road, a critical component that necessitates collaboration with both the landowner and the gas company for the acquisition of a lease road right-of-way. The district is actively pursuing the necessary easements to facilitate this process. One landowner is refusing to grant an easement. The main landowner had several questions that have been addressed in writing. The temporary ingress/egress road may need to be amended due to the landowner's passing and the estate is in probate.
- Boiling Springs Site 1 The District has all the easements needed for the rehabilitation. Looking for other land rights issues that will need to be addressed: trailer in the staging area, utility lines, etc.
- Scraper Hollow Site 2 Call with landowner with the barn to discuss the easement and the rehabilitation project. NRCS needs to schedule and finish the field studies to complete planning.
- Caston Mountain Sites 1 & 2 Real Property Work Maps are being shared to review land rights issues.
- Upper Black Bear Site 62 The 404 Permit comment period started and questions have been coming in from a variety of landowners regarding the design. The next step should be the receipt of all public comments from the Army Corp. of Engineers for responses.

Other Flood Control Issues:

- Cottonwood Creek Site 33 Prepared an Assumption of the Risk and Release of Liability Agreement by and between the district and possible new landowner to build a home in a portion of the flood pool area. The house will have to be built above the current top of dam elevation by about 1.5 feet. The Agreement was approved in the District's April Board meeting.
- Fourche Maline Creek Site 1 We've engaged in discussions with the District concerning the landowner's lack of response to the letter sent from the District.

Furthermore, the landowner has proceeded to put the property up for sale, prompting our proactive response. We've initiated communication with the Assistant District Attorney to address several key aspects: Firstly, to pursue follow-up actions regarding the damage caused by the landowner, and secondly, to deliberate on the implications of the property sale and if a lien should be placed on the property. In addition, we're actively seeking clear guidance on the necessary steps to rectify the damage incurred and obtaining an estimate of the potential costs associated with the needed repairs.

Criner Creek Sites 2 & 5 – We are in the process of following up with the District to ascertain their preferred course of action regarding the violation of its easement. Once the District confirms its intended actions for the property, we will proceed to determine the subsequent steps. Additionally, it's worth noting that the Oklahoma Water Resources Board (OWRB) is also taking measures in response to the new dam constructed by the landowner within the flood pool of Criner Site 5.

Rush Creek Site 31 – A developer is currently expressing interest in purchasing the land surrounding the site. Initial discussions have commenced regarding potential restrictions on specific proposed lots around the site. These discussions are essential for ensuring that any development plans align with the site's requirements and considerations, promoting responsible land use, and minimizing potential impacts on the area.

Washington Creek Site 2 – Determined that the district failed to retain an easement on property they owned and sold around this site. I shared this information with the district and prepared an easement for the property. The District is working to acquire the required easements.

General Commission Issues:

- Finalized paperwork for the Tar Creek Trustee Council project.
- Finalizing next steps on the surplusing of equipment from the Stamper Project
- Looking at a bloodborne pathogens exposure control plan and hazard communications plan for the Commission employee handbook
- Prepared a summary for Sec. Arthur regarding the Howerton Lead & Zinc Mine Restoration Project
- Researched issues regarding call Okie tickets
- Reviewed draft agreements by OACD to districts
- Drafted a Grants Application Process for the Commission and seeking comments from Division Directors and Leadership
- Finalized VET Report

- Worked on Presentations to Title Attorneys and Title Insurance employees regarding flood control structures and the problems we are running into when the lands around sites are sold
- Prepared and sent out Completion Certificates to employees that completed the Workplace Harassment Training
- Drafting the Programmatic Agreement with SHPO
 - Started the process of gathering the information that will be needed to communicate with the 39 tribes
 - Shared all drafts with NRCS for review
 - Seeking next steps from NRCS
- Worked on updating the Employee Handbook
 - Completed initial reviews of all the policies
 - Have completed the initial reviews of all Sections of the Handbook with corresponding forms
 - Looking at adding safety plans
 - Started working on the clean drafts and links
 - Seeking input from principal staff regarding important agency roles contact list
- Scheduling for meetings: 3
- Reviewed Contracts and Agreements: 4
- Drafted new agreement or easements: 4
- Research Projects: 4
- Document Reviews: 2
- Draft Letters: 1
- Legislation Reviews: 5
- Conservancy District Issues: 3
- Open Record: 1
- Updated Form: 1

OCC FINANCE TEAM ACT VITY REPORT – MARCH-APRIL 2024

Jeannie Parsley, Financial Manager/Comptroller III

- Monthly Financial Statements reporting for Commission Meeting
- Monthly reporting to OMES: Reconciliation of Clearing Accounts (2)
- PCard Administration with review of all transactions, build voucher and reports, OMES audits
- Daily Purchasing, General Ledger, and Query activity in PeopleSoft Financial
- Created Purchase Orders and Change Orders as required
- Meetings: Principal Staff, Commission, Workday, daily meetings with Finance Team
- Attended OMES Central Purchasing CPO CP Office Hours in-person training
- Completed SEAT Security Education Awareness Training for cybersecurity risk
- FY23 Budget Revision #6 / FY24 Budget Revision #3
- Initial Preparation for FY256 Budget Submission
- FY24 Budget to Actual Report
- Transfer funds from OST to the agency
- Oversight of Purchase Orders and Authority Order management
- Oversight of Claims/Voucher Processing
- Oversight of Fleet Management

Donnell Carter, Accountant II

- Over 275 claims were reviewed, processed, and generated claims jackets (Form 15-A)
- Prepared daily voucher batch slip (Form 25-B) for submittal to OMES
- Scanned daily batch of processed claims and supporting documentation for digital archive
- Processed incoming checks and prepared the agency's Deposit Detail Report; scanned incoming checks for upload to OCC remote deposit account
- Attended monthly Commission meeting
- Attended OACD Annual Meeting

Patricia Foy-Binkley, CPO, Administrative Programs Officer

- Purchasing Projects: WQ Macroinvertebrate ID; Gilbreath Cooper Mine Restoration; Wetlands Website
- Assisted divisions with purchasing and fleet-related questions or concerns
- Dispatched and filed RFAs, AWNs, POs, and COs to Purchasing Folder on shared drive
- March Monthly Fleet Report prepared and submitted to DMES FMD
- Incidents reported to OMES Risk Management for accident involving vehicle 645-092
- Surplus Vehicle activity: Vehicles 645-034, -041, and -061 sold at Surplus auction
- OCC Fleet Management Policy reviewed and updated, submitted to OCC Legal
- OMES-FMD AVL implementation Project, coordinated device installation on 46 of 54 OCC vehicles
- Assisted with Pike Pass account update of vehicle asset information
- Scanning, filing, organizing purchasing and fleet related documents as time permits
- Mansfield Fuels/Comdata March invoice tasked and approved for payment
- Monitored Comdata usage and assisted Divisions with spending limits, declines, PINs, etc.
- Completed OMES SEAT Cybersecurity Training 2024 and Workplace Sexual Harassment Training
- Completed and submitted four weekly activity reports and status updates
- Completed CPO Webinars: Ironclad Contract Platform and Order of Precedence State Use Vs OCI

OKLAHOMA CONSERVATION COMMISSION WATER QUALITY DIVISION APR MONTHLY SUMMARY

Shanon Phillips, Director April 24, 2024

Illinois River Riparian Easement Report

Water Quality Division, Oklahoma Conservation Commission

Report for Brooks Tramell

Purpose and Scope of Program

 Long-term lease agreements restrict the use of riparian corridors along streams in the Illinois River Watershed. This program was intended to supplement the Conservation Reserve Enhancement Program (CREP) by covering gaps in riparian areas not covered by the rigid qualifications in CREP and therefore allowing landowners the opportunity to enroll contiguous reaches to effectively manage property by whole corridor riparian exclusion.

Routine Programmatic Responsibilities

• <u>Programmatic administration and tracking:</u> Enrolled contracts and properties are reviewed, and participants paid annually if meeting contract requirements. District and NRCS staff in the Adair, Cherokee, and Delaware County Conservation Districts are integral to this program and help complete most activities.

Annual Status:

- Currently, twenty-one (20) contracts/properties have been reviewed and annual payments made, totaling 1,093 acres of exclusion, with a total payout of \$66,601.50.
- Adair County accounts for most of the contracts, with seventeen (17) participants, covering 801.5 acres, with a payout of \$48,090.
- Cherokee County has two (2) current contracts, covering 242.5 acres, both of which have been reviewed and payments made totaling \$15,277.50.
- Delaware County has one (1) remaining contract of 49 acres, which has been reviewed with a payment made of \$3,234.00.

Blue Thumb April 2024 Report

Blue Thumb Water Quality Education Program Water Quality Division, Oklahoma Conservation Commission Report for Cheryl Cheadle, Candice Miller, Kim Shaw, Briant Nguyen, Rebecca Bond

Compiled activity for March: +325

We reached at least 325 people through education and outreach events in March.

Ongoing Activities: Bug pickings and indoor QA

April Activities:

Blue Thumb Trainings:

See Work in Priority Watersheds section.

Other Education and Outreach Activities:

- 4/2: Welcome to Blue Thumb webinar (19 attendees)
- 4/8: Education day with Bishop Kelly students at Mill Creek in Tulsa (40 students and 2 adults)
- 4/12-13: SpringFEST at Tulsa Garden Center (32 children and 97 adults)
- 4/15: Introduction to Blue Thumb talk with Classen High School Earth Club (8 students and 1 adult)
- 4/19-20: Earth Day Festival at Chandler Park in Tulsa
- 4/20: Earth Kind Workshop at Will Rogers Gardens in Oklahoma City (15 attendees visited exhibit)
- 4/20: Midwest City Earth Day Festival (50 people)
- 4/23: Dewey County Outdoor Classroom

(See *Presentations Given by Staff or Volunteers* and *Work in Priority Watersheds* for additional educational activities)

Presentations Given by Staff or Volunteers:

Staff did not present in April.

Groundwater Screening Events:

There were no groundwater screening events in April.

Meetings and Calls Attended by Staff

- 4/2: Friends of Blue Thumb meeting
- 4/2: Blue Thumb staff meeting
- 4/2: Project WET I & T meeting
- 4/3: Meeting with Kerr Center for Sustainable Agriculture
- 4/15: Meeting with Chickasaw Nation about site selection
- 4/16: Blue Thumb staff meeting
- 4/16: Planning meeting for Riverology
- 4/17: OCLWA Executive Committee meeting
- 4/18: Project WILD monthly meeting
- 4/18: Crow Creek Community/Tulsa Watershed Alliance meeting
- 4/22: Wetland meeting with the Kickapoo Tribe
- 4/25: Collaboration meeting with Herman and Kate Kaiser YMCA

Conferences Attended by Staff:

Staff attended the OCLWA Conference in Stillwater April 10-11.

Trainings Attended by Staff:

- 4/17: Workplace harassment training
- 4/24: COSWA training event

Work in Priority Watersheds:

Crow Creek Watershed

4/5: EnviroScape presentation at The Gathering Place (30 attendees)

Stillwater Creek Watershed

4/6: Native American Student National Science Fair at OSU (30 attendees)
4/9: Stormwater training for City of Stillwater employees (12 attendees)
4/10-11: Exhibit table at OCLWA Conference (24 attendees visited table)

Grand Lake Watershed

4/20: Cherokee Nation Watercress Festival in Rose

Bishop Creek

4/21: Norman Earth Day Festival (115 people visited exhibit)

Watershed Plan Development:

Staff did not work on watershed based plan development in April.

Activities Scheduled for May:

- 5/1: Jenks career presentation
- 5/2: RSU student data project presentations via Zoom
- 5/2: VM Workgroup Webinar Subcommittee meeting
- 5/4: Teaching Climate Science Workshop in Norman
- 5/4: Do You Know Crow? events at the Philbrook and the Tulsa Garden Center
- 5/7: Blue Thumb staff meeting
- 5/7: Project WET I & T meeting
- 5/8: Jenks career presentation
- 5/9: Project WILD monthly meeting
- 5/13-17: Project WET Conference in San Antonio
- 5/13-15: Aquatic Connectivity Team meeting
- 5/14: Meeting with EPSCoR
- 5/15: OCLWA Board meeting
- 5/15: Crow Creek Community/Tulsa Watershed Alliance meeting
- 5/16: Wine in the Watershed event, LTWA
- 5/16: Stormwater Training for City of Purcell employees
- 5/20: Haskell County CD 4-H experience
- 5/20: Blue Thumb staff meeting
- 5/20: VM Workgroup meeting
- 5/22: Introduction to Fish Collections training for tribes
- 5/25: Explore a Shore event at Martin Nature Park
- 5/29: Full staff meeting

5/30: RSVP event at Southern Oaks Library

5/31: Fishing derby with the Eastern Shawnee Tribe

COSWA: Central Oklahoma Stormwater Alliance CD: Conservation District EPSCoR; Established Program to Stimulate Competitive Research I & T: Information and Technology LTWA: Lake Thunderbird Watershed Alliance OCLWA: Oklahoma Clean Lakes and Watersheds Association OSU: Oklahoma State University RSVP: Retired Seniors Volunteer Program RSU: Rogers State University VM: Volunteer Monitoring WET: Water Education Today

Management Staff

Meetings and Calls Attended by Staff:

4/1: Apr 2024 Commission Meeting
4/2: NRCS/OCC/OACD Climate Smart Planning Meeting
4/3: OCLWA Meeting
4/4: IRWP Public Input Meeting – Conservation on Based River Master Plan
4/16: Piestar/OACD: Narrative Data Collection
4/17: UWA Meeting
4/18: Weaver Meeting – Contracts Management
4/24: Terry Peach Monitoring Meeting
4/24: Implementation Meeting
4/25: Weaver Meeting – Contracts Process

Presentations Given by Staff:

4/25: Presentation at Oklahoma State University to ENVR 5123 Students

Trainings Attended by Staff:

4/2: First Aid/CPR Training

Conferences Attended by Staff:

4/10-11: Oklahoma Clean Lakes & Watersheds Association Meeting

Other Activities:

- Prepared & submitted federal draw requests for Oct 2023 Dec 2023
- Paid contract invoices
- Performed many administrative tasks
- Worked on numerous IT related issues
- Responded to numerous internal and external information requests throughout the month

Monitoring

• Continued routine water quality monitoring for the Rotating Basin Project 2.5 (RBP 2.5) (Upper North Canadian, Upper Arkansas and Cimarron River Basins) cycle

April 8-10 Staff sampled 26 sites in RB 2.5 Basins April 15-17 Staff sampled 31 sites in RB 2.5 Basins

• Continued routine water quality monitoring for the Rotating Basin Project 3.5 (RBP 3.5) (Lower Arkansas, Lower North Canadian and Lower South Canadian Basins) cycle

April 22-24 Staff sampled 40 sites in the RB 3.5 Basins

- Staff initiated recon on the final RB 4.5 sites.
- April 8 staff participated in the Oklahoma Aquatic Connectivity Team Kickoff meeting planning call.
- April 10-11 staff attended and presented at the annual Oklahoma Clean Lakes and Watersheds Conference.
- April 15 staff attended a planning meeting with the Chickasaw Nation.
- April 29 May 2 staff held their annual fish ID and biological collection training and calibration exercises.

Technical Program Report

Technical Program

Water Quality Division, Oklahoma Conservation Commission Report for Karla Spinner, Sarah Gilmer, Joseph Dyer, Brooks Tramell and Dan Dvorett

Meetings and Calls Attended by Staff

- 3/5: Technical Programs monthly staff meeting
- 3/12: Blackwater Streams Meeting with Tetratech and EPA
- 3/27: Unified Watershed Assessment Workgroup meeting
- 3/28: ODAFF Lab quarterly coordination meeting

Presentations Given by Staff

• No presentations given in March

Trainings and Conferences Attended by Staff

• 3/6-3/7: Water Quality Division Staff Retreat

Quality Assurance Accomplishments

Data Requests:

• Responded to 1 request for water quality data

Data Quality Assurance/Quality Control (QA/QC)

- Completed Quality Control (QC) checks on approximately 6 data collections
- Entered approximately 55 data collections into the water quality database

Other QA/QC duties

- Completed data pathway from QA database into WQ database
- Quarterly Meter Calibration completed on 3/27
- Began signoff process for Blue Thumb staff to complete digital data collection

Data Dashboard Usage

• The stream data web application logged approximately 20 hours of active use

Analytical and Reporting Accomplishments

- OCC Water Quality Division Annual Report was submitted to USEPA
- Continued drafting an internal protocol document to provide guidance on data processing, storage and analysis.
- Completed clustering analysis of monitoring sites to facilitate more accurate reference conditions for biological assessment. Drafted a manuscript
- Completed species distribution models for fish, and compiled analysis in R-shiny application for feedback and refinement from monitoring staff.
- Continued analysis to develop an update to the Unified Watershed Assessment. Completed a draft a list of highest priority watersheds for conservation.

Technical Program Report

Technical Program

Water Quality Division, Oklahoma Conservation Commission Report for Karla Spinner, Sarah Gilmer, Joseph Dyer, Brooks Tramell and Dan Dvorett

Meetings and Calls Attended by Staff

- 4/4: Technical Programs Monthly Staff Meeting
- 4/8: Oklahoma Aquatic Connectivity Kick-off planning meeting
- 4/15: Chickasaw Nation DASEES Water Sampling Coordination Meeting
- 4/17: Unified Watershed Assessment Workgroup meeting
- 4/18: Implementation Tracking Workgroup Meeting
- 4/24: Implementation Tracking Workgroup Meeting

Presentations Given by Staff

- 4/10: A Recipe for Documenting Range Extensions and Rare and Cryptic Fish by Nathan Carter at Oklahoma Clean Lakes and Watershed Association (OCLWA) Meeting
- 4/10: Simplifying Oklahoma's 12 Ecoregions for Water-Quality Monitoring by Joseph Dyer at OCLWA Meeting

Trainings and Conferences Attended by Staff

- 4/10-4/11: Oklahoma Clean Lakes and Watershed Association Meeting
- 4/17: Workplace Harassment Training
- 4/29-5/2: Fish School

Quality Assurance Accomplishments

Data Requests:

• Responded to 1 request for water quality data

Data Quality Assurance/Quality Control (QA/QC)

- Completed Quality Control (QC) checks on approximately 12 data collections
- Entered approximately 35 data collections into the water quality database

Other QA/QC duties

- Prepared Rotating Basin, Basin 1.5 data for analysis for the 2024 Rotating Basin Report
- Continued signoff process for Blue Thumb staff to complete digital data collection
- Completed taxonomic QA of Basin 3.5 fish collections

Wetlands Report

Wetlands Program

Water Quality Division, Oklahoma Conservation Commission

Report for Brooks Tramell, Sarah Gilmer, Jeff Tibbits and Dan Dvorett

Routine Programmatic Responsibilities

- <u>Wetland Determinations:</u> Review potential impacts to wetlands and aquatic resources from publicly funded projects
- <u>Mitigation Plan Review:</u> Review documents for *In-Lieu-Fee* and Mitigation Banks as a member of the Oklahoma Interagency Review Team (IRT)
- <u>Respond to Citizen Requests:</u> Deliver wetland information to the public, primarily in response to requests through the Wetland Registry hosted on the Wetlands Program Website
- <u>Wetland Conservation</u>: OCC launched an effort to deliver wetland conservation practices at the end of 2023. This effort is a collaboration with the Nature Conservancy (TNC), International Crane Foundation (ICF) and the Playa Lakes Joint Venture (PLJV). The collaborative workgroup is called the Partnership for Oklahoma Wetland Restoration (POWER). Conservation practices will depend on availability of funding from active grants.

Active Grant Projects:

 <u>Floodplain Mapping Project</u>: This project is funded by a US Environmental Protection Agency (USEPA) 104(b)(3) Wetland Program Development Grant (WPDG) to update National Wetlands Inventory (NWI) maps along the Arkansas River between Keystone and the Salt Plains, as well as the Canadian River between Eufaula and Canton.

- Oklahoma Rapid Assessment Method (OKRAM) Integration: This project is funded by a WPDG to refine development of OKRAM, a condition based assessment tool for wetlands. Project highlights include (1) collection of an additional 30 OKRAM assessments at wetland types under-represented in our dataset, (2) compilation of 300+ OKRAM assessments into a database and publicly available web application, and (3) analysis of dataset to refine method.
- <u>Restorable Wetlands Identification Protocol (RWIP):</u> This project is funded by a WPDG to continue to develop and refine a desktop screening tool that can be used to identify wetland restoration opportunities. Project highlights include (1) remapping of restorable polygons using higher resolution datasets in 30 watersheds, (2) attributing restorable polygons with restoration feasibility resulting from hydrologic modification in 30 watersheds, and (3) data sharing through a web application.
- <u>OKRAM Guidebook:</u> This project is funded by a WPDG to develop guidance materials for OKRAM, to help promote usage of the method. Project highlights include (1) a detailed OKRAM guidebook, (2) digital training materials and an in-person training delivered in 2024, and (3) coordination with the United States Army Corps of Engineers (USACE) to help promote usage of OKRAM in CWA programs.
- <u>National Wetlands Condition Assessment (NWCA) Intensification:</u> NWCA is a component of the National Aquatic Resource Survey (NARS) conducted every 5 years. OCC is the lead contractor for data collection in Oklahoma. NWCA is funded by Clean Water Act 106 money. The most recent NWCA was completed in 2021, with a state intensification to enhance sample size to 50 wetlands in 2022. OCC will analyze data and summarize findings on the condition of Oklahoma wetlands in a report in 2023.

Meetings and Calls Attended by Staff

- 3/5: OCC Wetlands Program Staff Meeting
- 3/18: Cimarron County Conservation District Meeting

Presentations Given by Staff

• 3/26: Presentation at OSU in the "Wetland Ecology" class

Trainings and Conferences Attended by Staff

- 3/6-3/7: OCC Water Quality Staff Retreat
- 3/18-19: Ogallala Aquifer Summit
- 3/20: Building Safety Training

Accomplishments by Project

Wetland Determinations:

• No wetland determinations completed

Mitigation Plan Review

• No mitigation plans reviewed

Citizen Requests for Wetland Information

• Responded to 3 requests for information about wetlands and streams submitted through the Wetlands Program Website, e-mail and phone

Wetland Conservation

• Completed 4 landowner visits/consultations for NAWCA and Wetland Restoration

Floodplain Mapping

• Continued QA review of the Canadian River study area

OKRAM Integration

• Continued updating OKRAM metrics from old assessments completed between 2014 and 2019 to match subsequent updates to the protocol.

RWIP Refinement

- Completed RWIP application in the Lower North Canadian, continued protocol application in Black Bear- Red Rock watershed, and began application in the Polecat-Snake watershed
- Began development of a protocol to identify candidate stream restoration locations

OKRAM Guidebook

• No work done on this project in March

National Wetlands Condition Assessment

• Completed project Final Report and submitted to USEPA for review

New Grant Applications

- Drafted National Fish and Wildlife Foundation America the Beautiful Grant
- Drafted a Weeden Grant in coordination with International Crane Foundation
- Coordinated with Indian National Council of Governments on Climate Pollution Reduction Grant

Wetlands Report

Wetlands Program

Water Quality Division, Oklahoma Conservation Commission

Report for Brooks Tramell, Sarah Gilmer, Jeff Tibbits and Dan Dvorett

Routine Programmatic Responsibilities

- <u>Wetland Determinations</u>: Review potential impacts to wetlands and aquatic resources from publicly funded projects
- <u>Mitigation Plan Review</u>: Review documents for *In-Lieu-Fee* and Mitigation Banks as a member of the Oklahoma Interagency Review Team (IRT)
- <u>Respond to Citizen Requests:</u> Deliver wetland information to the public, primarily in response to requests through the Wetland Registry hosted on the Wetlands Program Website
- <u>Wetland Conservation</u>: OCC launched an effort to deliver wetland conservation practices at the end of 2023. This effort is a collaboration with the Nature Conservancy (TNC), International Crane Foundation (ICF) and the Playa Lakes Joint Venture (PLJV). The collaborative workgroup is called the Partnership for Oklahoma Wetland Restoration (POWER). Conservation practices will depend on availability of funding from active grants.

Active Grant Projects:

- <u>Floodplain Mapping Project</u>: This project is funded by a US Environmental Protection Agency (USEPA) 104(b)(3) Wetland Program Development Grant (WPDG) to update National Wetlands Inventory (NWI) maps along the Arkansas River between Keystone and the Salt Plains, as well as the Canadian River between Eufaula and Canton.
- <u>Oklahoma Rapid Assessment Method (OKRAM) Integration</u>: This project is funded by a WPDG to refine development of OKRAM, a condition based assessment tool for wetlands.

Project highlights include (1) collection of an additional 30 OKRAM assessments at wetland types under-represented in our dataset, (2) compilation of 300+ OKRAM assessments into a database and publicly available web application, and (3) analysis of dataset to refine method.

- <u>Restorable Wetlands Identification Protocol (RWIP):</u> This project is funded by a WPDG to continue to develop and refine a desktop screening tool that can be used to identify wetland restoration opportunities. Project highlights include (1) remapping of restorable polygons using higher resolution datasets in 30 watersheds, (2) attributing restorable polygons with restoration feasibility resulting from hydrologic modification in 30 watersheds, and (3) data sharing through a web application.
- <u>OKRAM Guidebook:</u> This project is funded by a WPDG to develop guidance materials for OKRAM, to help promote usage of the method. Project highlights include (1) a detailed OKRAM guidebook, (2) digital training materials and an in-person training delivered in 2024, and (3) coordination with the United States Army Corps of Engineers (USACE) to help promote usage of OKRAM in CWA programs.
- <u>National Wetlands Condition Assessment (NWCA) Intensification:</u> NWCA is a component of the National Aquatic Resource Survey (NARS) conducted every 5 years. OCC is the lead contractor for data collection in Oklahoma. NWCA is funded by Clean Water Act 106 money. The most recent NWCA was completed in 2021, with a state intensification to enhance sample size to 50 wetlands in 2022. OCC will analyze data and summarize findings on the condition of Oklahoma wetlands in a report in 2023.

Meetings and Calls Attended by Staff

- 4/8: OKRAM Guidebook training planning meeting with OSU
- 4/9: Meeting with Commissioners of the Land Office regarding restoration on School Lands
- 4/16: OCC Internal Wetlands Technical Delivery Meeting
- 4/16: Meeting with NAWCA staff
- 4/22 Meeting with Kickapoo Nation about Cattail Wetland Restoration
- 4/25: Wetlands Website Discovery Session with Koch Communications
- 4/26: Met with OACD to discuss grant opportunities

Presentations Given by Staff

• No Presentations given in April

Trainings and Conferences Attended by Staff

- 4/10-4/11: Oklahoma Clean Lakes and Watershed Association Meeting
- 4/26: Lake Francis Wetland Education Visitor Center- Design Workshop in Siloam Springs

Accomplishments by Project

Wetland Determinations:

• Completed 15 wetland determinations

Mitigation Plan Review

• No mitigation plans reviewed

Citizen Requests for Wetland Information

 Responded to 4 requests for information about wetlands and streams submitted through the Wetlands Program Website, e-mail and phone

Wetland Conservation

- Drafted a cooperative agreement between OCC, OCCD, and International Crane Foundation that provides \$30,000 in support of OCC Wetland Conservation Program
- Awarded \$410,000 in funding for native grassland restoration following Eastern Red Cedar Removal in riparian areas.

Floodplain Mapping

- Completed QA review of the Canadian River study area
- Both Arkansas and Canadian River maps are ready for submission

OKRAM Integration

- Completed updating OKRAM metrics from old assessments completed between 2014 and 2019 to match subsequent updates to the protocol.
- Created a master plant list from all completed wetland assessment projects to build a plant trait database

RWIP Refinement

- Completed RWIP application in Black Bear- Red Rock watershed, continued application in the Polecat-Snake watershed, began application in the Illinois and Lower Cimmaron- Eagle Chief Watersheds
- Began planning R Shiny app for sharing RWIP data

OKRAM Guidebook

- Secured meeting facilities and began compiling attendee list for September 2024 training
- Drafted agenda for September 2024 training

National Wetlands Condition Assessment

• Completed project Final Report and submitted to USEPA for review

New Grant Applications

- Submitted two National Fish and Wildlife Foundation America the Beautiful Grant, one with OCC as a partner, and a second with OCC as the grantee
- Submitted a Weeden Grant in coordination with International Crane Foundation

Data Dashboard Usage

• The stream data web application logged approximately 20 hours of active use

Analytical and Reporting Accomplishments

- Completed and submitted a Quality Assurance Project Plan for Rotating Basin 4.5 to USEPA
- Coordinated the development of a monitoring plan for the Terry Peach Cedar Project
- Designed a land-use survey protocol for concurrent use with Rotating Basin stream monitoring to allow for enhanced ability to identify sources of non-point source pollution impairments.
- Continued drafting an internal protocol document to provide guidance on data processing, storage and analysis.
- Revised manuscript documenting the clustering analysis of monitoring sites to facilitate more accurate reference conditions for biological assessment.
- Continued analysis to develop an update to the Unified Watershed Assessment. Completed a draft a list of highest priority watersheds for protection.



Blue Thumb in Pictures APRIL 2024



Blue Thumb and Soil Health at work in Moore and Stillwater

Rebecca Bond, Briant Nguyen, and Cheryl Cheadle of Blue Thumb and Marcus Long of the Soil Health Team provided a three hour training for the City of Moore (March 13) on how municipalities can protect streams flowing through their communities. 1) Rebecca's presentation was a local look at Little River as it flows through Moore, and is also her and Briant's monitoring site. At one point there was a large hole carved in the eroding bank, just large enough for Rebecca. 2) Briant talked about pollutants and impervious surfaces with the EnviroScape; and 3) Marcus provided an up-close look at infiltration and runoff with the tabletop rainfall simulator. *Could such a training be useful in your community*?

Photographs 4 & 5 again show Briant and Marcus, this time at work with the City of Stillwater on April 9.



















Oklahoma's Intertribal Environmental Council

(ITEC) invited Blue Thumb to Tahlequah to provide a day of introductory stream ecology information for tribal staff members around the state. The workshop was indoors and outdoors and included Blue Thumb staff and Rotating Basin water quality specialists. The day included presentations on nonpoint source pollution, healthy soil, fish and bug collection techniques, fish identification, and habitat assessment.



Oklahoma Clean Lakes and Watersheds

Every year Blue Thumb has an exhibit (and usually offers a presentation) at the famous Oklahoma Clean Lakes and Watersheds Association annual conference. This year Blue Thumb highlighted volunteer education efforts but also brought along the "healthy soil infiltration model" which was quite a hit. The model uses real pieces of the earth and allows visitors to experience how healthy soil pulls in precipitation which is a lesson not that often available to urbanites.

Blue Thumb's Rebecca Bond serves on the OCLWA board and was a session moderator. Both Shanon Phillips and Greg Kloxin provided presentations, as did Nathan Carter, a water quality specialist.



SpringFest at the Tulsa Garden Center

provided a great opportunity to encourage protecting Crow Creek. Blue Thumb staff, partners, and volunteers came together to engage with both children and adults at the fancy and fun spring garden market. Both photos directly above are from SpringFest, April 12 & 13.



Bug-picking and Quality Assurance Sessions


Pictured are volunteers from Oklahoma County performing the bug-picking for bug collections made on their streams this winter. The bug-picking sessions are held in conjunction with quality assurance checks—opportunities for volunteers to run chemical monitoring tests against a "known standard"."

Sister Initiative to Yard by Yard

The "Grounds by Grounds" aspect of the Yard by Yard Community Resiliency Project is available to businesses, churches, schools, and parks.

Signs appropriate for these specific properties and the checklists/guidance information are available. For more information go to:

okconservation.org/groundsbygrounds





OCC adds Project WILD to Workshop Curriculum

The Commission's Water Quality Division is home to Project WET (water education today) that is offered statewide through the Blue Thumb Project. Now Project WILD is a part of the educational offerings through Blue Thumb!

Stay tuned for more information about workshops that include certification in Project WILD. For more information contact Blue Thumb staff member Candice Miller, who serves as the state coordinator for both Project WET and Project WILD.

Blue Thumb Training for New Volunteers!

Tishomingo, June 1 & 2, 2024


Join the Blue Thumb crew for two days of learning about nonpoint source pollution, watersheds, stream ecology, and running the tests that are the foundation for the volunteer efforts on their streams.

www.bluethumbok.com

kim.shaw@conservation,ok.gov









Keeping track of all the events that take place

from mid-March through mid-May isn't easy, but the Blue Thumb staff and volunteers make a great effort! The photographs on this page represent some of the many places and different groups of people who we have worked with so far this spring. From earth day events to plant sales and to tree plantings and creek visits, spring is a great time to participate in outdoor learning.

OKLAHOMA CONSERVATION COMMISSION OFFICE OF GEOGRAPHIC INFORMATION & TECHNICAL SERVICES DIVISION MONTHLY SUMMARY

Mike Sharp, State Geographic Information Coordinator & Director April 2024

OGI & TS Activity

- Worked on various hardware and software support issues for OCC non-OMES computer systems.
- Followed up on and provided assistance regarding OMES helpdesk tickets submitted by OCC and District staff.
- Routine server, software and anti-virus and anti-spam maintenance on OGI computer systems.
- Provided support on various office IT issues.
- Provided support on various conservation district IT issues.

Geographic Information System (GIS) Activity

• Provided GIS services to Land Management, WQ, District Services, Conservation Programs, Soil Health and Administration.

Office of Geographic Information/State Geographic Information Council

- Worked on OKMaps servers, software and data.
- Compiled parcel data for statewide parcel data layer.
- Worked on NG911 IT systems configuration and backup.
- Provided support to OKMaps users.
- Provided GIS support to OCC Watershed Dam Easement Initiative
- Ongoing GIS data management
- Worked on Non-Coal Inventory.
- Worked with Pinnacle Business Systems and Covenant Technology Partners to work on updating Active Directory Services including migration from legacy servers to virtual servers.
- Prepared minutes and agenda for the May Geographic Information Council.
- Worked on 911 Grants
- Worked on Red Cedar identification in North Canadian River Watershed.
- Created Digital Elevation Models (DEM) for Water Quality Wetland group.
- Attended Mid-America GIS Symposium in Omaha, NE
- Attended South Central Arc User Group Conference in Frisco, TX

Land Management Division Report

May 6, 2024

DIVISION ADMINISTRATION

- Advanced state-wide non-coal AML inventory
- Prepared OCC meeting packet financial report
- Updated claims database
- Submitted pcard reports
- Code pcard transactions
- Staff participated in webinar trainings
- Statewide Non-Coal AML database management
- Budget & Financial Management: Budget management & reporting
- Personnel Management: Reported time; approved time; assigned tasks & directed staff
- Equipment Management: Submitted vehicle logs; updated & maintained equipment inventory; researched replacement equipment; assisted staff with computer issues
- Operations Management: File management; monitored flow of operations, target dates and deadlines
- Prepared & submitted OCC Activity Report
- Staff participated in VET meeting with leadership
- Participated in OCC Management meetings
- Worked on PMPs for staff
- Participated in Communication Committee Meeting
- Participated in Commission Employee Handbook revision
- Update Land Management webpage
- Staff attended mandatory Workplace Harassment training
- Work with Conservation Districts on agreements to deliver funds for Unpaved Roads Program
- Construction Manager 1 position posted
- Work on National Land and Range Judging registration
- Attended Ellis County Locally Led Meeting to talk about programs
- AVL installed in all LMD vehicles

PROGRAM MANAGEMENT

Unpaved Roads Program:

- Attended the Association of County Commissioners of Oklahoma conference in Norman
 March 27th 28th
- Working on training schedule to begin in May
- Awarded FY24 grants
 - o McIntosh County D3 \$75,000
 - o Johnston County D3 \$75,000
 - o Custer County D3 \$74,468
 - o Logan County D1 \$75,000
 - o Logan County D3 \$75,000
 - Lincoln County D2 \$75,000
 - o Seminole County D1 \$75,000
 - o Alfalfa County D2 \$75,000
 - o LeFlore County D1 \$46,199.40
 - o LeFlore County D3 \$75,000
 - o Okfuskee County D1 \$75,000
 - o Okfuskee County D2 \$75,000
 - o Okfuskee County D3 \$75,000
 - o Marshall County D1 \$75,000
 - o Choctaw County D1 \$56,153.60
 - o Johnston County D1 \$75,000
 - Harper County D3 \$75,000
 - o Seminole County D3 \$75,000
 - o Dewey County D3 \$75,000
- Completed FY23 grant projects
 - Choctaw County D1, Lincoln County D1, Lincoln County D2, Lincoln County D3, Logan County D1, Pontotoc County D2
- Completed FY24 grant projects
 - Seminole County D1, Alfalfa County D2
- Communicated with numerous counties about projects and applications
- Requested training for staff by County Commissioners
 - o Logan County
 - o Lincoln County
 - o Wagoner County
 - McCurtain County
 - o Bryan County
 - Counties visited for grant funding:
 - o Bryan County
 - o Ellis County
 - Haskell County
 - Seminole County
- Spiro Lake Unpaved Roads (Pilot Project)
 - County has started construction

Terry Peach North Canadian Watershed Restoration Program:

- Brush Free Zone Establishment initiated
 - Watonga near ODOT office
 - o Northwest Baptist Campground, Vici
 - CF Industries Woodward
 - o Groneyville, Major County
- Brush Free Zone Establishment completed
 - Canton Trailer Park
 - Boiling Springs Community
 - N. of Canton WMA
 - NW side of Canton
 - o Hanks Trail, Woodward

- Staff conducted maintenance on equipment and accessories
- Met with landowners in the watershed to gain access for brush free zone establishment
- GPS installed in vehicles
- Prescribed Fire payments issued for \$9,626.40 to 4 landowners totaling 802.2 acres
 - More applications are expected as weather conditions not favorable for some that contacted their local office
- Watershed Study Implementation
 - Area identified for cedar control implementation
 - Working with local PBAs to contact landowners

Conservation and Nutrient Management Planning:

- Staff attended board meetings at Atoka, Checotah, Cleveland, Ellis, Haskell, Johnston, Konawa, LeFlore, Lincoln, Logan, Mayes, Okfuskee, Rogers,
- Conducted field visits for State Cost-Share/EQIP in multiple counties for contract signatures and practice certification with NRCS
- Developed 15 State Cost Share Conservation Plans for Kingfisher and Garfield CCD
- Attended Locally Led meetings in:
 - o Ellis County
 - o Cleveland County
- Nutrient Management Planning
 - 14 plans requested total as of 4/23/24
 - o 10 plans completed, 10 approved by ODAFF
 - o Transfer NM Tracker to Oklahoma from Missouri is complete, reviewing for issues
- Staff attended/completed trainings
 - CD Training
 - Conservation Planner Training
 - o NRCS Planner Courses, AgLearn
 - o OSU Prescribed Fire Online
 - o Grazing Management
 - Conservation Planning Course, Stillwater

Special Projects:

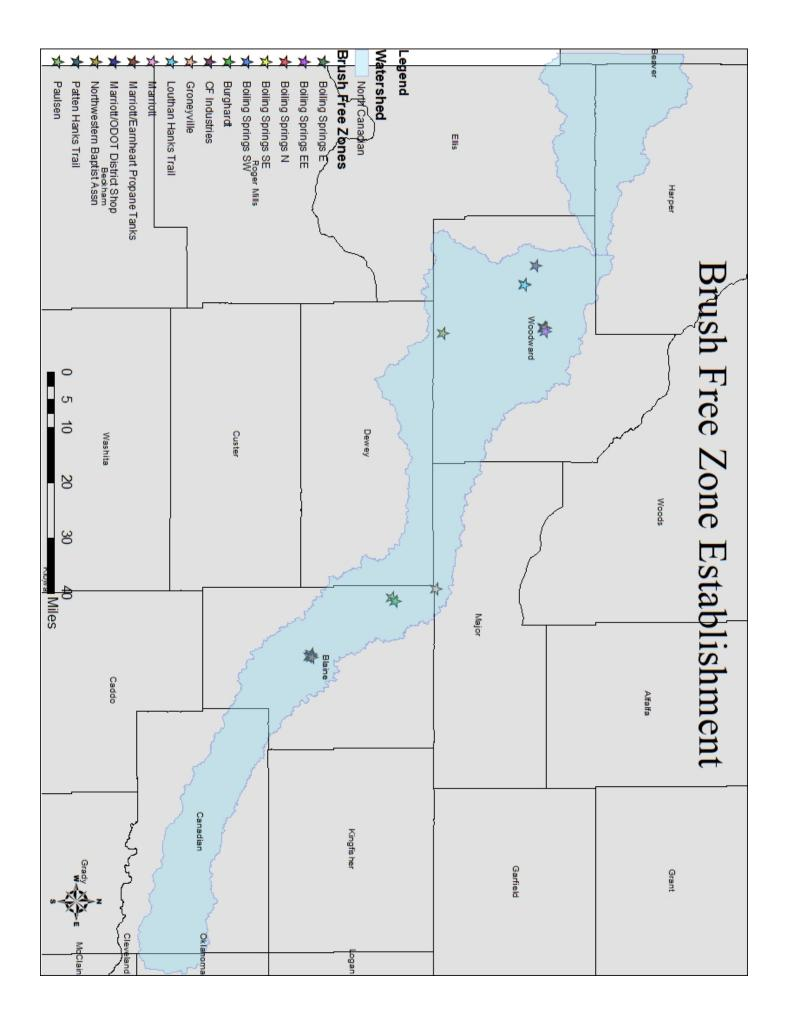
- Wintersmith Lake Dam
 - Met with Ada Parks Department Director about condition of dam and secondary spillway.
 - Provided guidance on areas to focus on for upcoming rehab efforts

Land Restoration:

- Gilbreath Copper Mine (Jackson County)
 - Bid advertisement active April 24th
 - Project estimated cost \$1,864,839.29
 - o Mandatory Prebid meeting May 8th
 - Estimated June start for construction
- Howerton Tar Creek Project
 - Project estimate \$383,587.50
 - o 8 shafts total, 4 open/4 closed but subsidence present
 - Sent to CAP 4/00/24
 - o Projected bid advertisement in June
- Attended Tar Creek Open House to discuss LMD Programs
- Site visit with Ottawa County Commissioner to look at open shaft and roadway failure

State Wide Non-Coal Inventory

- Updated AML Non-coal Inventory progress worksheet and map. Inventories initiated & ongoing:
- McClain County CD



OKLAHOMA CONSERVATION COMMISSION DISTRICT SERVICES STAFF SUMMARY OF ACTIVITIES FOR APRIL 2024 Monday, May 6, 2024

Division Director, Clancy Green

- Provided new month district services update to all districts
- Discussed district statuses, updates, and concerns with ADCs; provided guidance and assistance as needed
- o Discussed district staffing/operational concerns with Trey, Lisa, ADCs, district boards
- Assisted with offboard processes for outgoing employees and sent new hire information to incoming district employees; generated COBs for new district employees
- Reviewed division expenditures and tracked against budget
- Continued preparations for NLRJ contest; assisted with registration/tabulation at contest
- Hosted April District Teams trainings, Director Appointments & Elections; rolled out "training takeaways" element of trainings
- o Discussed LRP/JPO review process with ADCs; reviewed/commented on LRP drafts
- Discussed ODOL safety plan/training requirements with Janet; drafted bloodborne pathogen and hazard communication plans; provided training recordings to district under review from ODOL
- Revised 941 instructions to match 2024 form revision and clarify process for completion
- Processed state meeting registration claims; contacted districts that didn't receive funding
- o Surplus drop-off with assistance from several members of the watershed team
- o Attended
 - April OCC meeting
 - District Services meetings
 - o Shared Staff Training Planning meeting with NRCS
 - PMP Process in Workday meeting
 - NASCA Conservation Coffee webinar Stewardship & Education
 - Conservation Day at the Capitol
 - Ellis CCD locally-led meeting
 - NASCA Communications Committee call
 - \circ Shared Staff call with NRCS
 - A&R Committee meeting
 - National Land & Range Judging Contest
 - Principal Staff meeting

Administrative Programs Officer, Brandon Welborn

- Completed P-Card purchases for the division and required reporting
- o Assisted multiple districts with inquiries regarding claims
- Processed director appointments and resignations
- o Assisted multiple districts with questions regarding director appointments and elections
- Processed and prepared division vehicle travel logs
- Worked with A&R Committee co-chair to facilitate monthly committee meeting
- o Scanned 2016 preclaims and previous years minutes to server
- o Attended
 - April Commission Meeting
 - Teams Training Director Elections & Appointments
 - Awards & Recognition Committee Meeting

- District Services meetings
- Conservation Day at the Capitol
- National Land & Range Judging Contest

Area 1 District Coordinator, Lacie Landers

- Assisted multiple districts with questions
- Assisted multiple districts with IRIS issues/filing concerns
- Attended
 - District Services meetings
 - o Teams Training Director Elections & Appointments
 - Ellis CCD board meeting
 - Ellis CCD locally led meeting
 - o Grant CCD conservation banquet
 - Harper CCD board meeting
 - Texas CCD board meeting
 - Woodward CCD board meeting
 - Conservation Day at the Capitol
 - National Land & Range Judging Contest
- District Updates
 - Alfalfa CCD assisted with OESC and lease questions
 - Central North Canadian River assisted with executive session questions
 - Ellis CCD assisted with locally led meeting planning, provided drought commission information for producer upon request
 - Garfield CCD provided information on associate directors, assisted with questions regarding polling locations
 - Harper CCD assisted with PII concerns for scholarship applicants and guidance for executive sessions and conservation plan review
 - Texas CCD continued training of new district manager; assisted with position request and cost-share and operational questions
 - Woodward CCD offboarded district manager, assisted with land judging contest, assisting in interim until a new district manager is hired, assisted with application reviews and interviews, facilitated board meeting

Area 2 District Coordinator, Tammy Curry

- o Assisted multiple districts with questions
- Assisted with preparing registration packets for National Land & Range Judging Contest
- o Attended
 - District Services meetings
 - o Teams Training Director Elections & Appointments
 - Arbuckle CD board meeting
 - Garvin CD board meeting
 - Lincoln CCD board meeting
 - Murray CCD board meeting
 - Conservation Day at the Capitol
 - NRCS Team 14 Meeting
 - National Land & Range Judging Contest
- District Updates
 - Arbuckle CD assisted with executive session guidance and cost-share process Garvin CD – provided in-person refresher training on several items

- Murray CCD assisted with executive session guidance and cost-share process
- Noble CCD assisted with past year tax corrections
- Oklahoma CCD continued training of new district manager, assisted with payroll tax payments/reports, reviewed financial statement, discussed meeting agendas/board meeting preparation/change of meeting notices

Area 3 District Coordinator, Rhonda Bowman

- Assisted multiple districts with questions
- Attended
 - District Services meetings
 - Teams Training Director Elections & Appointments
 - Creek CCD board meeting
 - Wagoner CCD board meeting
 - Conservation Day at the Capitol
- District Updates
 - Creek CCD continued training of new district manager; assisting with costshare and watershed site repair processes
 - Muskogee CCD assisted with tax questions
 - Wagoner CCD offboarded district manager, assisting in interim until a new district manager is hired, facilitated board meeting and special meeting for LRP, preparing for Soil Stewardship Breakfast, Kadashan 2 repair processes are beginning

Area 4 District Coordinator, Amy Weathers

- Assisted multiple districts with questions
- Reviewed and logged proof of publications
- Scheduled maintenance on state vehicle for tire monitoring system
- Worked with ADCs on new hire onboarding project
- Assisted with preparing registration packets for National Land & Range Judging Contest
- o Attended
 - District Services meetings
 - Teams Training Director Elections & Appointments
 - Tillman CCD board meeting
 - West Caddo CD board meeting
 - South Caddo CD board meeting
 - Conservation Day at the Capitol
 - National Land & Range Judging Contest
- District Updates:
 - North Caddo CD assisted with cost-share signups and ranking
 - Tillman CCD onboarding and training of new district manager (Jason Bates); assisted with board meeting; assisted with LRP, JPO, watershed O&M, and costshare; discussed inspections and bid packet with George Moore

Area 5 District Coordinator, Lisa Grey

- Reviewed and logged proof of publications
- Assisted multiple districts with questions
- Assisted with AgriculturHER planning in Wilburton
- Worked with Ouachita Mountain RC&D for Area FFA Land & Forestry contests and grants

- Attended
 - District Services meetings
 - Teams Training Elections & Appointments
 - LeFlore CCD board meeting
 - Johnston CCD board meeting
 - Talihina CD board meeting
 - Ouachita Mountain RC&D meeting
 - National Land & Range Judging Contest
- District Updates
 - Haskell CCD assisted with fishing clinic planning, QuickBooks reconciliation/reports, budget request
 - Hughes CCD assisted with LRP public meeting notice requirements and questions
 - Johnston CCD continued training of new district manager, assisted with board meeting preparation, outdoor classroom planning, cost-share claims & allocation report
 - LeFlore CCD assisted with Tri-County FFA Forestry, Ag Trade Show & fishing clinic planning
 - Pushmataha CD assisted with meeting agenda creation, minute corrections, and change of meeting filing requirements

General Administration

- Provided district assistance as needed and requested; assisted multiple districts with a variety of procedural and operational issues and questions
- Processed preclaims and claims; filed paperwork as needed
- Updated district directory, district employees team w/ new employees
- Updated website as needed/requested
- Processed mail as needed/requested
- Ran OPERS and Longevity reports, checked longevity payments and annual leave balances, verified personnel action forms in database
- o Core queries/reports as needed/requested
- Processed director appointments/mailed documents
- Reviewed payroll and preclaim updates for districts
- Posted district vacancies to OCC website and Indeed; responded to Indeed inquires
- o Reviewed P-Card reports and packets
- Provided new hire information to employees and HR as needed
- Reviewed vehicle logs
- o Reviewed, filed/uploaded, and tracked items as needed
- Reviewed/revised district handbook as needed
- Reviewed minutes and provided feedback for improvements going forward
- Assisting districts with questions and reviews regarding LRPs and JPOs

New District Hires

- o Justin Foust, Latimer CCD, District Technician, May 1
- o Kortney Norman, Woodward CCD District Manager, May 6

Current District Vacancies

- Wagoner CCD, District Manager
- 1 Conservation Planner position in Area IV



320 N. Main Street Hollis, OK 73550 580-688-3674

harmonccd@conservation.ok.gov



Harmon County Board of directors from left to right are:, Michael Mefford, Heath Beanland, James Moore and Brent White, Rick Skorepa along with NRCS Melissa Teague and Geary Caswell, District Manager. Not pictured, Secretary Jennifer Smith.



The USDA Farm Building located in Hollis houses the FSA, NRCS, Harmon Co. Conservation District and the OSU Extension Service. The Conservation District is open Monday thru Friday from 7:00A.M to 4:30P.M.

HARMON COUNTY CONSERVATION DISTRICT

The Harmon County Conservation District is a local subdivision of state government. We are located in the very southwest part of Oklahoma. The conservation district was formed in 1938 to ensure local people are involved in conservation activities.

The main goal of the district is to provide services to and users in protecting and conserving natural resources and to provide a link to state and federal conservation agencies and programs.

A board of five conservation district directors (three elected and two appointed positions) governs the conservation district. The conservation District added an Associate Director to the board of Directors, Ed Stinchcomb. Ed is a Retired NRCS District Conservationist from Chandler and who is originally from Harmon County.

The district has cooperator agreements with 906 producers in the county.

The board of directors submit this annual report to inform the public of this past year's conservation accomplishments.

We invite all citizens to become familiar with the activities of the Harmon County Conservation District and to visit our office and get acquainted with our staff. We also invite people to attend our monthly board meeting held on the second Wednesday of each month at 8:00 A.M. January-December.

Mission Statement:

Our mission is to promote and develop the wise use of our county natural resources by Providing quality technical assistance raising public awareness of sound management practices and good stewardship principles, promoting Farm Bill programs and State Cost Share Program and maintain existing Flood Control structures in the Tri-County Turkey Creek Watershed Project.



District clearing brush on producers pasture with the Marshall skid steer attachment.



Water Facility with HUAP installed for producer through State Cost Share Program Year 18.



Grass Planting is a practice that is listed for cost sharing to producers.

Equipment and Services provided to Producers in the District

The Harmon County Conservation District rents conservation equipment such as a No-Till Drill and two grass drills and one Alfalfa drill. There are two grass spriggers available for area landowners also as well as two gopher plows for rent. The district also sells various types of grass seed as well as native grass seed mixes. Wildlife Water Guzzlers are available through the district also. The District also sells and can install Rubber Tire Tanks for Watering Facilities. There have been 199 tire tanks installed by the conservation district from the date of first selling and there have been 14 tanks installed this year 2 through EQIP, 5 through STCS and 7 through Emergency Program 2. District also does custom work with Marshall Tree Saw attachment to a Track Loader for mechanical brush removal and also chemical application.

Oklahoma Conservation State Cost Share Program

The conservation district administers the Oklahoma Conservation Cost Share Program for Harmon County. This past Fiscal Year 2023, the district received \$258,000.00 for the program, which has funded 8 contracts for \$202,345.40 for Emergency cost share Program assistance. For State Cost Share PY 24 \$\$51,647.25 was spent. There was 2514 FT. of cross fencing built for 3 STCS contracts and 1 EQIP. 10 Wells and 13 Pumping Plants were installed 16 water pipelines installed through ED PY 2, 2 through EQIP, and 4 STCS PY 24. There were 22 Brush contracts with 1051 acres being EQIP contracts.

The Oklahoma Legislature established the program in 1998. It is an annual program requiring funding from the legislature. Since the beginning of the program 185 contracts have been developed



Harmon County Conservation District sets up an Educational outreach booth at the Harmon County Fair annually.



Oklahoma Wildlife Department demonstrating to the attendees one of the two Feral Hog Traps presented at a Feral Hog meeting held at the Altus Vo-Tech Center for Harmon and Jackson Counties..

Tri-County Turkey Creek Watershed Site #11 getting repairs to Pipe Slip.



in the county providing money in cost share funds for conservation practices such as grass planting, pond, terraces,

ANNUAL REPORT

waterways, brush and pest management. Landowners provided\$319077.12 for their share of the cost of conservation practices that totaled \$668971.58.

USDA Information and Education

The Harmon County Conservation District and the NRCS carries out a variety of conservation education activities during the year. Other activities include:

We work closely with co-located agencies such as the FSA and OSU Extension service. The Harmon County OSU Extension we assist with for the county fair projects, county meetings and assist with the Water Cycle program.

The District held 2 soil health meeting for producers for cover crops at a local business facility.

 District also conducted a Brush Management outreach meeting with NRCS on different types of Brush Treatment.

 Provided news releases to county papers to help keep landowners informed of available conservation programs and assistance.

 Participate in Local Youth speech and poster contests annually through the OACD.

Tri-County Turkey Creek Watershed Program

There are 14 Watershed sites in Harmon County and the district is responsible for maintaining the operation and maintenance of Tri-County Turkey Creek Watershed Structures and makes annual inspections of these flood control structures. The Watershed sites are maintained and receive assistance from the OCC Watershed Technicians who help with the repairs of the watershed structures.



NRCS offers cost sharing for Mesquite Brush control by aerial application or mechanical brush removal or if available hand treatment. Deferred grazing is also a management practice under EQIP.



Drip irrigation system installed through Cost sharing funds under EQIP.



NRCS RC discusses different types of Mesquite Brush control Management practices that can be cost shared through EQIP.

USDA Conservation Programs

The Conservation district works very closely with their NRCS Partnering Agency in carrying out conservation work in the county. The NRCS staff provides technical assistance to the conservation district and to county land users. The NRCS also administers several federal cost share programs. Some practices that receive cost sharing funds in Harmon County are for Cropland Erosion, Cover Crops, Irrigation Water Conservation and Grazing lands.

Listed below are accomplishments through federal conservation programs in 2023.

 10 Environmental Quality Incentives Program (EQIP) contracts were developed for a total of \$804,976.00.

There were 14 Conservation Stewardship Program (CSP)
 applications processed and evaluated for potential contracts.
 Annual Payments will be made for the existing 5 year contracts.

The office is continuously assisting with the implementation of the required management of CRP such as burning, mowing, etc. on active CRP contracts. Currently there are 32 new contracts since October 2022.

 NRCS staff has recently reviewed and checked out 18 CRP Plans.

EQIP for 2023

There were two EQIP Special Initiatives for 2023. The Hollis NRCS Field Office was 1 of 16 Oklahoma Field offices that was



Practice of Monitoring Grazing Panel under CSP.



Producer using No-Till farming instead of conventional till farming.

selected to participate in the Regional Air Quality Initiative along with several Texas counties. It provides producers with program support for practices that address agricultural air emissions such as particulate matter, ozone precursors, odors and greenhouse gases. There is also the Strike Force initiative, the goal of which is to better served USDA's identified persistently impoverished counties and provide resources to historically underserved producers, which include limited resource farmers & ranchers, beginning farmers and ranchers, socially disadvantaged producers, veterans and Tribes. Harmon County also received EQIP Funding through a Groundwater Conservation Local Emphasis Area for Irrigation system efficiency improvements.

CSP GCI for 2023

The CSP Grassland Conservation Initiative (GCI). Program assists producers in protecting grazing uses, as well as conserving and improving soil, water and wildlife resources on eligible land. Eligible acres receive an annual payment of \$18 per acre for 5 years.

There are 5 board of directors who oversee the District and one associate director. Current directors are: Michael Mefford, Rick Skorepa, James R. Moore, Brent White, Heath Beanland and Ed Stinchcomb, Associate Director. District Employees are Geary Caswell, District Manager and Jennifer Smith, Administrative assistant. The local Hollis Resource Conservationist is Melissa Teague and the Soil Technician is Jim Bob Wilson. The NRCS Team 6 DC is Tegan Neighbors who is housed out of the Altus Field office.

OKLAHOMA CONSERVATION COMMISSION CONSERVATION PROGRAMS DIVISION Tammy Sawatzky, Director May 6, 2024

<u>Administration – Tammy Sawatzky</u>

- Reconciled O&M and rehab financial records.
- NRCS agreement management for watershed activities and remedial repairs.
- Attended the Principal Staff meeting, March 28.
- Attended OCC meeting, April 1.
- Attended Muskogee County CD board meeting to educate members and staff about their responsibilities as watershed project sponsors, April 3.
- Attended an OCC division directors meeting to discuss using the PMP process within the Workday system, April 4.
- Conducted the pre-construction meeting for remedial repairs to Salt Camp 21 in Creek County, April 5.
- Provided on-site training for Johnston County CD district manager on the district's responsibilities as a watershed project sponsor, April 11.
- Attended NRCS PDM meeting, April 17.
- Attended Harassment in the Workplace training, April 17.
- Met with OCC watershed program staff to discuss and begin planning watershed O&M training for district directors and staff. Planned and scheduled our annual watershed aide reviews. April 18
- Attended CPR and First Aide training, April 23.
- Met with Watershed Aides to discuss their process for clearing OKIE811 tickets and proposed changes to the notification area for each dam, April 23.
- Made a site visit to the watershed shop construction site in Chickasha and met with contractor Kirk Smith with C4L, April 24.
- District reimbursement claims and invoices processed:

<u># of Claims Processed</u>

CPD Administration	12	\$ 25,015.34
Rehabilitation	1	275.00
District O&M	8	329,782.40
		\$355,072.74

Watershed Dam Operation & Maintenance – George Moore & Johnny Pelley

Consultation and assistance provided to conservation districts:
 Wagoner County Seminole County Garvin

Muskogee County Pontotoc County Latimer County

- Conservation district board meetings attended: Wagoner County, April 9.
- Video Rock 3 for Latimer County.
- Answered and advised OKIE811 tickets/emergency response calls in designated districts.
- Managed equipment tracker installment on CPD fleet vehicles.
- Attended CPD staff meeting, March 26.
- Attended Conservation Day at the Capitol, April 17.
- Site visits and management of watershed shop build in Grady County.

Watershed Rehabilitation and New Construction

- NRCS rehabilitation and new construction agreement management.
- Administrative, technical and land rights assistance to:

<u>Dam / Sponsor</u> New Construction

Project Phase

Lower Bayou 12 / Love County CD	Permitting / Land Rights
Design complete, assisting district to secure land rights	

Rehabilitation

Little Wewoka 12 / Hughes County CD	Planning
Public meetings have been held, rehab plan is in the final review sta	ge
Oak 5 / Washita County CD	Planning
Rehab plan is being developed	
Sallisaw 13 & 19 / Adair County CD	Planning
Rehab plan is being reviewed, working with SHIPO on cultural resor	urces
Sallisaw 36 / Sequoyah County CD	Planning
Rehab plan is complete, working with SHIPO on cultural resources	
Scraper Hollow 2 / Adair County CD	Planning
Rehab plan is being developed, participated in teleconference with a	l
landowner to answer questions concerning existing easement and th	
to have access to complete data gathering for the plan, district is	
coordinating with all parties to schedule the remaining work	
Sugar 20 / North Caddo CD	Planning
Rehab plan is being developed	
Uncle John 10 / East Canadian County CD	Planning
Rehab plan has been completed and will be presented at the May bo	
meetings	
Upper Washita 57 / Upper Washita CD	Planning
Rehab plan is being developed	
Rock 10 & 12 / Murray County CD	Planning
Rehab plan has been completed, made a site visit with NRCS to both	
and attended district board meeting to present the plan on April 2	
Caston Mountain 1 & 2 / LeFlore County CD	Design
Rehab design is 90% complete, a review with the district and OCC w	
schedule in May	
Quapaw 15M / City of Meeker	Design
NRCS cancelled contract with A&E firm for nonperformance, they a	
currently in the process of securing a new A&E firm to complete the	
Upper Clear Boggy 26 / Pontotoc County CD	Design
Rehab design is being developed	0
Boiling Springs 1 / Latimer County CD	Permitting / Land Rights
Design is complete, currently working on a solution to relocation of	
home behind the dam	
Fourche Maline 7M / City of Wilburton	Permitting / Land Rights
Design is complete, assisting city of Wilburton with obtaining all nee	eded
easements	
Sallisaw 33 /Sequoyah County CD	Permitting / Land Rights
Remains in litigation, NRCS is working on the 404 permit	
Upper Black Bear 62 / City of Perry	Permitting / Land Rights
Land rights have been completed, 404 permit process has begun wit	
accepting public comments	

Conservation Programs Field Operations - Tom Goode

<u>/U115</u>	<u>ervation rrograms</u>	-ielu Operations -	Tom Goode		
٠	Conservation district	oard meetings (5):			
	Grady County - 3/26	Seminole C	ounty - 3/28	Garvin - 4/9	
	Jackson County - 4/	5 Okfuskee C	ounty - 4/16		
٠	Consultation and assi	tance provided to co	nservation distric	ts:	
	Creek County - Salt	amp 21	Talihina – Ro	ck 3	
	Love County - Lowe	Bayou 14	Little River		
	South Caddo	-	Pittsburg Cou	nty	
	Delaware County		Adair County	-	
٠	Attended monthly CP) staff meeting, Marc	h 26.		
٠	Attended monthly PI				
٠	Attended monthly Co	nmission meeting, A	pril 1.		
٠	Approved \$21,875 of	&M funding request	ts:		
	District	Project			<u>Amount</u>
	CNCR	Canyon View 1, 2, 3,	& 4 – chemical br	rush control	\$ 4,100
	East Canadian	Cottonwood 16, 17, 3		5, 6, 7, 8, 9, 10,	12,025
	County	11, 12, & 13 – chemic		_	12,025
	Kingfisher County	Cottonwood 14, 18, 1		John 14 –	4,500
	T'1 D'	chemical brush cont			
	Little River	Whitegrass-Waterho	- 0	er	2,500
	Muskogee County	Cane 3, 20, 24, 27, &		•1	20,200
	Tillman County	Jack 2A – repair bac	-	ails	20,625
	Wagoner County	Kadashan 5 – gophe			220
٠	Approved the following	-	5:		
	<u>District</u>	<u>Project</u>			
	Grady County	Rush 46			
	Okfuskee County	Okfuskee Tribs W-4	4		

Grady County	Rush 46
Okfuskee County	Okfuskee Tribs W-4
South Caddo	Sugar 4
West Caddo	Fast Runner Channel

Administrative Programs – Paige Porter

- Received & reconciled CPD vehicle/equipment logs for fleet report and Comdata • invoicing.
- Reviewed and approved April Comdata invoices. •
- Paid March utility services bills, Clinton and Pauls Valley watershed shops. •
- Reconciled and submitted CPD March P-card activity. ٠
- Compiled and prepared February-March CPD report for April Commission meeting. •
- Facilitated watershed shop build in Grady County contract payments, communication to • CAP, Grady CCD, OCC, contractor, consultant and work site.
- Facilitated purchasing requests for CPD staff. •
- Completed online CPR training. •
- Worked with J. Billinsgley on OCC-41 surplus process. ٠
- Verified division & watershed hotspot and cell phone assignments and location for B. • Bitseedv.
- CPD inventory updates and maintenance. ٠
- Completed surplus of OCC 34, creating Bill of Sale protocol for non-purchaser pick up.
- Worked with P. Foy-Binkley on agency surplus process and glove compartment documents. •
- Worked with W. Sharp and TJ Hatchcock on construction / development data gathering ٠ map.

- Reported to L. Knauf Owen on all equipment tracking devices.
- Set up CPR certification for CPD and Watershed Aides.
- Met w/ H. Bay on Garvin OKIE tickets and research, April 19.
- Attended CPD Staff meeting, March 26.
- Attended Commissioners Meeting, April 1.
- Attended Toast Masters meeting, April 2.
- Created and submitted March CPD fleet report, April 6.
- OKIE811 TEAMS meeting with T. Sawatzky and W. Sharp, April 9.

202.40 acres

4911.2 SQFT

1,500 SQFT

15,944.90CY

21 AC

10

2

3

7

54 AC

4,723 FT

16,157 LF

<u> Administrative Assistant – Moriah Manuel</u>

- Reviewed PY 26 applications to be approved.
- Took on the role of Safety officer.
- Scanned and reviewed Revolving funds for each district.
- Attended First Aid/CPR/AED training on April 6th .
- Attended Harassment training, April 17th
- Attended Conservation Day at the Capital April 17th.

Program Year 25

Brush Management

Heavy Use Area Protection

Structure for Water Control

Fencing

High Tunnel

Pasture Tap

Pumping Plant

Range Seeding

Watering Facility

Pipeline

Pond

Well

47 participants received cost-share payments totaling \$354,196.39 from 30 conservation districts

Emergency Drought

92 participants received cost-share payments totaling \$908391.61 from 40 conservation districts

Cover Crop	1
Heavy Use Area Protection	1
Pasture Planting	8
Pasture Tap	5
Pipeline	4
Pond Cleanout	41
Pumping Plant	31
Watering Facility	12
Well	34

Geographic Information Systems Projects – Wendie Sharp

- Continued project management of Easement Mapping Initiative for watershed dams.
- As of April 19, a total of 5,560 easements linked to 1,415 dams have been mapped. *The total from month-to-month can fluctuate due to record modifications*.
- Received Muskogee CCD easement documents and downloaded to OGI file share.
- Worked with J Stewart to prepare Lower Red Rock 21 and Upper Black Bear 9 easement maps.
- Created Rush Creek 31 easement map for Hunter Bay.
- Worked with P Porter on OKIE811 buffer reduction project and high hazards by county spreadsheet.

- Assisted J Stewart, T Sawatzky and L Knauf with Washington Creek 2 easement information.
- Conducted Q1 1:1 follow-up meeting with TJ Hathcock on March 25.
- Received follow up information from Staci Mattheyer in Lincoln CCD about remaining easements.
- Organized watershed dam easement PDFs for Noble County CD.
- Worked on various Awards & Recognition Committee tasks.
- Attended Toastmaster meetings on April 2.
- CPD Staff meeting on March 26.
- Attended Commission Meeting on April 1.

Geographic Information Systems Projects – T J Hathcock

- Digitized 716 easement documents linked to 182 watershed dam projects in Coal County, Johnston County, Kiowa County, Lincoln County, Pittsburg County, and Washita County
- Completed map of Custer County roads, watershed dams, and section/township/range for Custer County
- Completed map of cost share practices for use at Conservation Day at the Capitol as requested by Trey Lam
- Worked with Paige Porter to create a map of Grady County for use collecting information from Watershed Aides about encroachment on watershed dams.
- Attended CPD Staff Meeting, March 26th
- Attended OCC Commission Meeting, April 1st
- Continued project management of Easement Mapping Initiative for watershed dams.
- As of March 22, a total of 4,851 easements linked to 1,219 dams have been mapped. *The total from month-to-month can fluctuate due to record modifications*.
- Received Sequoyah County and Lincoln County easement documents and downloaded to OGI file share.
- Still need easements from 23 conservation districts.
- Updated easement data trackers and districts received progress spreadsheets.