AGENDA

OKLAHOMA CONSERVATION COMMISSION

Agriculture Building Board Room • 2800 N Lincoln Blvd • Oklahoma City, OK Monday, March 7, 2022 – 9:30 a.m.

- 1. Call to Order
- 2. Roll call
- 3. Pledge of Allegiance
- 4. Discussion and possible approval of the February 7, 2022 regular meeting minutes.
- 5. Discussion and possible approval of Claims and Financial Statement Summary (Exhibit#1)
- 6. Presentation of Commission Agreements (Exhibit #2)
 Discussion and possible ratification of the following new agreement:
 - a. Grand River Dam Authority (OCC-719) to complete a streambank stabilization project on Spring Creek in Cherokee County and to repeat Illinois River Streambank Stabilization Project.

Discussion and possible approval of the following new agreements:

- b. OK Office of Emergency Mngt. / 911 Authority (OCC-736) to provide operation and maintenance of the State NG911 Repository for the remainder of FY22. Services include website maintenance and hosting, maintaining and operating hardware and software associated with the Repository and providing data processing.
- c. Natural Resources Conservation Service (OCC-737) for corrugated metal pipe pilot project repairs to the following dams: Cane Creek 21, Finn Creek 6, Ionine Creek 102, Rock Creek 1 and 7, Tri-County Turkey Creek 12, Wildhorse Creek 122, Little Washita Creek 10 and Rush Creek 44. Repair costs are 65% federal / 35% state.
- d. Grand River Dam Authority (GRDA) (OCC-738) to provide matching funds to GRDA to coordinate with other local, state and federal experts to envision wetland development in the former lake bed of Lake Francis in Adair County. Purposes of this wetland development may include stormwater detention, water quality improvement flood mitigation and others to protect the Illinois River Watershed in support of additional work done in partnership with watershed citizens and landowners.
- 7. Discussion and possible approval of Conservation District Director Appointments (Exhibit#3)
- 8. Discussion of Governor's Executive Budget for Fiscal Year 2022 (Exhibit #4)
- 9. Public Comments

- 10. New Business
- 11. Break (at option of the Chair)
- 12. Partnership Reports:
 - a. Oklahoma Department of Agriculture, Food and Forestry
 - b. USDA-Natural Resources Conservation Service
 - c. Oklahoma Association of Conservation Districts
- 13. Status Reports:
 - a. Oklahoma Conservation Commission Members
 - b. Oklahoma Conservation Commission Staff
 - 1. Trey Lam, Executive Director
 - 2. Shanon Phillips, Water Quality Director
 - 3. Mike Sharp, Office of Geographic Information and Technical Services Director
 - 4. Robert Toole, Abandoned Mine Land Program Director
 - 5. Tammy Sawatzky, Conservation Programs Director
 - 6. Lisa Knauf Owen, Assistant Director
- 14. Next Meeting: <u>Monday</u>, April 4, 2022, Oklahoma Department of AgricultureBoard Room, 2800 N Lincoln Blvd., Oklahoma City, Oklahoma at 9:30 a.m.
- 15. Adjournment

All items on this agenda, including but not limited to any agenda item concerning the adoption or approval of any resolution, contract, agreement, or any other item of business, are subject to revision or amendment, including additions and/or deletions, without exception. Any revision or amendments will be limited and rationally related to the topic of the agenda item. The Board may defer, strike, continue, table, and/or refer any agenda item to its Executive Director, staff, attorney, and/or refer back or appoint a committee for the purpose of gathering more information the Board may need to take action on any agenda item at a subsequent special or regular meeting of the Board.

MINUTES

CALL TO ORDER

The Oklahoma Conservation Commission met Monday, February 07, 2022, in the Agriculture Building located at 2800 N. Lincoln Boulevard in Oklahoma City, Oklahoma. The meeting was called to order at 9:30 a.m. by Chair Scotty Herriman. He stated this was a regular scheduled meeting held in accordance with the Open Meeting Law, Title 25, Oklahoma Statutes, Sections 301 and following as amended. The agenda for this meeting was posted at 2:30 p.m. Tuesday, February 01, 2022, at the front entrance of the Oklahoma Agriculture Building, 2800 N. Lincoln Boulevard, Oklahoma City, Oklahoma, as well as on the agency's website www.ok.gov/conservation.

ROLL CALL

Tarron Powell, Administrative Assistant, took roll call and the following members were in attendance:

Scotty Herriman, Chair, Area 3 Member Clay Forst, Vice Chair, Area 4 Member Gary Crawley, Secretary, Area 5 Member Dan Herald, Area 1 Member Phil Campbell, Area 2 Member

Others in attendance were:

Trey Lam, Executive Director

Lisa Knauf Owen, Assistant Director

Janet Stewart, General Counsel

Tarron Powell, Administrative Assistant

Bryan Painter, Communication Director

Clancy Green, Administrative Programs Officer

Robert Toole, Abandoned Mine Land Division Director

Tammy Sawatzky, Conservation Programs Director

Taylor Marshall, Cost-Share Program Coordinator for Conservation Programs

Shanon Phillips, Water Quality Division Director

Greg Kloxin, Water Quality Assistant Director

Rebecca Bond, Blue Thumb Director

Maryanne Dantzler-Kyer, Environmental Projects Coordinator

Mike Sharp, Office of Geographic Information and Technical Services Division Director

Shellie Willoughby, Office of Geographic Information Division, GIS Specialist

Jamey Wood, Natural Resources Conservation Service Acting State Conservationist

Sarah Blaney, Oklahoma Association of Conservation Districts, Executive Director

PLEDGE OF ALLEGIANCE

Clay Forst led the group in the Pledge of Allegiance.

RECOGNITION OF COMMISSION EMPLOYEE

Ms. Willoughby presented the award to Rebecca Bond, Blue Thumb Director, for being named Employee of the Quarter. Ms. Willoughby recognized Ms. Bond for her dedication to conservation, kindness and being an excellent communicator. Ms. Bond also strengthens relationships within the Blue Thumb Program and commends staff members for individual strengths. Ms. Bond worked with the Soil Health Coordinator to create educational documents, presentations, and displays that can serve as templates for training. The educational tools will be a good resource for learning about sustainable land uses and pollution prevention.

MINUTES OF PREVIOUS REGULAR MEETING

A motion was made by Mr. Forst and seconded by Mr. Crawley to approve the minutes of the January 03, 2022 Commission meeting as written. Those voting aye were: Herriman, Herald, Campbell, Forst and Crawley. Nay votes: none. Motion carried.

CLAIMS/FINANCIAL STATEMENT

Commissioners reviewed the claims register, p-card statement, revenue summary and allotment budget / available cash report as provided by Ms. Owen in Exhibit #1. A motion was made by Mr. Herald and seconded by Mr. Campbell to approve the financial reports as presented. Those voting aye were: Herriman, Herald, Campbell, Forst and Crawley. Nay votes: none. Motion carried.

PRESENTATION OF AGREEMENTS

Ms. Owen presented one amended agreement for ratification listed as item "a" on Exhibit #2. Ms. Owen recommended ratification of the amended agreement as presented. After discussion, a motion was made by Mr. Campbell and seconded by Mr. Forst for ratification of the amended agreement. Those voting aye were: Herriman, Herald, Campbell, Forst and Crawley. Nay votes: none. Motion carried.

Ms. Owen presented two new agreements for approval listed as item "b-c" on Exhibit #2. Ms. Owen recommended approval of these new agreements. After discussion, a motion was made by Mr. Campbell and seconded by Mr. Forst for approval of the new agreements. Those voting aye were: Herriman, Herald, Campbell, Forst and Crawley. Nay votes: none. Motion carried.

Ms. Owen presented three amended agreements for consideration listed as items "d-f" on Exhibit #2. Ms. Owen recommended approval of the amendments. A motion was made by Mr. Crawley and seconded by Mr. Herald for approval of the amendments. Those voting aye were: Herriman, Herald, Campbell, Forst and Crawley. Nay votes: none. Motion carried.

OUT OF STATE TRAVEL REQUEST

Mr. Lam presented one new request for ratification listed as item "a" on Exhibit #3. Mr. Lam stated that prior to the Commission Meeting he requested approval from Chair Herriman and Secretary Arthur. A motion was made by Mr. Campbell and seconded by Mr. Forst to approve the travel request ratification. Those voting aye were: Herriman, Herald, Campbell, Forst and Crawley. Nay votes: none. Motion carried.

Mr. Lam presented two requests for approval listed as items "b-c" on Exhibit #3. A motion was made by Mr. Campbell and seconded by Mr. Forst to approve the travel requests pending Secretary approval. Those voting aye were: Herriman, Herald, Campbell, Forst and Crawley. Nay votes: none. Motion carried.

EVENT CO-SPONSORSHIP REQUESTS

Mr. Lam stated that Conservation Day at the Capitol is on April 7, 2022. Mr. Lam invited everyone to attend in an effort for education and build relationships with the legislature. Mr. Lam also noted that the National Land and Range Judging Contest is May 3-5, 2022. Mr. Lam stated that contest preparations have started. Mr. Lam requested co-sponsorship that would involve staff time for hosting the events. A motion was made by Mr. Herald and seconded by Mr. Campbell to sponsor the two events as presented. Those voting aye were: Herriman, Herald, Campbell, Forst and Crawley. Nay votes: none. Motion carried.

PUBLIC COMMENTS

None

NEW BUSINESS

None

BREAK

None

CONSERVATION PARTNERSHIP REPORTS

Oklahoma Department of Agriculture, Food and Forestry: - No report available.

USDA-Natural Resources Conservation Service: Jamey Wood, State Conservationist, reported on the following items-

- Staffing updates Jamey Wood is serving as Acting State Conservationist. Mr. Wood will be serving in his 5th week this upcoming Friday. The duration for Mr. Wood to serve as Acting State Conservationist is 4 months; Jim Ellis, Soil Conservation Tech in Stillwater retired in January 2022; Amanda Duvall resigned as Soil Conservationist on February 4, 2022; April Burns starts detail at Headquarters next Monday working on watershed rehab; Natural Resources Conservation Service has required additional direct hire authority and still waiting on approval. Natural Resources Conservation Service plans to hire several employees over the next few years.
- Customer Service Training Mr. Wood noted it was important to give good customer service to customers. Natural Resources Conservation Service is working on obligating a contract to hire a trainer. Training will be virtual; available to anyone in partnership. Training should take place in the next few months and twelve sessions of training will be available.
- Program Equipment Construction Incentive Contract Focus is on Soil Health. Looking at five practices: Conservation Crop Rotation, Residue and Tillage Management No Till, Cover Crop, Residue and Tillage Management Reduced Till and Nutrient Management.
- Watershed Rehab Projects Cottonwood 54, waiting on vegetation; Fourche Maline 7M, hoping to start construction soon; Upper Black Bear, waiting on land rights to start construction; Sallisaw 26, in planning; Scraper Hollow 2, in planning; Okfuskee Tribbs, new dam in planning;

City of Lawton is working with Natural Resources Conservation Service to do a Preliminary Investigation Feasibility Report.

Oklahoma Association of Conservation Districts: Sarah Blaney, OACD Executive Director, reported on the following items-

- OACD State Meeting Lieutenant Governor Matt Pinnell will give welcome; Secretary of Agriculture will speak during the Monday luncheon. Katie Blunk, Woods County Conservation District director, will be recognized at the banquet as the Leopold winner.
- Legislative banquet Invitations have been sent to the legislature and special guests. OACD is encouraging districts to follow up with an invitation of their own.
- National Association of Conservation Districts Meeting Planning on 6 CARE Champions to participate.
- Conservation Day at the Capitol Event will take place on April 7, 2022. Breakfast will be provided for the legislative committee by invitation only.
- Leadership Class Eighteen district directors have been selected to participate with the first session starting on April 18 19, 2022.
- Estate Planning Workshop Oklahoma Association of Conservation Districts planned and hosted an estate planning workshop in conjunction with Oklahoma State University.
- Notices Received notice on Partnership of Equity Agreement with United States Department of Agriculture. Oklahoma Association of Conservation Districts will receive additional funding which will be allocated to Conservation Districts.
- National Association of Conservation Districts Legislative Fly-in will again be held virtually this year. OACD is preparing to host legislative meetings in the congressional district with district director constituents.
- National Land and Range Judging Meeting with Oklahoma County Conservation District and Partners on Thursday.

OKLAHOMA CONSERVATION COMMISSION MEMBERS

Mr. Herald – got moisture; received between 6-8 inches of snow.

Mr. Herriman – recognized Bryan Painter for being inducted into the Journalism Hall of Fame. Mr. Painter attributed his success to his parents.

Mr. Crawley – nothing to report.

Mr. Campbell – looking forward to attending the National Association of Conservation District Meetings.

Mr. Forst – nothing to report.

OKLAHOMA CONSERVATION COMMISSION STAFF

Executive Director: Mr. Lam reported the following items:

Mr. Lam stated that the Governor's office was releasing the State of State address today. Mr. Lam is working with Ms. Stewart and Mr. Toole to keep the Abandoned Mine Land Reclamation Program in place at the Oklahoma Conservation Commission. Mr. Lam met with staff from the Oklahoma State Attorney General's office to discuss concerns about the Abandoned

Mine Land Program. Mr. Lam stated the Oklahoma Conservation Commission is working on nutrient management planning with a working group. Mr. Lam participated in a meet and greet in Garvin County upstream flood control landowners; Dan Sebert, National Watershed Coalition executive director, participated and spoke at the meeting. Mr. Lam also participated at the Prescribed Burning event in Murray County. Mr. Lam is helping plan for a Regenerative Agriculture Workshop in Edmond.

Water Quality Program: Shanon Phillips, OCC Water Quality Division Director, Ms. Phillips mentioned that there was a report in the packet. Ms. Phillips stated that Water Quality has been busy with program planning and end of year reporting. The soil health team met to do some strategic planning. Demand for soil health programs has come close to overwhelming soil health's abilities and this will not only help the new program director envision goals, but will help the team in setting priorities and supporting partnerships. Applications for the director position are under review and interviews will soon take place. Thanks to Clancy for letting Water Quality use the January District Training program to talk about poultry litter transport. Great questions were asked from districts that allowed for improvements to the process including a requirement for boards to approve participation in the program like the State Cost-Share Program. Since the training, multiple districts have reached out with questions and requests for customized flyers to advertise the program. Water Quality is working with the Grand River Dam Authority to schedule multiple public meetings in February and March with poultry growers. Information will be given about the Neighbors Helping Neighbors Project and the Litter Transfer Program. Water Quality is pleased to announce a new Water Quality Monitoring Program person Jake Swanson, has started part-time this month. Jake is completing a master's degree in SF Austin and will move to full time in May.

Office of Geographic Information and Technical Services: Mike Sharp, Director, stated that there was a written report in the packet and would be happy to answer any questions. Mr. Sharp recognized Ms. Willoughby for efforts on preparing for GIS Day at the Capitol which takes place on March 9, 2022. Mr. Sharp stated that a proposal has been filed for American Rescue Plan Act funding of \$10.4 million for new aerial photography and LiDAR. Mr. Sharp also noted that Office of Geographic Information and Technical Services would like to acquire new photography for 2023 and 2026. Mr. Sharp mentioned hopes of getting LiDAR data. Mr. Lam and Mr. Sharpe are meeting with Senator Daniels on February 09, 2022. The discussion will be about suggested changes in current Geographic Information Council statues.

Abandoned Mine Lands Reclamation: Robert Toole, Director, stated that a written report was in the Commissioner's packet. Mr. Toole informed the Commissioners of a new initiative launched by Abandoned Mine Lands staff called Hardrock Abandoned Mine Land Reclamation. The Infrastructure Investment and Jobs Act of 2021, signed into law November 15, 2021, authorizes \$1.5 billion to be appropriated to states for Hardrock Abandoned Mine Land Reclamation. Hardrock is anything non-coal that has been mined. With that opportunity on the horizon, Abandoned Mine Lands staff has been directed to focus staff energy and expertise on Hardrock AML Reclamation. Janet Stewart is developing legislation to position Oklahoma Conservation Commission to administer a Hardrock AML Reclamation Program. Mike Sharp has been configuring OKMaps to identify Hardrock mining and relevant parameters that need to be captured for inventory. Dianne Ireton and Kendall Brookins have been developing the database

for the inventory. A workshop is scheduled for February 8, 2022, for a hands-on training of field staff including: Tracy Reeder, Valerie Rogers, and Trampas Tripp to begin inventory efforts using OKMaps. Over 3,700 potential sites have been identified that span statewide in every Conservation District. Conservation Districts will eventually be engaged to identify unknown sites and establish priorities for district of responsibility.

Conservation Programs: Tammy Sawatzky, Director of Conservation Programs reported on the following items:

- Held site showing in Logan County to remove a log jam on Deer Creek; currently getting bids.
- Watershed technicians and aides made up of six-man crew that cleared four sites in Johnston County; in doing so, built rapport with landowners.
 - Watershed work in Seminole County has been postponed due to weather.
- Sending a watershed maintenance team out once a month to assist districts that have made a requests.
- Several counties have submitted requests for operation and management work; Districts are inquiring to see what funding is available.

Assistant Director: Lisa Knauf Owen reported on the following items:

Ms. Owen stated due to inclement weather plans to travel to Topeka, KS for the State Association of Kansas Watersheds meeting was cancelled. Instead, Ms. Owen participated virtually in the Association of Kansas Watershed meeting. Ms. Green has been training districts on 2021 tax preparation over Teams; also, training new hires in Kay Co., Cotton Co., and Konawa Co. Ms. Owen gave a presentation at the North Fork of the Red River feral swine outreach meeting and participated at the prescribed burning meeting in Murray County.

NEXT MEETING

The next regular meeting of the Oklahoma Conservation Commission is scheduled to be held on Monday, March 07, 2022, at the Oklahoma Department of Agriculture Building. 2800 N. Lincoln Blvd., Oklahoma City, Oklahoma at 9:30 a.m.

ADJOURNMENT

There being no further business, Mr. Herriman declared the meeting adjourned at 10:43 a.m.

Approved by the Oklahoma Conservation Commission on March 07, 2022.
Chair

OKLAHOMA CONSERVATION COMMISSION CLAIMS REGISTER BY PROGRAM FOR THE PERIOD OF JANUARY 23, 2022 THROUGH FEBRUARY 21, 2022

VOUCHER	FUND CLASS	DEPT	DATE	AMOUNT	ACCOUNT	SUB	PAYEE
Employee	Withhold	dings/Retire	ement/Insurance				
00065155	19201	3000002	1/27/2022	70,351.35	513250		OKLAHOMA PUBLIC EMPLOYEES RETIREMENT SYS
0065156	19201	3000002	1/27/2022	1,221.00	513250		OKLAHOMA PUBLIC EMPLOYEES RETIREMENT SYS
0065157	19201	3000002	1/27/2022	884.74	513250		OKLAHOMA PUBLIC EMPLOYEES RETIREMENT SYS
0065284	19201	3000002	2/16/2022	2,954.83	513250		OKLAHOMA PUBLIC EMPLOYEES RETIREMENT SYS
0065286	19201	3000002	2/16/2022	15,042.98	513250		OKLAHOMA PUBLIC EMPLOYEES RETIREMENT SYS
065195	25000	3000002	2/3/2022	121,739.12	512120		STATE & EDUC EMPL GRP INS BD
0065285	25000	3000002	2/16/2022	19.84	513250		OKLAHOMA PUBLIC EMPLOYEES RETIREMENT SYS
0065286	25000	3000002	2/16/2022	50,035.10	513250		OKLAHOMA PUBLIC EMPLOYEES RETIREMENT SYS
0065155	70000	3000002	1/27/2022	16,428.36	513250		OKLAHOMA PUBLIC EMPLOYEES RETIREMENT SYS
0065156	70000	3000002	1/27/2022	340.48	513250		OKLAHOMA PUBLIC EMPLOYEES RETIREMENT SYS
0065157	70000	3000002	1/27/2022		513250		OKLAHOMA PUBLIC EMPLOYEES RETIREMENT SYS
065195	70000	3000002	2/3/2022	9,964.96			STATE & EDUC EMPL GRP INS BD
065284	70000	3000002	2/16/2022		513250		OKLAHOMA PUBLIC EMPLOYEES RETIREMENT SYS
065285	70000	3000002	2/16/2022		513250		OKLAHOMA PUBLIC EMPLOYEES RETIREMENT SYS
065286	70000	3000002	2/16/2022	15,222.00			OKLAHOMA PUBLIC EMPLOYEES RETIREMENT SYS
0460262	99400		1/28/2022		633190		UNITED WAY OF CENTRAL OKLAHOMA INC
0460974	99400		1/28/2022		633125		OKLAHOMA PUBLIC EMPLOYEES RETIREMENT SYS
0460976	99400		1/28/2022		633110		WASHINGTON NATIONAL INSURANCE COMPANY
0460976	99400		1/31/2022	, ,	633110		WASHINGTON NATIONAL INSURANCE COMPANY
0460977	99400		2/1/2022	, ,	633190 633190		UNITED WAY OF CENTRAL OKLAHOMA INC
0460977	99400		2/1/2022				UNITED WAY OF CENTRAL OKLAHOMA INC
0460978 0460979	99400 99400		1/28/2022		633190		OKLAHOMA 529 COLLEGE SAVINGS PLAN AMERICAN FAMILY LIFE ASSURANCE CO
0460979	99400		2/1/2022 2/1/2022	, ,	633110 633110		AMERICAN FAMILY LIFE ASSURANCE CO
0460979	99400		1/28/2022		633130		CREDIT UNION ONE OF OKLAHOMA
0460981	99400		2/1/2022		633190		OKLA PUBLIC EMPLOYEES ASSOC
0460981	99400		2/1/2022	• • •	633190		OKLA PUBLIC EMPLOYEES ASSOC
0460981	99400		1/28/2022		633110		NATIONAL FAMILY CARE LIFE INSURANCE CO
0460983	99400		1/28/2022	1,443.00			OKLAHOMAS CREDIT UNION
0461586	99400		1/28/2022	•	633110		WASHINGTON NATIONAL INSURANCE COMPANY
0461587	99400		1/28/2022		633190		UNITED WAY OF CENTRAL OKLAHOMA INC
0461588	99400		1/28/2022		633110		AMERICAN FAMILY LIFE ASSURANCE CO
0461589	99400		1/28/2022		633190		OKLA PUBLIC EMPLOYEES ASSOC
				308,892.99	Employee V	/ithholdings,	/Retirement/Insurance
dministra	ition						
065093	19201	1000001	2/11/2022	3,190.39	531310		OFFICE OF MANAGEMENT & ENTERPRISE SVCS
065094	19201	1000001	1/25/2022	44.25	521120	01	KNAUF OWEN,LISA R
065094	19201	1000001	1/25/2022	94.00	521150	01	KNAUF OWEN,LISA R
0065192	19201	1000001	2/9/2022	1,125.00	519130		OFFICE OF MANAGEMENT & ENTERPRISE SVCS
0065192	19201	1000001	2/9/2022	(1,125.00)	519130		OFFICE OF MANAGEMENT & ENTERPRISE SVCS
065200	19201	1000001	2/7/2022	17.99	541120		AUTHORITY ORDER-PCARD
0065200	19201	1000001	2/7/2022	24.26	536140		AUTHORITY ORDER-PCARD
0065200	19201	1000001	2/7/2022		531250		AUTHORITY ORDER-PCARD
0065200	19201	1000001	2/7/2022		522131		AUTHORITY ORDER-PCARD
0065200	19201	1000001	2/7/2022		522113		AUTHORITY ORDER-PCARD
0065200		1000001	2/7/2022		522110		AUTHORITY ORDER-PCARD
0065210	19201	1000001	2/8/2022		521310	01	GARY CRAWLEY
0065211	19201	1000001	2/8/2022		521310		DAN HERALD
	19201	1000001	2/8/2022	205.92	521310		SCOTTY JOE HERRIMAN
0065214 0065216 0065218	19201	1000001 1000001	2/8/2022 2/8/2022		521310 521310		PHIL E CAMPBELL

00065221	19201	1000001	2/8/2022	100.50	521230	LAM III,JESS W
00065138	40000	1000001	1/31/2022	3,146.21	532110	OFFICE OF MANAGEMENT & ENTERPRISE SVCS
00065200	40000	1000001	2/7/2022	30.70	536140	AUTHORITY ORDER-PCARD
PAYROLL		1000001		43,968.58	511110	DIVISION PAYROLL

52,716.03 Administration

Watershed Operation & Maintenance

00065111	19201	2000001	1/25/2022	156.78	555170		WASHITA COUNTY CONSERVATION DISTRICT
00065114	19201	2000001	1/25/2022	37,267.00	555170		COAL COUNTY CONSERVATION DISTRICT NO 19
00065115	19201	2000001	1/25/2022	14,000.00	555170		GARVIN CONSERVATION DISTRICT
00065116	19201	2000001	1/25/2022	147.50	555170		KIOWA COUNTY CONSERVATION DISTRICT NO 76
00065117	19201	2000001	1/25/2022	314.80	555170		LINCOLN COUNTY CONSERVATION DISTRICT
00065118	19201	2000001	1/25/2022	349.59	555170		SEMINOLE COUNTY CONSERVATION DISTRICT
00065121	19201	2000001	1/25/2022	373.25	555170		ATOKA COUNTY CONSERVATION DISTRICT
00065171	19201	2000001	2/10/2022	10,000.00	555170		OKFUSKEE COUNTY CONSERVATION DISTRICT
00065172	19201	2000001	1/28/2022	4,036.70	555170		GRADY COUNTY CONSERVATION DIST
00065173	19201	2000001	1/28/2022	43,413.42	555170		CUSTER COUNTY CONSERVATION DISTRICT
00065174	19201	2000001	1/28/2022	191.75	555170		OKFUSKEE COUNTY CONSERVATION DISTRICT
00065191	19201	2000001	2/11/2022	212,163.40	546110		CAPITOL IMPROVEMENT AUTHORITY
00065234	19201	2000001	2/8/2022	5,375.00	555170		PAYNE COUNTY CONSERVATION FOUNDATION INC
00065237	19201	2000001	2/8/2022	28,704.00	555170		SEMINOLE COUNTY CONSERVATION DISTRICT
00065238	19201	2000001	2/8/2022	26,987.50	555170		LITTLE RIVER CONSERVATION DISTRICT
00065246	19201	2000001	2/9/2022	41,527.00	555170		MCCLAIN COUNTY CONSERVATION DISTRICT
00065095	24500	2000001	1/25/2022	191.75	521120		PELLEY, JOHNNY H
00065097	24500	2000001	1/25/2022	191.75	521120	01	MOORE,GEORGE F
00065200	24500	2000001	2/7/2022	199.00	531410		AUTHORITY ORDER-PCARD
00065200	24500	2000001	2/7/2022	202.12	531370		AUTHORITY ORDER-PCARD
00065200	24500	2000001	2/7/2022	299.11	531360		AUTHORITY ORDER-PCARD
00065200	24500	2000001	2/7/2022	60.15	531350		AUTHORITY ORDER-PCARD
00065200	24500	2000001	2/7/2022	1,440.00	522131		AUTHORITY ORDER-PCARD
00065223	24500	2000001	2/8/2022	103.25	521120		SAWATZKY,TAMMY L
00065232	40000	2000003	2/8/2022	1,050.00	515540		NORTH FORK OF RED RIVER CONSERVATION
00065233	40000	2000003	2/8/2022	6,605.11	515540		SEQUOYAH COUNTY CONSERVATION DISTRICT
PAYROLL		2000001		55,670.83	511110		DIVISION PAYROLL

491,020.76 Watershed Operation & Maintenance

Field Services

00065096	19201	3000001	1/25/2022	136.68	555170		JACKSON COUNTY CONSERVATION DIST
00065096	19201	3000001	1/25/2022	3,040.21	555170	02	JACKSON COUNTY CONSERVATION DIST
00065096	19201	3000001	1/25/2022	3,784.00	555170	05	JACKSON COUNTY CONSERVATION DIST
00065099	19201	3000001	1/25/2022	2,040.00	555170		SEQUOYAH COUNTY CONSERVATION DISTRICT
00065099	19201	3000001	1/25/2022	2,503.31	555170	01	SEQUOYAH COUNTY CONSERVATION DISTRICT
00065100	19201	3000001	1/25/2022	225.00	555170		ADAIR COUNTY CONSERVATION DISTRICT NO 67
00065100	19201	3000001	1/25/2022	2,858.76	555170	01	ADAIR COUNTY CONSERVATION DISTRICT NO 67
00065100	19201	3000001	1/25/2022	3,461.67	555170	09	ADAIR COUNTY CONSERVATION DISTRICT NO 67
00065101	19201	3000001	1/25/2022	2,511.53	555170	01	ALFALFA COUNTY CONSERVATION DISTRICT
00065102	19201	3000001	1/25/2022	1,115.82	555170		UPPER WASHITA CONSERVATION DISTRICT
00065102	19201	3000001	1/25/2022	2,436.80	555170	01	UPPER WASHITA CONSERVATION DISTRICT
00065102	19201	3000001	1/25/2022	3,137.29	555170	06	UPPER WASHITA CONSERVATION DISTRICT
00065102	19201	3000001	1/25/2022	632.98	555170	12	UPPER WASHITA CONSERVATION DISTRICT
00065103	19201	3000001	1/25/2022	2,844.67	555170	09	BLAINE COUNTY CONSERVATION DISTRICT
00065104	19201	3000001	2/11/2022	286.42	555170		GRANT COUNTY CONSERVATION DISTRICT
00065104	19201	3000001	2/11/2022	2,513.57	555170	01	GRANT COUNTY CONSERVATION DISTRICT
00065104	19201	3000001	2/11/2022	2,410.46	555170	09	GRANT COUNTY CONSERVATION DISTRICT
00065105	19201	3000001	1/25/2022	1,172.60	555170		NOWATA COUNTY CONSERVATION DISTRICT
00065127	19201	3000001	1/25/2022	176.40	555170	93	MURRAY COUNTY CONSERVATION DISTRICT
00065136	19201	3000001	1/25/2022	356.90	555170		WOODS COUNTY CONSERVATION DISTRICT
00065136	19201	3000001	1/25/2022	2,568.67	555170	05	WOODS COUNTY CONSERVATION DISTRICT
00065137	19201	3000001	1/25/2022	170.98	555170		ATOKA COUNTY CONSERVATION DISTRICT
00065137	19201	3000001	1/25/2022	3,192.34	555170	02	ATOKA COUNTY CONSERVATION DISTRICT
00065137	19201	3000001	1/25/2022	2,568.23	555170	07	ATOKA COUNTY CONSERVATION DISTRICT
00065150	19201	3000001	1/26/2022	400.00	555170		PAYNE COUNTY CONSERVATION FOUNDATION INC
00065150	19201	3000001	1/26/2022	2,884.31	555170	05	PAYNE COUNTY CONSERVATION FOUNDATION INC
00065152	19201	3000001	1/26/2022	1,000.00	555170		CHECOTAH CONSERVATION DISTRICT NO 20

00065158	19201	3000001	1/28/2022	2,772.54	555170	05	LOGAN COUNTY CONSERVATION DISTRICT
00065159	19201	3000001	1/28/2022	895.15	555170		WOODWARD COUNTY CONSERVATION DISTRICT
00065159	19201	3000001	1/28/2022	2,455.61		01	WOODWARD COUNTY CONSERVATION DISTRICT
00065160	19201	3000001	1/28/2022	2,865.02		02	COAL COUNTY CONSERVATION DISTRICT NO 19
	19201			·		02	
00065161		3000001	2/2/2022	1,674.15			PITTSBURG COUNTY CONSERVATION DISTRICT
00065161	19201	3000001	2/2/2022	2,592.84		01	PITTSBURG COUNTY CONSERVATION DISTRICT
00065161	19201	3000001	2/2/2022	6,598.05	555170	05	PITTSBURG COUNTY CONSERVATION DISTRICT
00065161	19201	3000001	2/2/2022	3,171.86	555170	08	PITTSBURG COUNTY CONSERVATION DISTRICT
00065161	19201	3000001	2/2/2022	361.70	555170	12	PITTSBURG COUNTY CONSERVATION DISTRICT
00065177	19201	3000001	1/28/2022	300.00	555170		MCINTOSH COUNTY CONSERVATION DISTRICT
00065196	19201	3000001	2/8/2022	230.00	555170		CLEVELAND COUNTY CONSERVATION DISTRICT
00065196	19201	3000001	2/8/2022	3 088 35	555170	02	CLEVELAND COUNTY CONSERVATION DISTRICT
00065197	19201	3000001	2/8/2022	-,	555170	02	HASKELL COUNTY CONSERVATION DISTRICT
						0.4	
00065197	19201	3000001	2/8/2022	2,466.04		01	HASKELL COUNTY CONSERVATION DISTRICT
00065198	19201	3000001	2/8/2022	2,421.05		01	LINCOLN COUNTY CONSERVATION DISTRICT
00065198	19201	3000001	2/8/2022	2,811.63	555170	05	LINCOLN COUNTY CONSERVATION DISTRICT
00065199	19201	3000001	2/8/2022	300.33	555170		WEST CADDO CONSERVATION DISTRICT
00065199	19201	3000001	2/8/2022	5,455.10	555170	05	WEST CADDO CONSERVATION DISTRICT
00065199	19201	3000001	2/8/2022	102.48	555170	91	WEST CADDO CONSERVATION DISTRICT
00065201	19201	3000001	2/7/2022		555170		NORTH CADDO CONSERVATION DISTRICT
00065201	19201	3000001	2/7/2022	2,865.17		01	NORTH CADDO CONSERVATION DISTRICT
				•		01	
00065202	19201	3000001	2/7/2022		555170		GREER COUNTY CONSERVATION DISTRICT
00065202	19201	3000001	2/7/2022	2,941.50		05	GREER COUNTY CONSERVATION DISTRICT
00065202	19201	3000001	2/7/2022	1,049.86	555170	12	GREER COUNTY CONSERVATION DISTRICT
00065203	19201	3000001	2/7/2022	146.92	555170		GREER COUNTY CONSERVATION DISTRICT
00065203	19201	3000001	2/7/2022	2,941.50	555170	05	GREER COUNTY CONSERVATION DISTRICT
00065203	19201	3000001	2/7/2022	1,049.86	555170	12	GREER COUNTY CONSERVATION DISTRICT
00065204	19201	3000001	2/8/2022	1,191.27			SEMINOLE COUNTY CONSERVATION DISTRICT
00065204	19201	3000001	2/8/2022	·	555170	03	SEMINOLE COUNTY CONSERVATION DISTRICT
00065206	19201			•		01	COMANCHE COUNTY CONSERVATION DISTRICT
		3000001	2/8/2022	•	555170		
00065206	19201	3000001	2/8/2022	3,436.86		05	COMANCHE COUNTY CONSERVATION DISTRICT
00065207	19201	3000001	2/8/2022	41.73	555170		CHEROKEE COUNTY CONSERVATION DISTRICT
00065207	19201	3000001	2/8/2022	3,271.39	555170	08	CHEROKEE COUNTY CONSERVATION DISTRICT
00065207	19201	3000001	2/8/2022	2,682.09	555170	08	CHEROKEE COUNTY CONSERVATION DISTRICT
00065208	19201	3000001	2/8/2022	475.00	555170		MURRAY COUNTY CONSERVATION DISTRICT
00065208	19201	3000001	2/8/2022	3,675.70	555170	02	MURRAY COUNTY CONSERVATION DISTRICT
00065208	19201	3000001	2/8/2022	3,575.75		06	MURRAY COUNTY CONSERVATION DISTRICT
00065209	19201	3000001	2/8/2022	•	555170	00	MUSKOGEE COUNTY CONSERVATION DISTRICT
						0.4	
00065209	19201	3000001	2/8/2022	2,644.53		01	MUSKOGEE COUNTY CONSERVATION DISTRICT
00065212	19201	3000001	2/8/2022		555170		TALIHINA CONSERVATION DISTRICT
00065212	19201	3000001	2/8/2022	4,382.79	555170	05	TALIHINA CONSERVATION DISTRICT
00065213	19201	3000001	2/8/2022	152.68	555170		HARMON COUNTY CONSERVATION DISTRICT
00065213	19201	3000001	2/8/2022	2,703.29	555170	01	HARMON COUNTY CONSERVATION DISTRICT
00065213	19201	3000001	2/8/2022	5,078.68	555170	05	HARMON COUNTY CONSERVATION DISTRICT
00065215	19201	3000001	2/8/2022	439.74	555170		HARMON COUNTY CONSERVATION DISTRICT
00065215	19201	3000001	2/8/2022	2,703.29		01	HARMON COUNTY CONSERVATION DISTRICT
		3000001		·	555170		
00065215	19201		2/8/2022	•		05	HARMON COUNTY CONSERVATION DISTRICT
00065217	19201	3000001	2/8/2022		555170		HARMON COUNTY CONSERVATION DISTRICT
00065217	19201	3000001	2/8/2022	2,703.29		01	HARMON COUNTY CONSERVATION DISTRICT
00065217	19201	3000001	2/8/2022	2,925.68	555170	05	HARMON COUNTY CONSERVATION DISTRICT
00065219	19201	3000001	2/8/2022	141.24	555170		HARMON COUNTY CONSERVATION DISTRICT
00065219	19201	3000001	2/8/2022	2,703.29	555170	01	HARMON COUNTY CONSERVATION DISTRICT
00065219	19201	3000001	2/8/2022	2,925.68	555170	05	HARMON COUNTY CONSERVATION DISTRICT
00065220	19201	3000001	2/8/2022	•	555170		PUSHMATAHA CONSERVATION DISTRICT NO 44
00065220	19201	3000001	2/8/2022	2,689.44		08	PUSHMATAHA CONSERVATION DISTRICT NO 44
				·			
00065220	19201	3000001	2/8/2022	3,240.38		08	PUSHMATAHA CONSERVATION DISTRICT NO 44
00065222	19201	3000001	2/8/2022		555170		MAJOR COUNTY CONSERVATION DISTRICT
00065222	19201	3000001	2/8/2022	3,419.21	555170	02	MAJOR COUNTY CONSERVATION DISTRICT
00065222	19201	3000001	2/8/2022	3,403.93	555170	08	MAJOR COUNTY CONSERVATION DISTRICT
00065224	19201	3000001	2/8/2022	3,064.78	555170	08	GARFIELD CO CONSERVATION DISTRICT
00065224	19201	3000001	2/8/2022		555170	12	GARFIELD CO CONSERVATION DISTRICT
00065226	19201	3000001	2/8/2022	•	555170		TILLMAN COUNTY CONSERVATION DISTRICT
00065226	19201	3000001	2/8/2022		555170	02	TILLMAN COUNTY CONSERVATION DISTRICT
				•		UZ	
00065227	19201	3000001	2/8/2022		555170		TULSA COUNTY CONSERVATION DISTRICT
00065227	19201	3000001	2/8/2022		555170		TULSA COUNTY CONSERVATION DISTRICT
00065227	19201	3000001	2/8/2022	3,053.52	555170	01	TULSA COUNTY CONSERVATION DISTRICT
00065228	19201	3000001	2/8/2022	920.88	555170		OKMULGEE COUNTY CONSERVATION DISTRICT
00065228	19201	3000001	2/8/2022	2,758.75	555170	01	OKMULGEE COUNTY CONSERVATION DISTRICT

00065228	19201	3000001	2/8/2022	2,744.79	555170	11	OKMULGEE COUNTY CONSERVATION DISTRICT
00065229	19201	3000001	2/8/2022	277.29	555170	91	MURRAY COUNTY CONSERVATION DISTRICT
00065240	19201	3000001	2/8/2022	400.00	555170		CREEK COUNTY CONSERVATION DISTRICT
00065240	19201	3000001	2/8/2022	3,280.07	555170	02	CREEK COUNTY CONSERVATION DISTRICT
00065240	19201	3000001	2/8/2022	2,599.54		09	CREEK COUNTY CONSERVATION DISTRICT
00065256	19201	3000001	2/17/2022	·	555170	03	LOVE COUNTY CONSERVATION DISTRICT
00065256	19201	3000001	2/17/2022		555170	01	LOVE COUNTY CONSERVATION DISTRICT
00065256	19201	3000001	2/17/2022	17,655.31		05	LOVE COUNTY CONSERVATION DISTRICT
00065257	19201	3000001		·	555170	03	PAWNEE COUNTY CONSERVATION DISTRICT
			2/10/2022			0.4	
00065257	19201	3000001	2/10/2022	-,	555170	01	PAWNEE COUNTY CONSERVATION DISTRICT
00065258	19201	3000001	2/10/2022		555170		ARBUCKLE CONSERVATION DISTRICT
00065258	19201	3000001	2/10/2022	3,187.65		06	ARBUCKLE CONSERVATION DISTRICT
00065258	19201	3000001	2/10/2022	·	555170	08	ARBUCKLE CONSERVATION DISTRICT
00065259	19201	3000001	2/10/2022	2,607.61		01	KAY COUNTY CONSERVATION DISTRICT
00065259	19201	3000001	2/10/2022	3,426.04	555170	07	KAY COUNTY CONSERVATION DISTRICT
00065259	19201	3000001	2/10/2022	2,883.77	555170	08	KAY COUNTY CONSERVATION DISTRICT
00065260	19201	3000001	2/10/2022	707.36	555170		KONAWA CONSERVATION DISTRICT
00065260	19201	3000001	2/10/2022	1,404.36	555170	12	KONAWA CONSERVATION DISTRICT
00065261	19201	3000001	2/10/2022	151.20	555170	91	WASHITA COUNTY CONSERVATION DISTRICT
00065262	19201	3000001	2/10/2022	92.42	555170		SEQUOYAH COUNTY CONSERVATION DISTRICT
00065262	19201	3000001	2/10/2022	2,691.57	555170	01	SEQUOYAH COUNTY CONSERVATION DISTRICT
00065263	19201	3000001	2/10/2022	2,613.41	555170	01	TEXAS COUNTY CONSERVATION DISTRICT
00065264	19201	3000001	2/10/2022	2,504.72		09	LATIMER COUNTY CONSERVATION DISTRICT
00065265	19201	3000001	2/10/2022	·	555170		STEPHENS COUNTY CONSERVATION DISTRICT
00065265	19201	3000001	2/10/2022		555170	02	STEPHENS COUNTY CONSERVATION DISTRICT
00065265	19201	3000001	2/10/2022	3,671.15		05	STEPHENS COUNTY CONSERVATION DISTRICT
00065266	19201	3000001	2/10/2022	·	555170	03	JOHNSTON COUNTY CONSERVATION DISTRICT
00065266	19201	3000001	2/10/2022		555170	01	JOHNSTON COUNTY CONSERVATION DISTRICT
00065269	19201	3000001		•	555170	01	DEER CREEK CONSERVATION DISTRICT
00065269	19201		2/10/2022			05	DEER CREEK CONSERVATION DISTRICT
		3000001	2/10/2022	•	555170	05	
00065289	19201	3000001	2/16/2022		555170	00	WASHITA COUNTY CONSERVATION DISTRICT
00065289	19201	3000001	2/16/2022	2,606.37		09	WASHITA COUNTY CONSERVATION DISTRICT
00065289	19201	3000001	2/16/2022	•	555170	11	WASHITA COUNTY CONSERVATION DISTRICT
00065290	19201	3000001	2/16/2022		555170		ATOKA COUNTY CONSERVATION DISTRICT
00065290	19201	3000001	2/16/2022	5,452.21		02	ATOKA COUNTY CONSERVATION DISTRICT
00065290	19201	3000001	2/16/2022	2,782.99		07	ATOKA COUNTY CONSERVATION DISTRICT
00065291	19201	3000001	2/16/2022	1,203.62			DEWEY COUNTY CONSERVATION DISTRICT
00065291	19201	3000001	2/16/2022	3,067.04		05	DEWEY COUNTY CONSERVATION DISTRICT
00065291	19201	3000001	2/16/2022	2,960.57		80	DEWEY COUNTY CONSERVATION DISTRICT
00065292	19201	3000001	2/16/2022	460.00	555170		WAGONER COUNTY CONSERVATION DIST NO 22
00065292	19201	3000001	2/16/2022	3,275.58	555170	06	WAGONER COUNTY CONSERVATION DIST NO 22
00065292	19201	3000001	2/16/2022	3,865.97	555170	08	WAGONER COUNTY CONSERVATION DIST NO 22
00065293	19201	3000001	2/16/2022	442.56	555170		HUGHES COUNTY CONSERVATION DIST
00065293	19201	3000001	2/16/2022	3,469.17	555170	80	HUGHES COUNTY CONSERVATION DIST
00065293	19201	3000001	2/16/2022	509.18	555170	12	HUGHES COUNTY CONSERVATION DIST
00065294	19201	3000001	2/16/2022	454.99	555170		OTTAWA COUNTY CONSERVATION DISTRICT
00065294	19201	3000001	2/16/2022	3,359.73	555170	02	OTTAWA COUNTY CONSERVATION DISTRICT
00065295	19201	3000001	2/18/2022	1,434.75	555170		PITTSBURG COUNTY CONSERVATION DISTRICT
00065295	19201	3000001	2/18/2022	•	555170	01	PITTSBURG COUNTY CONSERVATION DISTRICT
00065295	19201	3000001	2/18/2022	3,987.75		05	PITTSBURG COUNTY CONSERVATION DISTRICT
00065295	19201	3000001	2/18/2022	3,372.43		08	PITTSBURG COUNTY CONSERVATION DISTRICT
00065296	19201	3000001	2/16/2022		555170	00	MCCLAIN COUNTY CONSERVATION DISTRICT
00065296	19201	3000001	2/16/2022	6,556.61		02	MCCLAIN COUNTY CONSERVATION DISTRICT
00065296	19201	3000001	2/16/2022	·	555170	06	MCCLAIN COUNTY CONSERVATION DISTRICT
	19201		2/16/2022			00	
00065297		3000001			555170	OF	WOODS COUNTY CONSERVATION DISTRICT
00065297	19201	3000001	2/16/2022	2,452.18		05	WOODS COUNTY CONSERVATION DISTRICT
00065298	19201	3000001	2/16/2022		555170		NOBLE COUNTY CONSERVATION DISTRICT
00065298	19201	3000001	2/16/2022	2,696.58		01	NOBLE COUNTY CONSERVATION DISTRICT
00065298	19201	3000001	2/16/2022	3,200.41		06	NOBLE COUNTY CONSERVATION DISTRICT
00065299	19201	3000001	2/16/2022	1,990.60			OKLAHOMA COUNTY CONSERVATION DISTRICT
00065299	19201	3000001	2/16/2022	2,971.98		08	OKLAHOMA COUNTY CONSERVATION DISTRICT
00065300	19201	3000001	2/16/2022		555170		KIOWA COUNTY CONSERVATION DISTRICT NO 76
00065300	19201	3000001	2/16/2022	2,693.05	555170	05	KIOWA COUNTY CONSERVATION DISTRICT NO 76
00065300	19201	3000001	2/16/2022	3,979.86	555170	06	KIOWA COUNTY CONSERVATION DISTRICT NO 76
00065301	19201	3000001	2/16/2022	378.79	555170		WOODWARD COUNTY CONSERVATION DISTRICT
00065301	19201	3000001	2/16/2022	2,643.88	555170	01	WOODWARD COUNTY CONSERVATION DISTRICT
00065302	19201	3000001	2/16/2022	331.30	555170		BRYAN CONSERVATION DISTRICT
00065302	19201	3000001	2/16/2022	2,698.79	555170	08	BRYAN CONSERVATION DISTRICT

00065302	19201	3000001	2/16/2022	97.69	555170	12	BRYAN CONSERVATION DISTRICT
00065303	19201	3000001	2/17/2022	105.66	555170		GARVIN CONSERVATION DISTRICT
00065303	19201	3000001	2/17/2022	2,628.39	555170	01	GARVIN CONSERVATION DISTRICT
00065303	19201	3000001	2/17/2022	3,204.89	555170	06	GARVIN CONSERVATION DISTRICT
00065304	19201	3000001	2/17/2022	2,451.98	555170	01	KIAMICHI CONSERVATION DISTRICT
00065304	19201	3000001	2/17/2022	3,278.23	555170	05	KIAMICHI CONSERVATION DISTRICT
00065305	19201	3000001	2/17/2022	2,296.78	555170	01	KIAMICHI CONSERVATION DISTRICT
00065305	19201	3000001	2/17/2022	3,465.48	555170	05	KIAMICHI CONSERVATION DISTRICT
00065306	19201	3000001	2/17/2022	2,653.14	555170	01	HASKELL COUNTY CONSERVATION DISTRICT
00065307	19201	3000001	2/17/2022	3,415.26	555170	02	KINGFISHER COUNTY CONSERVATION DISTRICT
00065307	19201	3000001	2/17/2022	3,262.11		08	KINGFISHER COUNTY CONSERVATION DISTRICT
00065308	19201	3000001	2/17/2022	2,993.84	555170	01	HARPER COUNTY CONSERVATION DISTRICT
00065308	19201	3000001	2/17/2022		555170	12	HARPER COUNTY CONSERVATION DISTRICT
00065309	19201	3000001	2/17/2022	2,699.40		01	ALFALFA COUNTY CONSERVATION DISTRICT
00065310	19201	3000001	2/17/2022	3,163.94			OKLAHOMA COUNTY CONSERVATION DISTRICT
00065311	19201	3000001	2/17/2022	2,883.77		07	KAY COUNTY CONSERVATION DISTRICT
00065311	19201	3000001	2/17/2022	3,426.04		08	KAY COUNTY CONSERVATION DISTRICT
00065312	19201	3000001	2/17/2022	2,772.33		09	SHAWNEE CONSERVATION DISTRICT
00065312	19201	3000001	2/17/2022	1,282.24		12	SHAWNEE CONSERVATION DISTRICT
00065313	19201	3000001	2/17/2022	2,641.27		02	ELLIS COUNTY CONSERVATION DISTRICT
00065313	19201	3000001	2/17/2022		555170	12	ELLIS COUNTY CONSERVATION DISTRICT
00065315 00065315	19201	3000001	2/18/2022		555170		TULSA COUNTY CONSERVATION DISTRICT
	19201	3000001	2/18/2022		555170	01	TULSA COUNTY CONSERVATION DISTRICT
00065315	19201	3000001	2/18/2022	7,022.07		01	TULSA COUNTY CONSERVATION DISTRICT UPPER WASHITA CONSERVATION DISTRICT
00065316 00065316	19201 19201	3000001 3000001	2/18/2022	2,625.64	555170	01	UPPER WASHITA CONSERVATION DISTRICT
00065316	19201	3000001	2/18/2022 2/18/2022	3,380.45		06	UPPER WASHITA CONSERVATION DISTRICT
00065316	19201	3000001	2/18/2022	,	555170	12	UPPER WASHITA CONSERVATION DISTRICT
00065317	19201	3000001	2/18/2022	6,494.22		05	SOUTH CADDO CONS DISTRICT
00065318	19201	3000001	2/18/2022	2,700.33		01	GRANT COUNTY CONSERVATION DISTRICT
00065318	19201	3000001	2/18/2022	2,598.73		09	GRANT COUNTY CONSERVATION DISTRICT
00065319	19201	3000001	2/18/2022	2,567.64		01	NORTH FORK OF RED RIVER CONSERVATION
00065319	19201	3000001	2/18/2022	2,908.57		08	NORTH FORK OF RED RIVER CONSERVATION
00065319	19201	3000001	2/18/2022		555170	12	NORTH FORK OF RED RIVER CONSERVATION
00065320	19201	3000001	2/18/2022	1,030.00			PAYNE COUNTY CONSERVATION FOUNDATION INC
00065320	19201	3000001	2/18/2022	3,071.56		05	PAYNE COUNTY CONSERVATION FOUNDATION INC
00065321	19201	3000001	2/18/2022	4,849.42		09	BLAINE COUNTY CONSERVATION DISTRICT
00065322	19201	3000001	2/18/2022	3,366.18	555170	05	CRAIG COUNTY CONSERVATION DISTRICT
00065322	19201	3000001	2/18/2022	2,674.64	555170	07	CRAIG COUNTY CONSERVATION DISTRICT
00065323	19201	3000001	2/18/2022	3,026.82	555170	01	MCINTOSH COUNTY CONSERVATION DISTRICT
00065324	19201	3000001	2/18/2022	412.02	555170		OKFUSKEE COUNTY CONSERVATION DISTRICT
00065324	19201	3000001	2/18/2022	2,846.20	555170	01	OKFUSKEE COUNTY CONSERVATION DISTRICT
00065324	19201	3000001	2/18/2022	3,584.10	555170	06	OKFUSKEE COUNTY CONSERVATION DISTRICT
00065325	19201	3000001	2/18/2022	2,492.00	555170		CUSTER COUNTY CONSERVATION DISTRICT
00065325	19201	3000001	2/18/2022	3,075.14	555170	02	CUSTER COUNTY CONSERVATION DISTRICT
00065325	19201	3000001	2/18/2022	2,876.78	555170	05	CUSTER COUNTY CONSERVATION DISTRICT
00065326	19201	3000001	2/18/2022	2,045.35	555170	02	CUSTER COUNTY CONSERVATION DISTRICT
00065326	19201	3000001	2/18/2022	1,143.24	555170	05	CUSTER COUNTY CONSERVATION DISTRICT
00065327	19201	3000001	2/18/2022	667.00	555170		LEFLORE COUNTY CONSERVATION DISTRICT
00065327	19201	3000001	2/18/2022	3,314.47	555170	02	LEFLORE COUNTY CONSERVATION DISTRICT
00065327	19201	3000001	2/18/2022		555170	12	LEFLORE COUNTY CONSERVATION DISTRICT
00065328	19201	3000001	2/18/2022	1,703.18			NOWATA COUNTY CONSERVATION DISTRICT
00065184	24500	3000001	1/28/2022	4,760.00			PAWNEE COUNTY CONSERVATION DISTRICT
00065099	40000	3000001	1/25/2022		555170	86	SEQUOYAH COUNTY CONSERVATION DISTRICT
00065100	40000	3000001	1/25/2022		555170	86	ADAIR COUNTY CONSERVATION DISTRICT NO 67
00065101	40000	3000001	1/25/2022		555170	86	ALFALFA COUNTY CONSERVATION DISTRICT
00065107	40000	3000001	1/25/2022	2,000.00			MCINTOSH COUNTY CONSERVATION DISTRICT
00065108	40000	3000001	1/25/2022	2,000.00			MAJOR COUNTY CONSERVATION DISTRICT
00065109	40000	3000001	1/25/2022	1,000.00			MCCLAIN COUNTY CONSERVATION DISTRICT
00065113	40000	3000001	1/25/2022	1,000.00			SEMINOLE COUNTY CONSERVATION DISTRICT
00065128	40000	3000001	1/25/2022	2,000.00			LATIMER COUNTY CONSERVATION DISTRICT
00065129	40000	3000001	1/25/2022	2,000.00			MURRAY COUNTY CONSERVATION DISTRICT
00065130	40000	3000001	1/25/2022	1,000.00		9.6	OTTAWA COUNTY CONSERVATION DISTRICT
00065136	40000	3000001	1/25/2022		555170	86 86	WOODS COUNTY CONSERVATION DISTRICT
00065137	40000	3000001	1/25/2022		555170	86	ATOKA COUNTY CONSERVATION DISTRICT
00065143	40000	3000001	1/26/2022	2,000.00			WASHITA COUNTY CONSERVATION DISTRICT
00065146	40000	3000001	1/26/2022	2,041.30	313540		NORTH FORK OF RED RIVER CONSERVATION
00065150	40000	3000001	1/26/2022	120 92	555170	86	PAYNE COUNTY CONSERVATION FOUNDATION INC

00065154	40000	3000001	1/26/2022	2,000.00	EEE170		PAYNE COUNTY CONSERVATION FOUNDATION INC
00065158	40000	3000001	1/28/2022	•	555170	86	LOGAN COUNTY CONSERVATION POUNDATION INC
00065159	40000	3000001	1/28/2022		555170	86	WOODWARD COUNTY CONSERVATION DISTRICT
00065176	40000	3000001	1/28/2022	2,000.00		80	ADAIR COUNTY CONSERVATION DISTRICT NO 67
00065181	40000	3000001	1/28/2022	1,000.00			JEFFERSON COUNTY CONSERVATION DIST
00065181	40000	3000001	1/28/2022	2,000.00			JACKSON COUNTY CONSERVATION DIST
00065185	40000	3000001	1/28/2022	2,464.38			NORTH FORK OF RED RIVER CONSERVATION
00065196	40000	3000001	2/8/2022	·	555170	86	CLEVELAND COUNTY CONSERVATION DISTRICT
00065197	40000	3000001	2/8/2022		555170	86	HASKELL COUNTY CONSERVATION DISTRICT
00065198	40000	3000001	2/8/2022		555170	86	LINCOLN COUNTY CONSERVATION DISTRICT
00065198	40000	3000001	2/8/2022		555170	86	WEST CADDO CONSERVATION DISTRICT
00065199	40000	3000001	2/7/2022		555170	86	NORTH CADDO CONSERVATION DISTRICT
					555170		
00065202 00065203	40000 40000	3000001 3000001	2/7/2022		555170	86	GREER COUNTY CONSERVATION DISTRICT
			2/7/2022			86	GREER COUNTY CONSERVATION DISTRICT
00065204	40000	3000001	2/8/2022		555170	86	SEMINOLE COUNTY CONSERVATION DISTRICT
00065206	40000	3000001	2/8/2022		555170	86	COMANCHE COUNTY CONSERVATION DISTRICT
00065209	40000	3000001	2/8/2022		555170	86	MUSKOGEE COUNTY CONSERVATION DISTRICT
00065222	40000	3000001	2/8/2022		555170	86	MAJOR COUNTY CONSERVATION DISTRICT
00065240	40000	3000001	2/8/2022		555170	86	CREEK COUNTY CONSERVATION DISTRICT
00065241	40000	3000001	2/8/2022	2,000.00			LEFLORE COUNTY CONSERVATION DISTRICT
00065242	40000	3000001	2/8/2022	2,000.00			STEPHENS COUNTY CONSERVATION DISTRICT
00065256	40000	3000001	2/17/2022		555170	86	LOVE COUNTY CONSERVATION DISTRICT
00065265	40000	3000001	2/10/2022		555170	86	STEPHENS COUNTY CONSERVATION DISTRICT
00065266	40000	3000001	2/10/2022		555170	86	JOHNSTON COUNTY CONSERVATION DISTRICT
00065292	40000	3000001	2/16/2022		555170	86	WAGONER COUNTY CONSERVATION DIST NO 22
00065293	40000	3000001	2/16/2022		555170	86	HUGHES COUNTY CONSERVATION DIST
00065295	40000	3000001	2/18/2022		555170	86	PITTSBURG COUNTY CONSERVATION DISTRICT
00065296	40000	3000001	2/16/2022		555170	86	MCCLAIN COUNTY CONSERVATION DISTRICT
00065297	40000	3000001	2/16/2022		555170	86	WOODS COUNTY CONSERVATION DISTRICT
00065300	40000	3000001	2/16/2022		555170	86	KIOWA COUNTY CONSERVATION DISTRICT NO 76
00065302	40000	3000001	2/16/2022		555170	86	BRYAN CONSERVATION DISTRICT
00065304	40000	3000001	2/17/2022		555170	86	KIAMICHI CONSERVATION DISTRICT
00065315	40000	3000001	2/18/2022		555170	86	TULSA COUNTY CONSERVATION DISTRICT
00065316	40000	3000001	2/18/2022		555170	86	UPPER WASHITA CONSERVATION DISTRICT
00065317	40000	3000001	2/18/2022		555170	86	SOUTH CADDO CONS DISTRICT
00065318	40000	3000001	2/18/2022		555170	86	GRANT COUNTY CONSERVATION DISTRICT
00065319	40000	3000001	2/18/2022		555170	86	NORTH FORK OF RED RIVER CONSERVATION
00065321	40000	3000001	2/18/2022		555170	86	BLAINE COUNTY CONSERVATION DISTRICT
00065324	40000	3000001	2/18/2022	139.83	555170	86	OKFUSKEE COUNTY CONSERVATION DISTRICT
00065328	40000	3000001	2/18/2022	139.83	555170	86	NOWATA COUNTY CONSERVATION DISTRICT
00065200	19201	3000005	2/7/2022	89.50	531250		AUTHORITY ORDER-PCARD
00065200	40000	3000005	2/7/2022	1,250.00	541260		AUTHORITY ORDER-PCARD
00065200	40000	3000005	2/7/2022	780.00	537170		AUTHORITY ORDER-PCARD
00065200	40000	3000005	2/7/2022	398.28	531130		AUTHORITY ORDER-PCARD
PAYROLL		3000005		15,908.11	5	11110	DIVISION PAYROLL

532,718.44 Field Services

Abandoned Mine Land Reclamation

00065126	40000	4000005	1/25/2022	4,528.70	555170	ROGERS COUNTY CONSERVATION DISTRICT
00065149	40000	4000005	1/26/2022	7,267.51	513250	OKLAHOMA PUBLIC EMPLOYEES RETIREMENT SYS
00065153	40000	4000005	1/26/2022	62.60	555170	ROGERS COUNTY CONSERVATION DISTRICT
00065231	40000	4000005	2/8/2022	8,453.50	555170	HASKELL COUNTY CONSERVATION DISTRICT
PAYROLL		4000001		31,580.15	511110	DIVISION PAYROLL
PAYROLL		4000005		23,339.96	511110	DIVISION PAYROLL

75,232.42 Abandoned Mine Land Reclamation

Water Quality

00065106	24500	5000001	1/25/2022	1,266.47	555170		CREEK COUNTY CONSERVATION DISTRICT
00065124	24500	5000001	1/25/2022	750.00	555170		GRANT COUNTY CONSERVATION DISTRICT
00065125	24500	5000001	2/2/2022	5,000.00	555170		GRANT COUNTY CONSERVATION DISTRICT
00065270	24500	5000001	2/15/2022	5,600.00	545110		OKLAHOMA ASSOC OF CONSERVATION DISTRICTS
00065271	24500	5000001	2/15/2022	5,600.00	545110		OKLAHOMA ASSOC OF CONSERVATION DISTRICTS
00064945	40000	5000001	2/9/2022	106.52	521110	01	GRZESKIEWICZ,MEGAN
00065123	40000	5000001	2/2/2022	400.00	555170		NORTH CADDO CONSERVATION DISTRICT

00065194	40000	5000001	2/2/2022	780.00	522150		MIDWEST SHOWS INC
00065200	40000	5000001	2/7/2022		533120		AUTHORITY ORDER-PCARD
00065200	40000	5000001	2/7/2022		537190		AUTHORITY ORDER-PCARD
00065200	40000	5000001	2/7/2022	2,310.00			AUTHORITY ORDER-PCARD
00065200	40000	5000001		,	522130		AUTHORITY ORDER-PCARD
			2/7/2022				
00065200	40000	5000001	2/7/2022		522130		AUTHORITY ORDER-PCARD
00065200	40000	5000001	2/7/2022		531260		AUTHORITY ORDER-PCARD
00065200	40000	5000001	2/7/2022	583.00	515660		AUTHORITY ORDER-PCARD
00065200	40000	5000001	2/7/2022	88.00	522131		AUTHORITY ORDER-PCARD
00065200	40000	5000001	2/7/2022	(34.92)	542120		AUTHORITY ORDER-PCARD
00065200	40000	5000001	2/7/2022	314.84	541110		AUTHORITY ORDER-PCARD
00065200	40000	5000001	2/7/2022	1,017.60	537190		AUTHORITY ORDER-PCARD
00065200	40000	5000001	2/7/2022	21.16	536140		AUTHORITY ORDER-PCARD
00065200	40000	5000001	2/7/2022	38.97	533180		AUTHORITY ORDER-PCARD
00065200	40000	5000001	2/7/2022	62.60	531130		AUTHORITY ORDER-PCARD
00065200	40000	5000001	2/7/2022	26.46	531110		AUTHORITY ORDER-PCARD
00065205	40000	5000001	2/8/2022	1,266.47	555170		CREEK COUNTY CONSERVATION DISTRICT
00065230	40000	5000001	2/17/2022	400.00	555170		NORTH CADDO CONSERVATION DISTRICT
00065272	40000	5000001	2/11/2022	1,096.16	533180		HACH COMPANY
00065274	40000	5000001	2/11/2022	515.45	533180		HACH COMPANY
00065277	40000	5000001	2/15/2022	1,000.00	555170		OKLAHOMA COUNTY CONSERVATION DISTRICT
00065098	40000	5000002	1/25/2022	91.50	521120	01	TRAMELL, BROOKS K
00065225	40000	5000002	2/8/2022	91.50	521120		TRAMELL, BROOKS K
Payroll		5000001		170,990.05	511110		DIVISION PAYROLL
Payroll		5000002		15,313.30	511110		DIVISION PAYROLL

216,184.90 Water Quality

Cost Share - Locally Led

00065110	25000	5000004	1/25/2022	3,610.89	555170	CANEY VALLEY CONSERVATION DISTRICT
00065112	25000	5000004	1/25/2022	5,000.00	555170	TULSA COUNTY CONSERVATION DISTRICT
00065119	25000	5000004	1/25/2022	2,110.10	555170	LINCOLN COUNTY CONSERVATION DISTRICT
00065120	25000	5000004	1/25/2022	5,000.00	555170	LINCOLN COUNTY CONSERVATION DISTRICT
00065122	25000	5000004	1/25/2022	788.26	555170	NORTH FORK OF RED RIVER CONSERVATION
00065131	25000	5000004	1/25/2022	1,200.00	555170	MURRAY COUNTY CONSERVATION DISTRICT
00065132	25000	5000004	1/25/2022	7,075.93	555170	OKLAHOMA COUNTY CONSERVATION DISTRICT
00065133	25000	5000004	1/25/2022	3,663.88	555170	OKLAHOMA COUNTY CONSERVATION DISTRICT
00065134	25000	5000004	1/25/2022	1,746.23	555170	WASHITA COUNTY CONSERVATION DISTRICT
00065135	25000	5000004	1/25/2022	3,000.00	555170	HARPER COUNTY CONSERVATION DISTRICT
00065139	25000	5000004	1/26/2022	4,000.00	555170	SEMINOLE COUNTY CONSERVATION DISTRICT
00065140	25000	5000004	1/26/2022	4,000.00	555170	SEMINOLE COUNTY CONSERVATION DISTRICT
00065141	25000	5000004	1/26/2022	3,000.00	555170	TALIHINA CONSERVATION DISTRICT
00065142	25000	5000004	1/26/2022	3,000.00	555170	WASHITA COUNTY CONSERVATION DISTRICT
00065144	25000	5000004	1/26/2022	3,000.00	555170	MAYES COUNTY CONSERVATION DISTRICT
00065145	25000	5000004	1/26/2022	13,606.35	555170	PAYNE COUNTY CONSERVATION FOUNDATION INC
00065147	25000	5000004	1/26/2022	2,500.00	555170	OKFUSKEE COUNTY CONSERVATION DISTRICT
00065148	25000	5000004	1/26/2022	1,000.00	555170	MAYES COUNTY CONSERVATION DISTRICT
00065151	25000	5000004	1/26/2022	4,000.00	555170	CREEK COUNTY CONSERVATION DISTRICT
00065162	25000	5000004	1/28/2022	2,827.50	555170	NOWATA COUNTY CONSERVATION DISTRICT
00065163	25000	5000004	1/28/2022	2,500.00	555170	OKFUSKEE COUNTY CONSERVATION DISTRICT
00065164	25000	5000004	1/28/2022	2,511.08	555170	PONTOTOC COUNTY C D
00065165	25000	5000004	1/28/2022	3,899.35	555170	ELLIS COUNTY CONSERVATION DISTRICT
00065166	25000	5000004	1/28/2022	5,000.00	555170	KONAWA CONSERVATION DISTRICT
00065167	25000	5000004	1/28/2022	2,500.00	555170	KONAWA CONSERVATION DISTRICT
00065168	25000	5000004	1/28/2022	5,000.00	555170	BEAVER COUNTY CONSERVATION DISTRICT
00065169	25000	5000004	1/28/2022	4,000.00	555170	NORTH CADDO CONSERVATION DISTRICT
00065170	25000	5000004	1/28/2022	3,000.00	555170	HARPER COUNTY CONSERVATION DISTRICT
00065178	25000	5000004	1/28/2022	3,000.00	555170	HARPER COUNTY CONSERVATION DISTRICT
00065179	25000	5000004	1/28/2022	2,805.00	555170	HARPER COUNTY CONSERVATION DISTRICT
00065180	25000	5000004	1/28/2022	1,644.75	555170	UPPER WASHITA CONSERVATION DISTRICT
00065183	25000	5000004	1/28/2022	3,000.00	555170	LOVE COUNTY CONSERVATION DISTRICT
00065186	25000	5000004	1/28/2022	5,000.00	555170	ADAIR COUNTY CONSERVATION DISTRICT NO 67
00065187	25000	5000004	1/28/2022	3,874.24	555170	WOODWARD COUNTY CONSERVATION DISTRICT
00065188	25000	5000004	1/28/2022	5,720.98		GRANT COUNTY CONSERVATION DISTRICT
00065189	25000	5000004	1/28/2022	2,000.00	555170	COAL COUNTY CONSERVATION DISTRICT NO 19
00065190	25000	5000004	1/28/2022	5,567.00	555170	PAYNE COUNTY CONSERVATION FOUNDATION INC
00065235	25000	5000004	2/8/2022	5,000.00	555170	CHECOTAH CONSERVATION DISTRICT NO 20

00065239	25000	5000004	2/8/2022	7,500.00	555170	STEPHENS COUNTY CONSERVATION DISTRICT
00065243	25000	5000004	2/8/2022	4,000.00	555170	SEMINOLE COUNTY CONSERVATION DISTRICT
00065244	25000	5000004	2/8/2022	4,000.00	555170	SEMINOLE COUNTY CONSERVATION DISTRICT
00065245	25000	5000004	2/8/2022	2,909.98	555170	CRAIG COUNTY CONSERVATION DISTRICT
00065247	25000	5000004	2/9/2022	5,000.00	555170	ATOKA COUNTY CONSERVATION DISTRICT
00065249	25000	5000004	2/9/2022	3,000.00	555170	OKMULGEE COUNTY CONSERVATION DISTRICT
00065250	25000	5000004	2/9/2022	5,000.00	555170	PITTSBURG COUNTY CONSERVATION DISTRICT
00065251	25000	5000004	2/9/2022	3,000.00	555170	LATIMER COUNTY CONSERVATION DISTRICT
00065252	25000	5000004	2/9/2022	4,000.00	555170	CREEK COUNTY CONSERVATION DISTRICT
00065253	25000	5000004	2/9/2022	1,200.00	555170	SHAWNEE CONSERVATION DISTRICT
00065254	25000	5000004	2/9/2022	2,500.00	555170	MARSHALL COUNTY CONSERVATION DISTRICT
00065255	25000	5000004	2/9/2022	2,500.00	555170	MARSHALL COUNTY CONSERVATION DISTRICT
00065267	25000	5000004	2/10/2022	2,500.00	555170	KONAWA CONSERVATION DISTRICT
00065268	25000	5000004	2/10/2022	1,672.83	555170	CRAIG COUNTY CONSERVATION DISTRICT
00065278	25000	5000004	2/15/2022	3,000.00	555170	TALIHINA CONSERVATION DISTRICT
00065279	25000	5000004	2/15/2022	3,000.00	555170	TALIHINA CONSERVATION DISTRICT
00065280	25000	5000004	2/15/2022	2,500.00	555170	KIAMICHI CONSERVATION DISTRICT
00065281	25000	5000004	2/15/2022	775.00	555170	NORTH FORK OF RED RIVER CONSERVATION
00065282	25000	5000004	2/15/2022	4,000.00	555170	MURRAY COUNTY CONSERVATION DISTRICT
00065283	25000	5000004	2/15/2022	3,000.00	555170	LATIMER COUNTY CONSERVATION DISTRICT
00065287	25000	5000004	2/16/2022	3,000.00	555170	HARPER COUNTY CONSERVATION DISTRICT
00065288	25000	5000004	2/16/2022	1,723.16	555170	SEQUOYAH COUNTY CONSERVATION DISTRICT
00065330	25000	5000004	2/18/2022	5,000.00	555170	JOHNSTON COUNTY CONSERVATION DISTRICT
00065331	25000	5000004	2/18/2022	1,596.65	555170	ELLIS COUNTY CONSERVATION DISTRICT
00065332	25000	5000004	2/18/2022	3,855.79	555170	CRAIG COUNTY CONSERVATION DISTRICT
00065175	25000	5000006	1/28/2022	100.00	555170	ADAIR COUNTY CONSERVATION DISTRICT NO 67
00065236	25000	5000007	2/8/2022	2,092.35	555170	CRAIG COUNTY CONSERVATION DISTRICT

222,577.30 Cost Share - Locally Led

ISD Data Processing

00065200	24500	8800010	2/7/2022	685.48	531130	21	AUTHORITY ORDER-PCARD
00065200	40000	8800010	2/7/2022	158.56	541120		AUTHORITY ORDER-PCARD
00065200	40000	8800010	2/7/2022	185.98	531130	11	AUTHORITY ORDER-PCARD
00065200	40000	8800010	2/7/2022	500.00	531130	35	AUTHORITY ORDER-PCARD
00065200	40000	8800010	2/7/2022	194.40	531130	35	AUTHORITY ORDER-PCARD
00065200	40000	8800010	2/7/2022	92.99	531130	41	AUTHORITY ORDER-PCARD
00065200	40000	8800010	2/7/2022	153.81	536150	41	AUTHORITY ORDER-PCARD
00065200	40000	8800010	2/7/2022	947.00	536150	45	AUTHORITY ORDER-PCARD
00065200	40000	8800010	2/7/2022	92.99	531130	45	AUTHORITY ORDER-PCARD
00065200	40000	8800010	2/7/2022	483.90	531130	51	AUTHORITY ORDER-PCARD
00065273	40000	8800010	2/11/2022	95.00	515380		KOCH COMMUNICATIONS LLC

3,590.11 ISD Data Processing

1,902,932.95 Total Claims Paid

OKLAHOMA CONSERVATION COMMISSION PURCHASE CARD TRANSACTIONS January, 2022

Fund Class

Cardholder

Date Amount Payee

Department-	
Program	

Account Sub

Description

	•			,			7100001110 00110	2000
Administrati	on							
Crall	Edward	1/11/2022	\$30.70	EUREKA WATER COMPANY	1000-40000	1000001-NP000	536140	Water for main office IDC
Broiles	Mitch	1/3/2022		PIKEPASS REBILLS	1000-19201	1000001-NP000	522113	Pik
Porter	Paige	1/7/2022		STAPLES	1000-19201	1000001-NP000	536140	1 IN BINDER SPINE INSERTS, SPINE LABEL BINDER 2IN
Porter	Paige	1/7/2022		AMZN MKTP US W463M4NK3 AM	1000-19201	1000001-NP000	541120	MOUSE PAD AND KEYBOARD WRI
Powell	Tarron	1/5/2022		RENAISSANCE WATERFORD	1000-19201	1000001-NP000	522131	GC,124432,1/2/-1/3/22,GSA Rate
Powell	Tarron	1/10/2022		AMERICAN AIR0017684760605	1000-19201	1000001-NP000	522110	LKO,104384,2/11-2/16/22,FL
Powell	Tarron	1/10/2022	\$25.00	JOURNYHSE 0001626300616	1000-19201	1000001-NP000	522110	LKO,104384,2/11-/2/16/22,FL
Powell	Tarron	1/13/2022	\$94.00	HAMPTON INN & SUITES	1000-19201	1000001-NP000	522131	LKO,104384,1/10-1/11/22,, GSA Rate
Powell	Tarron	1/14/2022	(\$94.00)	HAMPTON INN & SUITES	1000-19201	1000001-NP000	522131	Credit on TXN#0168765 -LKO,104384,1/10-1/11/22,GSA
Powell	Tarron	1/14/2022	\$202.50	ETHICS COMMISSION	1000-19201	1000001-NP000	531250	Annual membership- TL,300473
Powell	Tarron	1/21/2022		JOURNYHSE 0001653300120	1000-19201	1000001-NP000	522110	DH,400621,2/11-2/17/22,FL
Powell	Tarron	1/24/2022	\$266.70	AMERICAN AIR0017686396910	1000-19201	1000001-NP000	522110	DH,400621,2/11-2/17/22,FL
			\$1,263.13	Administration				
Watershed C	Operation & Mai	ntenance						
Green	Clancy	1/5/2022	\$36.96	OKLAHOMANATURALGAS	1000-24500	2000001-NP000	531360	gas service for PV WS shop
Green	Clancy	1/5/2022		TPG PaulsValleyUtilities	1000-24500	2000001-NP000	531350	sanitation service PV WS shop
Green	Clancy	1/21/2022		PSO TELPAY	1000-24500	2000001-NP000	531370	Electric service for Clinton WS shop
Green	Clancy	1/21/2022	\$223.04	OKLAHOMANATURALGAS	1000-24500	2000001-NP000	531360	Gas service for Clinton WS shop
Green	Clancy	1/21/2022	\$39.11	OKLAHOMANATURALGAS	1000-24500	2000001-NP000	531360	Gas service for PV WS shop
Green	Clancy	1/21/2022	\$142.00	OG&E/USPAYMENTSBILLPAY	1000-24500	2000001-NP000	531370	Electric service for PV WS shop
Green	Clancy	1/21/2022	\$199.00	TECHNICAL WRITE	1000-24500	2000001-NP000	531410	Grant Writing Course for T. Marshall
Powell	Tarron	1/10/2022		HAMPTON INN & SUITES A	1000-24500	2000001-NP000	522131	GM,105147,1/3-1/6/22,GSA Rate
Powell	Tarron	1/10/2022		HAMPTON INN & SUITES A	1000-24500	2000001-NP000	522131	JP,108608,1/3-1/6/22,GSA Rate
Powell	Tarron	1/10/2022		HAMPTON INN & SUITES A	1000-24500	2000001-NP000	522131	Rusty Adams,NOID,1/3-1/6/22,GSA Rate
Powell	Tarron	1/10/2022		HAMPTON INN & SUITES A	1000-24500	2000001-NP000	522131	Brad Martin, NOID,1/3-1/6/22,GSA Rate
Powell	Tarron	1/10/2022	\$288.00	HAMPTON INN & SUITES A	1000-24500	2000001-NP000	522131	Tony Harrison,NOID,1/3-1/6/22,GSA Rate
			\$2,200.38	Watershed Operation & Mainter	nance			
Conservation	Districts							
Green	Clancy	1/12/2022	\$89.50	WALKER COMPANIES	1000-19201	3000005-NP000	531250	Notary renewal for C. Green
Horinek	Michael			INTERSATE ALL BATTERY	1000-40000	3000005-NP000	541260	Batteries for Hogeye Traps
Raasch	Tanner	1/5/2022	\$390.00	COOP SERVICES INC	1000-40000	3000005-NP000	537170	Corn
Raasch	Tanner	1/14/2022	\$348.28	HOGEYE	1000-40000	3000005-NP000	531130	cell service
Raasch	Tanner	1/14/2022	\$50.00	HOG TRAP CAMERA DATA	1000-40000	3000005-NP000	531130	cell service
Raasch	Tanner	1/27/2022	\$390.00	COOP SERVICES INC	1000-40000	3000005-NP000	537170	Corn
			\$2,517.78	Conservation Districts				
Water Qualit	ty							
Crall	Edward	1/6/2022	\$1,000.00	SQ 731572740	1000-40000	5000001-B0201	522150	Sponsor Oklahoma Grazing land Coalition-Soil Health 21-2
Crall	Edward	1/11/2022	\$26.46	NICHOLS HILLS PACK AND SH	1000-40000	5000001-B0201	531110	Samples to taxonomist 21-4
Crall	Edward	1/19/2022		SQ KWALTMAN@CHAMPL	1000-40000	5000001-B0201	522150	Farm Show Booth 21-2
Dantzler-Kyer	Maryanne	1/5/2022		STAPLES	1000-40000	5000001-B0201	533180	Clorox Wipes (22-7)
Dantzler-Kyer	Maryanne	1/5/2022	\$583.00	RED CROSS TRNG & PROD	1000-40000	5000001-B0201	515660	Skills Training (21-2, 21-3, 21-4, 583)
Dantzler-Kyer	Maryanne	1/7/2022	\$815.00	NOTILL ON THE PLAIN	1000-40000	5000001-B0201	522150	Conference registration for MG 349341 & TL 300473 (22-6)

Dantzler-Kyer	Maryanne	1/14/2022	\$21.16	STAPLES	1000-40000	5000001-B0201	536140	Year 2022 Planner (22-6)
Dantzler-Kyer	Maryanne	1/28/2022	\$276.68	MARRIOTT WICHITA	1000-40000	5000001-B0201	522130	Hotel Registration for No-Till Conference (22-6),TL: 300473 ,MG: 349341
Dantzler-Kyer	Maryanne	1/28/2022	\$276.68	MARRIOTT WICHITA	1000-40000	5000001-B0201	522130	Hotel Registration for No-Till Registration (22-6), TL: 300473 ,MG: 349341
Miller	Candice	1/31/2022	\$96.00	HOLIDAY INN EXPRESS & SU	1000-40000	5000001-B0201	522131	C.Miller-191166; 1 Night-GSA Rate;Tahlequah
Ramming	Jason	1/11/2022	\$633.88	YSI	1000-40000	5000001-B0201	533120	repair of Pro Plus meter
Ramming	Jason	1/19/2022	\$1,017.60	PHARMCO	1000-40000	5000001-B0201	537190	ETOH for macroinvert preservation
Tramell	Brooks	1/4/2022	\$62.60	ATT BILL PAYMENT	1000-40000	5000001-B0201	531130	Monthly internet for Brooks Tramell 107948 at Cherokee CCD
Tramell	Brooks	1/6/2022	(\$10.05)	BEST WESTERN EDMOND INN &	1000-40000	5000001-B0201	522131	Credit on TXN01610480 - Refund of taxes charged for one night stay for B. Tramell
Zawalski	Becky	1/13/2022	\$314.84	AMZN MKTP US XX2G85383 AM	1000-40000	5000001-B0201	541110	Projectors and projector accessories for BT trainings and presentations
Zawalski	Becky	1/17/2022	(\$34.92)	AMZN MKTP US AMZN.COM/BIL	1000-40000	5000001-B0201	542120	Credit on TXN01618766 - Refund for part of Amazon order.
Dyer	Joseph	1/4/2022	\$122.00	ECOLOGICALS	1000-40000	5000001-B0202	531260	Professional membership to ESA for Joseph Dyer 167148
Dyer	Joseph	1/5/2022	\$90.00	EVENT SERVICES, UTAH STAT	1000-40000	5000001-B0202	531260	Professional membership to SFS for Joseph Dyer 167148
Dyer	Joseph	1/12/2022	\$4.58	PHILLIPS 66 - ONCUE 0101	1000-40000	5000001-B0202	537190	Ice Rotating Basin 5.4
Dyer	Joseph	1/27/2022	\$88.00	BEST WESTERN HOTELS	1000-40000	5000001-B0202	522131	Hotel room for Joseph Dyer 167148, 1 night 1/24/22-1/25/22 Durant, OK

\$5,917.48 Water Quality

ISD Data Processing

Dantzler-Kyer	Maryanne	1/25/2022	\$158.56 Amazon.com 1	N4TV7ED3	1000-40000	8800010-B0201	541120		External Hardrive for SG (245)
Horinek	Michael	1/18/2022	\$500.00 HOGEYE		1000-40000	8800010-E0202	531130	35	Monthly Subscription for Hogeye Cameras
Brookins	Kendall	1/17/2022	\$947.00 VALLEY LASE	R	1000-40000	8800010-NP000	536150	45	Toner
Brookins	Kendall	1/17/2022	\$153.81 VALLEY LASE	:R	1000-40000	8800010-NP000	536150	41	Toner
Green	Clancy	1/5/2022	\$92.99 AT&T PREMIE	R EBILL	1000-40000	8800010-NP000	531130	41	AT&T - Monthly Agency Cell Phone Bill, ending 12.13.2021, AML Admin
Green	Clancy	1/5/2022	\$92.99 AT&T PREMIE	R EBILL	1000-40000	8800010-NP000	531130	45	AT&T - Monthly Agency Cell Phone Bill, ending 12.13.2021; AML Project Costs
Green	Clancy	1/5/2022	\$185.98 AT&T PREMIE	R EBILL	1000-40000	8800010-NP000	531130	11	AT&T - Monthly Agency Cell Phone Bill, ending 12.13.2021; Admin
Green	Clancy	1/5/2022	\$685.48 AT&T PREMIE	R EBILL	1000-24500	8800010-NP000	531130	21	AT&T - Monthly Agency Cell Phone Bill, ending 12.13.2021, CPD
Green	Clancy	1/5/2022	\$483.90 AT&T PREMIE	R EBILL	1000-40000	8800010-NP000	531130	51	AT&T - Monthly Agency Cell Phone Bill, ending 12.13.2021, WQ
Green	Clancy	1/5/2022	\$194.40 AT&T PREMIE	R EBILL	1000-40000	8800010-NP000	531130	35	AT&T - Monthly Agency Cell Phone Bill, ending 12.13.2021, DS

\$3,495.11 ISD Data Processing

\$15,393.88 Total Claims Paid

OKLAHOMA CONSERVATION COMMISSION PROGRAM REVENUE SUMMARY JANUARY 2022

DIVISION		PERIOD RECEIPTS	YEAR TO DATE REVENUE
ADMINISTRATION	10	131,700.00	200 001 65
ADMINISTRATION	10	131,700.00	288,091.65
CONSERVATION PROGRAMS	20		2,239,721.07
DISTRICTS	30		1,883,094.39
ABANDONED MINE LANDS	40		296,584.88
WATER QUALITY	50		2,104,294.77
GIS	60	69,968.08	188,196.64
IT / GIS	88		8,115.98
TOTAL DIVISIONS		201,668.08	7,008,099.38
APPROPRIATED FUNDS		1,143,833.00	8,006,831.00
AGENCY TOTAL		1,345,501.08	15,014,930.38



2/21/2022 10:11:14 PM Page 1

Business Unit	Class	<u>Dept</u>	Bud Ref	Allocations	Pre Encumbered	Encumbered	Current Yr Exp	<u>Prior Yr Exp</u>	Allotment Budget	Available Cash
64500	190									0.00
					9					
	19001	10	20	462,434.00	.00	.00	272.33	462,161.67	.00	
	19001	20	20	4,815,763.49	.00	.00	.00	4,815,763.49	.00	
	19001	30	20	5,715,379.00	.00	1.02	12,026.73	5,703,351.25	.00	
	19001	50	20	524,873.00	.00	.00	.00	524,873.00	.00	*
	19011	50	21	.00	.00	.00	(42,937.04)	42,937.04	.00	
	19021	20	22	444,237.51	.00	.00	444,237.51	.00	.00	
	19021	50	22	475,128.00	.00	.00	475,128.00	.00	.00	
	101			12,437,815.00		1.02	888,727.53	11,549,086.45		
	191				-	-				1,297,008.96
	19101	10	21	611,635.48	.00	.00	56,493.81	535,848.99	19,292.68	
	19101	20	21	4,689,771.60	.00	1.56	236,411.59	3,893,801.39	559,557.06	
	19101	30	21	5,957,239.33	.00	.00	666,704.22	5,080,800.64	209,734.47	
	19101	40	21	.00	.00	.00	.00	.00	.00	
	19101	50	21	999,999.95	.00	.00	566.54	620,531.60	378,901.81	
	19111	20	22	400,000.00	.00	.00	270,476.26	.00	129,523.74	
	100		-	12,658,646.36	•	1.56	1,230,652.42	10,130,982.62	1,297,009.76	
	192								387 888	2,180,091.43
	19201	10	22	729,078.00	.00	328,824.95	355,543.11	.00	44,709.94	
	19201	20	22	5,786,320.00	.00	2,304,271.84	2,576,212.48	.00	905,835.68	
	19201	30	22	6,188,979.00	.00	2,526,512.55	3,662,466.45	.00	.00	
	19201	50	22	1,021,624.00	.00	622,178.38	376,350.53	.00	23,095.09	
				13,726,001.00		5,781,787.72	6,970,572.57		973,640.71	

Report Name: OCGL0056.RPT



State of Oklahoma Allotment Budget and Available Cash As Of February 21,2022

2/21/2022 10:11:14 PM Page 2

Business <u>Unit</u>	Class	<u>Dept</u>	Bud Ref	Allocations	Pre Encumbered	<u>Encumbered</u>	Current Yr Exp	<u>Prior Yr Exp</u>	Allotment Budget	Available Cash
64500	200				6					203,802.39
	205									29,113.02
	20500	10	20	600.00	.00	.00	.00	441.00	159.00	•
	20500	10	21	1,400.00	.00	.00	100.65	845.97	453.38	
	20500	60	22	9,370.00	.00	863.60	1,571.45	.00	6,934.95	
	210			11,370.00		863.60	1,672.10	1,286.97	7,547.33	
										7.40
	215		7				ji.			0.40
	21500	20	21	187,881.00	.00	.00	187,881.00	.00	.00	
	220			187,881.00			187,881.00			
	220									20,200.83
	22000	50	20	10,000.00	.00	.00	.00	.00	10,000.00	
	22000	50	21	15,000.00	.00	.00	.00	.00	15,000.00	
	22000	50	22	15,000.00	.00	1,000.00	.00	.00	14,000.00	
	245			40,000.00		1,000.00			39,000.00	
	245									338,080.18
	24500	10	20	60,000.00	.00	.00	.00	250.00	59,750.00	
	24500	10	22	2,000.00	.00	.00	.00	.00	2,000.00	
	24500	20	20	427,035.00	.00	6,602.00	.00	308,043.75	112,389.25	
	24500	20	21	172,895.00	.00	7,035.20	35,086.91	80,101.24	50,671.65	
	24500	20	22	135,237.00	.00	38,819.54	76,746.24	.00	19,671.22	
	24500	30	20	11,000.00	.00	.00	.00	.00	11,000.00	

Report Name: OCGL0056.RPT



2/21/2022 10:11:14 PM Page 3

ъ.										
Business Unit	Class	Dept	Bud Ref	Allocations	Pre Encumbered	Encumbered	Current Yr Exp	<u>Prior Yr Exp</u>	Allotment Budget	Available Cash
64500										
	245				4					338,080.18
	24500	30	21	11,000.00	.00	.00	.00	.00	11,000.00	
	24500	30	22	11,000.00	.00	5,240.00	5,321.96	.00	438.04	
	24500	40	21	500.00	.00	.00	.00	.00	500.00	
	24500	40	22	500.00	.00	500.00	.00	.00	.00	
	24500	50	20	60,000.00	.00	.00	.00	28,124.05	31,875.95	
	24500	50	21	237,371.00	.00	25,272.00	1,367.00	25,678.45	185,053.55	
	24500	50	22	331,451.39	.00	172,890.70	75,204.65	.00	83,356.04	
	24500	88	20	16,000.00	.00	.00	.00	15,158.08	841.92	
	24500	88	21	19,585.00	.00	1,170.57	7,812.27	10,601.30	.86	
	24500	88	22	48,000.00	.00	27,007.47	4,138.63	.00	16,853.90	
	250		_	1,543,574.39		284,537.48	205,677.66	467,956.87	585,402.38	
	250									6,753,062.52
	25000	20	20	40,983.00	.00	.00	.00	.00	40,983.00	
	25000	20	21	40,983.00	.00	.00	.00	.00	40,983.00	
	25000	20	22	40,983.00	.00	.00	.00	.00	40,983.00	
	25000	30	20	788,310.00	.00	.00	.00	459,104.23	329,205.77	
	25000	30	21	788,310.21	.00	.00	.00	543,558.71	244,751.50	
	25000	30	22	840,000.00	.00	.00	345,197.38	.00	494,802.62	
	25000	50	20	2,688,470.00	.00	807,740.23	.00	1,872,573.80	8,155.97	
	25000	50	21	4,099,204.00	.00	78,399.05	523,516.71	2,780,157.07	717,131.17	
	25000	50	22 _	3,794,659.00	.00	2,435,790.45	1,178,105.06	.00	180,763.49	
				13,121,902.21		3,321,929.73	2,046,819.15	5,655,393.81	2,097,759.52	

Report Name: OCGL0056.RPT



2/21/2022 10:11:14 PM Page 4

Business Unit	Class	<u>Dept</u>	Bud Ref	Allocations	Pre Encumbered	<u>Encumbered</u>	Current Yr Exp	<u>Prior Yr Exp</u>	Allotment Budget	Available Cash
04300	255						-			131,700.00
	25500	10	20	102,140.00	.00	.00	.00	102,140.00	.00	
	25500	10	21	102,000.00	.00	.00	.00	102,000.00	.00	
	25500	10	22	138,000.00	.00	120,040.00	17,960.00	.00	.00	
	20.0			342,140.00	-	120,040.00	17,960.00	204,140.00	.00	
	400		16					,		10,973,460.87
	40000	10	20	306,516.00	.00	6,108.86	(272.33)	284,813.29	15,866.18	
	40000	10	21	371,106.35	.00	357.49	57,165.20	299,572.30	14,011.36	
	40000	10	22	147,189.20	.00	79,715.32	64,403.75	.00	3,070.13	
	40000	20	20	5,557,434.00	176,650.00	308,072.38	.00	1,758,078.11	3,314,633.51	
	40000	20	21	3,274,778.61	155,549.99	281,206.49	118,381.14	1,576,370.59	1,143,270.40	
	40000	20	22	5,654,953.00	.00	195,830.33	233,427.88	.00	5,225,694.79	
	40000	30	20	2,267,696.00	.00	29,778.87	(10,347.74)	1,091,466.68	1,156,798.19	
	40000	30	21	1,694,725.00	.00	1,687.48	39,849.63	1,280,909.89	372,278.00	
	40000	30	22	2,160,523.86	.00	249,034.04	843,917.88	.00	1,067,571.94	
	40000	40	20	4,045,380.00	.00	239,432.79	.00	1,635,642.68	2,170,304.53	
	40000	40	21	4,856,194.49	1,752,295.50	9,100.00	903,038.54	1,192,774.51	998,985.94	
	40000	40	22	4,164,511.55	.00	775,912.72	630,918.20	.00	2,757,680.63	
	40000	50	20	3,730,746.00	.00	526,026.72	.00	3,141,722.62	62,996.66	
	40000	50	21	3,701,367.98	.00	141,568.91	160,972.79	3,113,090.15	285,736.13	
	40000	50	22	2,905,111.81	.00	1,426,694.38	1,412,575.97	.00	65,841.46	
	40000	60	22	213,586.90	.00	80,494.77	123,993.58	.00	9,098.55	
	40000	88	20	456,900.00	.00	238,914.29	.00	210,267.57	7,718.14	

Report Name: OCGL0056.RPT



2/21/2022 10:11:14 PM Page 5

Business Unit	Class	<u>Dept</u>	Bud Ref	Allocations	Pre Encumbered	Encumbered	Current Yr Exp	<u>Prior Yr Exp</u>	Allotment Budget	Available Cash
64500										
	400			۸						10,973,460.87
	40000	88	21	519,447.00	.00	28,284.09	116,521.40	336,699.25	37,942.26	
	40000	88	22	420,895.00	.00	230,331.15	160,201.03	.00	30,362.82	
				46,449,062.75	2,084,495.49	4,848,551.08	4,854,746.92	15,921,407.64	18,739,861.62	
	415									0.52
	424									0.69
	700									401,366.60
	70000	30	20	400,000.00	.00	2,146.56	.00	392,096.28	5,757.16	
2	70000	30	21	400,000.00	.00	16,952.74	15,729.70	280,765.99	86,551.57	
	70000	30	22	450,000.00	.00	19,980.33	173,936.58	.00	256,083.09	
				1,250,000.00		39,079.63	189,666.28	672,862.27	348,391.82	
	994									3,758.11
Business Un	nit Totals			101,768,392.71	2,084,495.49	14,397,791.82	16,594,375.63	44,603,116.63	24,088,613.14	22,331,653.92

Report Name: OCGL0056.RPT



2/21/2022 10:11:14 PM Page 6

Business Unit	Class	Dept Bud Re	Allocations	Pre Encumbered	<u>Encumbered</u>	Current Yr Exp	<u>Prior Yr Exp</u>	Allotment Budget	Available Cash
Grand Totals			101,768,392.71	2,084,495.49	14,397,791.82	16,594,375.63	44,603,116.63	24,088,613.14	22,331,653.92

Report Name: OCGL0056.RPT

OCC AGREEMENTS FOR CONSIDERATION

OCC ID	PARTY	NO	PURPOSE	AMENDMENT PURPOSE	BEGIN DATE	END DATE	AMOUNT TO OCC	AMOUNT FROM OCC	FUNDING SOURCE
а	Grand River Dam Authority	OCC-719	To complete a streambank stabilization project on Spring Creek in Cherokee County and to repeat Illinois River Streambank Stabilization Project.		2/7/2022	2/1/2023		125,000	GR / EPA 319
b	OK Office of Emergency Mngt. / 911 authority	OCC - 736	To provide operation and maintenance of the State NG911 Repository for the remainder of FY22. Services include website maintenance and hosting, maintaining and operating hardware and software associated with the Repository and providing data processing.		3/1/2022	6/30/2022	\$30,800		OK 911 Authority
c	Natural Resources Conservation Service	OCC - 737	CMP Pilot project repairs to the following dams. Repair cost will be 65% federal and 35% state. Cane Creek 21, Finn Creek 6, Ionine Creek 102, Rock Creek 1 and 7, Tri-County Turkey Creek 12, Wildhorse Creek 122, Little Washita Creek 10, and Rush Creek 44		3/7/2022	12/31/2023	\$278,040	\$139,020	GR

OCC ID	PARTY	NO	PURPOSE	AMENDMENT PURPOSE	BEGIN DATE	END DATE	AMOUNT TO OCC	AMOUNT FROM OCC	FUNDING SOURCE
d	Grand River Dam Authority	OCC-738	To provide matching funds to GRDA to coordinate with other local, state, and federal experts to envision wetland development in the former lake bed of Lake Francis in Adair County. Purposes of this wetland development may include stormwater detention, wa		3/7/2022	2/28/2023		\$25,000	EPA / GRDA

Recommendation for Appointment of Conservation District Director

District	First Name	Last Name	Succeeds	Term Expires	Number of Meetings	Position Number
Adair County	Marty	Hern		6/30/2024	17/19	А
Alfalfa County	Scott	Cormack		6/30/2024	21/21	А
Beaver County	Mary Chris	Barth		6/30/2024	16/18	А
Custer County	Jay	Baker		6/30/2024	16/20	Α
Dewey County	Ken	Salisbury		6/30/2024	18/20	А
Ellis County	Ted	Thimling		6/30/2024	14/15	Α
Garvin	Bill	Jordan		6/30/2024	16/19	Α
Harper County	Bret	Cosby		6/30/2024	16/18	А
Hughes County	Steve	Enos		6/30/2024	16/20	А
Johnston County	Steven	Beratto		6/30/2024	11/12	Α
Kingfisher County	Jared	Yost		6/30/2024	9/16*	А
Ottawa County	Justin	Miller		6/30/2024	21/21	А
Pittsburg County	A.J.	Bristow		6/30/2024	20/20	А
Pontotoc County	Bennie	Cope		6/30/2024	19/20	Α
Washita County	Loren	Dick		6/30/2024	15/20	А

^{*}Did not meet 75% meeting attendance requirement



Kingfisher County Conservation District 1600 South 13th Kingfisher, OK 73750 PHONE 405-375-3200 ext. 3 February 9, 2022

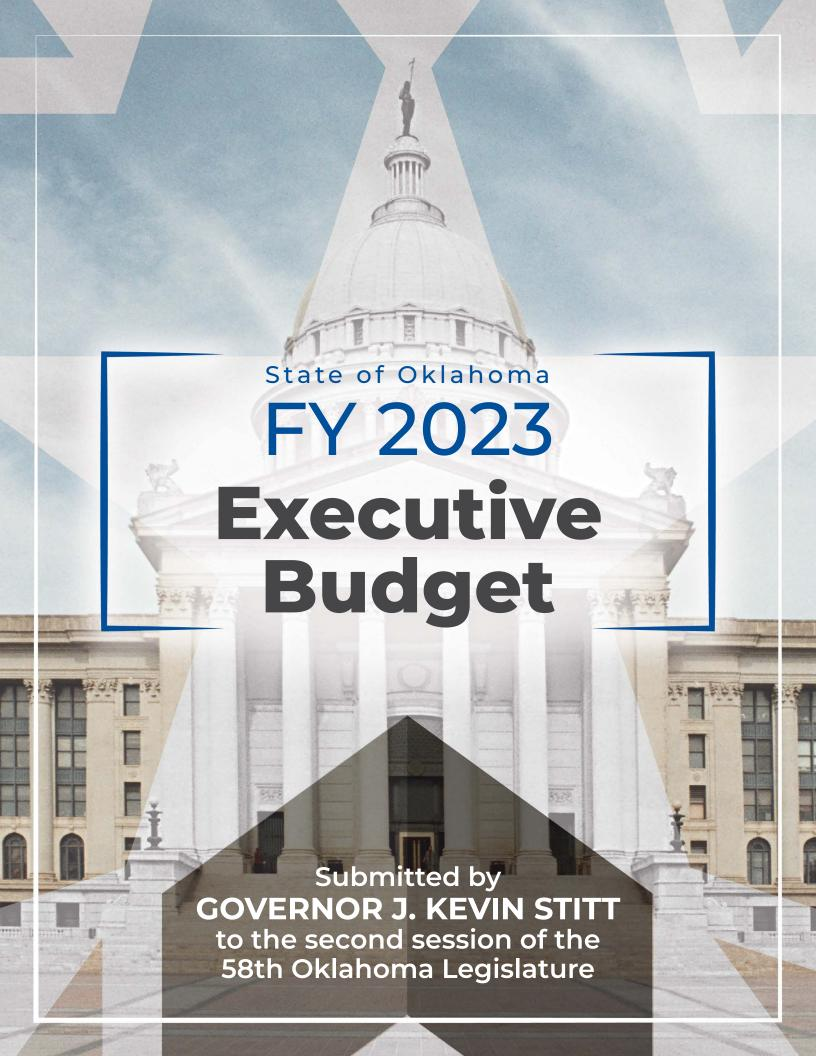
Trey Lam
Executive Director
Oklahoma Conservation Commission

Dear Mr. Lam,

For the purpose of reappointment, Mr. Jared Yost has not met the required 75% meeting attendance rule. Jared's full-time employment requires frequent travel, so there are times he can't attend meetings. However, we value Jared as a board member and so we are recommending his appointment. Also, during this time of COVID protocol there have been many months that our board has felt fortunate to have three members attend, so we could conduct business. Therefore, the Kingfisher County Conservation Board of Directors respectfully request the 75% rule be waived for Mr. Yost so that he can continue to serve the producers of Kingfisher County as a Director of Conservation District. Thank you.

Sincerely,

Greg Borelli Chairman



NATURAL RESOURCES SUMMARY		Total FY 2022		Adjustments		Proposed FY 2023
		Appropriations				Appropriations
Department of Agriculture	\$	31,527,896	\$	(150,000)		31,377,896
Department of Tourism and Recreation	\$	23,461,600			\$	23,461,600
Department of Commerce	\$	22,077,680	\$	30,000,000	\$	52,077,680
Historical Society	\$	13,192,324	\$	(900,000)	\$	12,292,324
Oklahoma Corporation Commission	\$	16,876,719			\$	16,876,719
REAP	\$	15,475,000			\$	15,475,000
Conservation Commission	\$	13,726,001	\$	(250,000)	\$	13,476,001
Department of Environmental Quality	\$	9,027,346			\$	9,027,346
Oklahoma Water Resources Board	\$	7,205,323	\$	(2,000,000)		5,205,323
Department of Labor	\$	3,578,213			\$	3,578,213
Department of Mines	\$	769,933			\$	769,933
J.M. Davis Memorial Commission	\$	330,000			\$	330,000
TOTAL NATURAL RESOURCES & REGULATORY SERVICES	\$	157,248,035	\$	26,700,000	\$	183,948,035
		Total FY 2022				Proposed FY 2023
PUBLIC SAFETY & JUDICIARY SUMMARY		Appropriations		Adjustments		Appropriations
Department of Corrections	\$	544,278,904			\$	544,278,904
Department of Public Safety	\$	102,827,246	\$	(439,120)	\$	102,388,126
District Courts	\$	68,241,076		` '	\$	68,241,076
District Attorneys and District Attorneys Council	· \$	58.779.782			\$	58.779.782
Supreme Court	š	16,223,855			\$	16,223,855
Oklahoma Indigent Defense System	š	20,537,878			\$	20.537.878
Attorney General	š	26,057,968	\$	(10,000,000)	\$	16,057,968
Oklahoma State Bureau of Investigation	š	19.266.849	\$	(550,000)		18.716.849
Office of the Chief Medical Examiner	š	-, -, -, -		(6,500,000)		12,662,057
Oklahoma Bureau of Narcotics and Dangerous Drugs	š	3,145,330	Ť	(0,000,000)	\$	3.145.330
Court of Criminal Appeals	š	4.022.707			¢	4.022.707
Council on Law Enforcement Education and Training	\$	3,661,579	¢	(210,000)	Ψ ¢	3.451.579
Alcoholic Beverage Laws Enforcement Commission	\$	2.753.659	Ψ	(210,000)	Ψ \$	2.753.659
Pardon and Parole Board	\$	2,273,400			œ.	2,273,400
TOTAL PUBLIC SAFETY & JUDICIARY	\$	891,232,290	\$	(17,699,120)	\$	873,533,170
						Proposed FY 2023
SUPPLEMENTALS AND OTHER NEW:				Adjustments		Appropriations
FY 2021 District Court Supplemental	\$	7,500,000	\$	(7,500,000)	\$	-
FY 2021 Driver's License Megacenters Supplemental	\$	6,622,507	\$	(6,622,507)	\$	-
Ad Valorem Reimbursement	\$	109,000,000	\$	(109,000,000)	\$	-
State Emergency Fund	\$	5,000,000	\$	(5,000,000)	\$	-
Multiple Injury Trust Fund (MITF) - ODOL Distribution	\$	10,500,000	\$	(10,500,000)	\$	-
Maintenance of State Buildings Revolving Fund	\$	7,500,000	\$	(7,500,000)	\$	-
State Treasurer Payment System Upgrade	\$	5,000,000	\$	(5,000,000)	\$	-
Attorney Fees	\$	10,000,000	\$	(10,000,000)	\$	-
CIRB Fund	\$	20,000,000	\$	(20,000,000)	\$	_
Capitol Restoration (Security)	\$	10,000,000	\$	(10,000,000)		_
Radar Installation	\$	1,600,000	\$	(1,600,000)		-
CLO – Tulsa Exec Center Remodeling Costs	\$	6,000,000	\$	(6,000,000)		-
Accelerator	\$	15,000,000	\$	(15,000,000)		-
Quick Action Closing Fund	\$	20,000,000	\$	(20,000,000)		
TOTAL SUPPLEMENTALS AND OTHER NEW EXPENDITURES	\$	233,722,507	\$	(233,722,507)		
		, ,,,,,,,,,,,,,,,,,,,,,,,,,,,,,,,,,,,,,		, , , , , , , , , , , , , , , , , , , ,		
					_	



Conservation Commission

Trey Lam
Executive Director



The **Conservation Commission** is responsible for administering programs and services that provide for the conservation of the renewable natural resources of this state.

Founded in **1937**, this agency now encompasses the following divisions:

- Field Services serves the needs of 84 Conservation Districts.
- Conservation Programs administers the Small Watershed Flood Control Program and State Cost Share Program.
- Abandoned Mine Lands reclaims abandoned coal mine sites
- Water Quality administers the State's EPA 319 non-point source pollution program and soil health program.
- Office of Geographic Information and Technical Services houses the State Office of Geographic Information and maintains the agencies Geographic Information Systems operations and database.

Agency Vision, Mission and Core Values

Vision:

Responsible for care of Oklahoma's renewable natural resources.

Mission:

Conserve, protect and restore Oklahoma's renewable natural resources, working in collaboration with the conservation districts and other partners, on behalf of the citizens of Oklahoma.

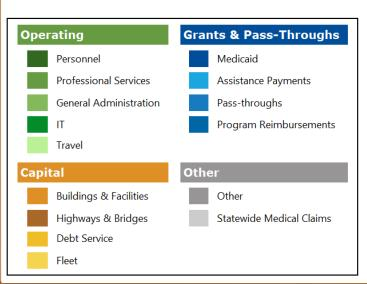
Core Values:

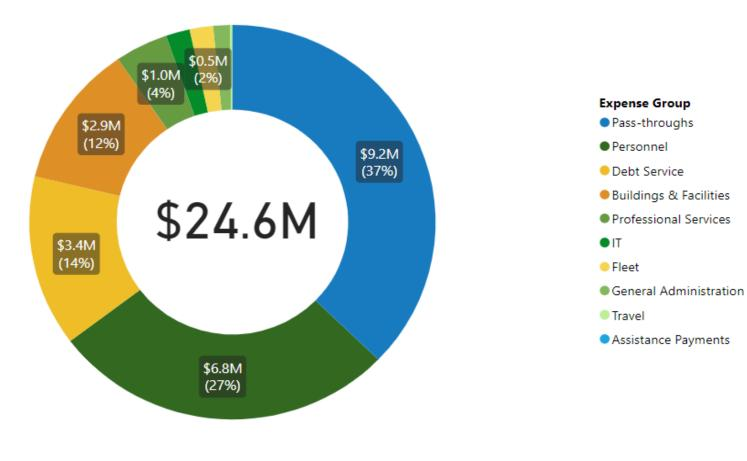
Personal accountability • Responsibility • Integrity



Conservation Commission FY 2021 Expenditures

Expense Group	Amount
Pass-throughs	\$9,166,244
Personnel	\$6,750,239
Debt Service	\$3,448,298
Buildings & Facilities	\$2,890,281
Professional Services	\$1,035,971
IT	\$474,268
Fleet	\$459,231
General Administration	\$327,826
Travel	\$44,946
Assistance Payments	\$0
Total	\$24,597,305

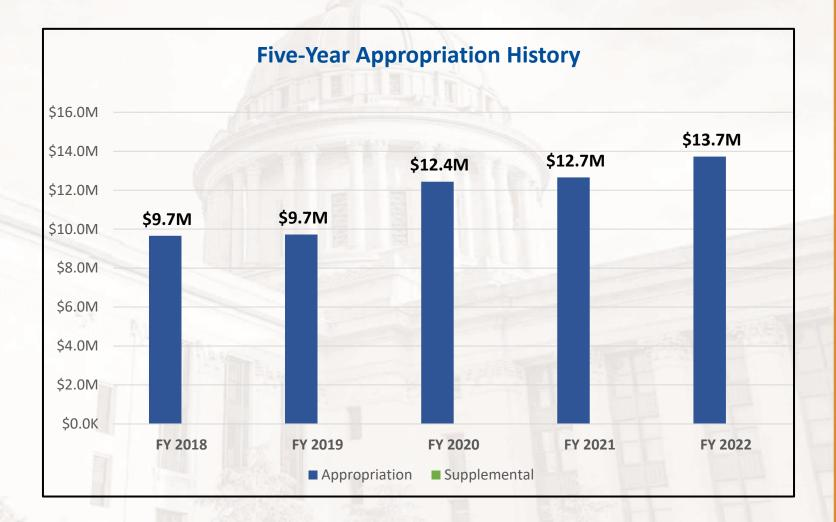




Note: Data obtained on 12.09.2021.

Appropriation History

Fiscal Year	Appropriation (\$) (supplemental included if applicable)
FY 2018	\$9,656,845
FY 2019	\$9,725,596
FY 2020	\$12,437,815
FY 2021	\$12,658,644
FY 2022	\$13,726,001



Programs and FY 2022 Budget Summary

Program Name	Brief Description of Program		# Served by Program
Abandoned Mine Land Reclamation Program	Reclaim land mined for coal prior to 1977 and eliminate hazards to public health and safety that exist on these legacy mines.	\$4,165,012	Landowners and citizens in a 16 county area or eastern Oklahoma.
Conservation Programs (Watershed Ops and Maintenance)	Working in cooperation with the Natural Resources Conservation Service and conservation districts, this division provides technical and financial assistance to operate and maintain 2107 flood control dams in the state and modify high hazard dams. Manages the state cost-share program.	\$12,461,731	3.9 million Oklahomans.
Field Services	Provides funding and support to the state's 84 conservation districts for personnel and operations to support the administration of their duties	\$9,650,503	84 Conservation Districts who serve the citizens of the state.
Geographic Information Systems /IDS Data Processing	Houses the Office of Geographic information and provides Geographic Information Systems and Information support to Commission and Conservation District staff.	\$222,957	In FY 21 there was an average of 5,358 unique visitors to OKMaps/month.
Water Quality / Wetlands Program	Technical lead for EPA 319 Nonpoint Source Pollution. Leads the state's wetland working group to developing the state's Wetland Working Plan among all partners. Implements soil health education.	\$8,542,974	Approximately 3.96 million.
Administration	General agency administration, office management, mail, communications, legislative liaisons, general counsel/legal, etc.	\$1,016,267	49 agency staff and 84 conservation districts.
ISD Data Processing	Technology Solutions and support to agency.	\$468,895	49 agency staff and 84 conservation districts.



Program Details

Oklahoma Conservation Commission | FY 2022 Budget | \$36,528,338

Abandoned Mine Land (AML) Reclamation Program | \$4,165,012

Abandoned Mine Land (AML) protects lives, repairs scarred land, and improves the environment. The primary objective is to protect the public from hazards resulting from past coal mining practices by eliminating risks through the reclamation of abandoned surface and underground coal mine sites that pose the highest threat to the public's health, safety, and general welfare. To accomplish the mission of the AML program, abandoned mine sites must be identified, inventoried, assessed, prioritized, right-of-entry acquired, plans developed, surveys performed, design completed, construction contracted, construction performed with AML inspection, vegetation established, and maintenance monitored for at least two years. AML also responds to emergencies created by sudden occurrences involving abandoned coal mines when a public health or safety issue requires immediate action.

Conservation Programs (Watershed Ops and Maintenance) | \$12,461,731

Watershed Ops and Maintenance provides technical and financial assistance to conservation districts in support of the districts' responsibilities to operate and maintain 2,107 upstream flood control dams. These dams represent a \$2 billion public infrastructure that provides \$91 million in state benefits annually. The Watershed Program works in cooperation with the Natural Resources Conservation Service and conservation districts, to provide technical and financial assistance to modify high hazard dams to ensure they meet state dam safety criteria for reducing the risk of loss of life and improving public safety. The Locally Led Conservation Cost-Share Program provides funds to conservation districts to assist landowners to install conservation practices on the land to reduce soil erosion and improve water quality.



Program Details

Field Services | \$9,650,503

Field services funding is provided to the state's 84 conservation districts for personnel and operations to support the administration of their duties pursuant to the Conservation District Act, Title 27A, and Chapter 3 of the Oklahoma statutes. District Services provides tools, training, and technical assistance to conservation district boards and employees on public official governance, personnel management, and financial management in compliance with state laws, rules, regulation, and policy.

GIS/IDS Data Processing | \$222,957

The Office of Geographic Information (OGI) provides Geographic Information Systems (GIS) and Information Technology (IT) support to Commission and Conservation District staff. Within this program the Office of Geographic Information manages the state's geospatial data clearinghouse, OKMaps, which provides authoritative geographic information to the public, government agencies, businesses and educational institutions inside and outside Oklahoma

Water Quality / Wetlands Program | \$8,542,974

Water Quality and Wetlands program is responsible for identifying state waters impaired by nonpoint source pollution and then prioritizing and implementing projects to reduce pollutants by measurable amounts and improving water quality in effort to remove streams from the state's List of Impaired Waters (Clean Water Act Section 303(d)List). The agency is responsible for preparing and updating the state's wetlands conservation plan and coordinating the state's Wetland's Working Group to conserve, enhance, and restore the quantity and biological diversity of wetlands in Oklahoma. As federal and state funds are available, OCC provides management of funds on a watershed basis to assist landowners with installing conservation practices to address water quality problems. The Soil Health Education Program, in cooperation with conservation districts and other partners, educates agricultural producers and other citizens about soil health and the potential for regenerative farming. In cooperation with conservation districts and other partners, this agency division educates citizens across the state about water quality and nonpoint source pollution and trains citizen volunteers to collect data that can be used to supplement the state's data collection capabilities.



AGENCY ACCOMPLISHMENTS

- Completed 2,107 dam safety inspections, performed maintenance on 639 dams, completed remedial repairs on 5 dams, completed flood damage repairs on 5 dams and responded to more than 19,500 Okie One-Call tickets to prevent damage.
- Delivered the locally led cost-share program to 833 land managers, leveraging \$1.56 million in state funds against \$1.27 million in private funds to apply best management practices to improve soil health and water quality. Assisted USDA-National Resource Conservation Services in delivery of \$37.4 million of federal conservation assistance to Oklahoma landowners through Farm Bill Programs.
- Delisted 6 stream segments from the impaired streams list. Assessed the health of streams and rivers by maintaining 300 monitoring sites and collecting over 1000 water samples.
- Executed construction contracts on 4 Abandoned Mine Reclamation sites, repaired and revegetated 5 sites, performed assessments and ranked public safety risk on 17 sites.

AGENCY GOALS FOR FY2023

- Maintain the \$2 billion public infrastructure and sustain the \$96 million in annual benefits by continuing to perform the inspections, and operation and maintenance of the state's 2,107 flood control dams.
- Increase conservation district effectiveness in delivering the locally led cost-share program; continue providing staff develop opportunities for district staff utilizing available digital platforms; assist USDA in delivery of Farm Bill Programs.
- Develop at least 5 nonpoint source success stories; collect >1,000 water quality samples; and educate more than 10,000 Oklahomans through Blue Thumb.
- Soil Health Team will mentor at least 50 people; participate in at least 15 field days; and support soil health conservation on at least 1,000 new acres each year.
- Restore \$3 million of federal funding for the state AML program; reclaim 2 sites and 107 acres.



OKLAHOMA CONSERVATION COMMISSION ADMINISTRATION STAFF / DISTRICT SERVICES STAFF SUMMARY OF ACTIVITIES FOR OCTOBER

Monday, March 07, 2022

Executive Director/Assistant Director

- · Met with the Soil Health Team for a Strategic Planning session.
- · Working with NRCS and Chickasaw Nation on providing conservation planning in the Chickasaw Nation
- Participated in NACD Annual meeting in Orlando, FL. Represented Oklahoma on the NACD Tribal Resource Policy Group, NASCA winter meeting, NACD South Central meeting and presented to the President's Association on the National Land and Range Judging Contest
- · Participated OCIA Conservation Commission Underwriter Due Diligence for upcoming bond sale
- · Participated in OPCIE Zoom call concerning partnering on research, education and outreach linking soil health to healthy food and healthy people
- · Attended OACD executive board meeting.
- Participated in the NACD annual meeting in Orlando, FL. Participated in the Conservation Sustainability Institute with Agriculture Futures of America; NASCA winter meeting; NACD South Central meeting and the Stewardship and Education committee meeting.
- · Participated in a Zoom meeting with NRCS and the Chickasaw Nation to discuss potential for shared position for conservation planning.
- · Reconciled EGID billing for February.
- · Worked with Clancy to develop a tracking spreadsheet for agency deposits.
- · Made presentations to NRCS Teams 5 and 13 about the ongoing feral swine project.
- · Continued to revise the conservation district handbook.
- · Prepared responses to district requests regarding retirements / upcoming vacancies.
- · Processed invoices.
- · Developed Commission meeting agenda and agreements exhibit.

Clancy -

- · Assisted districts with end of year tax questions and corrections
- · Continued to track leave accrual issues/elevated issue to L. McKeithan with OMES
- Scanned 2021 preclaims (still lack November & December, awaiting return of forms from accounting)
- Handbook revisions with Lisa and Janet
- · Reviewed district leave policies
- · Reviewed district payroll and terms of employment forms
- · Reviewed CPO orientation information
- · Processed district director appointments/printed certificates & letters

- · Assisted Maryanne with PeopleSoft Financials access form
- · Conducted district teams training sessions; topic was filing meetings
- · Assisted Paige with p-card statement
- · Assisted Kay CCD new secretary in office
- · Worked with Cotton CCD to make payroll correction
- · Checked in claims
- Restacked boxes in the basement storage area
- · Processed OPERS exception report
- · Assisted Cherokee CCD with final payroll and leave payout for terminated employee
- · Participated in OACDE conference call
- · Sent March district teams training invites; topic will be I-9 completion
- · Assisted Kay CCD with longevity payment
- · Research contract nonperformance options for Tarron
- · Prepared for state meeting/participated in final planning sessions
- · Assisted Lincoln CCD with quarterly tax report amendments
- · Began updates to JPO and Budget guidance documents
- · Attended OACD state meeting
- · Participated in National Land & Range Judging committee meeting
- Participated in Communications Committee meeting

General/Misc throughout the month:

- · Paid bills/completed works coding/Pcard report as needed
- · Provided district assistance as needed/requested
- · Update website as needed/requested
- · Processed preclaims and claims
- Ran OPERS and Longevity reports, checked longevity payments and annual leave balances, verified personnel action forms in database
- · Made additions/edits to The Ripple Effect on behalf of District Services
- · Core queries/reports as needed/requested
- Set-up/took down video conference set-up as requested; scheduled online meetings as requested
- · Updated fund report
- · Ran daily ABAC reports

Tarron -

- · Mail distribution for Conservation Commission
- · Prepared the Commission Meeting minutes from the previous regular scheduled meeting for review and approval
- · Finalized March Commission meeting packet: Prepared tentative meeting agenda; Agreements exhibit, Recommendations for Appointment exhibit, Administration Division Monthly Summary, Commissioner Travel Claims
- · Compiled the tentative meeting packet for hard-copy and email distribution to Commission members and principal staff and sent email Meeting Notice
- · P-card purchases/works coding
- State Meeting planning with staff and assisting Sarah Blaney with help for State Meeting as well.
- · Sending out updates on BrightPath progress as required

- Participated in BrightPath Monthly Meeting; expecting to go live in May of 2022.
- · Participated in Awards Recognition Committee Meeting
- · Book Commissioner lodging
- Watershed dam inspection organization project ongoing; updating years 2017-2021.
- · Timekeeper for Administration, Conservation and GIS
- · Run 645 ESS Query Report for Director review
- · Coordinated Multi-Generational Meeting at OK Elec Coop with Kari Kuykendall. Meeting has been pushed back to April 13.
- · Mileage reports for Administration, District Services and Conservation
- Other administrative duties such as answering main line, filing, maintaining Executive Director's calendar, ordering office supplies for the Conservation Commission & setting meetings, and facilitating meetings for other staff and any other special requests.

COMMUNICATIONS OVERVIEW

Developed a detailed communications coverage approach for two major upcoming events: The Oklahoma Association of Conservation Districts State Meeting and the National Land & Range Judging Competition.

OACD: Prepared a detail plan for the three-day event. I will shoot photos with my camera for OACD and the OCC archives, but will also take photos with my phone for social media. Rather than posting constantly, I organized this approach and detailed what posts will go to Facebook, Instagram, Twitter or all three. In this process I gathered bios for the speakers and lists of award winners from OACD and NRCS. This should provide for very thorough coverage.

National Land & Range Judging: For this three-day event I detailed which events I will be taking photos at - Day 1 practice, Day 2 practice, National Competition — with both the camera and with my phone for social media. This plan includes my work with Macee Hammack who will be in charge of the video responsibilities and will be taking awards photos. Also included are pre- and post- press releases that I will write and distribute. Macee will post photos to Flickr.

Others:

Worked with ODAFF to sign OCC up for Ag Day at the Capitol

Worked with WQ Director Shanon Phillips on plans for Ag Day at the Capitol

Worked with WQ Director Shanon Phillips on plans for Conservation Day at the Capitol

Worked with WQ Director Shanon Phillips on plans for Oklahoma City Farm Show

Contacted Ron Hays about cross promotion of Conservation Day at the Capitol and opening day of the Oklahoma City Farm Show

Developed Trusted Advisor spotlight nomination for OCC for Gregg Scott; requested by NACD Developed Trusted Advisor spotlight nomination for NRCS for Steve Alspach; requested by NACD

NACD then requested additional information to submit Alspach for the Trusted Advisor of the Year award.

Created a 10-part series of social media posts to promote the OACD State Meeting.

Also promoted OACD State Meeting in multiple editions of The Ripple Effect

Requested winter weather photos from OCC staff and Conservation Districts. Received **more than 20 photos**. Posted those to social media and then archived several.

Districts Services Coordinator Clancy Green updated "hero" or main photos to areas of the OCC website; Clancy Green also provides updates to: Calendar updates, "In The Know," as well as other District information.

I have now added all 21 NRCS webinars.

Shared website reader contact form inquiries with the proper directors

Worked with Koch Communications on website issues resulting from updates. They fixed the issues and have created a new approach to hopefully prevent this from occurring again.

The Enid News & Eagle requested information about Soil health program and led them to use our General Mills story with our photos.

Reviewed release material for NRCS

Prepared and delivered training for NRCS Public Affairs specialist Macee Hammack at the request of NRCS Acting State Conservationist Jamey Woods

Communicated with Macee Hammack of NRCS about contacting Sarah Blaney regarding OACD program

Worked with on posting Estate Planning & Heir's Property Workshop to OCC YouTube Channel

Coordinated with Assistant State Director Lisa Knauf Owen on presentations regarding feral swine for NRCS webinars

Added content to and posted several photos provided by Executive Director Trey Lam from NACD Meeting in Florida

Posted job openings, internships to social media as requested by HR Director Kari Kuykendall

Posted Leopold award announcement provided by Sand County Foundation; but also posted the OCC feature I had written on Katie Blunk for the Blue Thumb calendar series

As requested by WQ Director, created a template for use by Conservation Districts regarding Poultry Litter Transfer program

As requested by Executive Director and Assistant Director, created a template for use by Conservation Districts regarding Partners for Fish and Wildlife Program's Prescribed Burn Program.

Sent out special release for Blue Thumb regarding training at Woodward March 26-27 as requested by Cheryl Cheadle. Directed this to media in that area.

Communications update:

- * OCC Facebook has 4,430 people who like the page. This is an increase of 2,474 likes since April 2019.
- * Instagram, from Feb. 20, 2020 to Feb. 18, 2022, the OCC Instagram grew steadily. With 379 followers that's an average of about 16 new followers per month.
- * Our Twitter account has 17 followers.

In addition to Facebook, Instagram and Twitter, we also have news releases, a newsletter, a regular magazine feature article, a YouTube Channel, and an updated website calendar.

GENERAL COUNSEL FEBRUARY 2022 SUMMARY

Meetings Attended:

	February 3	Principal Staff Meeting - TEAMS
	February 3	Conservation District Handbook Committee – TEAMS
	February 4	Oklahoma Attorney General's Office – Conference Cal
	February 7	Commission Meeting – OKC, OK
	February 10	Conservation District Handbook Committee – TEAMS
	February 11	BrightPath CAN Monthly Meeting – TEAMS
>	February 25	Meeting with Noble County DA - ZOOM

Conservation District Issues:

- Responded to issues and questions for or on behalf of the following conservation districts: Arbuckle CD, Logan County CD, McClain County CD, Okfuskee County CD, Sequoyah County CD South Caddo CD, and Wagoner County CD
- > Responded to questions or issues by conservation districts regarding the following topics: letters to landowners about flood control structures, encroachment agreement, grow houses below dams, principle pipe filled with concrete, consent of Junior easements draft, easements on DamWatch, and discussion and sharing of information with company planning two wind energy projects (Horizon Hill and White Rock Project)

Rehabilitation and Repair Projects:

- ➤ Upper Black Bear Creek Site 62 The City of Perry has been clearing land rights for this site. The City has filed eminent domain on three property owners: Bales, Vann, Lake Farms. All other landrights have been acquired. Also have pending issue with Rural Water District line that is in the rehabilitation work area and a conflict on who will be paying to move the line.
- ➤ Sallisaw Creek Site 33 The case has been set for hearing for March 9 to move forward with the landowners' petition for judicial review of the decision by the OWRB. The Page 1 of 3

- District has been approved by the court as an "Intervenor" which has allowed the District to push this case forward.
- Fourche Maline 7M Working with the City to address the relocation of an oil and gas road. The City is looking at the cost to relocate the road.

Other Flood Control Issues:

- ➤ **Bear-Fall Coon Creek Site 20** Actively working on scheduling a meeting date with the landowners and their engineer and attorney to discuss the location of his home below the dam and the results of a breach study done on the dam.
- ➤ **Caddo Creek Sites** Working on a draft Encroachment Agreement between the District and Ringling Solar/Hectate for the location of the solar farm facilities as well as payment to the District for the damages to the multiple flood control structures by the landowner that cost the District almost \$210,000 in repairs.
- ➤ Little Wewoka Creek Site 1 Waiting on the Muscogee Creek Nation to coordinate discussions with the landowners; email sent mid-January.
- ➤ **Kadashan Bottoms Site 2** Landowners want to review the designs as we progress on the project. Waiting on the design.

AML:

- General administrative correspondence and reviews
- McGirt AML issues
 - Correspondence and discussions with OAG
 - Reviewed supplemental filings in Defendant's Muscogee Creek Preliminary Injunction
 - Discussion on extension of time for response on Preliminary Injunction
 - Discussions with OAG on possible language regarding ongoing discussions with the
 DOI
 - Drafting of Supplemental Declaration for response to Defendant's Muscogee Creek
 Preliminary Injunction
 - Review draft answers to refiled counterclaims
 - Review and share AML monthly expenses and funding estimates with OAG
 - Updated timeline of all the legal filings and actions

General Commission Issues:

- Contracts and Agreements: 3
- Human Resources Issues: 1
- Document Reviews: 2
- Research Projects: 2
- **❖** Bond
- Other small projects: 1

OKLAHOMA CONSERVATION COMMISSION WATER QUALITY DIVISION FEBRUARY MONTHLY SUMMARY

Shanon Phillips, Director March 7, 2022

Illinois River Riparian Easement Program

- Riparian exclusion payments have been made with the help of the three participating districts. The projected totals include a total of 31 landowners for the year 2021 totaling 1,498 acres and a total payout of \$88,710.30. These agreements are spread across three counties as follows:
 - Cherokee County Payments have been made to 4 landowners for a total of 328.3 acres of riparian exclusion and a total payment of \$20,682.90.
 - Delaware County Payments have been made to 3 landowners for a total of 75.9 acres of riparian exclusion and a total payout of \$5,009.40.
 - Adair County Payments have been made to 24 landowners for a total of 1,050.8 acres and a total payout of \$63,018.

Blue Thumb February Report

Blue Thumb Water Quality Education Program
Water Quality Division, Oklahoma Conservation Commission
Report for Cheryl Cheadle, Candice Miller, Kim Shaw, Becky Zawalski, Rebecca Bond

Compiled activity for January: + 124

104 people were reached through face-to-face education and outreach; we also had 20 engagements, 11 likes and 3 shares on Facebook. (These numbers are for videos and educational outreach beyond our usual social media activity. The numbers were retrieved on February 17, 2022.)

Ongoing Activities: Bug collections and quarterly Q/A; recruiting new Yard by Yard participants

February Activities:

Blue Thumb Trainings:

No trainings were offered in February.

Other Education and Outreach Activities:

- 2/2: Becky participated in the Science Museum's 2022 Women in Science Panel (virtual event)
- 2/9: Creek experience at The Dream Center, Tulsa
- 2/24: Kim will offer a data interpretation workshop to RSU students (virtual event)
- 2/25: Tulsa School of Arts and Sciences STEM Night (volunteer-led event)

Presentations Given by Staff or Volunteers:

Cheryl will give a presentation about Yard by Yard to the Human Community Network on 2/23. This will be a virtual event.

Meetings, Calls and Conferences or Trainings Attended by Staff:

- 2/1: Blue Thumb staff meeting
- 2/3: Meeting with GRDA to plan summer camps
- 2/7: Commission Meeting
- 2/7: Yard by Yard meeting
- 2/8: Interagency Integrated Report meeting
- 2/8: VM Webinars subcommittee meeting
- 2/9: Style Guide subcommittee meeting
- 2/9: Project WET environmental justice webinar
- 2/9: Project WET EE360 Q and A session
- 2/15: Blue Thumb staff meeting
- 2/15: Project WET Council meeting
- 2/16: Leveraging BT Data sub-workgroup meeting
- 2/16: IR sub-workgroup meeting (To List or Not to List)
- 2/17: Kickoff meeting for Bishop Creek WBP
- 2/22: Planning meeting for Full Circle Citizenship Workshop in Broken Arrow
- 2/22: Planning meeting for Fish School
- 2/23: Style Guide Subcommittee meeting
- 2/23: Communications Committee meeting
- 2/28: OACD State Meeting

Work in Priority Watersheds:

- 2/8: Candice was awarded the Golden Paddle for her efforts with IRWP
- 2/10: Crow Creek Community meeting
- 2/15: Received EPA comments on WBP for Lake Wister

Groundwater Screening Events:

There were no groundwater screening events in February.

Activities Scheduled for March

- 3/1: OACD State Meeting-Rebecca will present
- 3/1: Project WET I & T meeting
- 3/2: Assessment to Implementation Workgroup meeting
- 3/2: Human Community Network webinar
- 3/5-6: Blue Thumb Training in McAlester
- 3/8: Blue Thumb staff meeting
- 3/9-10: WQ staff retreat
- 3/14: VM Webinar subcommittee meeting
- 3/15: Yard by Yard meeting
- 3/15: Project WET Council call
- 3/15: Friends of Blue Thumb meeting
- 3/16: OCLWA Board meeting
- 3/21: VM Workgroup meeting
- 3/22: Blue Thumb staff meeting
- 3/23: Style Guide subcommittee meeting

3/24-25: Summer intern interviews

3/26-27: Blue Thumb Training in Woodward

3/30-31: Bryan County CD Natural Resource Days 3/30: Harper County CD Groundwater Screening

Management Staff

- 1. Participated in the following meetings/calls:
 - a. Coordination call on Blue River project efforts (02/01)
 - b. Coordination call with AR partners on Illinois River WIP efforts (02/01)
 - c. Principal staff (02/03)
 - d. CNMP working group (02/02; 02/09; 01/19)
 - e. Illinois River Watershed technical working group (02/03; 02/17; 02/24)
 - f. OK Tech WG on III. River (02/10; 02/14)
 - g. General Mills project update (02/04)
 - h. Commission Meeting (02/07)
 - i. Yard by Yard project partnership coordination (02/07)
 - j. AFT project update (02/11)
 - k. Integrated Report interagency group; follow-up call (02/08)
 - I. OCC/NRCS water quality team update (02/15)
 - m. Ag subcommittee on NMP bill (02/15)
 - n. OCLWA Executive Committee (02/16)
 - o. Capstone project update (02/16)
 - p. Intra-Division workgroup (List-not List) (02/16)
 - q. Intra-Division workgroup (Ref. criteria) (02/17)
 - r. Poultry project outreach meeting, Idabel (02/22)
 - s. RCPP project discussions (02/25)
 - t. OACD Annual Meeting (2/27-3/1)
 - u. Many conference calls with various Division and agency staff throughout month
- 2. Prepared WQ Draw
- 3. Paid invoices
- 4. Developed information for Match report
- 5. CPR/First aid certification training
- 6. Performed many administrative tasks
- 7. Worked on numerous IT related issues
- 8. Responded to numerous internal and external info requests throughout the month

Soil Health Education Program

- Blane worked with Adair CCD to plan a field day
- Jimmy spoke at No Till On The Plains winter conference in Wichita. Meg and Trey attended.
- Jimmy presented at multiple other soil health events across the US.
- Meg, Blane, Shanon and Maryanne worked with American Farmland Trust and OSU to finalize
 the first two Oklahoma soil health farm case studies. Preparing to present them at the OACD
 annual meeting in Guthrie, along with the farmers.
- Soil Health Team and leadership had a day-long strategic planning meeting to determine the direction of the program going forward

- Leadership finalized and published position announcement seeking a new director for soil health program
- Leadership put together a proposal for how state money supporting soil health through new legislation will be used
- Participated in Red Cross first aid and CPR virtual training
- Meg visited a new urban farmer in Stillwater to help plan their flower farm operation
- Blane spoke to the soils class at NEO A&M
- Meg attended 2 webinars on carbon credits, by Cargill and Ranching For Profit
- Researched how social media can be best used to further the Soil Health Team and OCC's reach
- Continued to work on redesigning the Soil Health Team's trade show booth setup to better engage producers
- Blane put together soil and vegetation maps for a producer in Blanchard
- Blane attended Grady CCD's prescribed burn workshop

Monitoring

- Continued routine water quality monitoring for the Rotating Basin Project 5.4 (RBP 5.4) (Lower Red River Basin) cycle.
- Continued routine water quality monitoring for the Rotating Basin Project 1.5 (RBP 1.5) (Upper South Canadian and Grand Neosho Basins) cycle
- Continued monthly water quality sampling at 3 stream sites in the Little Beaver Creek watershed in support of the Little Beaver NRCS National Water Quality Initiative (NWQI)
- Continued support for the monitoring of Holi-Tuska Creek in support of the New Spiro Lake Project in LeFlore County
- Continued subsampling macroinvertebrate collections in preparation for identification by the taxonomist
- Continued final winter macroinvertebrate collections on the Rotating Basin Project 5.4 (RBP 5.4) (Lower Red River Basin) cycle.
- Continued winter 2022 macroinvertebrate collections on the Rotating Basin Project 1.5 (RBP 1.5) (Upper South Canadian and Grand Neosho Basins) cycle

Wetlands

- Completed approximately 20 wetland determinations.
- Responded to citizen requests for locating restorable wetlands through the Wetland Registry hosted on the Wetlands Program Website.
- Conducted mitigation plan review for potential wetland mitigation properties for an *In-Lieu-Fee* program and wetland mitigation banks.
- Continued coordination with Oklahoma State University (OSU) on a floodplain wetland mapping project.
- Continued revising protocol for Restorable Wetland Identification Protocol (RWIP) to improve the ability of the method to locate sites with a high potential for restoration feasibility.
- In coordination with OSU, continued drafting a guidebook and training program for the Oklahoma Rapid Assessment Method (OKRAM), a protocol that can be used to determine wetland condition.

 Began preparation for the National Wetland Condition Assessment Intensification Project, to collect data at an additional 17 wetland sites this summer, to complete a state assessment of wetland health and continue to refine OKRAM. Submitted the intensification Quality Assurance Project Plan.

Technical Writing & Records Management

Staff conducted the following activities:

- Fulfilled multiple information requests
- Entered sampling information
- Performed routine quality assurance on monitoring data
- Continued analyses to track trends in stream health across the state using the last 20 years of Rotating Basin Program monitoring data.
- Continued trial of electronic data collection for the Rotating Basin Program
- Completed the Rotating Basin 3.4 Quality Assurance Report following updated Quality Control System guidance.
- Completed outreach e-mails to Conservation Districts in Basin 2 ahead of sampling commencement this spring.
- Submitted the Quality Assurance Program Plan for Basin 2 Cycle 5 of the Rotating Basin Program
- Completed quarterly meter calibration
- Submitted the Nonpoint Source Program Annual Report



Blue Thumb—In Pictures February 2022



New Volunteers!

We have several new volunteers after a successful training at Oklahoma State University in Stillwater this month!

Attendees were split into two groups, attending a different training each day. One of the days focused on stream ecology education, where everyone learned all about Blue Thumb, stream ecology concepts, and seined for fish and bugs. The second day, participants went through all the steps to perform the monthly chemical monitoring on a creek.

All in all, we had some very good discussions about a lot of different things!













More and More Bugs

This month continues our winter macroinvertebrate sampling, and wind, rain, snow, or sunshine, our volunteers sure are dedicated! Even with some cold weather, people continued to show up for their bug collections!



Education, Education

Cheryl Cheadle took advantage of some of the beautiful weather we've had this past month and did a lot of education work with children. She also loaned some educational live fish from the Bristow office so kids could learn about them at the Woodward Park Outdoor Classroom. In addition, took kids to explore the creek at the Tulsa Dream Center.





OKLAHOMA CONSERVATION COMMISSION OFFICE OF GEOGRAPHIC INFORMATION & TECHNICAL SERVICES DIVISION MONTHLY SUMMARY

Mike Sharp, State Geographic Information Coordinator & Director February, 2022

OGI & TS Activity

- Worked on various hardware and software support issues for OCC non-OMES computer systems.
- Followed up on and provided assistance regarding OMES helpdesk tickets submitted by OCC and District staff.
- Routine server, software and anti-virus and anti-spam maintenance on OGI computer systems.
- Worked on various office IT issues.
- Worked with various conservation districts on IT issues.

Geographic Information System (GIS) Activity

• Provided GIS services to AML, WQ, Soil Health, District Services and Administration.

Office of Geographic Information/State Geographic Information Council

- Worked on OKMaps servers, software and data.
- Compiled parcel data for statewide parcel data layer.
- Worked on NG911 IT systems configuration and backup.
- Provided support to OKMaps users.
- Worked on PSAP boundaries.
- Worked on NG911 and OKMaps grants management
- Created agenda and minutes for February OGI Council meeting
- Made preparations for GIS Day at the Capitol to be held on March 9.
- Met with Senator Daniels and Representative Townley concerning SB 1283 to discuss proposed changes in statute defining governor appointments to the State Geographic Information Council. SB1283 removes language requiring the Council to make recommendations to the governor.

OKLAHOMA CONSERVATION COMMISSION ABANDONED MINE LAND DIVISION MONTHLY SUMMARY

Robert W. Toole, AML Program Director

March 7, 2022

AML Project Management

Initiated non-coal AML inventories for:

- Craig County CD
- Nowata County CD
- Rogers County CD
- Sequoyah County CD

Completed initial non-coal AML inventories for:

- Cimarron County CD
- Haskell County CD
- Muskogee County CD
- McIntosh County CD

AML Administration

- Initiated review and development of rules for non-coal AML program.
- Initiated state-wide non-coal AML inventory.
- Created non-coal AML data layer on OK Maps.
- Created non-coal inventory worksheet.
- Developed database criteria for non-coal inventory.
- Conducted AML staff workshop on non-coal inventory process.
- Participated in TEAMS meeting with National Association of Abandoned Mine Land Programs to develop guidance for non-coal AML funding.
- Reviewed and commented on multiple versions of second supplementary to DOI/OSMRE preliminary injunction.
- Grants Management: paused pending outcome of litigation.
- Budget & Financial Management: on-going
- Personnel Management: on-going
- Equipment Management: on-going
- Operations Management: on-going
- Submitted AML articles for The Ripple Effect.
- Managed AML information on OCC website.
- Participated in OCC Style Guide workgroup.

OKLAHOMA CONSERVATION COMMISSION CONSERVATION PROGRAMS DIVISION

Tammy Sawatzky, Director March 7, 2022

Administration

- Reconciled O&M and rehab financial records.
- NRCS agreement management for watershed activities and remedial repairs. Prepared and submitted performance and financial reports for three agreements. Prepared and submitted request for payment for three agreements totaling \$348,399.
- Participated in an underwriter due diligence call for the sale of bonds for rehabilitation funding.
- Conducted the CPD staff meeting.
- Attended and made a presentation at the McClain County watershed landowner meet and greet.
- Conducted a per-work meeting for the Logan County logiam project.
- Attended Commission meeting.
- Prepared CPD report for Commission meeting.
- Claims processed:

	# of Claims	Amount	
CPD Administration	4	\$ 631.47	
Rehabilitation	1	6,605.11	
District O&M	7	142,891.41	
	TOTAL	\$150,127.99	

<u>Administrative Programs Officer - Paige Porter</u>

- Conducted small group meetings with Watershed Aides / Techs as December follow up and individual troubleshooting with Excel. Rescheduling 3 for March.
- Reconciled and submitted December P-card statement and activity.
- Continued Grady Co. Workshop build process. Topographical survey and soil tests ordered through A&E.
- Watershed Tech and Aide Equipment reports received for sOCCer inventory.
- Preparation for State OACD meeting presentation on Regenerative Ag with Jimmy Emmons and panel, February 28th- March 1st, 2022. Teams meeting: Jimmy Emmons, Dan Kittredge (BioNutrient), Kris Patton (Chickasaw Nation), Steve Rhines (Noble Research Institute).
- Worked with OMES SLS to vet and contract two State of Oklahoma facilitator/presenters for State Meeting sessions focused on District Employees.
- Organized OCC staff support at OACD State Meeting.
- Joined OACDE conference call (43 district employees), Thursday 2/17/22 on experiences with Covid/telework.
- Procured audience engagement and polling platform for use at State Meeting through partnership of OCC and OACD.

<u>Cost-Share Program - Taylor Marshall</u>

- Received and processed cost-share claims for Payment.
- Organized director participation forms and ranking systems as they were sent in.
- Began work on Conservation Programs Digital Media Organization by scanning photos into computer.
- Began Labeling Digital Photo files by Date, Event and Location, when possible, given the information provided.
- Completed Technical writer HQ Grant Writing Certification Course.

- Continued work on Style Guide and Conservation Commission Logo Mock-ups.
- Attended Style Guide Committee Meetings.
- Attending OCC Communications Committee Meeting.
- Attended Neighbor to Neighbor Program Producer Meeting in Idabel, OK.
- Worked on OACD State Meeting Planning to Include Sparking the Conservation Conversation Booth and Photo Opportunities
- Began work on grant proposal for the Conservation Partners Program Southern Great Plains Conservation Grant.
- Claims processed:

# of Claims	# of Districts	Claim Amount		
PY 23				_
46	27	\$120,337.63		
Brush Management		257.75 acres	Well	4
	Pond	22,251.6 cy	Irrigation Management	1 unit
Heavy Use Protection Area		3,067 sf	Pipeline	1,236 ft
	Pumping Plant	1	Watering Facility	1,474 gal
	Fence	3,111 ft		

Watershed Rehabilitation and New Construction

- NRCS rehabilitation and new construction agreement management. Prepared and submitted performance and financial reports for 11 agreements. Prepared and submitted request for payment for one agreement totaling \$2,043,124.
- Cottonwood 54 Continue to work with the contractor on final payment documentation.
- Upper Elk 23D construction continues
- Administrative, technical and land rights assistance to:

Rehabilitation

Sequoyah County – Sallisaw 33 and Sallisaw
36

Town of Wilburton – Fourche Maline 7M
City of Perry – Upper Black Bear 62
Pontotoc County – Upper Clear Boggy 26
LeFlore County – Caston Mountain 1 and 2
East Canadian County – Uncle John 10
New Construction
Love County – Lower Bayou 12

Logan County – Cottonwood 54

Town of Meeker – Quapaw 15
NFRR – Upper Elk 23D
Latimer County – Boiling Springs 1
Adair County – Scraper Hollow 2

Pittsburg County – Brushy Peaceable 5

Operation & Maintenance - George Moore & Johnny Pelley

• Technical, administrative, and legal/easement assistance to 11 Conservation Districts:

Dewey County Kiowa County North Caddo Hughes County
Logan County Pontotoc County Grady County McClain County
Okmulgee County Payne County Coal County

District board meetings attended: Dewey County

Approved Wildlife Services requests for beaver removal for:

<u>District</u>	<u>Project</u>
Johnston County	Delaware 2
Seminole County	Little Wewoka 4

• Approved \$13,000 of O&M funding requests:

<u>District</u>	<u>Project</u>	<u>Amount</u>
East Canadian County	Uncle John 5 - repair erosion around spillway pipe	\$3,500
McClain County	Owl 3, 4, & 9 - remove large trees from back slope	6,000
Oklahoma County	Kickapoo Nations 4 – repair fence & gates	3,500

- Performed a video pipe inspection on Finn 104 in McClain County. The inspection revealed that concrete has been placed in the outlet pipe.
- Attended the McClain County watershed landowner meet and greet.
- Began planning work for watershed maintenance team to assist McClain County CD and Pawnee County CD to clear trees and brush on several watershed dams. Due to weather Seminole County CD was rescheduled to June.