AGENDA

OKLAHOMA CONSERVATION COMMISSION

Agriculture Building Board Room • 2800 N Lincoln Blvd • Oklahoma City, Oklahoma Monday, June 07, 2021 – 9:30 a.m.

PUBLIC ACCESS TO IN PERSON MEETING (LISTENING ONLY)

URL – https://www.uberconference.com/okconservation

Conference Number - 877-865-2424 Alternate Phone – 405-293-8494 *No PIN Needed*

Public Access to handout material: www.ok.gov/conservation

- 1. Call to Order
- 2. Roll call
- 3. Pledge of Allegiance
- 4. Discussion and possible approval of the May 03, 2021 regular meeting minutes.
- 5. Discussion and possible approval of Claims and Financial Statement Summary (Exhibit #1)
- 6. Recognition of Commission Employees:
 - a. Lisa Knauf Owen, Assistant Director, for 30 years of service.
- 7. Presentation of Commission Agreements (Exhibit #2):

Discussion and possible approval of the following new agreements:

- a. Oklahoma Office of Emergency Management 9-1-1 Management Authority (OCC-680) to create the call taking boundaries for each public agency certified by the 9-1-1 Management Authority based on the information certified to the OK Tax Commission.
- b. Arbuckle Conservation District (OCC-681) to provide funds for a full-time Watershed Aide with the majority of time dedicated to O&M program duties. The work area for this agreement is all of Arbuckle and Love County Conservation Districts; with the aide headquartered in Arbuckle Conservation District.
- c. Coal County Conservation District (OCC-682) to provide funds for a full-time Watershed Aide with the majority of time dedicated to O&M program duties. The work area for this agreement is all of Coal and Johnston Counties; with the aide headquartered in Coal County Conservation District.
- d. East Canadian County Conservation District (OCC-683) to provide funds for a full-time Watershed Aide with the majority of time dedicated to O&M program duties. The work area for this agreement is all of Central North Canadian River CD, East Canadian County CD, Kingfisher, Logan and Oklahoma County; with the aide headquartered in East Canadian County Conservation District.
- e. Garvin Conservation District (OCC-684) to provide funds for a full-time Watershed Aide with the majority of time dedicated to O&M program duties. The work area for this agreement is all of Garvin County; with the aide headquartered in Garvin Conservation

District.

- f. Grady Conservation District (OCC-685) to provide funds for a full-time Watershed Aide with the majority of time dedicated to O&M program duties. The work area for this agreement is all of Grady County Conservation District; with the aide headquartered in Grady County Conservation District.
- g. Kiowa County Conservation District (OCC-686) to provide funds for a full-time Watershed Aide with the majority of time dedicated to O&M program duties. The work area for this agreement is all of Kiowa and Washita Counties; with the aide headquartered in Kiowa County Conservation District.
- h. McClain County Conservation District (OCC-687) to provide funds for a full-time Watershed Aide with the majority of time dedicated to O&M program duties. The work area for this agreement is all of McClain County; with the aide headquartered in McLain County Conservation District.
- i. Murray County Conservation District (OCC-688) to provide funds for a full-time Watershed Aide with the majority of time dedicated to O&M program duties. The work area for this agreement is all of Murray and Johnston County Conservation Districts; with the aide headquartered in Murray County Conservation District.
- j. Noble County Conservation District (OCC-689) to provide funds for a full-time Watershed Aide with the majority of time dedicated to O&M program duties. The work area for this agreement is all of Noble, Payne, Pawnee and Garfield County CD; with the aide headquartered in Noble County Conservation District.
- k. Okfuskee County Conservation District (OCC-690) to provide funds for a full-time Watershed Aide with the majority of time dedicated to O&M program duties. The work area for this agreement is all of Okfuskee, Hughes and Seminole County Conservation Districts; with the aide headquartered in Okfuskee County Conservation District.
- 1. Pontotoc County Conservation District (OCC-691) to provide funds for a full-time Watershed Aide with the majority of time dedicated to O&M program duties. The work area for this agreement is all of Pontotoc County; with the aide headquartered in Pontotoc County Conservation District.
- m. Wagoner County Conservation District (OCC-692) to provide funds for a full-time Watershed Aide with the majority of time dedicated to O&M program duties. The work area for this agreement is all of Caney Valley CD, Wagoner, Muskogee, Sequoyah, Nowata, Mayes, Delaware, Craig and Cherokee County CD's; with the aide headquartered in Wagoner County Conservation District.
- n. Arbuckle Conservation District (OCC-693) to provide funding for support of the Watershed Aide position to perform O&M on watershed dams. Funds can only be used for Commission approved expenses.
- o. Coal County Conservation District (OCC-694) to provide funding for support of the Watershed Aide position to perform O&M on watershed dams. Funds can only be used for Commission approved expenses.
- p. East Canadian County Conservation District (OCC-695) to provide funding for support of the Watershed Aide position to perform O&M on watershed dams. Funds can only be used for Commission approved expenses.

- q. Garvin Conservation District (OCC-696) to provide funding for support of the Watershed Aide position to perform O&M on watershed dams. Funds can only be used for Commission approved expenses.
- r. Grady County Conservation District (OCC-697) to provide funding for support of the Watershed Aide position to perform O&M on watershed dams. Funds can only be used for Commission approved expenses.
- s. Kiowa County Conservation District (OCC-698) to provide funding for support of the Watershed Aide position to perform O&M on watershed dams. Funds can only be used for Commission approved expenses.
- t. McClain County Conservation District (OCC-699) to provide funding for support of the Watershed Aide position to perform O&M on watershed dams. Funds can only be used for Commission approved expenses.
- u. Murray County Conservation District (OCC-700) to provide funding for support of the Watershed Aide position to perform O&M on watershed dams. Funds can only be used for Commission approved expenses.
- v. Noble County Conservation District (OCC-701) to provide funding for support of the Watershed Aide position to perform O&M on watershed dams. Funds can only be used for Commission approved expenses.
- w. Okfuskee County Conservation District (OCC-702) to provide funding for support of the Watershed Aide position to perform O&M on watershed dams. Funds can only be used for Commission approved expenses.
- x. Pontotoc County Conservation District (OCC-703) to provide funding for support of the Watershed Aide position to perform O&M on watershed dams. Funds can only be used for Commission approved expenses.
- y. Wagoner County Conservation District (OCC-704) to provide funding for support of the Watershed Aide position to perform O&M on watershed dams. Funds can only be used for Commission approved expenses.
- z. OMES Real Estate and Leasing Services (OCC-705) for agency office space in the agriculture building.

Discussion and possible approval of the following amended agreements:

- aa. Jefferson County Conservation District (OCC-629) to carry out tasks that will assist with delivery of USDA/NRCS Farm Bill programs, above and beyond normal assistance provided. **Amendment 1** continues funding for Fiscal Year 22.
- bb. McIntosh County Conservation District (OCC-626) to carry out tasks that will assist with delivery of USDA/NRCS Farm Bill programs, above and beyond normal assistance provided. **Amendment 1** continues funding for Fiscal Year 22.
- cc. Murray County Conservation District (OCC-627) to carry out tasks that will assist with delivery of USDA/NRCS Farm Bill programs, above and beyond normal assistance provided. **Amendment 1** continues funding for Fiscal Year 22.
- dd. Ottawa County Conservation District (OCC-628) to carry out tasks that will assist with delivery of USDA/NRCS Farm Bill programs, above and beyond normal assistance

- provided. Amendment 1 continues funding for Fiscal Year 22.
- ee. American Farm Land Trust (OCC-611) will provide training, guidance and oversight for OCC and partners to develop a tool that characterizes the economic and environmental impacts of adopting soil health practices in a series of case studies such that Oklahoma could expand the model for use in other instances. Will include development of and training on a set of tools as well as development of summary reports for sharing.

 Amendment 1 No cost time extension.
- ff. Grand River Dam Authority (OCC-663) to provide ½ time funding for a GRDA staff position to coordinate the Poultry Partners Project; specifically to facilitate meetings among poultry growers, neighbors and technical experts to design solutions to problems.

 Amendment 1 No cost time extension.
- gg. Natural Resources Conservation Service (OCC-624) to assist with financial support for multiple soil health economic studies across Oklahoma. **Amendment 1** No cost time extension.
- hh. Oklahoma Water Resources Board (OCC-630) to assist with financial support for multiple soil health economic studies and videography across Oklahoma. **Amendment 1** No cost time extension.
- ii. The Nature Conservancy (OCC-623) to assist with financial support for multiple soil health economic studies across Oklahoma. **Amendment 1** No cost time extension.
- Out of State Travel Request (Exhibit #3).
 a. NASCA Board Meeting in conjunction with the NACD Summer Meeting July 24 27, 2021 Chicago, Illinois.
- 9. Discussion and possible approval of Commissioner and staff attendance to the National Association of Conservation Districts South Central Regional Meeting, August 12-13, 2021
 – Eureka Springs, Arkansas
- 10. Discussion and possible approval of Conservation District Director Appointments (Exhibit #4).
- 11. Discussion and possible approval to reappoint Doug Eichelberger to the remainder of his term on the North Caddo Conservation District Board, expiring June 30, 2022.
- 12. Discussion and possible approval to declare the candidates in districts where only one eligible person filed a Notification and Declaration of Candidacy as elected to Position #2 (Exhibit #5).
- 13. Discussion and possible approval to declare Position #2 vacant in conservation districts where no one filed for election (Exhibit #6).
- 14. Review of Conservation District Elections where more than one candidate filed for elected position #2 (Exhibit #7). No action required.

- 15. Unofficial Results of District Director Elections for Position #2 held in Tulsa County Conservation District, Coal County Conservation District, Little River Conservation District and Okfuskee County Conservation District if available (Exhibit #8). No action required.
- 16. Discussion and possible approval of Conservation District Joint Plans of Operations (Exhibit #9).
- 17. Discussion of the Commission's FY2022 Appropriation and Budget. (Exhibit #10).
- 18. Recognition of Karl Jett, Area I Commissioner, for 10 years of service.
- 19. In Person Public Comments
- 20. New Business
- 21. Break (at option of the Chair)
- 22. In Person Partnership Reports:
 - a. Oklahoma Department of Agriculture, Food and Forestry
 - b. USDA-Natural Resources Conservation Service
 - c. Oklahoma Association of Conservation Districts
- 23. In Person Status Reports:
 - a. Oklahoma Conservation Commission Members
 - b. Oklahoma Conservation Commission Staff
 - 1. Trey Lam, Executive Director
 - 2. Shanon Phillips, Water Quality Director
 - 3. Mike Sharp, Office of Geographic Information and Technical Services Director
 - 4. Robert Toole, Abandoned Mine Land Program Director
 - 5. Tammy Sawatzky, Conservation Programs Director
 - 6. Lisa Knauf Owen, Assistant Director
- 24. Discussion and possible action(s) regarding a review of the Oklahoma Conservation Commission Executive Director's salary and compensation established and set during the May 3, 2021 Commission Meeting per Title 74 O.S. 3601.2(B).

PROPOSED EXECUTIVE SESSION

As authorized by the Oklahoma Open Meeting Act in Section 307(B)(1) of Title 25 of the Oklahoma Statutes, an executive session may be held for the purpose of discussing the employment, hiring, appointment, promotion, demotion, disciplining or resignation of any individual salaried public officer or employee.

Pursuant to this provision, the Commission proposes to hold an executive session for the purpose of discussing the employment, duties, responsibilities, and salary of the Executive Director as it relates to the state's statutes and rules regarding "Agency Director Pay Structure."

25. Next Meeting: Thursday, July 1, 2021, Oklahoma Department of Agriculture Board Room, 2800 N Lincoln Blvd., Oklahoma City, Oklahoma at 9:30 a.m.

26. Adjournment

Note: Following adjournment, a luncheon will be held honoring Karl Jett for his service to the State as Area I Conservation Commissioner.

MINUTES

CALL TO ORDER

The Oklahoma Conservation Commission met Monday, June 7, 2021, in the Agriculture Building located at 2800 N. Lincoln Boulevard in Oklahoma City, Oklahoma and via open teleconference. The meeting was called to order at 9:32 a.m. by Chair Phil Campbell. He stated this was a regular scheduled meeting held in accordance with the Open Meeting Law, Title 25, Oklahoma Statutes, Sections 301 and following as amended. The meeting included teleconferencing for the public. The agenda for this meeting was posted at 11:30 a.m. Thursday, June 3, 2021, at the front entrance of the Oklahoma Agriculture Building, 2800 N. Lincoln Boulevard, Oklahoma City. Oklahoma, as well as on the agency's website www.ok.gov/conservation.

ROLL CALL

Tarron Powell, Administrative Assistant, took roll call and the following members were in attendance in person:

Phil Campbell, Chair, Area 2 Member Scotty Herriman, Vice Chair, Area 3 Member Karl Jett, Area 1 Member Gary Crawley, Area 5 Member Clay Forst, Secretary, Area 4 Member

Others in attendance were:

Trey Lam, Executive Director

Lisa Knauf Owen, Assistant Executive Director

Janet Stewart, General Counsel

Bryan Painter, Communication Director

Tarron Powell, Administrative Assistant

Mike Sharp, Office of Geographic Information and Technical Services Division Director

Shanon Phillips, Water Quality Division Director

Greg Kloxin, Water Quality Division Assistant Director

Amy Seiger, Water Quality Division Soil Health Coordinator

Maryanne Dantzler-Kyer, Water Quality Division Env. Proj. Administrative Coordinator

Taylor Frentz, Water Quality Division Soil Health Intern

Jimmy Emmons, Coordinator for Mentoring, Soil Health

Tammy Sawatzky, Conservation Programs Director

Taylor Marshall, Cost-Share Program Coordinator

Johnny Pelley, Watershed Technician

George Moore, Watershed Technician

Janlee Rowlett, Oklahoma Dept. of Agriculture, Legislative Liaision

Emily James, Oklahoma Dept. of Agriculture, Public Relations

Audrey Ochsner, Oklahoma Dept. of Agriculture, Executive Intern

Ed Fite, GRDA, VP of River Ops. and Water Quality

Darrell Townsend, GRDA, VP of Ecosystems and Watershed Management

Jeri Fleming, GRDA, Dir. of Environmental Education and Poultry Partnerships

Sarah Blaney, Oklahoma Association of Conservation Districts, Executive Director Gary O'Neill, Natural Resources Conservation Service State Conservationist Mike Rooker - Guest Charlene Jett – Guest

PLEDGE OF ALLEGIANCE

Gary Crawley led the group in the Pledge of Allegiance.

MINUTES OF PREVIOUS REGULAR MEETING

A motion was made by Scotty Herriman and seconded by Clay Forst to approve the minutes of the May 3, 2021 Commission meeting as written. A roll call vote was taken and those voting aye were: Forst, Herriman, Jett, Campbell and Crawley. Nay votes: none. Motion carried.

CLAIMS/FINANCIAL STATEMENT

Commissioners reviewed the claims register, p-card statement, revenue summary and allotment budget / available cash report as provided by Ms. Owen in Exhibit #1. Ms. Owen stated that they had processed claims totaling \$1,710,463.15 through April 20, 2021. A motion was made by Mr. Crawley and seconded by Mr. Jett to approve the financial reports as presented. A roll call vote was taken and those voting aye were: Forst, Herriman, Jett, Campbell and Crawley. Nay votes: none. Motion carried.

EMPLOYEE RECOGNITION

Mr. Lam presented a 30-year service award to Lisa Knauf Owen, Assistant Director. He spoke of his appreciation for Lisa's drive, education and knowledge she brings to the Commission. Mr. Lam emphasized Lisa's background and how multi-faceted she is. He stated it is definitely a pleasure working with her and someone who is such an asset to the agency. Mr. Herriman added that his congratulations in recognizing Lisa for heart and passion to serve.

PRESENTATION OF AGREEMENTS

Ms. Owen presented 26 new agreements for approval listed as item "a-z" on Exhibit #2. Ms. Owen recommended approval of these new agreements. A motion was made by Mr. Herriman and seconded by Mr. Jett for approval of these new agreements. A roll call vote was taken and those voting aye were: Forst, Herriman, Jett, Crawley and Campbell. Nay votes: none. Motion carried.

Ms. Owen presented 9 amended agreements for approval listed as items "aa-ii" on Exhibit #2. Ms. Owen recommended approval of these amended agreements. A motion was made by Mr. Crawley and seconded by Mr. Forst for approval of the amended agreements. A roll call vote was taken and those voting aye were: Forst, Herriman, Jett, Crawley and Campbell. Nay votes: none. Motion carried.

OUT OF STATE TRAVEL REQUEST

Mr. Lam presented one request for approval as listed as item "a" on Exhibit #3. A motion was made by Mr. Jett and seconded by Mr. Forst for approval of the travel request. A roll call vote was taken and those voting aye were: Forst, Herriman, Jett, Crawley and Campbell. Nay votes: none. Motion carried.

NATIONAL ASSOCIATION OF CONSERVATION DISTRICTS SOUTH CENTRAL REGIONAL MEETING

Mr. Lam provided information about the NACD south central meeting scheduled to be held in Eureka Springs, Arkansas on August 12-13, 2021. He asked Commissioners to notify Ms. Powell as soon as possible if they would interested in attending. He recommended approval of six staff members and five Commissioners to attend. A motion was made by Mr. Herriman and seconded by Mr. Forst for approval of the travel request. A roll call vote was taken and those voting aye were: Forst, Herriman, Jett, Crawley and Campbell. Nay votes: none. Motion carried.

CONSERVATION DISTRICT DIRECTOR APPOINTMENTS

Ms. Owen presented the list of directors submitted by districts in Exhibit #4 recommended for appointment as a Conservation Director. After discussion, a motion was made by Mr. Forst and seconded by Mr. Herriman to approve the list of directors for appointment as presented. A roll call vote was taken and those voting aye were: Forst, Herriman, Jett, Crawley and Campbell. Nay votes: none. Motion carried.

REAPPOINTMENT OF DOUG EICHELBERGER TO REMAINDER OF TERM FOR NORTH CADDO CD BOARD

Ms. Owen presented information in the packet recommending approval of Mr. Eichelberger to complete his appointed term. The Commission had provisionally appointed Mr. Eichelberger provided that he attends 75% of the meetings in the first year of his term. He has attended 9 out of 10 meetings as of April 2021. After discussion, a motion was made by Mr. Herriman and seconded by Mr. Forst to appoint Mr. Eichelberger for the remainder of his term which ends June 30, 2022. A roll call vote was taken and those voting aye were: Forst, Herriman, Jett, Crawley and Campbell. Nay votes: none. Motion carried.

DECLARE CANDIDATES IN DISTRICTS WHERE ONLY ONE ELGIBLE PERSON FILED A NOTIFICATION AND DECLARATION OF CANDIDACY AS ELECTED

Ms. Owen presented the list of directors where only one candidate where only one person had filed for position #2 as shown in Exhibit #5. A motion was made by Mr. Crawley and seconded by Mr. Jett to declare the candidates elected to position #2. A roll call vote was taken and those voting aye were: Forst, Herriman, Jett, Crawley and Campbell. Nay votes: none. Motion carried.

DECLARE POSITION #2 VACANT IN CONSERVATION DISTRICTS WHERE NO ONE FILED FOR ELECTION

Ms. Owen presented the list of districts where no one filed for the elected position #2 as shown in Exhibit #6. She noted that districts will be notified to take action in their June meeting to recommend appointment of someone to fulfill the elected term. A motion was made by Mr. Jett and seconded by Mr. Forst to declare elected position #2 vacant in districts as presented. A roll call vote was taken and those voting aye were: Forst, Herriman, Jett, Crawley and Campbell. Nay votes: none. Motion carried.

REVIEW OF CONSERVATION DISTRICT ELECTIONS

Ms. Owen presented information regarding the four contested conservation district elections as shown in Exhibit #7. Elections were held in Coal County, Okfuskee County, Tulsa County and Little River Conservation Districts on Tuesday, June 1, 2021. No action required.

UNOFFICIAL RESULTS OF DISTRICT DIRECTOR ELECTIONS FOR POSITION #2

Ms. Owen presented Exhibit #8 as the unofficial results of the four conservation district elections. Executive Director Lam will declare these individuals elected once the official paperwork is received from the election committee chair. No action required.

CONSERVATION DISTRICT JOINT PLANS OF OPERATIONS

Ms. Owen presented the list of districts who have completed the requirements for the joint plan of operations as shown on Exhibit #9. Ms. Owen recommends approval of these plans. A motion was made by Mr. Forst and seconded by Mr. Crawley to approve the Joint Plans of Operation as presented. A roll call vote was taken and those voting aye were: Forst, Herriman, Jett, Crawley and Campbell. Nay votes: none. Motion carried.

REVIEW OF THE COMMISSION'S FY2022 APPROPRIATION

Mr. Lam reviewed the Commission's FY22 appropriation. He noted that this appropriation is an increase of 8.43% over last fiscal year. The appropriation this year for the Commission will be \$13,726,001.00. This appropriation fulfills a full year bonding for the fund. The Agency has also received funding to continue the Master Irrigator's program in partnership with OSU. Mr. Lam noted that staff is working on putting the detailed budget together for approval at the July Commission meeting.

RECOGNITION OF KARL JETT, AREA 1 COMMISSIONER, FOR 10 YEARS OF SERVICE

Mr. Lam thanked Mr. Jett for his service on the Commission board and the State of Oklahoma. He recognized him for his leadership as chairman and mentorship he provided at the time Mr. Lam joined the Commission. Mr. Lam showed his appreciation to Mr. Jett on how he handled challenging situations during his time on the board. Many in the room spoke about Mr. Jett's character, work ethic and the time they have worked with him. All were thankful and appreciative of their time with Mr. Jett. Mr. Jett spoke about his time on the board, and his appreciation for the opportunity, and those who he has worked with.

PUBLIC COMMENTS

None

NEW BUSINESS

None

BREAK

None

CONSERVATION PARTNERSHIP REPORTS

Oklahoma Department of Agriculture, Food and Forestry: Emily James, Public Relation Coordinator, reported on the following items:

- Welcomed new intern Audrey Ochsner and noted she will be assisting Secretary Arthur, Janlee Rowlett and the communication's team this summer.
 - Tandy Kidd accepted a position with NASDA in Washington D.C.
 - Legislative session has ended. For any questions please forward to JanLee Rowlett.
- Made in OK Showcase Today in Luther, OK. Gearing up for summer ag tours that Secretary Arthur and other directors attend. If anyone has suggestions that they should stop by please feel free to make suggestions.
- Board of Ag Meeting is being held on June 16, 2021 at 10:00 am in the Agriculture Building.

USDA-Natural Resources Conservation Service: Gary 0'Neill, State Conservationist, reported on the following items:

- Recognized Ms. Owen on her work ethic. It was a pleasure working with her. He congratulated her on her time at the commission.
- Recognized Mr. Jett for his time served and the challenges he took on without any hesitancy. Mr. O'Neill spoke about the wildfires in northwest OK and how Mr. Jett stepped up to help.
- New staff and promotions: Jeremy Hughes, District Conservationist on Team 3; New Forester in McAlester, OK, John Heinen.
- Retirees coming in July: John Glover, former Deputy State Conservationist and Salvador Salinas, Regional Conservationist.
 - Terry Cosby from Ohio has been selected to serve as the Chief of NRCS.
- Staff are finishing up on EQIP and trying to get funds obligated so they can begin to focus on CSP. Have been discussing EQIP incentive contracts which is a new part of the farm bill. This program will be piloted in Arizona, California, Oregon and Colorado. This program is not EQIP or CSP.
 - Received 700 applications for CSP; staff are busy assessing applications.
- Met with Heather Dawn Thompson, Director of Office of Tribal Relations; accompanied Ms. Thompson to a meeting with the Cheyenne Arapaho nation. Discussed soil health activities and bison herd. Looking at American Rescue Acts and loan forgiveness.
 - Two Forestry projects have been submitted.
- Had engineering boot camp was held virtually with 32 participants. Many were partner employee and shared technicians. The field portion of the training is taking place with smaller groups.
 - COVID Field office staff is at 50% and state office is at 25%.
 - 21 new pathway interns have started.; trying to train in small groups in the field.

Oklahoma Association of Conservation Districts: Sarah Blaney, OACD Executive Director, reported on the following items:

- CARE Grant Identified 10 out of 28 champions. Will be working on Conservation Planning and designing demonstration projects.
 - Planning has begun for the Area Meetings that will be held in person in November 2021.
 - Legislative budget increase of over 8%.

- Encouraged attendance to the NACD Summer 2021 Meeting in Chicago, IL on July 24 28, 2021.
- Encouraged attendance to the South Central NACD Regional Meeting in Eureka Springs, AR on August 12-13, 2021.

OKLAHOMA CONSERVATION COMMISSION MEMBERS

Mr. Jett – reported that the panhandle of Oklahoma had received a little over 5 inches of rain in the past week. The Beaver County district is planning a wildlife education event to coincide with the county fair. He finished by stating it has been a privilege serving with everyone.

Mr. Herriman – expressed appreciation for Mr. Jett.

Mr. Crawley – noted it has been a pleasure working with Mr. Jett.

Mr. Campbell – told Mr. Jett to anticipate a call from him to get a weather report.

Mr. Forst – thanked Mr. Jett for his guidance.

OKLAHOMA CONSERVATION COMMISSION STAFF

Executive Director: Mr. Lam reported the following items and noted he would be happy to answer any questions:

- Remember the weather in 2011 and reminisced with Mr. Jett on the dry climate.
- A lot of work on budgets and beginning to deliver some grants; coming out of the restrictions from the pandemic.
- On June 1, 2021 staff returned back to work in the office with telework policy still in place. All employees will be in the office at least part of the time.

Water Quality Program: Shanon Phillips stated there was a report in the packet and would be happy to answer any questions. Ms. Phillips introduced attendees from GRDA, Mr. Fite, VP of River Ops. and Water Quality; Mr. Townsend, VP of Ecosystems and Watershed Management; Ms. Fleming, Dir. of Environmental Education and Poultry Partnerships. Ms. Phillips notated it has been a pleasure to work in partnership with the GRDA on repairing easements on the IL River Watershed, Grand lake watershed and water shed planning. Now they will be working together on a poultry partnership project. Ms. Phillips introduced Ms. Dantzler-Kyer who recently has joined the Commission. Ms. Seiger introduced Ms. Frentz she is the Soil Health Intern from OSU.

Office of Geographic Information and Technical Services: Mike Sharp, Director, stated there was a report provided in the packet and would be happy to answer any questions. Mr. Sharp thanked Mr. Jett for his service to the Commission. Mr. Sharp noted that within OGI they are getting ready to do some hardware upgrades for 911 project that they are working on for the state repository working with OEM on. There is only one county that has met the state standard on data and it is Beaver Co.

6 | Page 6 | 07 | 2021

Abandoned Mine Lands Reclamation: Mike Sharp, Assistant Director, stated that a written report was in the Commissioner's packet. Dr. Sharp summarized the report stating that: construction is on-going on four (4) projects; two (2) projects are in contracting & with construction starts in August; vegetation management & maintenance monitoring is being performed on six (6) projects; eight (8) projects are in the design phase; two (2) projects are in survey phase; four (4) sites are in realty phase. AML funding reauthorization, specifically HR 1734 co-sponsored by Congressman Markwayne Mullin, is moving through the House with hearings conducted by the Subcommittee on Energy and Mineral Resources. Subsequently, HR 1734 was Ordered to be Reported (to the House) by the Committee on Natural Resources.

Conservation Programs: Tammy Sawatzky, Director reported on the following items: Ms. Sawatzky thanked Mr. Jett for his hard work. Ms. Sawatzky spoke on her time working with Ms. Owen and how she is an interictal part to the agency. Ms. Sawatzky had Ms. Marshall present the PY 21 final Cost-Share report. Ms. Marshall noted that this PY was for the soil health initiative. Each Conservation District received \$12,000.00, this was done in the NRCS Teams. This was worth \$1,008,000.00 and paid out \$429,834.19 to participants. The amount of \$578,000.00 was returned back to OCC from this PY. There were about 147 participants for this year; 9 different practices; 167 practices installed. Area 3 got the most paid out participants about \$120,000.00. Working on ways to put funding back into soil health; working with Ms. Seiger on ideas to maybe schedule a field day.

Assistant Director: Lisa Knauf Owen reported on the following items:

- Thanked everyone for their kind words.
- Hired 2 feral swine control technicians for pilot projects: Tanner Raasch, will be housed in Tillman County and Michael Horinek, will be housed in Pawnee County.

PROPOSED EXECUTIVE SESSION

At 11:02 a.m., a motion was made by Mr. Herriman and seconded by Mr. Forst to enter Executive Session as authorized by the Oklahoma Meeting Act Section 307 (B)(1) of Title 25 of the Oklahoma Statutes to discuss the Executive Director's salary. Those voting aye were: Jett, Campbell, Herriman, Crawley and Forst. Nay votes: none. Motion carried. The Commissioners requested that Ms. Stewart, Ms. Owen and Mr. Lam remain in Executive Session with Ms. Owen taking minutes. Teleconferencing was muted at this time.

At 11:22 a.m., the Commission re-entered open session with all Commissioners present. Teleconferencing was taken off mute and a motion was made by Mr. Forst and seconded by Mr. Crawley to return to open session. Those voting aye were: Jett, Campbell, Herriman, Crawley and Forst. Nay votes: none. Motion carried. Chair Campbell noted that there was no action to be taken regarding Executive Session.

NEXT MEETING

The next regular meeting of the Oklahoma Conservation Commission is scheduled to be held on Monday, July 1, 2021, at the Oklahoma Department of Agriculture Building. 2800 N. Lincoln Blvd., Oklahoma City, Oklahoma at 9:30 a.m.

ADJOURNMENT

There being no further business, Mr. Jett made a motion, seconded by Mr. Herriman, to adjourn the meeting 11:25 a.m. A roll call vote was taken and those voting aye were: Herriman, Jett, Crawley, and Campbell. Nay votes: none. Motion carried.

Approved by the Oklahoma Conservation Commission on July 1, 2021.

Chair

	FUND						
VOUCHER	CLASS	DEPT	DATE	AMOUNT	ACCOUN'	T SUB	PAYEE
Employee With	holdings/Re	etirement/Ins	urance				
00063110	19101	3000002	5/6/2021	136,689.48	512120		STATE & EDUC EMPL GRP INS BD
00063196	19101	3000002	5/14/2021	25,000.00	513250		OKLAHOMA PUBLIC EMPLOYEES RETIREMENT SYS
00063196	25000	3000002	5/14/2021	32,826.84	513250		OKLAHOMA PUBLIC EMPLOYEES RETIREMENT SYS
00063197	25000	3000002	5/14/2021	945.12	513250		OKLAHOMA PUBLIC EMPLOYEES RETIREMENT SYS
00063188	70000	3000002	5/14/2021	500.00	512110		AMERICAN FIDELITY ASSURANCE COMPANY
00063189	70000	3000002	5/14/2021	2,162.91			AFLAC
00063196	70000	3000002	5/14/2021	13,509.40			OKLAHOMA PUBLIC EMPLOYEES RETIREMENT SYS
00063197	70000	3000002	5/14/2021		513250		OKLAHOMA PUBLIC EMPLOYEES RETIREMENT SYS
H0445375	99400		4/22/2021		633190		UNITED WAY OF CENTRAL OKLAHOMA
H0446027	99400		4/22/2021		633125		OKLAHOMA PUBLIC EMPLOYEES RETIREMENT SYS
H0446029	99400		4/22/2021		633110		WASHINGTON NATIONAL INSURANCE COMPANY
H0446030 H0446031	99400		4/22/2021		633190 633190		UNITED WAY OF CENTRAL OKLAHOMA OKLAHOMA 529 COLLEGE SAVINGS PLAN
H0446031	99400 99400		4/22/2021 4/22/2021		633110		AFLAC
H0446033	99400		4/22/2021		633130		CREDIT UNION ONE OF OKLAHOMA
H0446034	99400		4/22/2021		633190		OKLA PUBLIC EMPLOYEES ASSOC
H0446035	99400		4/22/2021		633110		NATIONAL FAMILY CARE LIFE INSURANCE CO
H0446036	99400		4/22/2021	1,143.00			OKLAHOMAS CREDIT UNION
				,			
				215,574.54	Employee V	Withholdings/Re	tirement/Insurance
Administration	,						
00062521	19101	1000001	4/27/2021	431.63	519130		OFFICE OF MANAGEMENT & ENTERPRISE SVCS
00062877	19101	1000001	5/14/2021	2,664.00			OFFICE OF MANAGEMENT & ENTERPRISE SVCS
00062877	19101	1000001	5/14/2021	(2,664.00)			OFFICE OF MANAGEMENT & ENTERPRISE SVCS
00063000	19101	1000001	4/29/2021		519130		OFFICE OF MANAGEMENT & ENTERPRISE SVCS
00063000	19101	1000001	4/29/2021	(145.00)	519130		OFFICE OF MANAGEMENT & ENTERPRISE SVCS
00063053	19101	1000001	4/26/2021	3,525.00	522150		OKLAHOMA ASSOC OF CONSERVATION DISTRICTS
00063115	19101	1000001	5/14/2021	151.90	515610		OFFICE OF MANAGEMENT & ENTERPRISE SVCS
00063117	19101	1000001	5/7/2021		536140		AUTHORITY ORDER-PCARD
00063117	19101	1000001	5/7/2021		537290		AUTHORITY ORDER-PCARD
00063117	19101	1000001	5/7/2021		515660		AUTHORITY ORDER-PCARD
00063117	19101	1000001	5/7/2021		522131		AUTHORITY ORDER-PCARD
00063198	19101	1000001	5/14/2021		521120		KNAUF OWEN,LISA R
00063117 00063117	40000	1000001	5/7/2021		532160 536140		AUTHORITY ORDER-PCARD AUTHORITY ORDER-PCARD
00063117	40000 40000	1000001 1000004	5/7/2021 5/14/2021	15,516.07		14	MICHAEL BAKER INTERNATIONAL INC
PAYROLL	40000	1000004	3/14/2021	34,651.21		14	DIVISION PAYROLL
PAYROLL		1000001		9,952.30			DIVISION PAYROLL
				65 680 50	Administra	tion	
				03,060.33	Aumministru		
Watershed Ope	eration & M	aintenance					
00062972	19101	2000001	4/27/2021	12,500.00	555170		LOGAN COUNTY CONSERVATION DISTRICT
00063045	19101	2000001	4/26/2021		555170		WAGONER COUNTY CONSERVATION DIST NO 22
00063046	19101	2000001	4/26/2021		555170	96	SOUTH CADDO CONS DISTRICT
00063047	19101	2000001	4/26/2021		555170	96	GARVIN CONSERVATION DISTRICT
00063048	19101	2000001	4/26/2021	2,587.54			GARVIN CONSERVATION DISTRICT
00063048	19101	2000001	4/26/2021		555170	06	GARVIN CONSERVATION DISTRICT
00063049	19101	2000001	5/4/2021	28,940.00		96 96	CREEK COUNTY CONSERVATION DISTRICT
00063057 00063085	19101 19101	2000001 2000001	4/26/2021 4/30/2021		555170 555170	96	LINCOLN COUNTY CONSERVATION DISTRICT CUSTER COUNTY CONSERVATION DISTRICT
00063085	19101	2000001	4/30/2021 5/7/2021		531260		AUTHORITY ORDER-PCARD
00063117	19101	2000001	5/7/2021		522131		AUTHORITY ORDER-PCARD AUTHORITY ORDER-PCARD
00063117	19101	2000001	5/12/2021	14,375.00			SEMINOLE COUNTY CONSERVATION DISTRICT
00063151	19101	2000001	5/12/2021		555170		SOUTH CADDO CONS DISTRICT
			-,,				

	FUND						
VOUCHER	CLASS	DEPT	DATE	AMOUNT	ACCOUNT	SUB	PAYEE
00063152	19101	2000001	5/12/2021	273.23	555170		CUSTER COUNTY CONSERVATION DISTRICT
00063153	19101	2000001	5/12/2021		555170		CUSTER COUNTY CONSERVATION DISTRICT
00063154	19101	2000001	5/12/2021		555170		ARBUCKLE CONSERVATION DISTRICT
00063155	19101	2000001	5/12/2021		555170		GARVIN CONSERVATION DISTRICT
00063156	19101	2000001	5/12/2021		555170		MCCLAIN COUNTY CONSERVATION DISTRICT
00063168	19101	2000001	5/13/2021	9,000.00			PAYNE COUNTY CONSERVATION FOUNDATION INC
00063168	19101	2000001	5/13/2021	6,150.00			PAYNE COUNTY CONSERVATION FOUNDATION INC
00063174	19101	2000001	5/13/2021	1,086.38	555170	96	MURRAY COUNTY CONSERVATION DISTRICT
00063175	19101	2000001	5/13/2021	265.28	555170		WASHITA COUNTY CONSERVATION DISTRICT
00063178	19101	2000001	5/14/2021	229.99	555170	96	GRADY COUNTY CONSERVATION DIST
00063178	19101	2000001	5/14/2021	16.99	555170	96	GRADY COUNTY CONSERVATION DIST
00063178	19101	2000001	5/14/2021	37.78	555170	96	GRADY COUNTY CONSERVATION DIST
00063178	19101	2000001	5/14/2021	55.02	555170	96	GRADY COUNTY CONSERVATION DIST
00063178	19101	2000001	5/14/2021	25.56	555170	96	GRADY COUNTY CONSERVATION DIST
00063205	19101	2000001	5/17/2021	211,785.47	548110		CAPITOL IMPROVEMENT AUTHORITY
00062974	24500	2000001	4/22/2021	-	521120		MOORE,GEORGE F
00062975	24500	2000001	4/22/2021		521120		PELLEY, JOHNNY H
00063053	24500	2000001	4/26/2021		531250		OKLAHOMA ASSOC OF CONSERVATION DISTRICTS
00063095	24500	2000001	5/3/2021		521120		PELLEY, JOHNNY H
00063117	24500	2000001	5/7/2021		531350		AUTHORITY ORDER-PCARD
00063117	24500	2000001	5/7/2021	102.53	531360		AUTHORITY ORDER-PCARD
00063117	24500	2000001	5/7/2021	560.00	522131		AUTHORITY ORDER-PCARD
00063117	24500	2000001	5/7/2021	124.84	531370		AUTHORITY ORDER-PCARD
00063129	24500	2000001	5/7/2021	55.00	521120		MARSHALL,TAYLOR M
PAYROLL		2000001		56,688.66	511110		DIVISION PAYROLL
				348,046.99	Watershed O	peration & M	aintenance
Watershed Reh	abilitation						
00063052	40000	2000003	4/26/2021	79,764.67	546210		STEWART EXCAVATION LLC
00063083	40000	2000003	4/30/2021	1,334.63	555170		SEQUOYAH COUNTY CONSERVATION DISTRICT
				81,099.30	Watershed R	ehabilitation	
Field Services							
			. / /	(405.00)			
00062870	19101	3000001	4/21/2021	(125.00)			LATIMER COUNTY CONSERVATION DISTRICT
00062870	19101	3000001	4/22/2021		555170		LATIMER COUNTY CONSERVATION DISTRICT
00062870	19101	3000001	4/23/2021	,	555170	74	LATIMER COUNTY CONSERVATION DISTRICT
00062993	19101	3000001	4/22/2021		555170	71	CREEK COUNTY CONSERVATION DISTRICT
00062993	19101	3000001	4/22/2021	, ,	555170	75 76	CREEK COUNTY CONSERVATION DISTRICT
00062993	19101	3000001	4/22/2021	, ,	555170	76	CREEK COUNTY CONSERVATION DISTRICT
00062993	19101	3000001	4/22/2021		555170 555170	98	CREEK COUNTY CONSERVATION DISTRICT
00063010	19101	3000001	4/22/2021	3,040.79		02 05	KINGFISHER COUNTY CONSERVATION DISTRICT
00063010	19101	3000001	4/22/2021	2,554.66		05	KINGFISHER COUNTY CONSERVATION DISTRICT
00063027	19101	3000001	4/21/2021		555170	93	GARVIN CONSERVATION DISTRICT
00063028	19101	3000001	4/21/2021		555170 555170	93	CHECOTAH CONSERVATION DISTRICT NO 20
00063029	19101	3000001	4/21/2021		555170	93	OKLAHOMA COUNTY CONSERVATION DISTRICT
00063030 00063031	19101	3000001 3000001	4/21/2021 4/21/2021		555170 555170	93 01	MUSKOGEE COUNTY CONSERVATION DISTRICT
	19101			1,371.46		01	MARSHALL COUNTY CONSERVATION DISTRICT MARSHALL COUNTY CONSERVATION DISTRICT
00063031	19101 19101	3000001 3000001	4/21/2021 4/21/2021		555170 555170	30 71	MARSHALL COUNTY CONSERVATION DISTRICT MARSHALL COUNTY CONSERVATION DISTRICT
00063031 00063031	19101	3000001				80	MARSHALL COUNTY CONSERVATION DISTRICT MARSHALL COUNTY CONSERVATION DISTRICT
			4/21/2021 4/21/2021		555170 555170		
00063031	19101	3000001	4/21/2021		555170 555170	81	MARSHALL COUNTY CONSERVATION DISTRICT
00063031	19101	3000001	4/21/2021		555170 555170	83 01	MARSHALL COUNTY CONSERVATION DISTRICT
00063032	19101	3000001	4/21/2021	2,325.29		01	ALFALFA COUNTY CONSERVATION DISTRICT
00063033	19101	3000001	4/21/2021	2,317.07		01	SEQUOYAH COUNTY CONSERVATION DISTRICT
00063034	19101	3000001	4/21/2021 4/21/2021	2,327.33		01 09	GRANT COUNTY CONSERVATION DISTRICT
00063034	19101	3000001	4/21/2021	2,224.22	2221/0	US	GRANT COUNTY CONSERVATION DISTRICT

	FUND						
VOUCHER	CLASS	DEPT	DATE	AMOUNT	ACCOUNT	SUB	PAYEE
00063034	19101	3000001	4/21/2021	1,345.63	555170	94	GRANT COUNTY CONSERVATION DISTRICT
00063034	19101	3000001	4/21/2021	915.03	555170	94	GRANT COUNTY CONSERVATION DISTRICT
00063035	19101	3000001	4/21/2021	2,703.03	555170	02	CUSTER COUNTY CONSERVATION DISTRICT
00063035	19101	3000001	4/21/2021	2,511.50	555170	05	CUSTER COUNTY CONSERVATION DISTRICT
00063036	19101	3000001	4/21/2021	2,018.44	555170	05	DEER CREEK CONSERVATION DISTRICT
00063036	19101	3000001	4/21/2021	37.00	555170	60	DEER CREEK CONSERVATION DISTRICT
00063036	19101	3000001	4/21/2021		555170	71	DEER CREEK CONSERVATION DISTRICT
00063036	19101	3000001	4/21/2021		555170	80	DEER CREEK CONSERVATION DISTRICT
00063036	19101	3000001	4/21/2021		555170	81	DEER CREEK CONSERVATION DISTRICT
00063036	19101	3000001	4/21/2021		555170	82	DEER CREEK CONSERVATION DISTRICT
00063037	19101	3000001	4/21/2021	2,517.06		01	HARMON COUNTY CONSERVATION DISTRICT
00063037 00063037	19101	3000001	4/21/2021	2,739.44	555170	05 26	HARMON COUNTY CONSERVATION DISTRICT HARMON COUNTY CONSERVATION DISTRICT
00063037	19101 19101	3000001 3000001	4/21/2021 4/21/2021		555170	72	HARMON COUNTY CONSERVATION DISTRICT
00063037	19101	3000001	4/21/2021	3,241.17		08	JACKSON COUNTY CONSERVATION DISTRICT
00063039	19101	3000001	5/4/2021	2,284.81		01	LINCOLN COUNTY CONSERVATION DISTRICT
00063039	19101	3000001	5/4/2021	2,625.40		05	LINCOLN COUNTY CONSERVATION DISTRICT
00063039	19101	3000001	5/4/2021	1,820.64		84	LINCOLN COUNTY CONSERVATION DISTRICT
00063040	19101	3000001	4/23/2021	2,317.71		01	GRADY COUNTY CONSERVATION DIST
00063040	19101	3000001	4/23/2021	3,211.21	555170	06	GRADY COUNTY CONSERVATION DIST
00063040	19101	3000001	4/23/2021	126.14	555170	71	GRADY COUNTY CONSERVATION DIST
00063040	19101	3000001	4/23/2021	2,368.30	555170	94	GRADY COUNTY CONSERVATION DIST
00063041	19101	3000001	4/23/2021	3,347.09	555170	02	STEPHENS COUNTY CONSERVATION DISTRICT
00063041	19101	3000001	4/23/2021	3,296.32	555170	05	STEPHENS COUNTY CONSERVATION DISTRICT
00063041	19101	3000001	4/23/2021		555170	71	STEPHENS COUNTY CONSERVATION DISTRICT
00063041	19101	3000001	4/23/2021		555170	92	STEPHENS COUNTY CONSERVATION DISTRICT
00063042	19101	3000001	4/23/2021	3,179.95		05	CRAIG COUNTY CONSERVATION DISTRICT
00063042	19101	3000001	4/23/2021	2,488.40		07	CRAIG COUNTY CONSERVATION DISTRICT
00063043	19101	3000001	4/27/2021		555170	80	MARSHALL COUNTY CONSERVATION DISTRICT
00063043 00063043	19101 19101	3000001 3000001	4/27/2021 4/27/2021		555170 555170	81 82	MARSHALL COUNTY CONSERVATION DISTRICT MARSHALL COUNTY CONSERVATION DISTRICT
00063053	19101	3000001	4/26/2021		531250	02	OKLAHOMA ASSOC OF CONSERVATION DISTRICTS
00063054	19101	3000001	5/4/2021	1,000.00			PONTOTOC COUNTY C D
00063060	19101	3000001	4/28/2021	2,684.30		01	TULSA COUNTY CONSERVATION DISTRICT
00063061	19101	3000001	4/28/2021	2,512.62		02	BRYAN CONSERVATION DISTRICT
00063062	19101	3000001	4/28/2021	2,669.69	555170	01	CENTRAL N CANADIAN RIVER CONSERVATION
00063063	19101	3000001	4/29/2021	2,506.82	555170	05	KIOWA COUNTY CONSERVATION DISTRICT NO 76
00063063	19101	3000001	4/29/2021	3,793.63	555170	06	KIOWA COUNTY CONSERVATION DISTRICT NO 76
00063063	19101	3000001	4/29/2021	1,345.63	555170	94	KIOWA COUNTY CONSERVATION DISTRICT NO 76
00063064	19101	3000001	4/29/2021	2,506.82	555170	05	KIOWA COUNTY CONSERVATION DISTRICT NO 76
00063064	19101	3000001	4/29/2021	3,793.63		06	KIOWA COUNTY CONSERVATION DISTRICT NO 76
00063065	19101	3000001	4/29/2021	2,726.11		01	DELAWARE CO CONSERVATION DISTRICT
00063065	19101	3000001	4/29/2021	1,127.04		12	DELAWARE CO CONSERVATION DISTRICT
00063066 00063066	19101 19101	3000001 3000001	4/29/2021 4/29/2021	1,888.09	555170 555170	12	KONAWA CONSERVATION DISTRICT KONAWA CONSERVATION DISTRICT
00063066	19101	3000001	4/29/2021	1,005.88		12	KONAWA CONSERVATION DISTRICT
00063067	19101	3000001	4/29/2021	2,853.97		02	JACKSON COUNTY CONSERVATION DIST
00063067	19101	3000001	4/29/2021	3,597.76		05	JACKSON COUNTY CONSERVATION DIST
00063067	19101	3000001	4/29/2021	3,241.40		11	JACKSON COUNTY CONSERVATION DIST
00063067	19101	3000001	4/29/2021	350.00	555170	74	JACKSON COUNTY CONSERVATION DIST
00063067	19101	3000001	4/29/2021	136.61	555170	82	JACKSON COUNTY CONSERVATION DIST
00063068	19101	3000001	5/4/2021	2,853.97	555170	02	JACKSON COUNTY CONSERVATION DIST
00063068	19101	3000001	5/4/2021	3,597.76	555170	05	JACKSON COUNTY CONSERVATION DIST
00063068	19101	3000001	5/4/2021	3,241.40		11	JACKSON COUNTY CONSERVATION DIST
00063068	19101	3000001	5/4/2021		555170	63	JACKSON COUNTY CONSERVATION DIST
00063068	19101	3000001	5/4/2021		555170	68	JACKSON COUNTY CONSERVATION DIST
00063069	19101	3000001	5/4/2021	2,000.00		60	CIMARRON COUNTY CONSERVATION DISTRICT
00063070	19101	3000001	4/30/2021		555170	69	TULSA COUNTY CONSERVATION DISTRICT
00063079	19101	3000001	4/30/2021	1,050.00		24	OKLAHOMA COUNTY CONSERVATION DISTRICT
00063079	19101	3000001	5/3/2021	(1,050.00)	2221/0	24	OKLAHOMA COUNTY CONSERVATION DISTRICT

	FUND						
VOUCHER	CLASS	DEPT	DATE	AMOUNT	ACCOUNT	SUB	PAYEE
00063079	19101	3000001	5/4/2021	(1,050.00)	555170	24	OKLAHOMA COUNTY CONSERVATION DISTRICT
00063079	19101	3000001	5/4/2021	(1,050.00)	555170	24	OKLAHOMA COUNTY CONSERVATION DISTRICT
00063079	19101	3000001	5/4/2021	1,050.00	555170	24	OKLAHOMA COUNTY CONSERVATION DISTRICT
00063079	19101	3000001	5/4/2021	1,050.00	555170	24	OKLAHOMA COUNTY CONSERVATION DISTRICT
00063079	19101	3000001	5/5/2021	(1,050.00)	555170	24	OKLAHOMA COUNTY CONSERVATION DISTRICT
00063079	19101	3000001	5/5/2021	1,050.00	555170	24	OKLAHOMA COUNTY CONSERVATION DISTRICT
00063091	19101	3000001	5/3/2021		555170	93	SEQUOYAH COUNTY CONSERVATION DISTRICT
00063100	19101	3000001	5/4/2021	2,473.73	555170	01	OKFUSKEE COUNTY CONSERVATION DISTRICT
00063100	19101	3000001	5/4/2021	3,211.28		06	OKFUSKEE COUNTY CONSERVATION DISTRICT
00063101	19101	3000001	5/5/2021	3,003.69		05	WEST CADDO CONSERVATION DISTRICT
00063101	19101	3000001	5/5/2021		555170	62	WEST CADDO CONSERVATION DISTRICT
00063101	19101	3000001	5/5/2021		555170	71	WEST CADDO CONSERVATION DISTRICT
00063101	19101	3000001	5/5/2021		555170	80	WEST CADDO CONSERVATION DISTRICT
00063101	19101	3000001	5/5/2021		555170 555170	81	WEST CADDO CONSERVATION DISTRICT
00063101 00063101	19101 19101	3000001 3000001	5/5/2021 5/5/2021		555170	82 84	WEST CADDO CONSERVATION DISTRICT WEST CADDO CONSERVATION DISTRICT
00063101	19101	3000001	5/5/2021	2,905.57		02	CREEK COUNTY CONSERVATION DISTRICT
00063102	19101	3000001	5/5/2021	2,225.06		09	CREEK COUNTY CONSERVATION DISTRICT
00063102	19101	3000001	5/5/2021	•	555170	70	CREEK COUNTY CONSERVATION DISTRICT
00063102	19101	3000001	5/5/2021		555170	71	CREEK COUNTY CONSERVATION DISTRICT
00063102	19101	3000001	5/5/2021	220.00	555170	72	CREEK COUNTY CONSERVATION DISTRICT
00063103	19101	3000001	5/5/2021	3,093.82	555170	03	SEMINOLE COUNTY CONSERVATION DISTRICT
00063104	19101	3000001	5/5/2021	1,562.67	555170	08	HASKELL COUNTY CONSERVATION DISTRICT
00063104	19101	3000001	5/5/2021	184.35	555170	20	HASKELL COUNTY CONSERVATION DISTRICT
00063104	19101	3000001	5/5/2021	103.00	555170	20	HASKELL COUNTY CONSERVATION DISTRICT
00063104	19101	3000001	5/5/2021	684.99	555170	41	HASKELL COUNTY CONSERVATION DISTRICT
00063105	19101	3000001	5/5/2021	2,678.78	555170	02	COAL COUNTY CONSERVATION DISTRICT NO 19
00063105	19101	3000001	5/5/2021	2,934.87	555170	06	COAL COUNTY CONSERVATION DISTRICT NO 19
00063106	19101	3000001	5/5/2021	2,490.32		01	NORTH CADDO CONSERVATION DISTRICT
00063106	19101	3000001	5/5/2021		555170	71	NORTH CADDO CONSERVATION DISTRICT
00063106	19101	3000001	5/5/2021		555170	80	NORTH CADDO CONSERVATION DISTRICT
00063106	19101	3000001	5/5/2021		555170	81	NORTH CADDO CONSERVATION DISTRICT
00063106	19101	3000001	5/5/2021		555170	82	NORTH CADDO CONSERVATION DISTRICT
00063107	19101 19101	3000001 3000001	5/5/2021 5/6/2021		555170 555170	93 93	CREEK COUNTY CONSERVATION DISTRICT CREEK COUNTY CONSERVATION DISTRICT
00063107 00063107	19101	3000001	5/6/2021 5/6/2021	(132.78)		93	CREEK COUNTY CONSERVATION DISTRICT
00063107	19101	3000001	5/5/2021	, ,	555170	93	SEMINOLE COUNTY CONSERVATION DISTRICT
00063108	19101	3000001	5/6/2021		555170	93	SEMINOLE COUNTY CONSERVATION DISTRICT
00063108	19101	3000001	5/6/2021		555170	93	SEMINOLE COUNTY CONSERVATION DISTRICT
00063119	19101	3000001	5/7/2021		555170	93	OTTAWA COUNTY CONSERVATION DISTRICT
00063121	19101	3000001	5/7/2021	3,636.05	555170	05	LOVE COUNTY CONSERVATION DISTRICT
00063121	19101	3000001	5/7/2021	22.00	555170	20	LOVE COUNTY CONSERVATION DISTRICT
00063121	19101	3000001	5/7/2021	61.42	555170	60	LOVE COUNTY CONSERVATION DISTRICT
00063121	19101	3000001	5/7/2021	50.00	555170	68	LOVE COUNTY CONSERVATION DISTRICT
00063121	19101	3000001	5/7/2021	19.04	555170	69	LOVE COUNTY CONSERVATION DISTRICT
00063122	19101	3000001	5/7/2021	2,641.06		01	COMANCHE COUNTY CONSERVATION DISTRICT
00063122	19101	3000001	5/7/2021	3,050.06		05	COMANCHE COUNTY CONSERVATION DISTRICT
00063122	19101	3000001	5/7/2021		555170	60	COMANCHE COUNTY CONSERVATION DISTRICT
00063122	19101	3000001	5/7/2021		555170	62	COMANCHE COUNTY CONSERVATION DISTRICT
00063122	19101	3000001	5/7/2021		555170	68	COMANCHE COUNTY CONSERVATION DISTRICT
00063123	19101	3000001	5/7/2021	2,310.58		01	NORTH FORK OF RED RIVER CONSERVATION
00063123	19101	3000001	5/7/2021 5/11/2021	1,377.92		12	NORTH FORK OF RED RIVER CONSERVATION GARFIELD CO CONSERVATION DISTRICT
00063124 00063124	19101 19101	3000001 3000001	5/11/2021 5/11/2021	1,255.24 2,690.42		08 12	GARFIELD CO CONSERVATION DISTRICT GARFIELD CO CONSERVATION DISTRICT
00063124	19101	3000001	5/11/2021	•	555170	60	GARFIELD CO CONSERVATION DISTRICT
00063124	19101	3000001	5/11/2021		555170	80	GARFIELD CO CONSERVATION DISTRICT
00063124	19101	3000001	5/11/2021		555170	82	GARFIELD CO CONSERVATION DISTRICT
00063124	19101	3000001	5/11/2021		555170	92	GARFIELD CO CONSERVATION DISTRICT
00063125	19101	3000001	5/7/2021	3,301.89		02	MURRAY COUNTY CONSERVATION DISTRICT
00063125	19101	3000001	5/7/2021	3,201.27		06	MURRAY COUNTY CONSERVATION DISTRICT

VOLICIER	FUND	DEDT	DATE	ANAOLINIT	ACCOUNT	CLID	DAVEE
VOUCHER	CLASS	DEPT	DATE	AMOUNT	ACCOUNT	SUB	PAYEE
00063125	19101	3000001	5/7/2021	147.21	555170	42	MURRAY COUNTY CONSERVATION DISTRICT
00063125	19101	3000001	5/7/2021	775.00	555170	63	MURRAY COUNTY CONSERVATION DISTRICT
00063125	19101	3000001	5/7/2021	135.37	555170	65	MURRAY COUNTY CONSERVATION DISTRICT
00063125	19101	3000001	5/7/2021	19.30	555170	72	MURRAY COUNTY CONSERVATION DISTRICT
00063126	19101	3000001	5/7/2021	2,232.89	555170	09	WASHITA COUNTY CONSERVATION DISTRICT
00063126	19101	3000001	5/7/2021	3,249.50	555170	11	WASHITA COUNTY CONSERVATION DISTRICT
00063126	19101	3000001	5/7/2021	205.55	555170	79	WASHITA COUNTY CONSERVATION DISTRICT
00063127	19101	3000001	5/7/2021	3,044.72		02	MAJOR COUNTY CONSERVATION DISTRICT
00063127	19101	3000001	5/7/2021	3,017.24		08	MAJOR COUNTY CONSERVATION DISTRICT
00063128	19101	3000001	5/7/2021	2,317.71		01	GRADY COUNTY CONSERVATION DIST
00063128	19101	3000001	5/7/2021	3,211.21		06	GRADY COUNTY CONSERVATION DIST
00063128	19101	3000001	5/7/2021		555170	71	GRADY COUNTY CONSERVATION DIST
00063128	19101	3000001	5/7/2021		555170	72	GRADY COUNTY CONSERVATION DIST
00063128	19101	3000001	5/7/2021		555170	94	GRADY COUNTY CONSERVATION DIST
00063132	19101	3000001	5/11/2021		555170		JEFFERSON COUNTY CONSERVATION DIST
00063132	19101	3000001	5/11/2021	2,279.71			JEFFERSON COUNTY CONSERVATION DIST
00063133	19101	3000001	5/11/2021	2,279.71 2,939.99		02	JEFFERSON COUNTY CONSERVATION DIST LEFLORE COUNTY CONSERVATION DISTRICT
00063134 00063134	19101 19101	3000001 3000001	5/11/2021 5/11/2021	•	555170	02 60	LEFLORE COUNTY CONSERVATION DISTRICT
00063134	19101	3000001	5/11/2021	2,786.39		05	OSAGE COUNTY CONSERVATION DISTRICT
00063135	19101	3000001	5/11/2021	2,843.60		08	OSAGE COUNTY CONSERVATION DISTRICT
00063136	19101	3000001	5/11/2021	2,232.27		09	LATIMER COUNTY CONSERVATION DISTRICT
00063136	19101	3000001	5/11/2021	•	555170	62	LATIMER COUNTY CONSERVATION DISTRICT
00063136	19101	3000001	5/11/2021		555170	79	LATIMER COUNTY CONSERVATION DISTRICT
00063137	19101	3000001	5/11/2021	2,251.10		,,,	JOHNSTON COUNTY CONSERVATION DIST
00063137	19101	3000001	5/11/2021	•	555170	79	JOHNSTON COUNTY CONSERVATION DIST
00063137	19101	3000001	5/11/2021		555170	80	JOHNSTON COUNTY CONSERVATION DIST
00063138	19101	3000001	5/11/2021	48.79	555170		NOBLE COUNTY CONSERVATION DISTRICT
00063138	19101	3000001	5/11/2021	2,322.16	555170	01	NOBLE COUNTY CONSERVATION DISTRICT
00063138	19101	3000001	5/11/2021	2,831.68	555170	06	NOBLE COUNTY CONSERVATION DISTRICT
00063138	19101	3000001	5/11/2021	130.19	555170	80	NOBLE COUNTY CONSERVATION DISTRICT
00063139	19101	3000001	5/11/2021	2,587.08	555170		DEWEY COUNTY CONSERVATION DISTRICT
00063139	19101	3000001	5/11/2021	2,692.54	555170	05	DEWEY COUNTY CONSERVATION DISTRICT
00063140	19101	3000001	5/11/2021	3,006.12	555170	02	ATOKA COUNTY CONSERVATION DISTRICT
00063140	19101	3000001	5/11/2021	2,382.00	555170	07	ATOKA COUNTY CONSERVATION DISTRICT
00063140	19101	3000001	5/11/2021		555170	26	ATOKA COUNTY CONSERVATION DISTRICT
00063140	19101	3000001	5/11/2021		555170	71	ATOKA COUNTY CONSERVATION DISTRICT
00063141	19101	3000001	5/11/2021	2,316.67		01	LITTLE RIVER CONSERVATION DISTRICT
00063141	19101	3000001	5/11/2021	2,652.04		05	LITTLE RIVER CONSERVATION DISTRICT
00063141	19101	3000001	5/11/2021		555170	26	LITTLE RIVER CONSERVATION DISTRICT
00063142	19101	3000001	5/11/2021	2,386.28		01	OKMULGEE COUNTY CONSERVATION DISTRICT
00063142 00063142	19101 19101	3000001 3000001	5/11/2021 5/11/2021	2,375.57 2,753.89		09	OKMULGEE COUNTY CONSERVATION DISTRICT OKMULGEE COUNTY CONSERVATION DISTRICT
00063142	19101	3000001	5/11/2021	2,755.89		84 08	CHEROKEE COUNTY CONSERVATION DISTRICT
00063143	19101	3000001	5/11/2021	2,326.00		08	CHEROKEE COUNTY CONSERVATION DISTRICT
00063143	19101	3000001	5/11/2021		555170	71	CHEROKEE COUNTY CONSERVATION DISTRICT
00063144	19101	3000001	5/11/2021	2,279.71		, <u>-</u>	JEFFERSON COUNTY CONSERVATION DIST
00063144	19101	3000001	5/11/2021	•	555170	28	JEFFERSON COUNTY CONSERVATION DIST
00063144	19101	3000001	5/11/2021		555170	61	JEFFERSON COUNTY CONSERVATION DIST
00063144	19101	3000001	5/11/2021		555170	71	JEFFERSON COUNTY CONSERVATION DIST
00063144	19101	3000001	5/11/2021		555170	81	JEFFERSON COUNTY CONSERVATION DIST
00063145	19101	3000001	5/11/2021	2,326.00		08	CHEROKEE COUNTY CONSERVATION DISTRICT
00063145	19101	3000001	5/11/2021	2,878.91		08	CHEROKEE COUNTY CONSERVATION DISTRICT
00063145	19101	3000001	5/11/2021	59.59	555170	60	CHEROKEE COUNTY CONSERVATION DISTRICT
00063145	19101	3000001	5/11/2021	31.74	555170	71	CHEROKEE COUNTY CONSERVATION DISTRICT
00063146	19101	3000001	5/11/2021	2,815.41	555170	06	ARBUCKLE CONSERVATION DISTRICT
00063146	19101	3000001	5/11/2021	3,101.68	555170	08	ARBUCKLE CONSERVATION DISTRICT
00063146	19101	3000001	5/11/2021	249.23	555170	20	ARBUCKLE CONSERVATION DISTRICT
00063146	19101	3000001	5/11/2021	1,223.00		63	ARBUCKLE CONSERVATION DISTRICT
00063146	19101	3000001	5/11/2021	132.16	555170	71	ARBUCKLE CONSERVATION DISTRICT

	FUND						
VOUCHER	CLASS	DEPT	DATE	AMOUNT	ACCOUNT	SUB	PAYEE
00063146	19101	3000001	5/11/2021	220.00	555170	72	ARBUCKLE CONSERVATION DISTRICT
00063147	19101	3000001	5/11/2021	2,695.53	555170	01	PAWNEE COUNTY CONSERVATION DISTRICT
00063147	19101	3000001	5/11/2021	195.80	555170	24	PAWNEE COUNTY CONSERVATION DISTRICT
00063147	19101	3000001	5/11/2021	357.00	555170	60	PAWNEE COUNTY CONSERVATION DISTRICT
00063147	19101	3000001	5/11/2021	36.96	555170	69	PAWNEE COUNTY CONSERVATION DISTRICT
00063147	19101	3000001	5/11/2021	42.19	555170	70	PAWNEE COUNTY CONSERVATION DISTRICT
00063148	19101	3000001	5/11/2021	2,503.31		01	CANEY VALLEY CONSERVATION DISTRICT
00063148	19101	3000001	5/11/2021		555170	60	CANEY VALLEY CONSERVATION DISTRICT
00063148	19101	3000001	5/11/2021		555170	67	CANEY VALLEY CONSERVATION DISTRICT
00063148	19101	3000001	5/11/2021		555170	71	CANEY VALLEY CONSERVATION DISTRICT
00063148	19101	3000001	5/11/2021		555170	72	CANEY VALLEY CONSERVATION DISTRICT
00063154	19101	3000001	5/12/2021		555170		ARBUCKLE CONSERVATION DISTRICT
00063155 00063156	19101 19101	3000001 3000001	5/12/2021 5/12/2021	(9.19) (551.89)	555170		GARVIN CONSERVATION DISTRICT MCCLAIN COUNTY CONSERVATION DISTRICT
00063163	19101	3000001	5/12/2021	2,812.07		01	MCINTOSH COUNTY CONSERVATION DISTRICT
00063164	19101	3000001	5/13/2021	2,792.58		11	ROGERS COUNTY CONSERVATION DISTRICT
00063164	19101	3000001	5/13/2021	4,144.76		11	ROGERS COUNTY CONSERVATION DISTRICT
00063164	19101	3000001	5/13/2021	· ·	555170	12	ROGERS COUNTY CONSERVATION DISTRICT
00063165	19101	3000001	5/13/2021	4,008.30		05	TALIHINA CONSERVATION DISTRICT
00063165	19101	3000001	5/13/2021	· ·	555170	71	TALIHINA CONSERVATION DISTRICT
00063165	19101	3000001	5/13/2021	100.77	555170	80	TALIHINA CONSERVATION DISTRICT
00063165	19101	3000001	5/13/2021	91.91	555170	82	TALIHINA CONSERVATION DISTRICT
00063166	19101	3000001	5/13/2021	2,948.33	555170	02	MCCLAIN COUNTY CONSERVATION DISTRICT
00063166	19101	3000001	5/13/2021	3,069.98	555170	06	MCCLAIN COUNTY CONSERVATION DISTRICT
00063166	19101	3000001	5/13/2021	58.40	555170	60	MCCLAIN COUNTY CONSERVATION DISTRICT
00063166	19101	3000001	5/13/2021		555170	71	MCCLAIN COUNTY CONSERVATION DISTRICT
00063166	19101	3000001	5/13/2021		555170	72	MCCLAIN COUNTY CONSERVATION DISTRICT
00063166	19101	3000001	5/13/2021		555170	82	MCCLAIN COUNTY CONSERVATION DISTRICT
00063166	19101	3000001	5/13/2021		555170	84	MCCLAIN COUNTY CONSERVATION DISTRICT
00063167	19101	3000001	5/13/2021	10,000.00		04	WOODS COUNTY CONSERVATION DISTRICT
00063173 00063182	19101	3000001	5/13/2021		555170 555170	91 93	MURRAY COUNTY CONSERVATION DISTRICT ARBUCKLE CONSERVATION DISTRICT
00063182	19101 19101	3000001 3000001	5/14/2021 5/14/2021		555170	93	AUTHORITY ORDER VENDOR
00063183	19101	3000001	5/18/2021		555170	93	AUTHORITY ORDER VENDOR
00063183	19101	3000001	5/19/2021	, ,	555170	93	AUTHORITY ORDER VENDOR
00063184	19101	3000001	5/14/2021		555170	93	MURRAY COUNTY CONSERVATION DISTRICT
00063185	19101	3000001	5/19/2021	1,983.53		22	DEWEY COUNTY CONSERVATION DISTRICT
00063185	19101	3000001	5/19/2021	200.18	555170	60	DEWEY COUNTY CONSERVATION DISTRICT
00063185	19101	3000001	5/19/2021	183.50	555170	68	DEWEY COUNTY CONSERVATION DISTRICT
00063190	19101	3000001	5/14/2021	183.80	555170	93	ROGERS COUNTY CONSERVATION DISTRICT
00063199	19101	3000001	5/14/2021	2,784.74	555170	02	TILLMAN COUNTY CONSERVATION DISTRICT
00063199	19101	3000001	5/14/2021		555170	79	TILLMAN COUNTY CONSERVATION DISTRICT
00063200	19101	3000001	5/14/2021	2,269.38		01	WOODWARD COUNTY CONSERVATION DISTRICT
00063200	19101	3000001	5/14/2021		555170	12	WOODWARD COUNTY CONSERVATION DISTRICT
00063200	19101	3000001	5/14/2021		555170	71	WOODWARD COUNTY CONSERVATION DISTRICT
00063200	19101	3000001	5/14/2021		555170	80	WOODWARD COUNTY CONSERVATION DISTRICT
00063200 00063200	19101 19101	3000001 3000001	5/14/2021 5/14/2021		555170 555170	81 82	WOODWARD COUNTY CONSERVATION DISTRICT WOODWARD COUNTY CONSERVATION DISTRICT
00063201	19101	3000001	5/14/2021	3,347.09		02	STEPHENS COUNTY CONSERVATION DISTRICT
00063201	19101	3000001	5/14/2021	3,296.32		05	STEPHENS COUNTY CONSERVATION DISTRICT
00063201	19101	3000001	5/14/2021	· ·	555170	62	STEPHENS COUNTY CONSERVATION DISTRICT
00063201	19101	3000001	5/14/2021		555170	63	STEPHENS COUNTY CONSERVATION DISTRICT
00063201	19101	3000001	5/14/2021		555170	71	STEPHENS COUNTY CONSERVATION DISTRICT
00063201	19101	3000001	5/14/2021		555170	79	STEPHENS COUNTY CONSERVATION DISTRICT
00063201	19101	3000001	5/14/2021	149.65	555170	93	STEPHENS COUNTY CONSERVATION DISTRICT
00063201	19101	3000001	5/14/2021	3,014.20	555170	94	STEPHENS COUNTY CONSERVATION DISTRICT
00063202	19101	3000001	5/14/2021	2,726.11		01	DELAWARE CO CONSERVATION DISTRICT
00063202	19101	3000001	5/14/2021	1,127.04	555170	12	DELAWARE CO CONSERVATION DISTRICT
00063203	19101	3000001	5/14/2021	2,861.69		06	WAGONER COUNTY CONSERVATION DIST NO 22
00063203	19101	3000001	5/14/2021	3,493.50	555170	08	WAGONER COUNTY CONSERVATION DIST NO 22

VOUCHER	FUND CLASS	DEPT	DATE	AMOUNT	ACCOUNT	SUB	PAYEE
VOCULEN	02,100	52	57.1.2	7	7.0000111	332	
00063203	19101	3000001	5/14/2021	110.00	555170	72	WAGONER COUNTY CONSERVATION DIST NO 22
00063204	19101	3000001	5/14/2021	2,317.07	555170	01	SEQUOYAH COUNTY CONSERVATION DISTRICT
00062870	40000	3000001	4/21/2021	(1,250.00)	555170		LATIMER COUNTY CONSERVATION DISTRICT
00062870	40000	3000001	4/22/2021	1,250.00	555170		LATIMER COUNTY CONSERVATION DISTRICT
00062870	40000	3000001	4/23/2021	(1,250.00)	555170		LATIMER COUNTY CONSERVATION DISTRICT
00063010	40000	3000001	4/22/2021	279.66	555170	86	KINGFISHER COUNTY CONSERVATION DISTRICT
00063031	40000	3000001	4/21/2021	279.66	555170	86	MARSHALL COUNTY CONSERVATION DISTRICT
00063032	40000	3000001	4/21/2021	279.66	555170	86	ALFALFA COUNTY CONSERVATION DISTRICT
00063033	40000	3000001	4/21/2021	279.66	555170	86	SEQUOYAH COUNTY CONSERVATION DISTRICT
00063034	40000	3000001	4/21/2021	279.66	555170	86	GRANT COUNTY CONSERVATION DISTRICT
00063036	40000	3000001	4/21/2021	279.66	555170	86	DEER CREEK CONSERVATION DISTRICT
00063037	40000	3000001	4/21/2021		555170	86	HARMON COUNTY CONSERVATION DISTRICT
00063038	40000	3000001	4/23/2021	(3,241.17)			JACKSON COUNTY CONSERVATION DIST
00063040	40000	3000001	4/23/2021		555170	86	GRADY COUNTY CONSERVATION DIST
00063041	40000	3000001	4/23/2021		555170	86	STEPHENS COUNTY CONSERVATION DISTRICT
00063055	40000	3000001	4/26/2021	2,000.00			STEPHENS COUNTY CONSERVATION DISTRICT
00063064	40000	3000001	4/29/2021		555170	86	KIOWA COUNTY CONSERVATION DISTRICT NO 76
00063065	40000	3000001	4/29/2021		555170	86	DELAWARE CO CONSERVATION DISTRICT
00063068	40000	3000001	5/4/2021		555170	86	JACKSON COUNTY CONSERVATION DIST
00063071	40000	3000001	4/30/2021	2,000.00			LEFLORE COUNTY CONSERVATION DISTRICT
00063077	40000	3000001	4/30/2021	1,000.00		0.5	HARMON COUNTY CONSERVATION DISTRICT
00063101	40000	3000001	5/5/2021		555170	86	WEST CADDO CONSERVATION DISTRICT
00063104	40000	3000001	5/5/2021		555170 555170	86	HASKELL COUNTY CONSERVATION DISTRICT
00063105	40000	3000001	5/5/2021			86	COAL COUNTY CONSERVATION DISTRICT NO 19
00063137	40000 40000	3000001 3000001	5/11/2021 5/11/2021		555170 555170	86 86	JOHNSTON COUNTY CONSERVATION DIST
00063143 00063148	40000	3000001	5/11/2021 5/11/2021		555170	91	CHEROKEE COUNTY CONSERVATION DISTRICT CANEY VALLEY CONSERVATION DISTRICT
00063157	40000	3000001	5/12/2021	30,563.75		91	COUNTRY FORD-MERCURY INC
00063157	40000	3000001	5/12/2021	30,563.75			COUNTRY FORD-MERCURY INC
00063191	40000	3000001	5/14/2021	1,000.00			MCCLAIN COUNTY CONSERVATION DISTRICT
00063191	40000	3000001	5/14/2021	1,000.00		99	JEFFERSON COUNTY CONSERVATION DISTRICT
00063202	40000	3000001	5/14/2021	2,083.47		24	DELAWARE CO CONSERVATION DISTRICT
PAYROLL	40000	3000005	3/14/2021	6,763.00		24	DIVISION PAYROLL
.,		300000		3,7 33.33	311110		57715.677.7717.022
				402,441.95	Field Services	5	
Abandoned Min	ne Land Red	lamation					
00063053	40000	4000001	4/26/2021	200.00	531250		OKLAHOMA ASSOC OF CONSERVATION DISTRICTS
00063053	40000	4000001	5/7/2021		531250		AUTHORITY ORDER-PCARD
00063117	40000	4000001	5/7/2021 4/27/2021	48,145.50			THOMAS CONSTRUCTION INC
00063080	40000	4000005	4/2//2021	1,476.00		01	ROGERS COUNTY CONSERVATION DISTRICT
00063080	40000	4000005	4/30/2021	•	555170	01	ROGERS COUNTY CONSERVATION DISTRICT
00063080	40000	4000005	4/30/2021	7,375.00		25	ROGERS COUNTY CONSERVATION DISTRICT
00063080	40000	4000005	4/30/2021	7,375.00		25	ROGERS COUNTY CONSERVATION DISTRICT
00063109	40000	4000005	5/17/2021	3,146.21			OFFICE OF MANAGEMENT & ENTERPRISE SVCS
00063109	40000	4000005	5/18/2021	(3,146.21)			OFFICE OF MANAGEMENT & ENTERPRISE SVCS
00063117	40000	4000005	5/7/2021		541260		AUTHORITY ORDER-PCARD
00063117	40000	4000005	5/7/2021		536140		AUTHORITY ORDER-PCARD
00063117	40000	4000005	5/7/2021		534270		AUTHORITY ORDER-PCARD
PAYROLL		4000001	. ,	22,521.10			DIVISION PAYROLL
PAYROLL		4000005		36,471.40			DIVISION PAYROLL
				124 084 83	Abandoned I	Mine Land Red	clamation
Water Ovality				12-,0003		re zana net	
Water Quality							
00063117	24500	5000001	5/7/2021	192.00	522131		AUTHORITY ORDER-PCARD
00063117	24500	5000001	5/7/2021	17,381.88	515660		AUTHORITY ORDER-PCARD
00063117	24500	5000001	5/7/2021	140.00	522150		AUTHORITY ORDER-PCARD

VOUCHER	FUND CLASS	DEPT	DATE	AMOUNT	ACCOUNT	SUB	PAYEE
100011211	02.100	52	57112	7	710000111	302	
00062976	40000	5000001	4/22/2021	97.50	521120	03	CARTER, NATHAN R
00062991	40000	5000001	4/27/2021	11,019.60	555110		OKLAHOMA PUBLIC EMPLOYEES RETIREMENT SYS
00062993	40000	5000001	4/22/2021	1,269.75	555170		CREEK COUNTY CONSERVATION DISTRICT
00062995	40000	5000001	4/27/2021	500.00	555170	06	OKLAHOMA COUNTY CONSERVATION DISTRICT
00062995	40000	5000001	4/27/2021	550.00	555170	08	OKLAHOMA COUNTY CONSERVATION DISTRICT
00063053	40000	5000001	4/26/2021		531250		OKLAHOMA ASSOC OF CONSERVATION DISTRICTS
00063081	40000	5000001	4/30/2021		533180		HACH COMPANY
00063081	40000	5000001	4/30/2021		533180	03	HACH COMPANY
00063092	40000	5000001	5/3/2021		521110	03	WITMER,AUSTIN M
00063093	40000	5000001	5/3/2021		521110	03	SCOTT,GREGORY FISHER
00063094	40000	5000001	5/3/2021		521120	03	MILLER,CANDICE MARIE
00063098	40000	5000001	5/4/2021		521120	04	SHAW,KIMBERLY R
00063099	40000	5000001	5/4/2021		521120	04	MILLER,CANDICE MARIE
00063109	40000	5000001	5/19/2021	3,146.21			OFFICE OF MANAGEMENT & ENTERPRISE SVCS
00063116	40000	5000001	5/7/2021		537190		HACH COMPANY
00063117	40000	5000001	5/7/2021		534260		AUTHORITY ORDER-PCARD
00063117	40000	5000001	5/7/2021		536140		AUTHORITY ORDER-PCARD
00063117	40000	5000001	5/7/2021	1,311.08			AUTHORITY ORDER-PCARD
00063117	40000	5000001	5/7/2021	1,055.78			AUTHORITY ORDER-PCARD
00063117	40000	5000001	5/7/2021		537190		AUTHORITY ORDER-PCARD
00063117	40000	5000001	5/7/2021		515350		AUTHORITY ORDER-PCARD
00063117	40000	5000001	5/7/2021	1,625.83			AUTHORITY ORDER-PCARD
00063118	40000	5000001	5/7/2021		537190		HACH COMPANY
00063130	40000	5000001	5/11/2021	45,000.00			STATE OF KANSAS
00063131	40000	5000001	5/11/2021	33,750.00			STATE OF KANSAS
00063162 00063177	40000 40000	5000001 5000001	5/13/2021		521120 555170	02	BOND,REBECCA E NORTH CADDO CONSERVATION DISTRICT
00063177	40000	5000001	5/14/2021 5/14/2021		555170	03	NORTH CADDO CONSERVATION DISTRICT
00063177	40000	5000001	5/14/2021	3,375.00		03	JACK R DAVIS
00063179	40000	5000001	5/14/2021	2,117.00			TOWN OF SPIRO
00063117	40000	5000001	5/7/2021	· ·	537150		AUTHORITY ORDER-PCARD
PAYROLL	40000	5000002	3/1/2021	177,929.53			DIVISION PAYROLL
PAYROLL		5000001		8,464.15			DIVISION PAYROLL
TATROLL		3000002		0,101.13	311110		DIVISION
				312,879.76	Water Qualit	y	
Cost Share - Loc	cally Led						
0000000	25000	F00000 4	4/20/2024	F 000 00	FFF430		KONAMA CONCEDUATION DISTRICT
00062984	25000	5000004	4/26/2021	5,000.00			KONAWA CONSERVATION DISTRICT
00062984	25000	5000004	4/26/2021	2,640.91			KONAWA CONSERVATION DISTRICT
00062986	25000	5000004	4/26/2021	10,000.00			KONAWA CONSERVATION DISTRICT
00063044	25000	5000004	4/26/2021	3,454.82			DEER CREEK CONSERVATION DISTRICT
00063050	25000	5000004	4/26/2021	1,425.00			DEER CREEK CONSERVATION DISTRICT
00063051	25000 25000	5000004 5000004	4/26/2021 4/26/2021	3,000.00		00	PITTSBURG COUNTY CONSERVATION DISTRICT LINCOLN COUNTY CONSERVATION DISTRICT
00063056	25000	5000004	4/26/2021	4,709.92 3,400.00		88	WAGONER COUNTY CONSERVATION DISTRICT
00063058 00063059	25000	5000004	4/26/2021	5,000.00			UPPER WASHITA CONSERVATION DISTRICT
00063039	25000	5000004	4/20/2021	4,802.10			DEER CREEK CONSERVATION DISTRICT
00063072	25000	5000004	4/30/2021	4,802.10			HASKELL COUNTY CONSERVATION DISTRICT
00063074	25000	5000004	4/30/2021	5,406.67			TULSA COUNTY CONSERVATION DISTRICT
00063074	25000	5000004	4/30/2021	4,994.75			LINCOLN COUNTY CONSERVATION DISTRICT
00063075	25000	5000004	4/30/2021	•	555170		LINCOLN COUNTY CONSERVATION DISTRICT
00063076	25000	5000004	5/4/2021		555170		PAYNE COUNTY CONSERVATION FOUNDATION INC
00063084	25000	5000004	4/30/2021	4,592.88			KONAWA CONSERVATION DISTRICT
00063087	25000	5000004	4/30/2021	5,000.00			CENTRAL N CANADIAN RIVER CONSERVATION
00063087	25000	5000004	5/4/2021	7,500.00			PAYNE COUNTY CONSERVATION FOUNDATION INC
00063089	25000	5000004	4/30/2021	3,566.82			MAJOR COUNTY CONSERVATION DISTRICT
00063090	25000	5000004	4/30/2021	3,000.00			WOODS COUNTY CONSERVATION DISTRICT
00063096	25000	5000004	5/3/2021	4,902.12			MURRAY COUNTY CONSERVATION DISTRICT
00063111	25000	5000004	5/6/2021	1,700.00			PAYNE COUNTY CONSERVATION FOUNDATION INC
			-, -,	,	-		

VOUCHER	FUND CLASS	DEPT	DATE	AMOUNT	ACCOUN	T SUB	PAYEE
00063112	25000	5000004	5/6/2021	2,847.27	FFF170		EAST CANADIAN COUNTY CONSERVATION DISTR
	25000	5000004		•			
00063113			5/6/2021	1,996.65			DELAWARE CO CONSERVATION DISTRICT
00063120	25000	5000004	5/7/2021	2,475.00			BLAINE COUNTY CONSERVATION DISTRICT
00063120	25000	5000004	5/7/2021	5,000.00			BLAINE COUNTY CONSERVATION DISTRICT
00063120	25000	5000004	5/7/2021	5,000.00			BLAINE COUNTY CONSERVATION DISTRICT
00063150 00063151	25000 25000	5000004 5000004	5/12/2021	(14,375.00)			SEMINOLE COUNTY CONSERVATION DISTRICT SOUTH CADDO CONS DISTRICT
00063151	25000	5000004	5/12/2021 5/12/2021		555170 555170		CUSTER COUNTY CONSERVATION DISTRICT
00063152	25000	5000004	5/12/2021	, ,	555170		CUSTER COUNTY CONSERVATION DISTRICT
				, ,			
00063159 00063159	25000 25000	5000004 5000004	5/12/2021 5/12/2021		555170 555170		KIOWA COUNTY CONSERVATION DISTRICT NO 76 KIOWA COUNTY CONSERVATION DISTRICT NO 76
00063159	25000	5000004	5/12/2021	3,000.00			SHAWNEE CONSERVATION DISTRICT NO 76
00063160	25000	5000004		•			WEST CADDO CONSERVATION DISTRICT
			5/12/2021	4,000.00			NORTH FORK OF RED RIVER CONSERVATION
00063169	25000	5000004	5/13/2021	1,383.29			ARBUCKLE CONSERVATION DISTRICT
00063170 00063171	25000 25000	5000004 5000004	5/13/2021 5/13/2021	3,300.00 3,052.50			CRAIG COUNTY CONSERVATION DISTRICT
00063171	25000	5000004	5/13/2021	5,948.26			MAJOR COUNTY CONSERVATION DISTRICT
00063176	25000	5000004	5/13/2021	1,161.83			CANEY VALLEY CONSERVATION DISTRICT
00063186	25000	5000004	5/14/2021	1,000.00			CHEROKEE COUNTY CONSERVATION DISTRICT
00063187	25000	5000004	5/14/2021	3,100.00			OKMULGEE COUNTY CONSERVATION DISTRICT
00063193	25000	5000004	5/14/2021	7,500.00			DEWEY COUNTY CONSERVATION DISTRICT
00063194	25000	5000004	5/14/2021	2,500.00			COAL COUNTY CONSERVATION DISTRICT NO 19
00063194	25000	5000004	5/14/2021	2,500.00			COAL COUNTY CONSERVATION DISTRICT NO 19
00063194	25000	5000004	5/14/2021	2,500.00			COAL COUNTY CONSERVATION DISTRICT NO 19
00063194	25000	5000004	5/14/2021	2,500.00			COAL COUNTY CONSERVATION DISTRICT NO 19
00063194	25000	5000004	5/14/2021	2,500.00			COAL COUNTY CONSERVATION DISTRICT NO 19
00063195	25000	5000004	5/14/2021	1,000.00			CHEROKEE COUNTY CONSERVATION DISTRICT
00063086	40000	5000012	4/30/2021	2,580.03			CRAIG COUNTY CONSERVATION DISTRICT
				141,390.99	Cost Share	- Locally Led	
						·	
ISD Data Proce	essing						
00063117	24500	8800010	5/7/2021	26.98	536140		AUTHORITY ORDER-PCARD
00063117	24500	8800010	5/7/2021	53.30	534160		AUTHORITY ORDER-PCARD
00063117	24500	8800010	5/7/2021		531130	21	AUTHORITY ORDER-PCARD
00063078	40000	8800010	4/30/2021	15,410.00	515360	14	MY CONSULTING GROUP INCORPORATED
00063117	40000	8800010	5/7/2021	62.60	531130		AUTHORITY ORDER-PCARD
00063117	40000	8800010	5/7/2021	226.72	531130	11	AUTHORITY ORDER-PCARD
00063117	40000	8800010	5/7/2021	561.87	536150	14	AUTHORITY ORDER-PCARD
00063117	40000	8800010	5/7/2021	121.34	531130	41	AUTHORITY ORDER-PCARD
00063117	40000	8800010	5/7/2021	610.55	536150	41	AUTHORITY ORDER-PCARD
00063117	40000	8800010	5/7/2021	387.00	533150	45	AUTHORITY ORDER-PCARD
00063117	40000	8800010	5/7/2021		531130	45	AUTHORITY ORDER-PCARD
00063117	40000	8800010	5/7/2021		536150	45	AUTHORITY ORDER-PCARD
00063117	40000	8800010	5/7/2021		536140	51	AUTHORITY ORDER-PCARD
00063117	40000	8800010	5/7/2021	561.76	531130	51	AUTHORITY ORDER-PCARD

19,264.20 ISD Data Processing

1,710,463.15 Total Claims Paid

OKLAHOMA CONSERVATION COMMISSION PURCHASE CARD TRANSACTIONS April, 2021

Cardholder	lder	Date	Amount	Payee	Fund Class	Department- Program	Account Sub	Sub Description
Administration	ration							
Powell	Tarron	4/7/2021	\$104.00	\$104.00 677 EMBASSY SUITES OKL	1000-19101	1000001-NP000	522131	Overnight stay for G Crawley #124432 to attend Commission Meeting on 4/5/21
Powell	Tarron	4/14/2021	\$96.00	\$96.00 HOLIDAY INN EXPRESS & SU	1000-19101	1000001-NP000	522131	County Board and authorized to the source of
Powell Powell	Tarron Tarron	4/14/2021 4/26/2021	\$50.80 \$280.08	STAPLES UNITED TRAINING COMMER	1000-19101 1000-19101	1000001-NP000 1000001-NP000	536140 515660	bottles of ink for ink pad to stamp on received mail. Purchased Excel Level 2 and Excel Level 3 training for Tarron
Powell	Tarron	4/29/2021	\$32.49	AMAZON.COM V98086GQ3 AMZN 1000-19101	1000-19101	1000001-NP000	537290	Purchased front and 2nd row floor mats for the 2015 Chevy STAPLES - ENERGEL DELUXE RTX GEL PEN DZ. CORRECTION TAPE
Powell Crall	Tarron Edward	4/5/2021 4/7/2021	\$123.20 \$710.91	STAPLES STANDLEY SYSTEMS LLC	1000-40000 1000-40000	1000001-NP000 1000001-NP000	536140 532160	18CT BOX PK, & PAD LGL RL PERF LTR WE DZ STANDLEY SYSTEMS LLC - Purchase Printer rent IDC
			\$1,397.48	\$1,397.48 Administration				
Watersh	ed Operatic	Watershed Operation & Maintenance	элис					
								Lodging for TM, Employee ID: 347158. For Kay County Board
Powell	Tarron	4/14/2021	\$96.00	\$96.00 HOLIDAY INN EXPRESS & SU	1000-19101	2000001-NP000	522131	Meeting Purchase for Annual Board Membership to the National
Powell	Tarron	4/14/2021	\$150.00	\$150.00 NATIONAL WATERSHED COALI	1000-19101	2000001-NP000	531260	Watershed Coalition TPG PaulsVallevUtilities - Purchase sanitation service PV WS
Green	Clancy Clancy	4/9/2021 4/9/2021	\$55.17 \$25.39	TPG PaulsValleyUtilities PSO TELPAY	1000-24500 1000-24500	2000001-NP000 2000001-NP000	531350 531370	shop PSO TELPAY - Purchase electric service for Clinton WS shop
Green	Clancy	4/12/2021	\$99.45	OG&E/USPAYMENTSBILLPAY	1000-24500	2000001-NP000	531370	OG&E/OSFAYMEN I SBILLFAY - PUTCHASE EIECTTIC SETVICE TOFFY WS shop
Powell	Tarron	4/12/2021	\$94.00	\$94.00 HAMPTON INN & SUITES PAUL 1	1000-24500	2000001-NP000	522131	Video pipe inspections on watershed dams in Murray & Johnston Co.; Employee: George Moore, Employee ID: 105147
Powell	Tarron	4/12/2021	\$94.00	\$94.00 HAMPTON INN & SUITES PAUL 1	1000-24500	2000001-NP000	522131	Video pipe inspections on watershed dams in Murray & Johnston Co.; Employee: Johnny Pelley, Employee ID: 108608
Green	Clancy	4/16/2021	\$102.53	OKLAHOMANATURALGAS	1000-24500	2000001-NP000	531360	Show the control of t
Powell	Tarron	4/16/2021	\$186.00	\$186.00 HOLIDAY INN ARDMORE	1000-24500	2000001-NP000	522131	Own on a variable that you will be seen to the seed of
Powell	Tarron	4/16/2021	\$186.00	\$186.00 HOLIDAY INN ARDMORE	1000-24500	2000001-NP000	522131	Own on a dains in Albuche CD. Employee is Lony named and his employee ID is Klowa County CD
			\$1,088.54	\$1,088.54 Watershed Operation & Maintenance	nce			

June 7, 2021

OKLAHOMA CONSERVATION COMMISSION PURCHASE CARD TRANSACTIONS April, 2021

Account Sub Description Department-Program **Fund Class** Amount Payee Date Cardholder

					:	1 public Jap scanning - 4	0		eeting	· =	roice #12 21-2	oice #11 21-2	3/30/2021, Kim	MoAloctor	Tahlequah irst aid cabinet		s Woodward,	260	. I aniequan	ing for R. Bond	<u>.</u>	utreacn	ng for Ed 21-2 for Bristow	
	MCALESTER NEWS CAPITAL - legal notice	SQ NEWSPAPERS, COO - legal notice	VINITA DALLY IOLIBNIA 1000	VINITA DAILY JOURNAL - TEBAL HOTICE 1400 MUSKOGEE PHOENIX - Tegal notice	POTEAU DAILY NEWS - legal notice	BHM I X/OK NEWSPAPERS - legal notice for 2021 public participation WAM SUPERCENTER #2804 - distilled water for man scanning - 4	gal LS INSTRUMENTS - survey lathes - 400 LS INSTRUMENTS - spade		ASWM - Annual State. Federal. Tribal Annual Meeting	attendance for Sarah Gilmer and Brooks Tramell	GCFA - Purchase Lake Hudson WBP contract Invoice #12 21-2	GCFA - Purchase Lake Hudson WBP contract Invoice #11 21-2	LOVE S COUN I KY00000083 - Ice for samples Hampton Inn and Suites Woodward, one night 3/30/2021, Kim	Shaw 102260 Lodging for B Zawaleki for 1 night at Holiday Inn McAlacter	C.Miller-191166; 1 Night-GSA Rate; Holiday Inn, Tahlequah NEWVIEW OKLAHOMA - Purchase supplies for first aid cabinet	IDC	Credit on TXN01506470 Hampton Inn and Suites Woodward,	DISCOUNT, one night 3-30-2021, Kim Shaw 102260	C.Miller-1911bb; 1 Nignt-63A Rate; Holiday Inn, Tanlequan LOVE S COUNTRY00002485 - ice for samples	Credit on TXN01496959 Refund for tax for lodging for R. Bond	for 1 night at Hampton Inn Woodward	Mini Aquirer bullder model Tor education and outreach	OKLAHOMA SOCIETY OF CPAS - Purchase Training for Ed 21-2 4TE OUALITY WATER BY CULL - Purchase Water for Bristow	Office 20-7
	531160	531160	001100	531160	531160	531160	536140 534270 541260			522150	515660	515660	53/190	522131	522131	534260		522131	522131 537190		522131	OSSCTS	515990	536140
	4000001-NP000	4000001-NP000	400001 INF 000	4000001-NP000 4000001-NP000	4000001-NP000	4000001-NP000	4000005-NP000 4000005-NP000 4000005-NP000			5000001-80201	5000001-B0201	5000001-80201	5000001-80201	5000001-B0201	5000001-80201	5000001-80201		5000001-B0201	5000001-B0201		5000001-B0201	2000001-80201	5000001-80201	5000001-80201
	1000-40000	1000-40000	1000 40000	1000-40000	1000-40000	1000-40000	1000-40000 1000-40000 1000-40000	ion		1000-24500	1000-24500	1000-24500	1000-40000	1000-40000	1000-40000	1000-40000		1000-40000	1000-40000		1000-40000	1000-40000	1000-40000	1000-40000
		\$13.60 SQ NEWSPAPERS, COO		\$14.30 VINITA DAILY JOURNAL \$10.50 1400 MUSKOGEE PHOENIX		\$21.76 BHM TX/OK NEWSPAPERS	\$2.72 WM SUPERCENTER #2804 \$374.00 LS INSTRUMENTS \$33.00 LS INSTRUMENTS	\$510.83 Abandoned Mine Land Reclamation		\$140.00 ASWM	\$10,479.51 GCFA	\$6,902.37 GCFA	\$9.96 LOVE S COUNTRY00000083	\$96.00 TRAVELODGE	\$89.00 HOLIDAY INN EXPRESS & SU	\$47.76 NEWVIEW OKLAHOMA			\$89.00 HOLIDAY INN EXPRESS & 50 \$4.98 LOVE S COUNTRY00002485			SOU.UU NGWA - FUUNDAIIUN	\$585.00 OKLAHOMA SOCIETY OF CPAS	\$12.50 4TE QUALITY WATER BY CULL
Reclamation		4/14/2021 \$		4/14/2021 > 4/15/2021 \$		4/23/2021 \$	4/20/2021 4/23/2021 \$3 4/23/2021 \$	\$\$		4/21/2021 \$1	4/23/2021 \$10,4	\$6,9	4/1/2021	4/2/2021 \$		4/6/2021 \$			4///2021 > 4/7/2021			4///2021 \$	4/12/2021 \$5	4/12/2021 \$
Abandoned Mine Land Reclamation	Dianne 4/	Dianne 4/		Dianne 4/		Dianne 4/	Dianne 4/ Dianne 4/ Dianne 4/	:	uality	Brooks 4/	Edward 4/	ģ		Kim	Candice	Edward 4			e e		Becky	веску	Edward 4/	Edward 4/
Abandon	Ireton	Ireton	10101	Ireton	Ireton	Ireton	Ireton Ireton Ireton		Water Quality	Tramell	Crall	Crall	Kamming Jason	Shaw	Miller	Crall		Shaw	Miller Candi Ramming Jason		Zawalski	Zawaiski	Crall	Crall

OKLAHOMA CONSERVATION COMMISSION PURCHASE CARD TRANSACTIONS April, 2021

	Charged for 1 Night Stay - Cancelled by Phone; Refunded on 04/20/21	TFS FISHERSCI ECOM HUS - formaldehyde and cond. solution LOVES COUNTRY 00003855 - ice for samples C. Miller-191166; 3 Nights-GSA Rate; Holiday Inn, Tahlequah R. Bond; 3 Nights-GSA Rate; Holiday Inn, Tahlequah; Taxes Included but Refunded on 04/20/21 AMAZON. COM 6X6084CR3 AMZN - ice chests for samples and	wading socks wading socks Wading socks Wading socks Wading socks BT Postcards to send out hand written info and thank you's to those without email Credit on TXN01512994; Refund for Taxes Charged Credit on TXN01509997; Refund for Cancelled 1 Night Stay Yearly subscription for BT website Bacteria Monitoring supplies for BT monitoring volunteers HOLIDAY INN EXPRESS - Poteau, 2 night - 4/24&25/2021, GSA	rate BASS PRO CATALOG U.S waders and wading boots BASS PRO STORE OKLAHOMA - summer waders BASS PRO STORE OKLAHOMA - summer wading boots BASS PRO CATALOG U.S waders and wading boots BASS PRO CATALOG U.S waders and wading boots Lodging for Jimmy Emmons, Employee ID: 347932 For Kay County Board Meeting. E was traveling due to work. His employee ID is 347932 Drain spade	Monthly internet for Brooks Tramell at Cherokee CCD AT&T PREMIER EBIL - Monthly agency cell phone bill ending 03- ATT BUS PHONE PMT - Purchase internet service for J. Stewart, Purchased Brother printer high yield black cardtridges - LC 3017. This was for George Moore. (5) 64GB USB 3.0 FLASH DRIVES FOR GEORGE MOORE VALLEY LASER - Ink for DesignJet & Ricoh
Sub Description	Charged for 1 Night Stay - 04/20/21	TFS FISHERSCI ECOM HUS - formaldehyde an LOVES COUNTRY 00003855 - ice for samples C. Miller-191166; 3 Nights-GSA Rate; Holiday R. Bond; 3 Nights-GSA Rate; Holiday Inn, Tah Included but Refunded on 04/20/21 AMAZON COM 6X6084CR3 AM7N - ice chest:	Mading socks BT Postcards to send out hand written info and that those without email Credit on TXN01512994; Refund for Taxes Charged Credit on TXN01509997; Refund for Cancelled 1 Nig Yearly subscription for BT website Bacteria Monitoring supplies for BT monitoring voll HOLIDAY INN EXPRESS - Poteau, 2 night - 4/248.25/	rate BASS PRO CATALOG U.S waders and wading boots BASS PRO STORE OKLAHOMA - summer waders BASS PRO CATALOG U.S waders and wading boots BASS PRO CATALOG U.S waders and wading boots BASS PRO CATALOG U.S waders and wading boots Lodging for Jimmy Emmons, Employee ID: 347932 F, County Board Meeting. JE was traveling due to work. His employee ID is 347 Drain spade	Monthly internet for Brooks Tramell at CAT&T PREMIER EBIL - Monthly agency ce ATT BUS PHONE PMT - Purchase internet Purchased Brother printer high yield blac 3017. This was for George Moore. (5) 64GB USB 3.0 FLASH DRIVES FOR GEOVALLEY LASER - Ink for DesignJet & Ricoh
Account Su	522130	537190 537190 522131 522131	537150 536140 522131 522130 515350 515390	522131 537150 537150 537150 537150 537150 522131 522131 537150	531130 531130 21 531130 21 534160 536140
Department- Program A	5000001-80201 5	5000001-B0201 5 5000001-B0201 5 5000001-B0201 5 5000001-B0201 5	5000001-80201 5 5000001-80201 5 5000001-80201 5 5000001-80201 5 5000001-80201 5	5000001-80201 5 5000001-80201 5 5000001-80201 5 5000001-80201 5 500001-80201 5 500001-NP000 5 5000001-NP000 5 5000001-NP000 5	8800010-B0201 8800010-NP000 5 8800010-NP000 5 8800010-NP000 5 8800010-NP000 5
Fund Class	1000-40000	1000-40000 1000-40000 1000-40000	1000-40000 1000-40000 1000-40000 1000-40000 1000-40000	1000-40000 1000-40000 1000-40000 1000-40000 1000-24500 1000-24500 1000-24500	1000-40000 1000-24500 1000-24500 1000-24500 1000-24500
Payee	\$114.72 TRU BY HILTON - TANO Show	TFS FISHERSCI ECOM HUS LOVES COUNTRY 00003855 HOLIDAY INN EXPRESS & SU HOLIDAY INN EXPRESS & SU	\$238.06 AMAZON.COM 6X6084CR3 AMZN 1000-40000 \$145.00 DCAM CENTRAL PRINTING 1000-40000 (\$36.06) HOLIDAY INN EXPRESS & SU 1000-40000 (\$114.72) TRU BY HILTON - TAHLEQUAH 1000-40000 \$990.0 SQ SQUARE WEEBLY 1000-40000 \$9980.83 MICROLOGY LABORATORIES 1000-40000	HOLIDAY INN EXPRESS BASS PRO CATALOG U.S. BASS PRO STORE OKLAHOMA BASS PRO CATALOG U.S. BASS PRO CATALOG U.S. BASS PRO CATALOG U.S. BASS PRO CATALOG U.S. HOLIDAY INN EXPRESS & SU HOLIDAY INN EXPRESS & SU LOWES #01818	\$42,430.20 Water Quality \$62.60 ATT BILL PAYMENT \$622.28 AT&T PREMIER EBIL \$110.96 ATT BUS PHONE PMT \$53.30 VALLEY LASER \$26.98 AMZN Mktp US 7VSII3UC3 \$561.87 VALLEY LASER
Amount	\$114.72	\$423.20 \$4.98 \$267.00 \$303.06	\$238.06 \$145.00 (\$36.06) (\$114.72) \$99.00 \$980.83	\$192.00 \$130.32 \$339.95 \$260.64 \$195.49 \$146.62 \$96.00 \$96.00 \$36.25	\$42,490.20 \$62.60 \$622.28 \$110.96 \$53.30 \$56.98
Date	4/12/2021	4/12/2021 4/15/2021 4/19/2021 4/19/2021	4/19/2021 4/21/2021 4/22/2021 4/23/2021 4/23/2021	4/28/2021 4/29/2021 4/29/2021 4/29/2021 4/30/2021 4/14/2021 4/15/2021 4/1/2021	4/8/2021 4/8/2021 4/8/2021 4/26/2021 4/7/2021
Cardholder	Miller Candice	Ramming Jason Ramming Jason Miller Candice Miller Candice	Ramming Jason Zawalski Becky Miller Candice Miller Candice Zawalski Becky	Shaw Kim Ramming Jason Ramming Jason Ramming Jason Ramming Jason Ramming Jason Powell Tarron Powell Tarron	ISD Data Processing Tramell Brooks Green Clancy Green Clancy Powell Tarron Powell Tarron

OKLAHOMA CONSERVATION COMMISSION PURCHASE CARD TRANSACTIONS April, 2021

4/8/2021 4/8/2021 4/8/2021 4/20/2021 4/22/2021	\$121.34 AT&T PREMIER EBIL \$120.59 AT&T PREMIER EBIL \$561.76 AT&T PREMIER EBIL \$387.00 MATHWORKS \$99.23 VALLEY LASER \$289.02 VALLEY LASER	Fund Class 1000-40000 1000-40000 1000-40000 1000-40000 1000-40000	8800010-NP000 8800010-NP000 8800010-NP000 8800010-NP000 8800010-NP000	Account 531130 531130 531130 531130 531150 536140 536150	Sub 41 45 51 45 45	Account Sub Description AT&T PREMIER EBIL - Monthly agency cell phone bill ending 03- 531130 41 13-2021, AML Admin AT&T PREMIER EBIL - Monthly agency cell phone bill ending 03- 531130 45 13-2021, AML Project Costs 531130 51 AT&T PREMIER EBIL - Monthly agency cell phone bill ending 03- 533150 45 MATHWORKS - renew 1 seat for Matlab - maint 1 yr 536140 51 VALLEY LASER - Purchase ink for WQ/J Emmons printer 536150 45 VALLEY LASER - toner yellow & black - Roye
1	\$70.57 VALLEY LASER	1000-40000	8800010-NP000	536150	41	VALLEY LASER - toner black - Ireton
⊣	\$539.98 VALLEY LASER	1000-40000	8800010-NP000	536150	41	VALLEY LASER - toner CD251A and CD252A Ireton

\$3,854.20 ISD Data Processing

OKLAHOMA CONSERVATION COMMISSION PROGRAM REVENUE SUMMARY APRIL 2021

DIVISION		PERIOD RECEIPTS	YEAR TO DATE REVENUE
ADMINISTRATION	10	-	309,320.66
			000,020.00
CONSERVATION PROGRAMS	20	130,746.42	357,127.14
DISTRICTS	30	43,906.48	460,594.38
ABANDONED MINE LANDS	40	316,925.11	1,684,140.96
WATER QUALITY	50	195,133.89	3,179,350.01
IT / GIS	88		-
TOTAL DIVISIONS		686,711.90	5,990,533.15
APPROPRIATED FUNDS		1,054,887.00	10,548,870.00
AGENCY TOTAL		1,741,598.90	16,539,403.15

OKLAHOMA

Allotment Budget and Available Cash State of Oklahoma As Of May 20,2021

09:47:21 AM

Page 1

5/20/2021

Available Cash	931,665.59						3,114,797.89						0.00			
Allotment Budget		00.	441,791.88	12,026.73	00.	475,128.00	928,946.61	29,969.85	1,170,759.59	13,704.50	00.	110,494.95	1,324,928.89	00.	00.	959.82
Prior Yr Exp		441,327.51	4,291,556.45	5,031,583.24	474,808.38	00.	10,239,275.58	00°	00.	00.	00.	00.		618,370.00	3,720,631.00	4,872,784.18
Current Yr Exp		20,834.16	524,207.04	671,768.01	50,064.62	00.	1,266,873.83	334,837.59	3,116,425.09	4,499,955.66	00.	537,740.77	8,488,959.11	00°	00.	00.
Encumbered		272.33	2,445.63	1.02	00°	000	2,718.98	246,828.04	799,682.57	1,443,579.17	00.	351,764.23	2,841,854.01	00°	000	00.
Pre Encumbered		00.	00.	00.	00.	00.		00.	2,904.35	00.	00.	00.	2,904.35	00.	00.	00.
Allocations		462,434.00	5,260,001.00	5,715,379.00	524,873.00	475,128.00	12,437,815.00	611,635.48	5,089,771.60	5,957,239.33	00.	999,999.95	12,658,646.36	618,370.00	3,720,631.00	4,873,744.00
Dept Bud Ref		20	20	20	20	21		21	21	21	21	21		19	19	19
Dept		10	20	30	50	50		10	20	30	40	50		10	20	30
Class	190	19001	19001	19001	19001	19011	191	19101	19101	19101	19101	19101	199	19901	19901	19901
<u>Business</u> <u>Unit</u>	64500															

Exhibit #1 - Available Cash and Budget

Page 1 of 6

June 7, 2021

203,802.39

00. 8. 959.82

40,000.00

9,724,636.18

472,851.00

00. 00.

9. 9.

00: 00:

472,851.00

19 19

50 88

19901 19901

200

40,000.00

Query Title: OCP_GL0056_BUDGET_BAL Report Name: OCGL0056.RPT

State of Oklahoma Allotment Budget and Available Cash As Of May 20,2021

5/20/2021 09:47:21 AM Page 2



Available Cash	27,576.56				7.40	187,881.40		20,200.83				449,033.95							
Allotment Budget		1,668.00	24.00	00.	1,692.00		187,881.00	187,881.00	11,000.00	9,000.00	14,000.00	34,000.00	59,750.00	189,837.96	112,384.81	50,915.00	12,000.00	11,000.00	11,000.00
Prior Yr Exp		432.00	441.00	00.	873.00		00.		00.	00.	00.		250.00	39,447.03	241,953.43	00.	00.	00.	00.
Current Yr Exp		00.	00.	845.97	845.97		00°		00.	00.	00.		00.	00°	66,090.32	71,788.01	00.	00.	00.
Encumbered		00.	135.00	554.03	689.03		00.		1,000.00	1,000.00	1,000.00	3,000.00	00.	.01	6,606.44	50,191.99	00.	00.	00.
Pre Encumbered		00:	00°	000			00.		00.	00.	00.	ı	00.	00.	00.	00.	00.	00.	00.
Allocations		2,100.00	00.009	1,400.00	4,100.00		187,881.00	187,881.00	12,000.00	10,000.00	15,000.00	37,000.00	60,000.00	229,285.00	427,035.00	172,895.00	12,000.00	11,000.00	11,000.00
Dept Bud Ref		19	20	21			21		61	20	21		20	19	20	21	19	20	21
Dept		10	10	10			20		50	50	50		10	20	20	20	30	30	30
Class	205	20500	20500	20500	210	215	21500	220	22000	22000	22000	245	24500	24500	24500	24500	24500	24500	24500
<u>Business</u> <u>Unit</u>	64500																		

Report Name: OCGL0056.RPT Query Title: OCP_GL0056_BUDGET_BAL

5/20/2021 09:47:21 AM

State of Oklahoma Allotment Budget and Available Cash As Of May 20,2021

Page 3



Available Cash	449,033.95									6,407,928.28										17.960.00	
Allotment Budget		.02	500.00	88,556.49	900.00	149,067.00	10,534.99	841.92	98.	697,289.05	209,000.00	40,983.00	40,983.00	188,303.13	329,667.77	305,528.33	1,228,357.48	8,155.97	1,112,062.95	3,463,041.63	00.
Prior Yr Exp		8,764.98	00°	35,443.51	28,124.05	00°	4,790.01	13,619.58	00.	372,392.59	00:	00°	000	600,006.87	648,104.13	00°	1,655,406.89	1,402,295.34	000.	4,305,813.23	60,280.00
Current Yr Exp		00.	00.	00.	00.	25,678.45	00.	1,538.50	9,886.70	174,981.98	00°	00.	00.	00.	(189,461.90)	482,781.88	8,513.28	465,358.09	2,348,603.08	3,115,794.43	00°
Encumbered		00°	00.	00.	30,975.95	62,625.55	00.	00.	9,697.44	160,097.38	00.	00.	00.	00.	00.	00.	7,722.35	812,660.60	638,537.97	1,458,920.92	00.
Pre Encumbered		00.	00.	00.	00.	00.	00.	00.	00.		00.	00.	00.	00.	00.	00.	00.	00.	00.		00.
Allocations		8,765.00	500.00	124,000.00	60,000.00	237,371.00	15,325.00	16,000.00	19,585.00	1,404,761.00	209,000.00	40,983.00	40,983.00	788,310.00	788,310.00	788,310.21	2,900,000.00	2,688,470.00	4,099,204.00	12,343,570.21	60,280.00
Dept Bud Ref		61	21	19	20	21	19	20	21		61	20	21	19	20	21	19	20	21		19
<u>Dept</u>		40	40	50	50	50	88	88	88		20	20	20	30	30	30	50	50	50		10
Class	245	24500	24500	24500	24500	24500	24500	24500	24500	250	25000	25000	25000	25000	25000	25000	25000	25000	25000	255	25500
<u>Business</u> <u>Unit</u>	64500																				

Report Name: OCGL0056.RPT Query Title: OCP_GL0056_BUDGET_BAL

State of Oklahoma Allotment Budget and Available Cash As Of May 20,2021

5/20/2021 09:47:21 AM

Page 4

OKLAHOMA

Available Cash	17,960.00			10,175,625.77																		
Allotment Budget		00.	00.		120,767.36	9,801.73	625.00	11,515,344.02	3,202,144.69	737,205.34	634,021.66	1,146,309.94	482,046.34	4,970,739.55	2,160,058.03	684,479.91	605,075.70	55,749.77	112,895.73	93,029.91	7,718.14	292.68
Prior Yr Exp		102,140.00	00.	162,420.00	77,254.63	282,641.63	00.	1,958,506.25	1,284,185.59	00.	611,146.34	1,109,270.18	00.	1,884,910.82	1,232,946.69	00.	2,497,443.48	2,673,356.29	00.	247,550.44	180,235.04	00.
Current Yr Exp		00°	102,000.00	102,000.00	00.	2,171.66	282,106.34	00.	473,892.52	1,090,775.59	00.	(17,803.50)	1,156,649.54	238,018.50	402,695.99	995,036.36	3,893.00	467,227.83	2,779,584.52	00.	30,032.53	314,327.85
Encumbered		00.	00.		875.01	11,900.98	88,375.01	411,576.73	420,561.20	1,291,247.69	00.	29,919.38	56,029.12	20,237.13	249,679.29	1,424,382.72	980,180.82	534,412.11	808,887.73	29,947.65	238,914.29	132,226.47
Pre Encumbered		00.	00.		00.	00.	00.	00.	176,650.00	155,549.99	00.	00.	00.	00.	00.	1,752,295.50	00.	00.	00.	00.	00.	00.
Allocations		102,140.00	102,000.00	264,420.00	198,897.00	306,516.00	371,106.35	13,885,427.00	5,557,434.00	3,274,778.61	1,245,168.00	2,267,696.00	1,694,725.00	7,113,906.00	4,045,380.00	4,856,194.49	4,086,593.00	3,730,746.00	3,701,367.98	370,528.00	456,900.00	446,847.00
Dept Bud Ref		20	21		19	20	21	19	20	21	19	20	21	19	20	21	19	20	21	19	20	21
Dept		10	10		10	10	10	20	20	20	30	30	30	40	40	40	50	50	50	88	88	88
Class	255	25500	25500	400	40000	40000	40000	40000	40000	40000	40000	40000	40000	40000	40000	40000	40000	40000	40000	40000	40000	40000
Business Unit	64500																					

Report Name: OCGL0056.RPT Query Title: OCP_GL0056_BUDGET_BAL

5/20/2021 09:47:21 AM

State of Oklahoma Allotment Budget and Available Cash As Of May 20,2021

Page 5

OKLAHOMA

Available Cash	10,175,625.77	0.52	69.0	310,798.06				(15.05)	21,847,264.28
Allotment Budget		26,538,305.50			2,412.54	5,855.16	121,674.14	129,941.84	33,306,986.34
Prior Yr Exp		14,039,447.38			347,587.46	324,139.25	00.	671,726.71	39,516,584.67
Current Yr Exp		8,218,608.73			00°	67,859.03	257,710.21	325,569.24	21,693,633.29
Encumbered		6,729,353.33			00.	2,146.56	20,615.65	22,762.21	11,219,395.86
Pre Encumbered		2,084,495.49			00.	00.	00.	I	2,087,399.84
Allocations		57,610,210.43			350,000.00	400,000.00	400,000.00	1,150,000.00	107,824,000.00
Dept Bud Ref					19	20	21		
Dept 1					30	30	30		
Class	400	415	424	700	70000	70000	70000	994	nit Totals
<u>Business</u> <u>Unit</u>	64500								Business Unit Totals

5/20/2021 09:47:21 AM Page 6

Allotment Budget and Available Cash State of Oklahoma As Of May 20,2021



	Dept Bud Ref
	Class
Business	Unit

Allocations

Pre Encumbered

Encumbered

Current Yr Exp

Prior Yr Exp

Allotment Budget

Available Cash

107,824,000.00

21,693,633.29

33,306,986.34

Grand Totals

11,219,395.86

2,087,399.84

39,516,584.67

21,847,264.28

Report Name: OCGL0056.RPT

Query Title: OCP_GL0056_BUDGET_BAL

Page 6

9 H	it ý		
FUNDING	OK 911 Mngt. Authority	GR	GR
AMOUNT FROM OCC		\$16.25 / hour + benefits	\$16.25 / hour + benefits
AMOUNT TO OCC	\$11,000		
END DATE	6/30/2022	6/30/2022	6/30/2022
BEGIN DATE	7/1/2021	7/1/2021	7/1/2021
AMENDMENT PURPOSE			
PURPOSE	To create the call taking boundaries for each public agency certified by the 9-1-1 Management Authority based on the information certified to the OK Tax Commission.	Provide funds for a fulltime watershed aide, with the majority of time dedicated to O&M program duties. The work area for this agreement is all of Arbuckle and Love CD. The Watershed Aide will be headquartered in Arbuckle CD.	Provide funds for a fulltime watershed aide, with the majority of time dedicated to O&M program duties. The work area for this agreement is all of Coal and Johnston Co CDs. Headquartered in Coal Co.
ON	089 - DOC	OCC-681	OCC-682
OCC PARTY ID	OK Office of Emergency Management 9- 1-1 Management Authority	Arbuckle Conservation District	Coal County Conservation District
OCC	Ф	٩	v

FUNDING	GR	GR	GR
AMOUNT FROM OCC	\$16.25 / Hr + benefits	\$16.25 / hr + benefits	\$18.30 / hr + benefits
AMOUNT TO OCC			
END DATE	6/30/2022	6/30/2022	6/30/2022
BEGIN DATE	7/1/2021	7/1/2021	7/1/2021
AMENDMENT PURPOSE			
PURPOSE	Provide funds for a fulltime watershed aide, with the majority of time dedicated to O&M program duties. The work area for this agreement is all of CNCR, E. Canadian, Kingfisher, Logan and Oklahoma Co CDs. Headquartered in East Canadian Co CD.	Provide funds for a fulltime watershed aide, with the majority of time dedicated to O&M program duties. The work area for this agreement is all of Garvin County. Watershed Aide will be headquartered in Garvin CD.	Provide funds for a fulltime watershed aide, with the majority of time dedicated to O&M program duties for Grady County CD. The work area for this agreement is all of Grady County CD.
ON	000-000	OCC-684	OCC-685
PARTY	East Canadian County Conservation District	Garvin Conservation District	Grady County Conservation District
OCC	ō	σ	4-

g Kiowa C Conserv District							SOURCE
	Kiowa County Conservation District	989-200	Provide funds for a fulltime watershed aide, with the majority of time dedicated to O&M program duties. The work area for this agreement is all of Kiowa and Wasita County CD. Headquartered in Kiowa Co.	7/1/2021	6/30/2022	\$21.45 / hr + benefits	GR
h McClair Conser District	McClain County Conservation District	0CC-687	Provide funds for a fulltime watershed aide, with the majority of time dedicated to O&M program duties. The work area for this agreement is all of McClain County. Watershed Aide will be headquartered in McClain Co CD.	7/1/2021	6/30/2022	\$16.25 / hr + benefits	GR
i Murray Consen District	Murray County Conservation District	889-200	Provide funds for a fulltime watershed aide, with the majority of time dedicated to O&M program duties for Murray Co and Johnston Co CD. The work area for this agreement is all of Murray Co and Johnston Co CD. Headquartered in Murray Co.	7/1/2021	6/30/2022	\$18.25 / hr + benefits	GR

OCC	Party	ON	PURPOSE	AMENDMENT PURPOSE	BEGIN DATE	END DATE	AMOUNT TO OCC	AMOUNT FROM OCC	FUNDING
-	Noble County Conservation District	689-200	Funds for a FT watershed aide, with the majority of time dedicated to O&M program duties. The work area for this agreement is all of Noble, Payne, Pawnee and Garfield Counties. Headquartered in Noble County CD office.		7/1/2021	6/30/2022		\$16.25 / hr + benefits	GR
~	Okfuskee County Conservation District	069-200	Provide funds for a full- time watershed aide, with the majority of time dedicated to O&M program duties. The work area for this agreement is all of Okfuskee, Hughes and Seminole Co CD. Headquartered in Okfuskee Co.		7/1/2021	6/30/2022		\$18.25 / hr + benefits	GR
_	Pontotoc County Conservation District	0CC-691	Provide funds for a fulltime employee (FTE) to include salary plus benefits. The majority of this employee's time shall be dedicated to O&M program duties. The work area for this agreement is all of Pontotoc Co.		7/1/2021	6/30/2022		\$16.00 / hr + benefits	GR

	PARTY	ON	PURPOSE	AMENDMENT PURPOSE	BEGIN DATE	END DATE	AMOUNT TO OCC	AMOUNT FROM OCC	FUNDING
E	Wagoner County Conservation District	OCC-692	Funds for a FT watershed aide, with the majority of time dedicated to O&M program duties. The work area for this agreement is all of Caney Valley, Wagoner, Muskogee, Cherokee, Sequoyah, Nowata, Mayes, Delaware, Craig Co CDs. Headquartered in Wagoner Co.		7/1/2021	6/30/2022		\$16.25 / hr + benefits	GR
c	Arbuckle Conservation District	OCC-693	To provide funding for support of the WA position to perform O&M on watershed dams. Funds can only be used for Commission approved expenses such as vehicle, skid steer, side by side and trailer repairs not charged to Comdata card and hand tools.		7/1/2021	until funds are expended		\$10,000	GR

OCC	PARTY	ON	PURPOSE	AMENDMENT PURPOSE	BEGIN DATE	END DATE	AMOUNT TO OCC	AMOUNT FROM OCC	FUNDING
0	Coal County Conservation District	OCC-694	To provide funding for support of the WA position to perform O&M on watershed dams. Funds can only be used for Commission approved expenses such as vehicle, skid steer, side by side and trailer repairs not charged to Comdata card and hand tools.		7/1/2021	until funds are expended		\$10,000	GR
۵	East Canadian County Conservation District	OCC-695	To provide funding for support of the WA position to perform O&M on watershed dams. Funds can only be used for Commission approved expenses such as vehicle, skid steer, side by side and trailer repairs not charged to Comdata card and hand tools.		7/1/2021	until funds are expended		\$10,000	GR
σ	Garvin Conservation District	969-200	To provide funding for support of the WA position to perform O&M on watershed dams. Funds can only be used for Commission approved expenses such as vehicle, skid steer, side by side and trailer repairs not charged to Comdata card as well as hand tools. Wa		7/1/2021	until funds are expended		\$32,000	GR

Grady County OCC-697 To provide funding for 7/1/2021 until funds S314,237.5.5	PARTY	ON	PURPOSE	AMENDMENT PURPOSE	BEGIN DATE	END DATE	AMOUNT TO OCC	AMOUNT FROM OCC	FUNDING
OCC-698 To provide funding for support of the WA provide funding for support of the WA on watershed dams. Funds can only be used for Commission approved expenses such as vehicle, skid steer, side by side and trailer repairs not charged to Comdata card as well as hand tools. Pu Comdata card as well as hand tools. Pu Comdata card as well as support of the WA position to perform O&M approved expenses such as vehicle, skid steer, side by side and trailer repairs not charged to Commission approved expenses such as vehicle, skid steer, side by side and trailer repairs not charged to Commission approved expenses such as vehicle, skid steer, side by side and trailer repairs not charged to Commission approved to Commission approved expenses such as vehicle, skid steer, side by side and trailer repairs not charged to Commission and hand tools.	dy Count servation rict		To provide funding for support of the WA position to perform O&M. Funds can only be used for Commission approved expenses such as vehicle, skid steer, side by side and trailer repairs not charged to Comdata card as well as hand tools. Waterhed shop suppli		7/1/2021	until funds are expended		\$314,237.51	GR
OCC-699 To provide funding for support of the WA support of the WA position to perform O&M on watershed dams. Funds can only be used for Commission approved expenses such as vehicle, skid steer, side by side and trailer repairs not charged to Comdata card and hand tools.	wa Couni servatioi trict		To provide funding for support of the WA position to perform O&M on watershed dams. Funds can only be used for Commission approved expenses such as vehicle, skid steer, side by side and trailer repairs not charged to Comdata card as well as hand tools. Pu		7/1/2021	until funds are expended		\$20,000	gR
	Clain Cou Iservation trict		To provide funding for support of the WA position to perform O&M on watershed dams. Funds can only be used for Commission approved expenses such as vehicle, skid steer, side by side and trailer repairs not charged to Comdata card and hand tools.		7/1/2021	until funds are expended		\$10,000	G _R

00C	PARTY	ON	PURPOSE	AMENDMENT PURPOSE	BEGIN DATE	END DATE	AMOUNT TO OCC	AMOUNT FROM OCC	FUNDING
5	Murray County Conservation District	OCC-700	To provide funding for support of the WA position to perform O&M on watershed dams. Funds can only be used for Commission approved expenses such as vehicle, skid steer, side by side and trailer repairs not charged to Comdata card and hand tools.		7/1/2021	until funds are expended		\$10,000	GR.
>	Noble County Conservation District	OCC-701	To provide funding for support of the WA position to perform O&M on watershed dams. Funds can only be used for Commission approved expenses such as vehicle, skid steer, side by side and trailer repairs not charged to Comdata card and hand tools.		7/1/2021	until funds are expended		\$10,000	GR.
>	Okfuskee County Conservation District	OCC-702	To provide funding for support of the WA position to perform O&M on watershed dams. Funds can only be used for Commission approved expenses such as vehicle, skid steer, side by side and trailer repairs not charged to Comdata card and hand tools.		7/1/2021	until funds are expended		\$10,000	GR

FUNDING	GR	GR.	Federal Funds (indirect)
AMOUNT FROM OCC	\$10,000	\$10,000	\$37,754.52
AMOUNT TO OCC			
END DATE	until funds are expended	until funds are expended	6/30/2022
BEGIN DATE	7/1/2021	7/1/2021	7/1/2021
AMENDMENT PURPOSE			
PURPOSE	To provide funding for support of the WA position to perform O&M on watershed dams. Funds can only be used for Commission approved expenses such as vehicle, skid steer, side by side and trailer repairs not charged to Comdata card and hand tools.	To provide funding for support of the WA position to perform O&M on watershed dams. Funds can only be used for Commission approved expenses such as vehicle, skid steer, side by side and trailer repairs not charged to Comdata card and hand tools.	Lease of office space for OCC staff in the Agriculture Building.
ON	OCC-703	OCC-704	OCC-705
OCC PARTY ID	Pontotoc County Conservation District	Wagoner County Conservation District	OMES Real Estate and Leasing Services
OCC	×	>	2

OCC	OCC PARTY ID	ON	PURPOSE	AMENDMENT PURPOSE	BEGIN DATE	END DATE	AMOUNT TO OCC	AMOUNT FROM OCC	FUNDING
ээ	Jefferson County Conservation District	OCC - 629	Using Jefferson County Conservation District staff to carry out tasks that will assist with delivery of USDA / NRCS Farm Bill programs, above and beyond normal assistance provided.	Amendment 1 continues funding for FY22	7/1/2020	6/30/2022		\$4,000	Federal Funds - NRCS
qq	McIntosh County Conservation District	OCC-626	Using McIntosh County Conservation District staff to carry out tasks that will assist with delivery of USDA / NRCS Farm Bill programs, above and beyond normal assistance provided.	Amendment 1 continues funding for FY22	7/1/2020	6/30/2022		\$8,000	Federal Funds - NRCS
8	Murray County Conservation District	OCC 627	Using Murray County Conservation District staff to carry out tasks that will assist with delivery of USDA / NRCS Farm Bill programs, above and beyond normal assistance provided.	Amendment 1 Continues funding for FY22	7/1/2020	6/30/2022		\$\$,000	Federal Funds - NRCS

FUNDING	Federal Funds - NRCS	Federal/ State /NGO	GR	Federal Funds - NRCS	
FUN	Fed	Fed State	0	Fur NI	
AMOUNT FROM OCC	\$4,000	\$29,000	\$42,500		
AMOUNT TO OCC				\$25,000	
END DATE	6/30/2022	6/30/2022	6/30/2022	6/30/2022	
BEGIN DATE	7/1/2020	5/1/2020	2/1/2021	7/1/2020	
AMENDMENT PURPOSE	Amendment 1 continues funding for FY22	Amendment 1 - No cost time extension	Amendment 1 - No cost time extension	Amendment 1 - No cost time extension	
PURPOSE	Using Ottawa County Conservation District staff to carry out tasks that will assist with delivery of USDA / NRCS Farm Bill programs, above and beyond normal assistance provided.	AFT will provide training, guidance and oversight for OCC and partners to develop a tool that characterizes the economic and environmental impacts of adopting soil health practices in case studies Oklahoma could expand for use in other instances.	To provide 1/2 time funding for a GRDA staff position to coordinate the Poultry Partners Project; specifically to facilitate meetings among poultry growers, neighbors and technical experts to design solutions to problems.	To assist with fiancial support for multiple soil health economic studies across Oklahoma.	
ON	OCC - 628	OCC-611	000-563	OCC-624	
PARTY	Ottawa County Conservation District	American Farmland Trust	Grand River Dam Authority	Natural Resources Conservation Service	
OCC	р	e e	#	88	:

FUNDING	OWRB	TNC
AMOUNT FROM OCC		
AMOUNT TO OCC	\$50,000	\$25,000
END DATE	6/30/2022	6/30/2022
BEGIN DATE	8/18/2020	7/1/2020
AMENDMENT PURPOSE	Amendment 1 - No cost time extension	Amendment 1 - No cost time extension
PURPOSE	To provide funding to support the soil health economic studies and videography.	To assist with financial support for multiple soil health economic studies across Oklahoma.
ON	OCC-630	OCC-623
C PARTY	hh Oklahoma Water Resources Board	The Nature Conservancy
OCC	栕	:=

FUNDING	GR
EST COST	\$2,068.38
ATTENDANCE	Lam
LOCATION	Chicago, IL
NAME OF MEETING	NASCA Board Meeting / NACD Summer Meeting
SPONSOR	NACD / NASCA
DATES	July 23 - July 27, 2021
0CC	Ф

South Central NACD Regional Meeting



August 12—13, 2021 Inn of the Ozarks Eureka Springs, AR

Arkansas Association of Conservation Districts



On his farm in Cotton Plant, Arkansas, Adam Chappell tends 9,000 acres of cotton, corn, soybeans, and rice. Chappell's triumph over pigweed made him a proponent of regenerative farming practices. He stopped tilling most of the soil, which depletes it, and he's nearly eliminated pesticide and synthetic fertilizer. His soil has become healthy and dark, alive with earthworms, rich with carbon.



The **Osage Creek Farms** currently runs 200 head of Angus base cattle in a rotational grazing system that allows them to have fresh grass year round. They drink from spring fed tire tanks which allows us to reduce erosion. In June 2017, they purchased an additional 700 acre expansion and are working to incorporate into the current operation which includes farm-to-table sales and marketing.



South Central National Association of Conservation Districts Region Meeting

August 12—13, 2021 Inn of the Ozarks Eureka Springs, Arkansas

Thursday, August 12, 2021

8:00am Registration Opens

9:00am Welcome & Introductions

Jerry Don Clark, AACD President

Pledge of Allegiance

Invocation

Conservation Partnership Reports

Mike Sullivan, AR NRCS State Conservationist

Wes Ward, Secretary, AR Dept. of Agriculture

Dr. Vic Ford, U of A Division of Agriculture

10:30am Regenerative Agriculture

Adam Chappell, Arkansas Soil Health Alliance

11:30am Conservation Partnership Luncheon

James Tillman, NRCS Regional Conservationist

1:00pm Bus Leaves the Hotel

1:45pm Osage Creek Farms, Green Forest, AR

Brent Fry, Owner and Producer

5:30pm Dinner at **Rockin' Pig Woodfire Kitchen**

7:30pm Bus Returns to hotel

Arkansas Discovery Farms



Feral Hog Eradication Program



Harrison Pittman

South Central National Association of Conservation Districts **Region Meeting**

August 12—13, 2021 Inn of the Ozarks **Eureka Springs, Arkansas**

Friday, A	ugust 13, 2021	
8:00am	Buffet Breakfast	
8:30am	SC NACD Employees Meeting	Oak Room
	Coleta Bratten, Dewey County CD	
9:30am	SC NACD Auxiliary Meeting	
	Dianne Jeans, SC NACD Auxiliary	
9:00am	Arkansas Discovery Farms	
	Dr. Mike Daniels, U of A Division of	Agriculture
	Jeff Marley, Producer, Marley Farms	
10:00am	Feral Hog Eradication Program	
	J.P. Fairhead, Feral Hog Coordinator	, ADA
	Robert Byrd, State Director, APHIS	

Ryan Farney, Feral Hog Coordinator, AGFC

SC NACD Business Session

10:30am Call to Order-Larry Wright, President SC NACD Representative—Alan Williams SC NACD Employees Association-Coleta Bratten NASCA-Mike Brown, Executive Director

> **New Business** Election

Luncheon

12:00pm

Legal Issues and Agriculture


Harrison Pitman, Director, National Agriculture Law Center







- Thorncrown Chapel
- Christ of the Ozark Statute & Passion Play
- St. Elizabeth's Catholic Church
- Historic Crescent Hotel
- Turpentine Creek Wildlife Refuge
- Lake Leatherwood
- Eureka Springs & NW Arkansas Railway
- Eureka Springs Trolley
- Historic Downtown
- Pine Mountain Village



Arkansas Association of Conservation Districts

4004 McCain Blvd., Ste. 201-B North Little Rock, AR 72116 Phone: (501) 904-5575

Mobile: (501) 425-2891

Www.aracd.org

Recommendation for Appointment of Conservation District Director

District	First Name	Last Name	Succeeds	Term Expires	Number of Meetings	Position Number
Bryan	Sammie	Adams		6/30/2023	10/12	Α
Central North Canadian River	Jimmie	Smith	Derick Moore	6/30/2023		А
Coal County	Ewing	Downen		6/30/2023	11/12	А
Dewey County	Ken	Salisbury	Jimmie Purvine	6/30/2022	32/35	А
Garfield County	Tim	Heinrich		6/30/2023	21/24	А
Grady County	Brandon	Tye		6/30/2023	10/12	А
Johnston County	Steven	Beratto		6/30/2022	16/17	Α
Kiamichi	Tom	White		6/30/2023	17/17	А
Kiowa County	Randy	Squires		6/30/2023	14/17	А
Little River	Roger	Woods		6/30/2023	10/12	А
Okfuskee County	Johnnie	Wallis		6/30/2023	24/24	Α
Shawnee	Ray	Utter	Tim Belcher	6/30/2023	30/35	А
Stephens County	Tracy	Harris		6/30/2023	18/21	А
Tulsa County	Michael	Patton	Zach Kilburn	6/30/2023		E1

^{*}Did not meet 75% meeting attendance requirement

CERTIFICATION OF CANDIDATES IN CONSERVATION DISTRICTS WHERE ONLY ONE ELIGIBLE PERSON FILED A NOTIFICATION AND DECLARATION OF CANDIDACY FORM FOR POSITION 2

		1 03111011 2			
District	First Name	Last Name	Succeeds	Term Expires	Position Number
Adair County	Kenneth	Snodgrass		6/30/2024	E2
Alfalfa County	Ken	Jordan		6/30/2024	E2
Arbuckle	Eric	Chapman		6/30/2024	E2
Atoka County	Bradley	Phillips		6/30/2024	E2
Beaver County	Tom	Jones	Karl Jett	6/30/2024	E2
Blaine County	Glenn	Smoot		6/30/2024	E2
Caney Valley	Bill	Gallery		6/30/2024	E2
Central North Canadian River	Aaron	Base		6/30/2024	E2
Checotah	Bryan	Davis		6/30/2024	E2
Cherokee County	Sally	Roberts		6/30/2024	E2
Cleveland County	Mick	Haynes		6/30/2024	E2
Comanche County	Dodge	Pool		6/30/2024	E2
Cotton County	Louise	Peterson		6/30/2024	E2
Craig County	Charles	Bowlin		6/30/2024	E2
Creek County	Robert	Webb		6/30/2024	E2
Custer County	Bryan	Hunter		6/30/2024	E2
Deer Creek	Nathan	Miller		6/30/2024	E2
Delaware County	James	Morrill		6/30/2024	E2
Dewey County	Ben	Marks	Kenneth Salisbury	6/30/2024	E2
Ellis County	Jeff	Hiner		6/30/2024	E2
Garfield County	Jesse	Donaldson		6/30/2024	E2
Garvin	Mike	Foster	D. Frank Perry	6/30/2024	E2
Grady County	Gene	Overton		6/30/2024	E2
Grant County	Kelly	Hohmann	Brent Brewer	6/30/2024	E2
Greer County	Ryan Shane	Bonds		6/30/2024	E2
Harmon County	Rick	Skorepa		6/30/2024	E2
Haskell County	Clifford	Treadway		6/30/2024	E2
Hughes County	Leon	Barrett		6/30/2024	E2
Jackson County	Jarod	Abernathy		6/30/2024	E2
Johnston County	Mike	Niblett		6/30/2024	E2
Kay County	Curtis	Vap		6/30/2024	E2
Kiamichi	George	Harrington		6/30/2024	E2
Kingfisher County	Tim	Taggart		6/30/2024	E2

District	First Name	Last Name	Succeeds	Term	Positio
		Last Name	Succeeds	Expires	Numbe
Kiowa County	Justin	Krieger		6/30/2024	E2
Konawa	Lloyd	Fisher		6/30/2024	E2
Latimer County	Donna	McGee		6/30/2024	E2
LeFlore County	John	Hambrick		6/30/2024	E2
Logan County	Roland	Taylor		6/30/2024	E2
Love County	Brian 	Ladner		6/30/2024	E2
Major County	Jessica	Wilcox		6/30/2024	E2
Mayes County	Charles	Coblentz		6/30/2024	E2
McIntosh County	Donald	Parker		6/30/2024	E2
Murray County	Bob	Dulaney		6/30/2024	E2
Muskogee County	Mark	Calavan	Robert Ross	6/30/2024	E2
North Caddo	Lonnie	Heldermon		6/30/2024	E2
North Fork of Red River	Mark	DeLeon		6/30/2024	E2
Nowata County	Jack	Thomas		6/30/2024	E2
Oklahoma County	Phil	Campbell		6/30/2024	E2
Okmulgee County	Jason	Cagle		6/30/2024	E2
Osage County	Chad	Meyer		6/30/2024	E2
Ottawa County	Dustin	Jarvis		6/30/2024	E2
Pawnee County	Junior	Bryant		6/30/2024	E2
Payne County	Robert	Priess		6/30/2024	E2
Pittsburg County	Phillip	Scott		6/30/2024	E2
Pontotoc County	Bill	Clark, Jr.		6/30/2024	E2
Rogers County	Joe	Parker		6/30/2024	E2
Seminole County	Jared	Grissom		6/30/2024	E2
Sequoyah County	Sheila	Smith		6/30/2024	E2
Shawnee	Matthew	Lempges		6/30/2024	E2
South Caddo	Gloria	Stearns		6/30/2024	E2
Stephens County	Max	Gallaway		6/30/2024	E2
Talihina	E. Scott	Medders		6/30/2024	E2
Texas County	Robert	Lee, Jr.		6/30/2024	E2
Tillman County	Terry	Wyatt		6/30/2024	E2
Upper Washita	Deanna	LeGrand		6/30/2024	E2
Wagoner County	Ben	Harmon		6/30/2024	E2
Washita County	Joe Don	Patterson		6/30/2024	E2
West Caddo	Stephen	Morales		6/30/2024	E2
Woods County	Brodie	Bush		6/30/2024	E2
Woodward County	David	Story		6/30/2024	E2
Exhibit #5		Page 2 of 2			6/7/20

CERTIFICATION OF VACANT POSITIONS IN CONSERVATION DISTRICTS WHERE NO ELIGIBLE PERSON FILED A NOTIFICATION AND DECLARATION OF CANDIDACY FORM FOR POSITION 2

DISTRICT	PREVIOUS INCUMBENT	TERM EXPIRES
BRYAN	Jeff Penz	June 30, 2024
CIMARRON COUNTY	Kim Hitchings	June 30, 2024
EAST CANADIAN COUNTY	Rita Wiedemann	June 30, 2024
HARPER COUNTY	Marc Harland	June 30, 2024
JEFFERSON COUNTY	Clay Forst	June 30, 2024
LINCOLN COUNTY	Gary Bledsoe	June 30, 2024
MARSHALL COUNTY	Floyd Hook	June 30, 2024
MCCLAIN COUNTY	George Carpenter	June 30, 2024
NOBLE COUNTY	Justin Dvorak	June 30, 2024
PUSHMATAHA	Ryan Witt	June 30, 2024

Exhibit #6 6/7/2021

AUTHORIZATION FOR THE EXECUTIVE DIRECTOR TO DECLARE CANDIDATES RECEIVING THE HIGHEST NUMBER OF VOTES DURING THE FOLLOWING ELECTIONS ON JUNE 1, 2021 AS ELECTED TO POSITION #2

COAL COUNTY CONSERVATION DISTRICT

Candidates:

Patrick Jackson of Lehigh, OK Cody Newberry of Coal, OK

Polling Place:

Coalgate Methodist Church Fellowship Hall, 106 N. Newell, Coalgate, OK

Election Committee Chair

Linda Williams

LITTLE RIVER CONSERVATION DISTRICT

Candidates:

Frank Acker of Idabel, OK Donald Scott of Idabel, OK

Polling Place:

McCurtain County Fairground Building Brinkley Building, 1001 NW 9th Street, Idabel, OK

Election Committee Chair

Adelaida Kincaid

EXHIBIT #7 06/07/2021

AUTHORIZATION FOR THE EXECUTIVE DIRECTOR TO DECLARE CANDIDATES RECEIVING THE HIGHEST NUMBER OF VOTES DURING THE FOLLOWING ELECTIONS ON JUNE 1, 2021 AS ELECTED TO POSITION #2

OKFUSKEE COUNTY CONSERVATION DISTRICT

Candidates:

Donnie L. Nero of Clearview, OK Kimberly Shandy of Okemah, OK

Polling Place:

Okfuskee County Conservation District/USDA Building, 417 S. Sertco Rd, Okemah, OK (entry door & space used for election are different from the main entry and spaces used by OCCD & USDA)

Election Committee Chair

Sue Beets

TULSA COUNTY CONSERVATION DISTRICT

Candidates:

Christauna K. Parker of Jenks, OK Mike Workman of Tulsa, OK

Polling Place:

Lacy Park Community Center, 2134 N Madison Place, Tulsa, OK

Election Committee Chair

Jerry Fidler

EXHIBIT #7 06/07/2021

UNOFFICIAL RESULTS OF CONSERVATION DISTRICT ELECTIONS POSITION 2 HELD JU

DISTRICT	_CANDIDATE	SUCCEEDS
COAL COUNTY - 142 votes cast	Cody Newberry	Self
LITTLE RIVER - 99 votes cast	Donald Scott	Self
OKFUSKEE COUNTY - 90 votes cast	Kimberly Shandy	Self
TULSA COUNTY - 131 votes cast	Christauna Parker	Sherry Laskey

Exhibit #8 Page 1 of 1

JNE 1, 2021

TERM EXPIRES

June 30, 2024

June 30, 2024

June 30, 2024

June 30, 2024

Conservation District Joint Plans of Operation July 1, 2021 – September 30, 2022 Recommendations for Approval

Area I	Area II	Area III
Beaver Ellis Harper Kingfisher	Arbuckle Murray Seminole	Ottawa Rogers
Area IV	Area V	
Deer Creek Harmon	Haskell Hughes Johnston Latimer LeFlore Pontotoc Talihina	

Exhibit #9 June 7, 2021



FOR IMMEDIATE RELEASE

Media Contact: press@gov.ok.gov

STATE BUDGET AGREEMENT REACHED

OKLAHOMA CITY (May 13, 2021)— A state budget agreement reached Thursday maintains all state core service funding, provides tax relief to individuals and businesses, and makes targeted new investments in key priorities like education, economic development, health care and infrastructure. The agreement also replenishes more than \$700 million in state reserve funds that were significantly reduced to offset pandemic-related revenue reductions last year. Under the agreement, the appropriated Fiscal Year 2022 budget would be \$8.3 billion.

The high-level agreement, which is still being finalized between the Legislature and Gov. Kevin Stitt:

- Increases common education funding by \$171.8 million, or 6%, to a record high of \$3.2 billion, triggering class size reductions in kindergarten and first grade.
- Boosts reserves from less than \$300 million today to more than \$1 billion approaching the high-water mark state reserves held before the pandemic began.
- Reduces the top personal income tax rate from 5% to 4.75% and the corporate income tax rate from 6% to 4%, placing both in the Top 10 for lowest rates in the country of states that levy those types of taxes.
- Recruits more film industry projects by creating a new film tax incentive with a \$30 million cap.
- Expands broadband in underserved and unserved areas statewide through a \$42 million tax incentive for providers.
- Aggressively recruits jobs to Oklahoma through \$35 million in new economic development funding.
- Restores the Earned Income Tax Credit.
- Increases to \$50 million the Equal Opportunity Scholarship program cap (\$25 million for public schools and \$25 million for private schools).
- Funds expanded Medicaid for low-income Oklahomans.

 Restores historic sales tax credit allowing OU Health to train 160 additional nursing graduates and nurse practitioners annually and 70 additional medical residents within three years.

Legislation containing the agreement will begin progressing through the legislative Joint Committee on Appropriation and Budget in the coming days. The general appropriations bill will be House Bill 2900.

The budget was built on the Board of Equalization's February certification of \$9.6 billion in revenue available for appropriations. Of that figure, the agreement spends \$8.3 billion and allocates the rest to tax relief, replenishing reserves or replenishing off-the-top funding temporarily redirected during the pandemic last session.

The constitutional deadline for adjournment of the legislative session is 5 p.m. Friday, May 28.

"Today we delivered on the People's Agenda. I am proud of the Legislature's collaborative efforts to propose a budget that cuts taxes for Oklahomans and businesses, makes the largest investment in education in state history, and deposits around \$800 million into our state's savings account, replenishing our \$1 billion in savings. Last year the nation saw firsthand how Oklahoma's approach of fiscal responsibility and saving taxpayers' money works to secure our state and its future, and this budget demonstrates our strong commitment to continuing that approach to become a Top Ten state." – Gov. Kevin Stitt

"This budget delivers substantial savings, provides tax relief and invests in education. Of particular note is the increase in caps on the Equal Opportunity Scholarship program, a terrific program making a difference in the lives of deserving Oklahoma students who otherwise wouldn't have the chance to pursue a high-quality education. It's a remarkable feat considering that just over a year ago, we were in the height of a global pandemic and there was much economic uncertainty. This budget agreement will help ensure Oklahoma continues to advance from the effects of the pandemic and continue to grow and thrive as a state." – Senate President Pro Tempore Greg Treat, R-Oklahoma City

"This is the most comprehensive state budget in recent history. Getting tax relief, historic education investments, major economic development and infrastructure efforts, robust savings and more all into one budget is an unprecedented, tremendous step forward for Oklahoma. Republicans are delivering the results Oklahomans asked for by working together for the good of the whole state." – House Speaker Charles McCall, R-Atoka

"This is a great budget for the state of Oklahoma. I am particularly proud of the significant new investment made in public education and the restoration of funding cuts made last year due to the pandemic. This budget is also a win for rural Oklahoma, with targeted investments in areas that will help grow the economy all throughout our state." – Senate Appropriations Chairman Roger Thompson, R-Okemah

"This budget not only protects core services and programs for the next fiscal year, it will stimulate our economy in a variety of ways. I am excited to see personal income tax cuts and new economic development funding to recruit more jobs for Oklahomans. We also restore reserves that were reduced during the pandemic, which positions us well for the future." – House Appropriations & Budget Chairman Kevin Wallace, R-Wellston

Appropriations Summary FY'22 5-13-21

			Change From
	GA Bill FY'21	GA Bill FY'22	Original
Department of Education	\$2,992,729,814	\$3,164,005,814	5.72%
Regents for Higher Education	\$770,414,742	\$812,819,822	5.50%
Department of Career & Technology Education	\$137,471,871	\$138,852,412	1.00%
Oklahoma Center for Adv. Of Science & Technology	\$13,796,542	\$15,296,542	10.87%
Commissioner of the Land Office	\$8,379,276	\$8,379,276	0.00%
Oklahoma School of Science and Math	\$6,033,373	\$6,811,373	12.89%
Department of Libraries	\$4,346,315	\$4,346,315	0.00%
Physician Manpower Training Commission	\$6,946,877	\$6,946,877	0.00%
State Arts Council	\$2,796,030	\$3,004,205	7.45%
Oklahoma Educational Television Authority	\$2,729,004	\$3,204,004	17.41%
Office of Educational Quality & Accountability	\$1,567,209	\$1,567,209	0.00%
TOTAL EDUCATION	\$3,947,211,053	\$4,165,233,849	5.52%
Department of Transportation	\$170,000,000	\$186,893,663	9.94%
Oklahoma Tax Commission	\$43,177,267	\$43,844,417	1.55%
Office of Management and Enterprise Services	\$86,386,169	\$102,781,593	18.98%
Legislative Service Bureau	\$16,723,391	\$22,057,008	31.89%
House of Representatives	\$19,078,327	\$19,183,536	0.55%
Oklahoma Military Department	\$16,411,582	\$18,911,582	15.23%
Senate	\$11,017,919	\$11,067,919	0.45%
State Election Board	\$9,737,617	\$8,617,548	-11.50%
State Auditor and Inspector	\$4,300,315	\$4,300,315	0.00%
Oklahoma State Treasurer	\$2,742,651	\$3,079,823	12.29%
Governor	\$3,557,940	\$3,557,940	0.00%
Aeronautics Commission	\$0	\$2,000,000	
State Ethics Commission	\$687,957	\$687,957	0.00%
Dep't. of Civil Emergency Management and Homeland Security	\$505,859	\$2,476,801	389.62%
Lt. Governor	\$464,665	\$564,665	21.52%
Merit Protection Commission	\$385,929	\$383,934	-0.52%
Space Industry Development Authority	\$368,255	\$400,000	8.62%
TOTAL GG&T	\$385,545,842	\$430,808,701	11.74%
Oklahoma Health Care Authority	\$1,000,039,368	\$1,194,337,303	19.43%
Department of Mental Health & Substance Abuse	\$334,915,240	\$321,489,598	-4.01%
Department of Health	\$58,337,964	\$59,337,964	1.71%
University Hospitals Authority	\$66,691,554	\$86,591,554	29.84%
Department of Veteran Affairs	\$33,316,393	\$34,316,393	3.00%
OSU Medical Authority	\$45,488,996	\$60,477,141	32.95%
J.D. McCarty Center	\$4,750,506	\$4,750,818	0.01%
TOTAL Health	\$1,543,540,021	\$1,761,300,770	14.11%
Department of Human Services	\$713,831,158	\$717,585,502	0.53%
Office of Juvenile Affairs	\$93,033,434	\$94,544,715	1.62%
Department of Rehabilitative Services	\$34,875,002	\$34,875,002	0.00%
Commission on Children and Youth	\$2,295,414	\$2,509,414	9.32%
Office of Disability Concerns	\$282,821	\$307,095	8.58%
TOTAL HHS	\$844,317,829	\$849,821,728	0.65%

Appropriations Summary FY'22 5-13-21

			Change from
	GA Bill FY'21	GA Bill FY'22	Original
Department of Agriculture	\$26,989,607	\$31,527,896	16.81%
Department of Commerce	\$17,739,680	\$57,077,680	221.75%
Department of Tourism and Recreation	\$21,524,457	\$23,461,601	9.00%
Historical Society	\$11,871,018	\$13,192,324	11.13%
Oklahoma Corporation Commission	\$16,865,856	\$16,876,719	0.06%
Conservation Commission	\$12,658,644	\$13,726,001	8.43%
Department of Environmental Quality	\$7,188,879	\$9,027,346	25.57%
Oklahoma Water Resources Board	\$5,205,323	\$7,205,323	38.42%
Department of Labor	\$3,578,213	\$3,578,213	0.00%
Department of Mines	\$769,933	\$769,933	0.00%
J.M. Davis Memorial Commission	\$309,990	\$330,000	6.46%
TOTAL NRR	\$124,701,601	\$176,773,035	41.76%
Department of Corrections	\$531,112,247	\$544,278,904	2.48%
Department of Public Safety	\$95,201,888	\$102,827,246	8.01%
District Courts	\$67,980,361	\$68,241,076	0.38%
District Attorneys and District Attorneys Council	\$56,642,149	\$58,779,782	3.77%
Supreme Court	\$16,212,078	\$16,223,855	0.07%
Oklahoma Indigent Defense System	\$17,508,363	\$20,537,878	17.30%
Oklahoma State Bureau of Investigation	\$15,926,840	\$19,266,849	20.97%
Office of the Chief Medical Examiner	\$17,771,703	\$19,162,057	7.82%
Attorney General	\$11,058,746	\$26,057,969	135.63%
Oklahoma Bureau of Narcotics and Dangerous Drugs	\$3,145,330	\$3,145,330	0.00%
Court of Criminal Appeals	\$4,022,707	\$4,022,707	0.00%
Council on Law Enforcement Education and Training	\$3,370,833	\$3,661,579	8.63%
Alcoholic Beverage Laws Enforcement Commission	\$2,898,589	\$2,753,659	-5.00%
Pardon and Parole Board	\$2,273,400	\$2,273,400	0.00%
TOTAL PS&J	\$845,125,233	\$891,232,290	5.46%
REAP	\$13,126,817	\$15,475,000	17.89%
Total FY'21 Appropriation vs. Total FY'22 Appropriation	\$7,703,568,396	\$8,290,645,372	7.62%
Total I' 1 21 Appropriation vs. Total I' 1 22 Appropriation	\$7,700,500,590	\$0,290,043,372	7.02/0

^{*} Appropriations do not include supplementals

OKLAHOMA CONSERVATION COMMISSION ADMINISTRATION STAFF – SUMMARY OF ACTIVITIES FOR APRIL

Monday, June 7, 2021

Executive Director/Assistant Director

- · Participated in Board Call with NASCA
- · Surface Mining Discussion
- · AG McGirt Meeting
- · NASCA Policy Committee Call
- · Participated in Drought Webinar Planning
- Webinar over Southern Texas Drought and Weather Outlook
- · Virtual meeting over Telework Policy
- · RCPP Meeting
- · Webinar over Oklahoma Invasive Plant Council
- · Participated in NACD South Central Water Quality virtual meeting
- · Tribal webinar on debt relief
- · NACD meeting over winds, water and wildfires in Southeast
- · Presentation over climate findings with TNC
- · Virtual meeting over fencing
- Neighbors Helping Neighbors discussion
- · NWC meeting on Public Law 566 Watershed Program West Region
- · Estate Planning and Heirs property discussion
- · Preparing for drought webinar
- Master Irrigator/Ogallala Zoom Meeting
- NWC Working Group Zoom Meeting
- · Feral Swine R1 and R2 Partner Summit MS Teams Meeting
- S30K Virtual Academy Meeting
- · Reviewed applications for the feral swine technicians, interviewed candidates and offered the positions.
- · Met with Division Directors to review requests for telework.
- · Gave a presentation on how districts can respond to natural disasters at the NACD Winds, Water and Wildfires Southeast Summit.
- · Participated in District Teams training.

- Participated in the NWC webinar and listening session
- · Scheduled division budget meetings, prepared documents and data for directors.
- · Compiled data for an OPERS audit.
- · Prepared new hire paperwork for SW Feral Swine Control Technician.
- Completed information for submission to CompSource Mutual for workers comp coverage in FY22.
- · Worked with ODAFF finance to make adjustments to district purchase orders.
- · Processed benefits paperwork and e-verification for new conservation district employees.
- · Processed invoices.

Clancy -

- Certified candidates for elections
- Received and tracked Notice of Filing Period Proofs
- Answered questions regarding elections and appointments
- Prepped election items (ballots, instructions, etc.); contacted election committee chairs and mailed out election items
- Prepared post-election items (shell letters, certificates, etc.)
- Reviewed district payroll and preclaim forms for May; received and tracked updated 6A
 & 6B forms
- Reviewed JPOs
- Assisted Texas County with a variety of items prior to their hiring a new district secretary; have begun working with the new employee (Glenda Phillips, started 05/24/2021) to help her get started
- Worked with Jefferson County to address over-reporting of wages issue to OPERS
- Completed records destruction project compiled list, received ODOL approval, picked up by the Meadows (Bryan assisted greatly in this project as well)
- Reviewed and commented on web content outlines from Koch
- Updated District Assessment spreadsheet & reviewed potential allocations
- Processed director appointments, one filer elected positions, and vacant letters
- Drafted email to districts regarding teleconference ability ending
- Helped move OCC vehicles in preparation for Ag Day event; attended Ag Day
- Moved surplus to dock (Greg and Bryan both greatly assisted me with this project as well)
- Held 2 District Teams training sessions on the payroll worksheet and preclaim forms (May 12 & May 13)
- Sent out invites for June Teams training sessions (June 22 & 23)
- Worked with Kay Co director to address incomplete items
- Researched Creek Co allocation discrepancy; provided current allocation balances to requesting districts
- Assisted Deer Creek with 941 payment
- Reviewed the PY21 Cost Share report for Taylor and discussed possible future cost-share changes with her
- Sent out May 26 edition of the Ripple Effect for Bryan while he was on vacation

- Assembled new director digital binders for 7 newly elected and appointed directors
- Sent email to Districts requesting feedback on current communications
- Prepped items for ease of completion while I will be out on vacation; put together short instructions, etc.

General/Misc throughout the month:

- Updated website as needed/requested
- Processed claims & preclaims
- PCard & works items (sign-offs, statement, etc.)
- Paid bills/placed orders as needed
- Reviewed district minutes
- Filed preclaims and deposit information
- OPERS reports
- Updated fund report
- Various district assistance via phone calls, emails, texts, Teams
- Core queries
- Made additions to Ripple Effect for District services/reviewed for edits

Tarron -

- · Excel Level 2 and Excel Level 3 Training
- · Mail distribution for Conservation Commission
- · Prepared the Commission Meeting minutes from the previous regular scheduled meeting for review and approval
- · Finalized April Commission meeting packet: Prepared tentative meeting agenda; Agreements exhibit, Recommendations for Appointment exhibit, Administration Division Monthly Summary, Commissioner Travel Claims
- · Compiled the tentative meeting packet for hard-copy and email distribution to Commission members and principal staff and sent email Meeting Notice
- · P-card purchases/works coding
- · Updated Annual RFA information for FY 22
- · Travel claims for Conservation
- · Travel arranger training
- Travel claims training
- · Timekeeper for Administration, Conservation and GIS
- Mileage reports for Administration and Conservation
- · Booking lodging for Conservation and Administration

- Other administrative duties such as answering main line, filing, maintaining Executive Director's calendar, ordering office supplies for the Conservation Commission & setting meetings and facilitating meetings for other staff and any other special requests.
- · Participated in NWC Working Group Zoom Call note taking for group

Communications Summary for June:

- Covered special event in which students from Indiana came to Oklahoma even though the National Land & Range Judging competition had been cancelled for the second straight year because of COVID-19. OCC Facebook post alone had 52 likes, 12 shares and reached 2,279 people.
- On May 7 sent out the last COVID-19 Situation Update to Principal Staff, OCC Staff, Conservation Districts, NRCS' Gary O'Neill and Stacy Riley and OACD's Sarah Blaney. Started these in March 2020. Sent them out daily for some time and then went to weekdays.
- Worked with ODAFF to schedule spaces for Ag on Lincoln event on May 13.
- Worked with Southwest Drought Learning Network on communications for "Preparing for Drought."
- Worked on meeting the content revision deadline for Koch Communications for web redesign project.

As of May 11, social media and print:

- OCC Facebook has 4,121 people who like the page. This is an increase of 2,164 likes since April 2019.
- The OCC Instagram has 231 Followers. That has come in a span of about 14 months since the account was created.
- Oklahoma Farm & Ranch magazine continues to feature OCC Conservation stories in each edition. They are currently carrying each of the Blue Thumb Calendar Producer stories.

GENERAL COUNSEL MAY 2021 SUMMARY

Meetings Attended:

	May 2	Commission Meeting – Teleconference
>	May 2	OAG Meeting on McGirt – OAG Offices, OKC, OK
>	May 2	Arbuckle Conservation District Board Meeting - Teleconference
>	May 6	Meeting with Apex Energy - Teleconference
>	May 17	Tulsa County Conservation District Board Meeting – Teleconference
>	May 20	Karsten Creek Discussion - Teleconference
>	May 25	PDM Meeting with NRCS – Teleconference
>	May 25	Stack Pipeline Meeting - Teleconference

Conservation District Issues:

- Responded to issues & questions for or on behalf of the following conservation districts: Arbuckle CD, East Canadian CCD, Garfield CCD, Grant CCD, Latimer CCD, Logan CCD, Murray CCD, Muskogee CCD, Noble CCD, North Fork of Red River CD, Payne CCD, Pontotoc CCD, Seminole CCD, Sequoyah CCD, Talihina CD, Tulsa CCD, and Wagoner CCD
- ➤ Responded to questions or issues by conservation districts regarding the following topics: energy company agreements, employee issues, flood control structure documents, open meetings, open records act, dam safety and repairs, easement violations, district director appointments, election process, conservancy districts, filing of meeting agendas and website requirements, special meetings, executive sessions, missed deadlines, complaint
- ➤ Rehabilitation Projects: complete in December
 - ➤ **Upper Black Bear Creek Site 62** Reviewed a final draft of easements for the City. They are getting close to finishing the land rights.
 - ➤ Sallisaw Creek Site 33 The Appeal Hearing set for December 10, 2020 was continued by no new date has been rescheduled. The court has not ruled on the

- Defendant's & Intervener's Response Briefs filed on November 13, 2020; No Movement!
- ➤ **Criner Creek Site 5** Discussions with Landowner and attorney regarding rehabbing and making repairs of Site 5 through donated services. All partners are looking at viability. Discussions proceeding internally at USDA-NRCS.
- ➤ Fourche Maline 7M The City has acquired 2 of the 5 needed easements since our meeting in mid-April, and has one landowners promise to sign and return their easement. The remaining 2 easements (both to out of state landowners) have received no response.

➤ Other Flood control Issues:

- ➤ **Bear-Fall Coon Creek Site 20** The property owner placed a home below the lower hazard dam causing the dam to be reclassified as a high hazard dam. The hazard classification assessment will be completed by June 22 for submission to the ADA of Logan County. The case is on hold until the assessment is completed.
- ➤ Caddo Creek Sites & Lower Bayou Creek Site 8 The Attorney General's Office has decided they are not able to take on this case; we are exploring other options.
- ➤ Fort Cobb Lateral 7 Review of proposed wind energy turbine and line for Apex Energy. Have reworked turbine location and trying to finalize final collection line placement and agreement. The design for the collection line has been submitted for review.
- ➤ **Stillwater Creek Site 46 (Karsten Creek)** Working with OSU to review flooding of the golf course area and what actions can be taken to reduce the flooding. Meeting set with OSU and NRCS for June 2.
- ➤ Little Wewoka Creek Site 1 Coordinating a teleconference with the landowners and the Choctaw Nation to explain the situation and what the District is requesting. Sent all information requested by the Muscogee Creek Nation and await a follow-up email or call on how to proceed.
- ➤ Wildhorse Creek Site 4 Landowner has been nonresponsive. District is working on a formal letter.
- ➤ **ARS Dam** Working on getting an easement on a portion of property owned by the Oklahoma Board of Regents for A & M Colleges with letters of consent from the holder of the lease and the holder of the sub-lease. Letters of consent have been received on

the lease and sub-lease holders and approval of the easement is set before the Board of Regents in mid-June.

➤ Other pending issues: Cane Creek Site 21, Upper Clear Boggy Site 41, Kadashan Bottoms Site 2, and Cottonwood Creek Site 33

AML:

- General administrative correspondence and reviews
- ➤ McGirt AML issues
 - Correspondence with OAG
 - Records
 - Contractor list
 - Underground mine maps
 - Notes
- West Chelsea West
- ➤ Loudermilk Phase 2

General Commission Issues:

- Contracts and Agreements: 2
- Conservancy District Response: 2
- ➤ Issues regarding the Supreme Court ruling in McGirt
- > Open Records request: 1
- Presentation prep: 1
- Legislative issues: 2
- Document Reviews: 4
- Research projects 3
- > Other small projects: 5

OKLAHOMA CONSERVATION COMMISSION WATER QUALITY DIVISION MAY MONTHLY SUMMARY

Shanon Phillips, Director June 7, 2021

Illinois River Riparian Easement Program

No new information. The program will pick up after May

Blue Thumb May Report

Blue Thumb Water Quality Education Program Water Quality Division, Oklahoma Conservation Commission Report for Cheryl Cheadle, Candice Miller, Kim Shaw, Becky Zawalski, Rebecca Bond

Compiled activity for April: +392

215 face-to-face interactions; 85 reached through virtual events; 92 engagements, 14 likes and 12 shares on FB. (These numbers are for videos and educational outreach beyond our usual social media activity. The numbers were retrieved on May 26, 2021.)

Ongoing Activities: Kim, Candice and Becky are working with volunteers to process winter macroinvertebrate samples and complete the quarterly QA sessions. Cheryl has been working to reengage volunteers in education and outreach efforts.

May Activities:

Blue Thumb Trainings

5/7: One-day Project WET Training in Strother (8 teachers)

Other Educational Outreach Efforts:

5/1: Flower/Butterfly Festival, Atoka (125 attendees)

5/5: Mayes County CD outreach call

Kingfisher County CD NRD (44 kids, 4 adults) 5/5:

Kingfisher County CD NRD (108 kids, 6 adults) 5/6:

Spring Creek Fundraiser (22 attendees) 5/8:

5/10-11: Jenks Middle School Wild (400 students)

5/12: Altus Girl Scout Creek Experience (17 students)

5/13: Ag Day on Lincoln (132 attendees)

5/14-15: Har-Ber Village Event, Grove (75 attendees)

5/17: Education event with Edmond Preschool for the Deaf (4 children, 3 teachers)

Presentations Given by Staff or Volunteers:

Staff did not present at meetings of conferences during May.

Meetings, Calls and Conferences or Trainings Attended by Staff

5/4: Monarchs on the Mountain meeting

5/6: IRWP webinar

5/10: VM subcommittee meeting (debrief the VM meeting)

5/11: TNC State Agencies Climate Findings meeting

5/12: OKEECC meeting

5/13: NMC VM Workgroup meeting (debrief the conference)

5/14: LTWA Education Committee meeting

5/17: Project WET Region 5 meeting

5/17: Urban Conservation Committee meeting

5/17: Monarchs on the Mountain meeting

5/18: Blue Thumb staff meeting

5/18: Camp Discovery brainstorming meeting

5/18: Friends of Blue Thumb meeting

5/19: OCLWA Board meeting

5/19: Project WET Council meeting

5/19: Project WET I & T Team meeting

5/20: District Outreach debrief meeting

5/24: Riparian education meeting with the City of Norman

5/26: Citizen Science in Higher Education in Oklahoma FLC meeting

5/26: S30K Virtual Academy meeting

5/27: LTWA Education Subcommittee meeting

5/27: EPA Watersheds Committee call

Work in Priority Watersheds

5/14: Call with Steve Patterson

Activities Scheduled for June:

6/1: Blue Thumb staff meeting

6/3: Virtual exhibit, Sustainable Tulsa

6/7: USURP call

6/8-10: Virtual 303(d) Conference

6/8: Meeting with the horticulture manager of the Gathering Place

6/8: LTWA Education Subcommittee meeting

6/10: Lake McMurtry children's camp

6/12-13: Blue Thumb Training, Oklahoma City

6/14: SAGE STEM event (Cheryl and Becky will offer workshops)

6/15: Blue Thumb staff meeting

6/15: LTWA Open House, Moore

6/15: Monarchs on the Mountain meeting

6/16: NALMS conference planning call

6/16: VM meeting

6/16: Project WET Council meeting

6/16: Project WET I & T Team meeting

6/16: Meeting with Jacob Hagen at Crow Creek Meadow

6/16: Summer camp at Ray Harral Park, Broken Arrow

6/17: Natural Resource Day at Howe School, Howe

- 6/17: Lake McMurtry children's camp, Stillwater
- 6/19: Yard by Yard exhibit at Farmers' Market, Broken Arrow
- 6/21: Project WET Region 5 meeting 6/22: STEM Discovery Camp, Jenks
- 6/24: Lake McMurtry children's camp, Stillwater
- 6/26: Presentation at the Tulsa Garden Center

Management Staff

- 1. Participated in the following meetings/calls:
 - a. Commission Meeting (05/03)
 - b. RCPP Webinar for 2021 grant recipients (05/06)
 - c. Illinois River Watershed Partnership Webinar (05/06)
 - d. Illinois River WG Steering Committee (05/06)
 - e. NACD South Central Regional Webinar on Water Quality Success Stories (05/10)
 - f. TNC State Agencies Climate Findings Presentation (05/11)
 - g. Virtual Fencing Seminar (05/12)
 - h. NALMS Conference Planning Meeting (05/12)
 - i. RCPP Planning/Update Call with Cherokee Nation (05/12)
 - j. Grand Lake Watershed Fall Education Event Planning Committee Meeting (05/13)
 - k. ODEQ Integrated Report Virtual Public Meeting (05/18)
 - I. OCLWA Board Meeting (05/19)
 - m. Illinois River Watershed Management Plan Scoping Call with ADA-ANRC (05/19)
 - n. OCLWA Virtual Student Poster Contest (05/20-05/21)
 - o. WQ Audit Prep. Meeting (05/28)
 - p. Many conference calls with various Division and agency staff throughout month
- 2. Finalized EPA/OSEE Agreement for 2021/2022 grant and forwarded back to OSEE
- 3. Received EPA final Approval on FY 2021/FY 2022 Workplan updates
- 4. Performed many administrative tasks
- 5. Worked on numerous IT related issues
- 6. Responded to numerous internal and external info requests throughout the month
- 7. Supervised WQ Draw
- 8. OSCPA Government Auditing Conference

Soil Health Education Program

- Visited 6 producers' fields to discuss soil health practices
- Worked with three districts to develop field days
- Held 2 field days
- Participated in 1 outdoor classroom
- Held a virtual outdoor classroom
- Participate in the Prescribe Fire Economic Study with Chickasaw Nation
- Further develop the roll of Regenerate OK
- Working to develop a course for International Meeting for the Water Quality division
- Participated in Ag on the capital
- Continue to work with Districts with the General Mills project
- Attended a field day with Indigo Ag

- Helping Blue Thumb with Calendar
- Continue day to day task for the program: website, social media, monthly newsletter, communication to the public,
- Hired our intern Taylor Frentz

Monitoring

- Continued routine water quality monitoring for the Rotating Basin Project 5.4 (RBP 5.4) (Lower Red River Basin) cycle.
- Completed routine water quality monitoring for the Rotating Basin Project 4.4 (RBP 4.4)(Upper Red and Washita Basins) cycle
- Continued monthly water quality sampling at 5 stream sites in the Neosho River Basin Regional Conservation Partnership Program (RCPP) Project area
- Continued monthly water quality sampling at 3 stream sites in the Little Beaver Creek watershed in support of the Little Beaver NRCS National Water Quality Initiative (NWQI)
- Continued support for the monitoring of Holi-Tuska Creek in support of the New Spiro Lake Project in LeFlore County
- Continued subsampling macroinvertebrate collections in preparation for identification by the taxonomist
- Initiated routine water quality monitoring for the Rotating Basin Project 1.5 (RBP 1.5) (Upper South Canadian and Grand Neosho Basins) cycle

Wetlands

- Completed approximately 20 wetland determinations.
- Responded to citizen requests for locating restorable wetlands through the Wetland Registry hosted on the Wetlands Program Website.
- Conducted mitigation plan review for potential wetland mitigation properties for an *In-Lieu-Fee* program and wetland mitigation banks.
- Continued coordination with Oklahoma State University (OSU) on a floodplain wetland mapping project.
- Continued revising protocol for Restorable Wetland Identification Protocol (RWIP) to improve the ability of the method to locate sites with a high potential for restoration feasibility.
- Coordinated with OSU on developing a guidebook and training program for the Oklahoma Rapid Assessment Method (OKRAM), a protocol that can be used to determine wetland condition.
- Continued field reconnaissance for the National Wetlands Condition Assessment (NWCA).
- All wetland staff attended a week long training covering NWCA methods and procedures.
- Submitted two Wetland Program Development Grant proposals to USEPA to continue development of RWIP and OKRAM

Technical Writing & Records Management

Staff conducted the following activities:

- Fulfilled multiple information requests
- Entered sampling information
- Performed routine quality assurance on monitoring data

- Continued working to change database from Access to AWQMS
- Continued analyses to track trends in stream health across the state using the last 20 years of Rotating Basin Program monitoring data.
- Submitted the 2021 update to the Rotating Basin Standard Operating Procedures to USEPA
- Submitted the Final Report for Basin 3 Cycle 4 of the Rotating Basin Program to USEPA
- Began trial of electronic data collection for the Rotating Basin Program



Blue Thumb—In Pictures May 2021



1 Bug, 2 Bug, Red Bug, Blue Bug

It's bug picking season! After holding onto macroinvertebrate samples we helped volunteers collect this past winter, those same volunteers are now picking through them! We use a process called subsampling, since picking the entire sample would take too much time and cost a lot for the taxonomist to identify; instead, we pick a random subsample of the jar. The picking can take between 3-6 hours, depending on the contents of the sample and how many times we have to subdivide to get the subsample down to about 100 bugs.







Ag on Lincoln

Blue Thumb participated in "Ag on Lincoln" this month, a large, outdoor festival that took place in the parking lot of the Ag Building. We had the stream trailer up and running to show people how erosion affects a natural stream with a riparian area versus an altered stream without a riparian area. We also had info on Blue Thumb so people could sign up to become volunteers at an upcoming training!









All above photos by Bryan Painter, OCC Public Information Officer

Education, Education

We're back in the game! We had education events all over the state this month, including Atoka, Kingfisher, and a virtual classroom with the Northwest Oklahoma City Library.







Above photo by Robin Miller, NW OKC Children's Librarian

OKLAHOMA CONSERVATION COMMISSION OFFICE OF GEOGRAPHIC INFORMATION & TECHNICAL SERVICES DIVISION MONTHLY SUMMARY

Mike Sharp, State Geographic Information Coordinator & Director May, 2021

OGI & TS Activity

- Worked on various hardware and software support issues for OCC non-OMES computer systems.
- Followed up on and provided assistance regarding OMES helpdesk tickets submitted by OCC and District staff.
- Routine server, software and anti-virus and anti-spam maintenance on OGI computer systems.
- Worked on various office IT issues.
- Worked with various conservation districts on IT issues.

Geographic Information System (GIS) Activity

• Provided GIS services to AML, WQ, Soil Health and Administration.

Office of Geographic Information/State Geographic Information Council

- Worked on OKMaps servers, software and data.
- Worked on compiling parcel data for statewide parcel data layer.
- Worked on configuring new storage unit and server infrastructure
- Worked with Pinnacle Business Systems to plan and configure necessary IT infrastructure to support the NG911 State Repository.
- Provided support to OKMaps users.
- Participated in DataMark B3 GIS 911 Training Course
- Participated in testing the State Repository Web Application
- Worked on NG911 administrative boundaries GIS layers, 911 training courses and state 911 repository development.
- Worked on PSAP data boundaries and calculated PSAP Population Estimates for OK 911
 Management Authority
- Worked on NG911 grants management
- Attended SCAUG Virtual User Group Meeting
- Prepared minutes for GI Council meeting

OKLAHOMA CONSERVATION COMMISSION ABANDONED MINE LAND DIVISION MONTHLY SUMMARY

Robert W. Toole, AML Program Director

June 7, 2021

AML Project Management

Owen Cherokee West OSMRE Cooperative Project (Muskogee County)

Construction contract was awarded to The Dill Company for \$154,845.92. Notice to Proceed date was January 5, 2021. The contract time is 165 calendar days with a completion date of June 28, 2021. Construction is progressing.

Loudermilk Phase 1 (Rogers County)

Construction contract was awarded to Weaver Excavating, Inc., for \$256,488.40. Notice to Proceed date was February 2, 2021. The contract time is 185 calendar days with a completion date of August 16, 2021. Construction is progressing.

Taloka Creek South (Haskell County)

Construction contract was awarded to Thomas Construction, Inc., for \$644,590. Notice to Proceed date was March 1, 2021. The contract time is 190 calendar days with a completion date of September 17, 2021. Construction is progressing.

Williams-Talala (Rogers County)

Construction contract was awarded to Weaver Excavating, Inc., for \$133,092. Notice to Proceed date was February 22, 2021. The contract time is 160 calendar days with a completion date of August 11, 2021. Construction is progressing.

Oldham (Haskell County)

Construction contracting is in progress. Construction start is scheduled for August 2021.

Loudermilk Phase 2 (Rogers County)

Authorization to Proceed with construction has been received from the Office of Surface Mining Reclamation and Enforcement. Construction contracting is in progress. Construction start is scheduled for August 2021.

Pryor East (Muskogee County)

Realty work is in progress. A contract for aerial survey has been awarded to Aerial Data Service, Inc., for \$17,147.95.

Eason (Rogers County)

Reality work is in progress. A contract for aerial survey has been awarded to Aerial Data Service, Inc., for \$7,933.39.

Fowler (Haskell County)

Construction has been completed. Permanent vegetation is in progress.

Moore South (Rogers County)

Construction has been completed. Permanent vegetation is in progress.

McSpadden East (Rogers County)

Vegetation has been completed, and site is being monitored for management and maintenance.

Selrahc (Haskell County)

Vegetation has been completed, and site is being monitored for management and maintenance.

Moore North (Rogers County)

Construction and vegetation are completed and site is being monitored. Release letter is pending.

McMillin-Graf (LeFlore County)

Vegetation has been completed, and site is being monitored. Maintenance plan prepared and scheduled for spring 2021.

Fair Oaks (Wagoner County)

Design by AML staff is being finalized.

Robson (Wagoner County)

Design by AML staff is being finalized.

Davis (Wagoner County)

Design by AML staff is being finalized.

West Chelsea East (Rogers County)

Rights-of-entry received from all landowners and environmental clearances are pending. Design in progress by AML staff.

West Chelsea West (Rogers County)

Right-of-entry's are being solicited from landowners and environmental clearances are in progress. Design will be in-house by AML staff.

Woytas (Rogers County)

Realty verifications completed. Final design pending land rights. Adjoining landowners being individually contacted for right-of-entry.

Busby (Rogers County)

Design in progress by AML staff. Realty completed. Environmental clearances pending.

Williams (Rogers County)

Design in progress by AML staff. Realty completed. Environmental clearances pending.

AML Administration

- Underground mine mapping and inventory update: on-going.
- Surface mine assessments and inventory on-going in Coal County.
- AML data entry on OK Maps: on-going.
- Realty Research & Verification: on-going.
- Grants Management: on-going.
- Budget Management: on-going.
- Personnel Management: on-going.
- Equipment Management: on-going.
- Operations Management: on-going.
- Update federal Abandoned Mine Land Inventory System: on-going.
- Professional Development: Training schedule for 2021 has been released by the Office of Surface Mining Reclamation and Enforcement (OSMRE) for the National Technical Training Program (NTTP) and the Technical Innovation and Professional Services (TIPS) courses. AML staff will be scheduled as needed.
- AML funding reauthorization is progressing with the introduction of HR1734 in the US House of Representatives.
 Congressman Markwayne Mullin is a co-sponsor. Additional legislation has been introduced in U.S. Senate and House.
- Submitted 2021 AML Grant request to OSMRE

OKLAHOMA CONSERVATION COMMISSION CONSERVATION PROGRAMS DIVISION

Tammy Sawatzky, Director June 7, 2021

Administration

- Reconciled O&M and rehab financial records.
- NRCS agreement management for remedial repairs and new construction.
- Participated in a principal staff teleconference.
- Participated in Ag day.
- Conducted watershed aide reviews in the following conservation districts: Arbuckle, Murray County, Garvin and Kiowa County.
- Participated in a NWC work group teleconference.
- Reviewed Cost Share Program Year 21 final report.
- Planned Upper Elk Creek Site 23D rehabilitation groundbreaking.
- Participated in NRCS PDM teleconference.
- Claims processed:

	# of Claims	Amount
CPD Administration	12	\$ 1,072.76
Rehabilitation	1	1,334.63
Remedial	2	260,877.29
District O&M	16	60,562.99
	TOTAL	\$323,847.67

Operation & Maintenance

• Technical, administrative, and legal/easement assistance to 23 Conservation Districts:

00111110011, 01011111111001 01011	, 4114 10841, 04301110110 430130		
Kiowa County	Murray County	East Canadian County	Noble County
Dewey County	Grady County	Garvin	McClain County
Coal County	Konawa	Creek County	Hughes County
South Caddo	Johnston County	Washita County	Logan County
Lincoln County	Payne County	Pontotoc County	Custer County
Okfuskee County	Pittsburg County	North Fork of Red River	

- Attended the Grady County CD board meeting.
- New watershed aide training in Pontotoc County CD.
- Participated in watershed aide reviews in the following conservation districts: Arbuckle, Murray County, Garvin and Kiowa County.
- Set up a siphon on Wildhorse Site 7 in Murray County CD.
- Participated in Ag Day.
- Approved O&M Funding Requests:

District	Project	Amount
Dewey County	Barnitz 9 – wrap poly tower to stop leak	\$1,850.00
Hughes County	Upper Muddy Boggy 17 – replace tin horn on ingress road	2,127.96
McClain County	Colbert 3 – unplug tower	1,200.00
Dt	Upper Clear Boggy 41 – unplug tower	1,800.00
Pontotoc County	Leader Middle Clear Boggy 25 – unplug tower	1,800.00

Watershed Rehabilitation and New Construction

- NRCS rehabilitation agreement management.
- Cottonwood 54 phase 2 construction continues.
- Conducted a pre-construction meeting for the Upper Elk Creek Site 23D rehabilitation project.
- Administrative, technical and land rights assistance to:

Rehabilitation

Sequoyah County – Sallisaw 33 and Sallisaw 36 Town of Wilburton – Fourche Maline 7M

City of Perry – Upper Black Bear 62

Pontotoc County – Upper Clear Boggy 26

LeFlore County - Caston Mountain 1 and 2

East Canadian County - Uncle John 10

New Construction

Okfuskee County – Okfuskee N-7

Love County – Lower Bayou 12

Logan County – Cottonwood 54 Town of Meeker – Quapaw 15

NFRR - Upper Elk 23D

Latimer County – Boiling Springs 1 Adair County – Scraper Hollow 2

Pittsburg County – Brushy Peaceable 5

Cost-Share Program

- Attended the following conservation district board meetings to discuss the Cost-Share Program and ways to make it more effective in their districts: North Fork of Red River, Okfuskee County, Little River and Marshall County
- Participated in Communications Team meeting for OCC to discuss next steps as the world opens back up again.
- Prepared the Program Year 21 Final Report and presented the results to the Commission.
- Attended the Ag day.
- Met with Amy Seiger and Cassandra Ausher about the possibility of holding a field day in NFRR and brainstormed ideas for the day.
- Met with Water Quality staff to discuss ways to engage districts that have low participation in the Cost-Share Program.
- Assisted several districts with questions related to submitting applications for funds to purchase a feral swine trap.
- Claims processed:

# of Claims	# of Districts	Claim Amount		
<u>.</u>	PY 21 Soil Health Initi	<u>iative</u>		
2	1	\$2,847.27		
	Range Planting	34 acres	Prescribed Grazing	34 acres
	<u>PY 22</u>			
49	22	\$127,450.29		
]	Brush Management	280.4 acres	Prescribed Burning	5,480 acres
	Firebreak	140 ft	Pond	11,691.3 cy
Herbac	eous Weed Control	289.1 acres	Well	1
	Pumping Plant	1	Fencing	14,971 ft
	Watering Facility	4	Range Planting	101.15 acres
	Pasture Planting	177.7 acres	Grassed Waterway	1
Woody	Residue Treatment	23 acres		
	<u>PY 23</u>			
7	6	\$24,763.26		
	Pasture Planting	112.62 acres	Grassed Waterway	1
	Range Planting	60 acres	Heavy Use Protection Area	512.4 sq ft
	Watering Facility	1		

Oklahoma Conservation Commission

CONSERTATION COST-SHARE PROGRAM Locally Led -Program Year 21 (Soil Health Initiative)

Allocation Period: August 19, 2019 – March 31, 2020

Program Year Complete: March 31, 2021

PREPARED BY

OKLAHOMA CONSERVATION COMMISSION

CONSERVATION PROGRAMS DIVISION

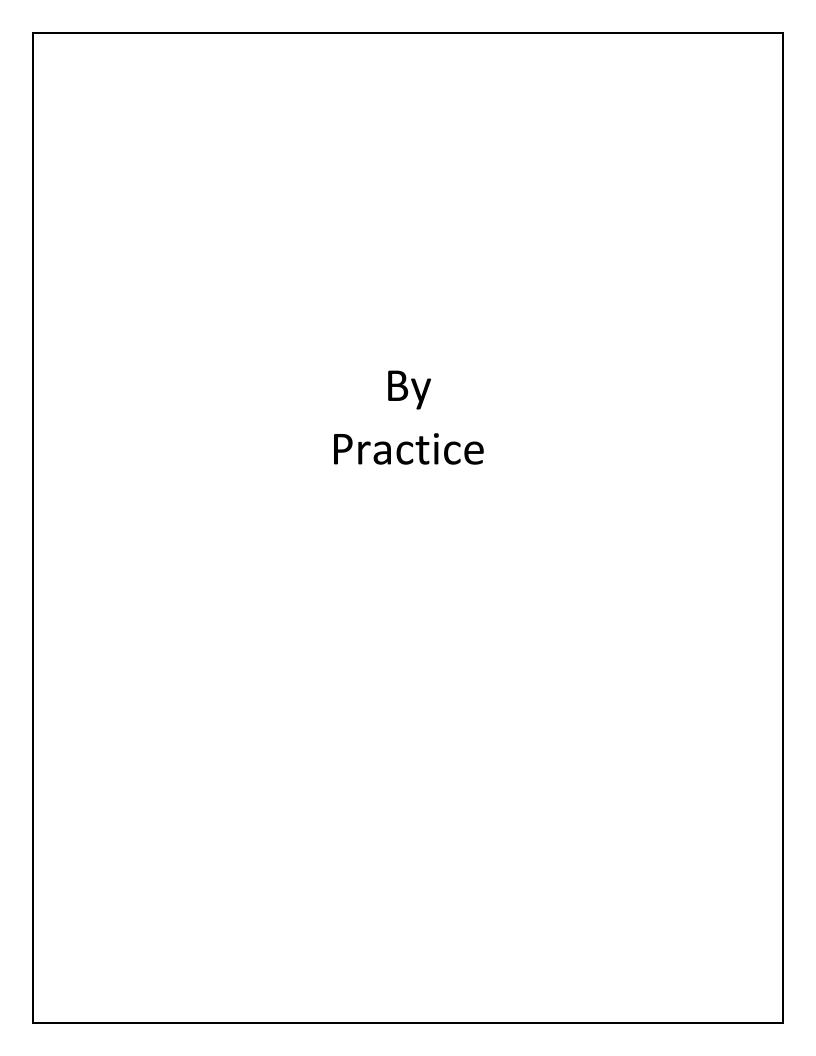
District	PY 21 Allocation	Amount Paid to Participants
<u>Team 1</u>		
Cimarron	\$12,000.00	\$4,702.22
Texas	\$12,000.00	\$5,000.00
Tages 2		
<u>Team 2</u> Beaver	\$12,000.00	\$975.89
Harper	\$12,000.00	\$973.89 \$2,731.05
Woods	\$12,000.00	\$6,125.74
	312,000.00	70,123.74
Team 3		
Ellis	\$12,000.00	\$0.00
Woodward	\$12,000.00	\$7,810.69
Major	\$12,000.00	\$22,281.00
Dewey	\$12,000.00	\$16,861.58
Blaine	\$12,000.00	\$1,759.53
<u>Team 4</u> Upper Washita North Fork of Red River Greer	\$12,000.00 \$12,000.00 \$12,000.00	\$0.00 \$38,123.53 \$0.00
Team 5		
Custer	\$12,000.00	\$11,618.51
Washita	\$12,000.00	\$11,864.78
Deer Creek	\$12,000.00	\$10,527.18
<u>Team 6</u> Harmon Jackson	\$12,000.00 \$12,000.00	\$0.00 \$0.00
<u>Team 7</u> Kiowa Tillman	\$12,000.00 \$12,000.00	\$0.00 \$0.00
<u>Team 8</u> Alfalfa	\$12,000.00	\$0.00
Grant	\$12,000.00	\$0.00

District	PY 21 Allocation	Amount Paid to Participants
Garfield	\$12,000.00	\$14,260.51
<u>Team 9</u>		
Kay	\$12,000.00	\$0.00
Noble	\$12,000.00	\$14,798.74
Pawnee	\$12,000.00	\$0.00
Payne	\$12,000.00	\$6,273.28
<u>Team 10</u>		
Kingfisher	\$12,000.00	\$0.00
Central North Canadian River	\$12,000.00	\$16,179.15
East Canadian	\$12,000.00	\$3,259.38
Oklahoma	\$12,000.00	\$0.00
Logan	\$12,000.00	\$0.00
Cleveland	\$12,000.00	\$0.00
McClain	\$12,000.00	\$0.00
<u>Team 11</u>		
Creek	\$12,000.00	\$13,701.32
Lincoln	\$12,000.00	\$0.00
Shawnee	\$12,000.00	\$6,302.44
Okfuskee	\$12,000.00	\$5,000.00
Konawa	\$12,000.00	\$0.00
<u>Team 12</u>		
Grady	\$12,000.00	\$864.59
West Caddo	\$12,000.00	\$0.00
South Caddo	\$12,000.00	\$8,000.00
North Caddo	\$12,000.00	\$0.00
<u>Team 13</u>		
Commanche	\$12,000.00	\$0.00
Cotton	\$12,000.00	\$2,862.03
<u>Team 14</u>		
Stephens	\$12,000.00	\$0.00
Garvin	\$12,000.00	\$0.00
Love	\$12,000.00	\$3,799.19
Murray	\$12,000.00	\$17,611.89
Jefferson	\$12,000.00	\$0.00
Arbuckle	\$12,000.00	\$0.00
<u>Team 15</u>		
Osage	\$12,000.00	\$0.00

District	PY 21 Allocation	Amount Paid to Participants
Caney Valley	\$12,000.00	\$6,142.32
Nowata	\$12,000.00	\$18,929.83
Craig	\$12,000.00	\$16,344.26
<u>Team 16</u>		
Ottawa	\$12,000.00	\$0.00
Deleware	\$12,000.00	\$1,975.09
Cherokee	\$12,000.00	\$0.00
Adair	\$12,000.00	\$19,622.40
Sequoyah	\$12,000.00	\$0.00
<u>Team 17</u>		
Tulsa	\$12,000.00	\$0.00
Rogers	\$12,000.00	\$4,522.85
Mayes	\$12,000.00	\$18,142.81
Wagoner	\$12,000.00	\$3,013.49
Okmulgee	\$12,000.00	\$0.00
Muskogee	\$12,000.00	\$17,965.04
<u>Team 18</u>		
Seminole	\$12,000.00	\$20,000.00
Hughes	\$12,000.00	\$0.00
Pittsburg	\$12,000.00	\$0.00
McIntosh	\$12,000.00	\$0.00
Checotah	\$12,000.00	\$0.00
<u>Team 19</u>		
Leflore	\$12,000.00	\$2,000.00
Talihina	\$12,000.00	\$14,000.00
Haskell	\$12,000.00	\$10,000.00
Latimer	\$12,000.00	\$8,000.00
<u>Team 20</u>		
Pontotoc	\$12,000.00	\$0.00
Coal	\$12,000.00	\$0.00
Atoka	\$12,000.00	\$0.00
Johnston	\$12,000.00	\$0.00
Marshall	\$12,000.00	\$0.00
Bryan	\$12,000.00	\$0.00
<u>Team 21</u>		
Pushmataha	\$12,000.00	\$881.88
Kiamichi	\$12,000.00	\$15,000.00
Little River	\$12,000.00	\$0.00

District	PY 21 Allocation	Amount Paid to Participants
Totals	\$1,008,000.00	\$429,834.19

Amount Returned to the Commission \$578,165.81



Allocation Period: August 19, 2019 - March 31, 2020 Program Year Complete: March 31, 2021

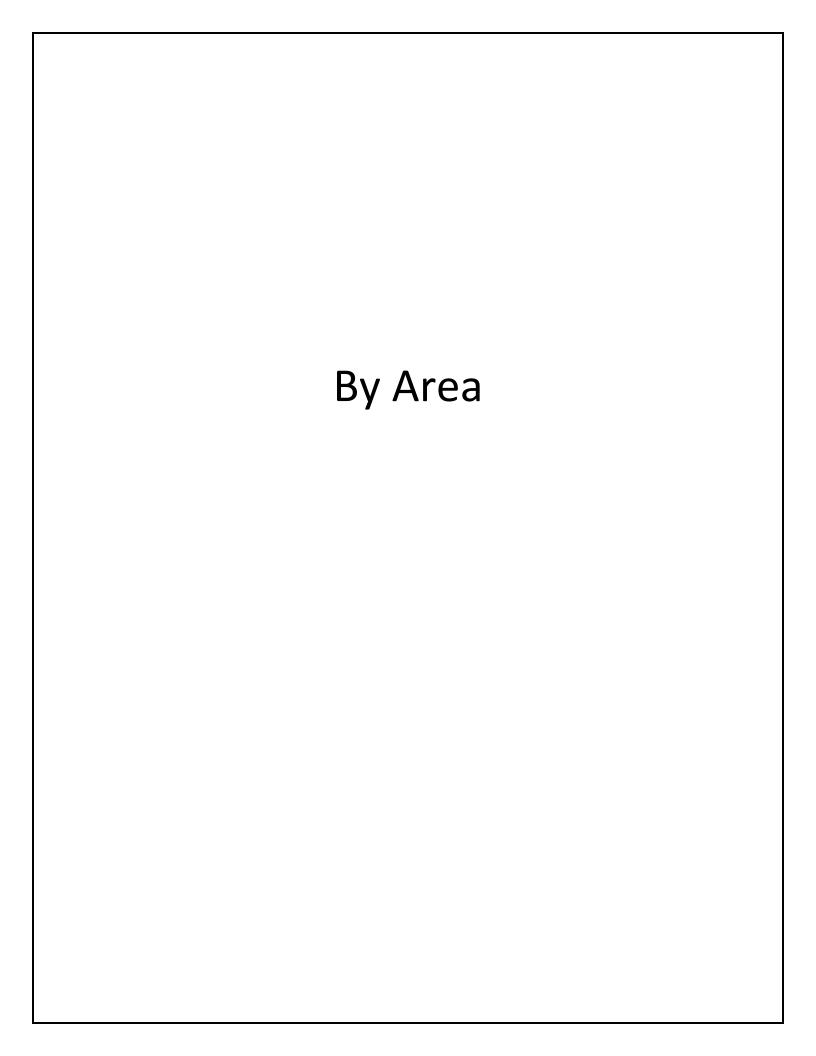
147

167

\$429,834.19 \$878,192.98

Total Number of Participants for Program Year 21
Total Number of Practices Installed for Program Year 21
Total amount Paid to Participants from Cost-Share Funds
Total Amount Paid by Participants

Practice	Number of Practices Installed	Units Installed	Cost-Share Funds Paid to Participants	Amount Paid by Participants
Conservation Cover	3	304.50 acres	\$5,412.11	\$8,052.59
Cover Crop	45	5,742.86 acres	\$120,275.54	\$289,288.97
Pasture and Hayland Planting	47	1,331.85 acres	\$114,694.89	\$172,554.28
Range Seeding	13	433.82 acres	\$26,000.00	\$36,333.69
Prescribed Burning	26	5,785.40 acres	\$74,402.38	\$200,898.95
Firebreak	8	143,739 feet	\$20,582.37	\$34,283.95
Prescribed Grazing	4	316.60 acres	\$11,258.24	\$26,250.46
Nutrient Management	14	2,350.01 acres	\$32,799.68	\$74,896.64
Residue Tillage Management/ No till	7	3,404.82 acres	\$23,527.10	\$35,633.45
			\$429,834.19	\$878,192.98



Area 1

District	PY 21 Allocation	Amount Paid to Participants
Alfalfa	\$12,000.00	\$0.00
Beaver	\$12,000.00	\$975.89
Blaine	\$12,000.00	\$1,759.53
Central North Canadian River	\$12,000.00	\$16,179.15
Cimarron	\$12,000.00	\$4,702.22
Dewey	\$12,000.00	\$16,861.58
East Canadian	\$12,000.00	\$3,259.38
Ellis	\$12,000.00	\$0.00
Garfield	\$12,000.00	\$14,260.51
Grant	\$12,000.00	\$0.00
Harper	\$12,000.00	\$2,731.05
Kingfisher	\$12,000.00	\$0.00
Major	\$12,000.00	\$22,281.00
Texas	\$12,000.00	\$5,000.00
Woods	\$12,000.00	\$6,125.74
Woodward	\$12,000.00	\$7,810.69
	\$192,000.00	\$101,946.74

Amount Returned to OCC

\$90,053.26

Allocation Period: August 19, 2019 - March 31, 2020 Program Year Complete: March 31, 2021

Total Number of Participants for Program Year 21
Total Number of Practices Installed for Program Year 21
Total amount Paid to Participants from Cost-Share Funds
Total Amount Paid by Participants

38 \$101,946.74 \$259,291.90

35

Practice	Number of Practices Installed	Units Installed	Cost-Share Funds Paid to Participants	Amount Paid by Participants
Conservation Cover	3	304.50 acres	\$5,412.11	\$8,052.59
Cover Crop	20	2,236.40 acres	\$69,789.70	\$104,463.11
Range Seeding	6	175.92 acres	\$16,746.70	\$20,692.45
Prescribed Burning	1	129 acres	\$975.89	\$6,202.50
Prescribed Grazing	2	100.60 acres	\$520.33	\$992.44
Nutrient Management	1	620.90 acres	\$4,000.00	\$81,852.07
Residue Tillage Management/ No till	5	688.26 acres	\$4,502.01	\$37,036.74
_			\$101,946.74	\$259,291.90

Area 2

District	PY 21 Allocation	Amount Paid to Participants
Arbuckle	\$12,000.00	\$0.00
Cleveland	\$12,000.00	\$0.00
Garvin	\$12,000.00	\$0.00
Kay	\$12,000.00	\$0.00
Konawa	\$12,000.00	\$0.00
Lincoln	\$12,000.00	\$0.00
Logan	\$12,000.00	\$0.00
Love	\$12,000.00	\$3,799.19
McClain	\$12,000.00	\$0.00
Murray	\$12,000.00	\$17,611.89
Noble	\$12,000.00	\$14,798.74
Oklahoma	\$12,000.00	\$0.00
Pawnee	\$12,000.00	\$0.00
Payne	\$12,000.00	\$6,273.28
Seminole	\$12,000.00	\$20,000.00
Shawnee	\$12,000.00	\$6,302.44
	\$192,000.00	\$68,785.54

Amount Returned to OCC \$12

\$123,214.46

Allocation Period: August 19, 2019 - March 31, 2020 Program Year Complete: March 31, 2021

Total Number of Participants for Program Year 21 27
Total Number of Practices Installed for Program Year 21 30
Total amount Paid to Participants from Cost-Share Funds \$68,785.54
Total Amount Paid by Participants \$118,763.24

Practice	Number of Practices Installed	Units Installed	Cost-Share Funds Paid to Participants	Amount Paid by Participants
Cover Crop	5	412.66 acres	\$18,597.93	\$24,459.96
Pasture and Hayland Planting	6	207.50 acres	\$25,720.07	\$31,181.37
Prescribed Burning	10	2,113 acres	\$18,742.19	\$39,700.14
Firebreak	2	22,240 feet	\$5,142.98	\$9,052.50
Nutrient Management	7	243.50 acres	\$582.37	\$14,369.27
			\$68,785.54	\$118,763.24

Area 3

District	PY 21 Allocation	Amount Paid to Participants
Adair	\$12,000.00	\$19,622.40
Caney Valley	\$12,000.00	\$6,142.32
Cherokee	\$12,000.00	\$0.00
Craig	\$12,000.00	\$16,344.26
Creek	\$12,000.00	\$13,701.32
Delaware	\$12,000.00	\$1,975.09
Mayes	\$12,000.00	\$18,142.81
Muskogee	\$12,000.00	\$17,965.04
Nowata	\$12,000.00	\$18,929.83
Oklmulgee	\$12,000.00	\$0.00
Osage	\$12,000.00	\$0.00
Ottawa	\$12,000.00	\$0.00
Rogers	\$12,000.00	\$4,522.85
Sequoyah	\$12,000.00	\$0.00
Tulsa	\$12,000.00	\$0.00
Wagoner	\$12,000.00	\$3,013.49
	\$192,000.00	\$120,359.41

Amount Returned to OCC \$71,640.59

Area 3

Allocation Period: August 19, 2019 - March 31, 2020 Program Year Complete: March 31, 2021

Total Number of Participants for Program Year 21

Total Number of Practices Installed for Program Year 21

Total amount Paid to Participants from Cost-Share Funds

Total Amount Paid by Participants

\$120,359.41

\$182,293.52

Practice	Number of Practices	Units Installed	Cost-Share Funds Paid	Amount Paid by
Practice	Installed	Units installed	to Participants	Participants
Cover Crop	3	603 acres	\$12,864.52	\$33,793.01
Pasture and Hayland Planting	19	584.40 acres	\$69,407.35	\$89,457.24
Prescribed Burning	13	3,288.40 acres	\$23,776.83	\$36,903.90
Firebreak	6	121,499 feet	\$5,793.59	\$6,204.22
Prescribed Grazing	1	88 acres	\$479.47	\$572.00
Nutrient Management	5	1,130.61 acres	\$8,037.65	\$15,363.15
			\$120,359.41	\$182,293.52

Area 4

District	PY 21 Allocation	Amount Paid to Participants
Commanche	\$12,000.00	\$0.00
Cotton	\$12,000.00	\$2,862.03
Custer	\$12,000.00	\$11,618.51
Deer Creek	\$12,000.00	\$10,527.18
Grady	\$12,000.00	\$864.59
Greer	\$12,000.00	\$0.00
Harmon	\$12,000.00	\$0.00
Jackson	\$12,000.00	\$0.00
Jefferson	\$12,000.00	\$0.00
Kiowa	\$12,000.00	\$0.00
North Caddo	\$12,000.00	\$0.00
North Fork of the Red River	\$12,000.00	\$38,123.53
South Caddo	\$12,000.00	\$8,000.00
Stephens	\$12,000.00	\$0.00
Tilman	\$12,000.00	\$0.00
Upper Washita	\$12,000.00	\$0.00
Washita	\$12,000.00	\$11,864.78
West Caddo	\$12,000.00	\$0.00
	\$216,000.00	\$83,860.62

Amount Returned to OCC

\$132,139.38

Allocation Period: August 19, 2019 - March 31, 2020 Program Year Complete: March 31, 2021

Total Number of Participants for Program Year 21

Total Number of Practices Installed for Program Year 21

Total amount Paid to Participants from Cost-Share Funds

Total Amount Paid by Participants

\$239,555.72

Practice	Number of Practices	Units Installed	Cost-Share Funds Paid	Amount Paid by
Practice	Installed	Units Installed	to Participants	Participants
Cover Crop	17	2,490.80 acres	\$55,149.50	\$127,409.36
Pasture and Hayland Planting	1	40.10 acres	\$2,400.00	\$4,313.08
Range Seeding	7	257.90 acres	\$16,283.29	\$21,819.03
Prescribed Burning	1	121 acres	\$915.37	\$0.00
Prescribed Grazing	1	128 acres	\$697.41	\$0.00
Nutrient Management	1	355 acres	\$1,249.25	\$24,896.25
Residue Tilage Management/ No till	2	614.01 acres	\$7,165.80	\$61,118.00
			\$83,860.62	\$239,555.72

Area 5

District	PY 21 Allocation	Amount Paid to Participants
Atoka	\$12,000.00	\$0.00
Bryan	\$12,000.00	\$0.00
Checotah	\$12,000.00	\$0.00
Coal	\$12,000.00	\$0.00
Haskell	\$12,000.00	\$10,000.00
Hughes	\$12,000.00	\$0.00
Johnston	\$12,000.00	\$0.00
Kiamichi	\$12,000.00	\$15,000.00
Latimer	\$12,000.00	\$8,000.00
LeFlore	\$12,000.00	\$2,000.00
Little River	\$12,000.00	\$0.00
Marshall	\$12,000.00	\$0.00
McIntosh	\$12,000.00	\$0.00
Okfuskee	\$12,000.00	\$5,000.00
Pittsburg	\$12,000.00	\$0.00
Pontotoc	\$12,000.00	\$0.00
Pushmataha	\$12,000.00	\$881.88
Talihina	\$12,000.00	\$14,000.00
	\$216,000.00	\$54,881.88

Amount Returned to OCC

\$161,118.12

Allocation Period: August 19, 2019 - March 31, 2020 Program Year Complete: March 31, 2021

Total Number of Participants for Program Year 21


Total Number of Practices Installed for Program Year 21

Total amount Paid to Participants from Cost-Share Funds

Total Amount Paid by Participants

\$78,288.60

			\$54,881.88	\$78,288.60
Prescribed Burning	1	134 acres	\$2,000.00	\$4,010.00
Pasture and Hayland Planting	21	499.85 acres	\$52,881.88	\$74 <i>,</i> 278.60
Practice	Number of Practices Installed	Units Installed	Cost-Share Funds Paid to Participants	Amount Paid by Participants



Allocation Period: August 19, 2019 - March 31, 2020

Program Year Ends: March 31, 2021

Conservation District: Adair County

Participant	Practice	Total of All Invoices	Amount of Claim	Participant's Amount
67-021-001 CW Hampton	Pasture and Hayland Planting	\$4,029.00	\$3,000.00	\$1,029.00
67-021-003 Dennis Mogg	Pasture and Hayland Planting	\$3,777.45	\$3,000.00	\$777.45
67-021-004 Ronald Allen Brown	Nutrient Management	\$4,100.00	\$3,000.00	\$1,100.00
67-021-005 Shaun Longshore	Nutrient Management	\$2,800.00	\$1,796.21	\$1,003.79
67-021-006 Chris Longshore	Nutrient Management	\$3,400.00	\$2,826.19	\$573.81
67-021-007 Herman Jones	Prescribed Burning	\$6,600.00	\$3,000.00	\$3,600.00
	Firebreak	\$0.00	\$0.00	\$0.00
67-021-008 Jerry Means	Prescribed Burning	\$4,860.00	\$3,000.00	\$1,860.00
	Firebreak	\$0.00	\$0.00	\$0.00
	Total	\$29,566.45	\$19,622.40	\$9,944.05

Allocation Period: August 19, 2019 - March 31, 2020

Program Year Ends: March 31, 2021

Conservation District: Beaver County

Participant	Practice		Total of All Invoices	Amount of Claim	Participant's Amount
49-021-004 Larry Joe Wilson	Prescribed Burning		\$6,202.50	\$975.89	\$5,226.61
		Total	\$6,202.50	\$975.89	\$5,226.61

Allocation Period: August 19, 2019 - March 31, 2020

Program Year Ends: March 31, 2021

Conservation District: Blaine County

Participant	Practice		Total of All Invoices	Amount of Claim	Participant's Amount
66-021-001 GSR Cattle Co LLC	Cover Crop		\$2,070.03	\$1,759.53	\$310.50
		Total	\$2,070.03	\$1,759.53	\$310.50

Allocation Period: August 19, 2019 - March 31, 2020

Program Year Ends: March 31, 2021

Conservation District: Caney Valley

Participant	Practice	Total of All Invoices	Amount of Claim	Participant's Amount
63-021-014 Donald E Hazelwood	Pasture and Hayland Planting	\$7,463.05	\$5,000.00	\$2,463.05
63-021-015 Brenda L Mackey	Prescribed Burning	\$1,520.00	\$1,142.32	\$377.68
	Total	\$8,983.05	\$6,142.32	\$2,840.73

Allocation Period: August 19, 2019 - March 31, 2020

Program Year Ends: March 31, 2021

Conservation District: Central North Canadian River

Participant	Practice	Total of All Invoices	Amount of Claim	Participant's Amount
17-021-001 Kendall Johnnson	Range Seeding	\$2,269.24	\$1,928.85	\$340.39
17-021-002 Steve Renbarger	Range Seeding	\$1,760.00	\$1,496.00	\$264.00
17-021-004 Greg Stover	Cover Crop	\$4,164.91	\$3,540.17	\$624.74
17-021-005 Doug Stover	Cover Crop	\$3,711.44	\$3,154.72	\$556.72
17-021-012 Wesley Heupel	Range Seeding	\$5,799.66	\$4,929.71	\$869.95
17-021-021 Chris B Carnott	Residue Tillage Management/No-Till	\$4,843.75	\$1,129.70	\$3,714.05
	Total	\$22,549.00	\$16,179.15	\$6,369.85

Allocation Period: August 19, 2019 - March 31, 2020

Program Year Ends: March 31, 2021

Conservation District: Cimarron County

Participant	Practice		Total of All Invoices	Amount of Claim	Participant's Amount
79-021-001 William Weston Woolman	Nutrient Management		\$81,852.07	\$4,000.00	\$77,852.07
79-021-003 Harvest Days Inc.	Range Seeding		\$826.27	\$702.33	\$123.94
		Total	\$82,678.34	\$4,702.33	\$77,976.01

Allocation Period: August 19, 2019 - March 31, 2020

Program Year Ends: March 31, 2021

Conservation District: Cotton County

Participant	Practice	Tot	Total of All	Amount	Participant's
Participant	Practice		Invoices	of Claim	Amount
78-021-001 Earl Cox	Prescribed Grazing		\$0.00	\$697.41	(\$697.41)
78-021-002 Ben Freiling	Prescribed Burning		\$0.00	\$915.37	(\$915.37)
78-021-003 Trudie Lendhardt	Nutrient Management		\$24,896.25	\$1,249.25	\$23,647.00
		Total	\$24,896.25	\$2,862.03	\$22,034.22

Allocation Period: August 19, 2019 - March 31, 2020

Program Year Ends: March 31, 2021

Conservation District: Craig County

Participant	Practice		Total of All Invoices	Amount of Claim	Participant's Amount
45-021-002 Robert Chism Horton	Pasture and Hayland Planting		\$2,345.00	\$1,777.32	\$567.68
45-021-009 Kristine Wilkins	Prescribed Burning		\$417.12	\$354.55	\$62.57
45-021-010 Mike Mackey	Prescribed Burning		\$6,800.00	\$5,000.00	\$1,800.00
45-021-011 Ransen Cole Horton	Pasture and Hayland Planting		\$4,157.32	\$3,200.76	\$956.56
45-021-012 Russell Erwin Horton	Pasture and Hayland Planting		\$3,343.90	\$2,311.66	\$1,032.24
45-021-013 K Bar J Corp	Prescribed Burning		\$1,016.98	\$854.85	\$162.13
45-021-017 Zach R Simpson	Pasture and Hayland Planting		\$3,347.20	\$2,845.12	\$502.08
		Total	\$21,427.52	\$16,344.26	\$5,083.26

Allocation Period: August 19, 2019 - March 31, 2020

Program Year Ends: March 31, 2021

Conservation District: Creek County

Participant	Practice	Total of All Invoices	Amount of Claim	Participant's Amount
11-021-001 Brian Weaver	Firebreak	\$550.00	\$467.50	\$82.50
	Nutrient Management	\$1,796.80	\$80.94	\$1,715.86
	Prescribed Burning	\$930.00	\$174.00	\$756.00
11-021-002 Terry U Butler	Pasture and Hayland Planting	\$3,504.56	\$2,978.88	\$525.68
11-021-016 Jim Manning	Firebreak	\$2,713.60	\$2,500.00	\$213.60
	Prescribed Burning	\$3,654.00	\$2,500.00	\$1,154.00
11-021-019 Jonathan Bush	Firebreak	\$2,556.99	\$2,500.00	\$56.99
	Prescribed Burning	\$3,705.80	\$2,500.00	\$1,205.80
	Tota	sl \$19,411.75	\$13,701.32	\$5,710.43

Allocation Period: August 19, 2019 - March 31, 2020

Program Year Ends: March 31, 2021

Conservation District: Custer County

Participant	Practice		Total of All	Amount	Participant's
Participant	Fractice		Invoices	Amount of Claim \$2,400.00 \$2,400.00 \$2,018.51 \$2,400.00 \$2,400.00 \$11,618.51	Amount
88-021-001 2 D Livestock LLC	Range Seeding		\$3,459.61	\$2,400.00	\$1,059.61
88-021-002 Loren Roper	Range Seeding		\$4,397.11	\$2,400.00	\$1,997.11
88-021-003 Bruce Spencer	Range Seeding		\$2,374.72	\$2,018.51	\$356.21
88-021-004 Roger Ommen	Cover Crop		\$3,042.88	\$2,400.00	\$642.88
88-021-006 Michael L Wright	Pasture and Hayland Planting		\$4,313.08	\$2,400.00	\$1,913.08
	•	Total	\$17,587.40	\$11,618.51	\$5,968.89

Allocation Period: August 19, 2019 - March 31, 2020

Program Year Ends: March 31, 2021

Conservation District: Deer Creek

Participant	Practice		Total of All	Amount	Participant's
Participant	Fractice		Invoices	Amount of Claim \$2,400.00 \$2,400.00 \$2,400.00 \$2,400.00 \$2,400.00 \$927.18 \$10,527.18	Amount
68-021-124 Kendall Terrel	Range Seeding		\$2,828.73	\$2,400.00	\$428.73
68-021-125 Brice Schou	Cover Crop		\$12,691.20	\$2,400.00	\$10,291.20
68-021-126 Gary Smith	Cover Crop		\$3,570.85	\$2,400.00	\$1,170.85
68-021-127 Shane O'Daniel	Cover Crop		\$7,791.72	\$2,400.00	\$5,391.72
68-021-128 Bob (Robert D) McLemore	Cover Crop		\$2,987.30	\$927.18	\$2,060.12
		Total	\$29,869.80	\$10,527.18	\$19,342.62

Allocation Period: August 19, 2019 - March 31, 2020

Program Year Ends: March 31, 2021

Conservation District: Delaware County

Participant	Practice		Total of All Invoices	Amount of Claim	Participant's Amount
55-021-005 Jim Hollenback	Prescribed Burning		\$1,940.00	\$1,649.00	\$291.00
	Firebreak		\$383.63	\$326.09	\$57.54
		Total	\$2,323.63	\$1,975.09	\$348.54

Allocation Period: August 19, 2019 - March 31, 2020

Program Year Ends: March 31, 2021

Conservation District: Dewey County

Participant	Practice		Total of All Invoices	Amount of Claim	Participant's Amount
53-021-002 Roger Ommen	Cover Crop		\$7,116.05	\$5,000.00	\$2,116.05
53-021-004 Kenneth W Salisbury	Cover Crop		\$8,272.32	\$5,000.00	\$3,272.32
53-021-005 Ginger Emmons	Cover Crop		\$4,101.75	\$3,486.49	\$615.26
53-021-006 Clyde Hidlebaugh	Prescribed Grazing		\$807.19	\$362.87	\$444.32
	Cover Crop		\$4,852.63	\$3,012.22	\$1,840.41
		Total	\$25,149.94	\$16,861.58	\$8,288.36

Allocation Period: August 19, 2019 - March 31, 2020

Program Year Ends: March 31, 2021

Conservation District: East Canadian County

Participant	Practice		Total of All Invoices	Amount of Claim	Participant's Amount
36-021-105 M-R Land & Cattle LLC	Range Seeding		\$3,164.48	\$2,689.81	\$474.67
	Prescribed Grazing		\$185.25	\$157.46	\$27.79
36-021-106 John ColstonAgape Berry Farm	Conservation Cover		\$713.24	\$293.66	\$419.58
36-021-107 Rita K Wiedemann	Conservation Cover		\$139.35	\$118.45	\$20.90
		Total	\$4,202.32	\$3,259.38	\$942.94

Allocation Period: August 19, 2019 - March 31, 2020

Program Year Ends: March 31, 2021

Conservation District: Garfield County

Participant	Practice	Total of All Invoices	Amount of Claim	Participant's Amount
33-021-001 Brian Grantz	Cover Crop	\$5,371.65	\$3,890.00	\$1,481.65
33-021-002 Brad Brainard	Cover Crop	\$2,587.95	\$1,180.46	\$1,407.49
33-021-003 Abbie G Ashley	Cover Crop	\$4,266.94	\$3,170.52	\$1,096.42
33-021-004 Timothy A Heinrich	Cover Crop	\$10,232.90	\$5,000.00	\$5,232.90
33-021-006 Daryl Kuhnemund	Residue Tillage Management/No-Till	\$2,891.41	\$1,019.53	\$1,871.88
	Total	\$25,350.85	\$14,260.51	\$11,090.34

Allocation Period: August 19, 2019 - March 31, 2020

Program Year Ends: March 31, 2021

Conservation District: *Grady County*

Participant	Practice		Total of All Invoices	Amount of Claim	Participant's Amount
27-021-001 Kendall R Zeiset	Cover Crop		\$1,017.17	\$864.59	\$152.58
		Total	\$1,017.17	\$864.59	\$152.58

Allocation Period: August 19, 2019 - March 31, 2020

Program Year Ends: March 31, 2021

Conservation District: Harper County

Participant	Practice		Total of All Invoices	Amount of Claim	Participant's Amount
21-021-008 Gary Waugh	Cover Crop		\$3,213.00	\$2,731.05	\$481.95
		Total	\$3,213.00	\$2,731.05	\$481.95

Allocation Period: August 19, 2019 - March 31, 2020

Program Year Ends: March 31, 2021

Conservation District: Haskell County

Participant	Practice		Total of All	Amount	Participant's
	Practice		Invoices	of Claim	Amount
81-021-001 Weston Wayne Lovell	Pasture and Hayland Planting		\$2,355.00	\$2,000.00	\$355.00
81-021-003 Brandon Wayne Wilson	Pasture and Hayland Planting		\$2,913.95	\$2,000.00	\$913.95
81-021-004 C B Coplen	Pasture and Hayland Planting		\$2,530.00	\$2,000.00	\$530.00
81-021-005 Justin S Hodges	Pasture and Hayland Planting		\$2,356.44	\$2,000.00	\$356.44
81-021-007 Stacy W Lovell	Pasture and Hayland Planting		\$2,622.25	\$2,000.00	\$622.25
	1	Total	\$12,777.64	\$10,000.00	\$2,777.64

Allocation Period: August 19, 2019 - March 31, 2020

Program Year Ends: March 31, 2021

Conservation District: *Kiamichi*

Participant	Practice		Total of All Invoices	Amount of Claim	Participant's Amount
06-021-001 Charlie SeimerSeimer Land and Cattle Co. Ltd	Pasture and Hayland Planting		\$5,936.00	\$5,000.00	\$936.00
06-021-002 Gerorge Harrington	Pasture and Hayland Planting		\$10,510.00	\$5,000.00	\$5,510.00
06-021-003 Sam Harrington	Pasture and Hayland Planting		\$5,900.00	\$5,000.00	\$900.00
		Total	\$22,346.00	\$15,000.00	\$7,346.00

Allocation Period: August 19, 2019 - March 31, 2020

Program Year Ends: March 31, 2021

Conservation District: Latimer County

Participant	Practice	Total of All	Amount	Participant's
		Invoices	of Claim	Amount
84-021-001 Jamie Stephens	Pasture and Hayland Planting	\$3,000.00	\$2,000.00	\$1,000.00
84-021-002 Charlotte Ellis	Pasture and Hayland Planting	\$3,000.00	\$2,000.00	\$1,000.00
84-021-005 Ellen Foust	Pasture and Hayland Planting	\$3,000.00	\$2,000.00	\$1,000.00
84-021-006 Michael Junier	Pasture and Hayland Planting	\$3,000.00	\$2,000.00	\$1,000.00
	Tot	\$12,000.00	\$8,000.00	\$4,000.00

Allocation Period: August 19, 2019 - March 31, 2020

Program Year Ends: March 31, 2021

Conservation District: LeFlore County

Participant	Practice		Total of All Invoices	Amount of Claim	Participant's Amount
04-021-004 Justin Stony Brown	Prescribed Burning		\$4,010.00	\$2,000.00	\$2,010.00
		Total	\$4,010.00	\$2,000.00	\$2,010.00

Allocation Period: August 19, 2019 - March 31, 2020

Program Year Ends: March 31, 2021

Conservation District: Love County

Participant	Practice		Total of All Invoices	Amount of Claim	Participant's Amount
28-021-001 Oryn Treadway Sheffield	Cover Crop		\$5,659.44	\$3,799.19	\$1,860.25
		Total	\$5,659.44	\$3,799.19	\$1,860.25

Allocation Period: August 19, 2019 - March 31, 2020

Program Year Ends: March 31, 2021

Conservation District: Major County

Participant	Practice	Total of All Invoices	Amount of Claim	Participant's Amount
47-021-001 Darren Scott Reimer	Cover Crop	\$2,819.03	\$2,152.88	\$666.15
	Residue Tillage Management/No-Till	\$4,355.11	\$555.52	\$3,799.59
47-021-002 Clint Wilcox	Conservation Cover	\$7,200.00	\$5,000.00	\$2,200.00
	Residue Tillage Management/No-Till	\$11,100.00	\$0.00	\$11,100.00
47-021-005 Ronald Lee Sproul	Range Seeding	\$6,872.80	\$5,000.00	\$1,872.80
47-021-006 Erland Marten	Cover Crop	\$6,002.21	\$4,572.60	\$1,429.61
47-021-007 Andy C Reimer	Cover Crop	\$5,890.00	\$3,202.74	\$2,687.26
	Residue Tillage Management/No-Till	\$13,846.47	\$1,797.26	\$12,049.21
	Total	\$58,085.62	\$22,281.00	\$35,804.62

Allocation Period: August 19, 2019 - March 31, 2020

Program Year Ends: March 31, 2021

Conservation District: Mayes County

Participant	Practice		Total of All	Amount	Participant's
			Invoices	of Claim	Amount
32-021-001 Drake Family Farms LLC	Cover Crop		\$22,364.37	\$5,000.00	\$17,364.37
32-021-002 Evan McCollough	Cover Crop		\$3,931.38	\$3,341.67	\$589.71
32-021-003 Cambra Fields	Pasture and Hayland Planting		\$6,157.74	\$4,801.14	\$1,356.60
32-021-004 Mad Ventures LLC	Pasture and Hayland Planting		\$6,806.18	\$5,000.00	\$1,806.18
		Total	\$39,259.67	\$18,142.81	\$21,116.86

Allocation Period: August 19, 2019 - March 31, 2020

Program Year Ends: March 31, 2021

Conservation District: Murray County

Participant	Practice		Total of All Invoices	Amount of Claim	Participant's Amount
82-021-001 Wes Harden	Prescribed Burning		\$2,670.00	\$2,269.50	\$400.50
82-021-002 Larry Keenan	Prescribed Burning		\$338.20	\$287.47	\$50.73
82-021-005 Harris Penner	Prescribed Burning		\$3,097.20	\$2,632.62	\$464.58
82-021-006 Mike Cox	Prescribed Burning		\$852.62	\$724.72	\$127.90
82-021-008 Chuck CoffeyDouble C Cattle Company LLC	Prescribed Burning		\$10,653.39	\$5,000.00	\$5,653.39
82-021-009 David Mitchell	Prescribed Burning		\$1,997.16	\$1,697.58	\$299.58
82-021-010 Bruce Reynolds	Prescribed Burning		\$6,177.66	\$5,000.00	\$1,177.66
	Prescribed Burning		\$6,177.66	\$0.00	\$6,177.66
		Total	\$31,963.89	\$17,611.89	\$14,352.00

Allocation Period: August 19, 2019 - March 31, 2020

Program Year Ends: March 31, 2021

Conservation District: Muskogee County

Participant	Practice		Total of All	Amount	Participant's
Participant	Fractice		Invoices	of Claim	Amount
18-021-001 Roger E Erickson	Pasture and Hayland Planting		\$6,555.03	\$5,000.00	\$1,555.03
18-021-002 Jerry Kerr	Pasture and Hayland Planting		\$6,617.84	\$5,000.00	\$1,617.84
18-021-004 Bill M Stricklin	Pasture and Hayland Planting		\$2,212.17	\$1,880.34	\$331.83
18-021-005 James Whatley	Pasture and Hayland Planting		\$1,794.22	\$1,084.70	\$709.52
18-021-007 Jennifer Elizabeth Kiser	Pasture and Hayland Planting		\$6,158.43	\$5,000.00	\$1,158.43
		Total	\$23,337.69	\$17,965.04	\$5,372.65

Allocation Period: August 19, 2019 - March 31, 2020

Program Year Ends: March 31, 2021

Conservation District: Noble County

Participant	Practice		Total of All	Amount	Participant's
raiticipant	Practice		Invoices	of Claim	Amount
59-021-003 Nick Hughes2H Farms	Cover Crop		\$5,002.70	\$3,229.31	\$1,773.39
59-021-005 Robert R Boyer	Cover Crop		\$5,905.80	\$5,000.00	\$905.80
59-021-006 Wade Voise	Cover Crop		\$5,905.80	\$5,000.00	\$905.80
59-021-007 Lyle Frank	Cover Crop		\$1,986.22	\$1,569.43	\$416.79
		Total	\$18,800.52	\$14,798.74	\$4,001.78

Allocation Period: August 19, 2019 - March 31, 2020

Program Year Ends: March 31, 2021

Conservation District: North Fork of Red River

Participant	Practice	Total of All Invoices	Amount of Claim	Participant's Amount
08-021-001 Jake Damron	Cover Crop	\$11,670.68	\$5,000.00	\$6,670.68
08-021-002 Tyler Carnes	Cover Crop	\$3,237.09	\$2,751.53	\$485.56
08-021-003 Buddy Carnes	Cover Crop	\$3,985.11	\$3,206.20	\$778.91
08-021-004 Jason Simon	Cover Crop	\$11,079.00	\$5,000.00	\$6,079.00
08-021-005 Carl Simon	Cover Crop	\$6,163.75	\$5,000.00	\$1,163.75
08-021-006 Jimmy Smith	Cover Crop	\$11,762.95	\$5,000.00	\$6,762.95
08-021-007 Jack Damron	Cover Crop	\$14,661.28	\$5,000.00	\$9,661.28
08-021-008 Spencer Smith	No-till/Strip Till	\$46,515.00	\$4,907.56	\$41,607.44
08-021-009 Rudy Ferrari	Residue Tillage Management/No-Till	\$14,603.00	\$2,258.24	\$12,344.76
	Total	\$123,677.86	\$38,123.53	\$85,554.33

Allocation Period: August 19, 2019 - March 31, 2020

Program Year Ends: March 31, 2021

Conservation District: Nowata County

Participant	Practice		Total of All Invoices	Amount of Claim	Participant's Amount
73-021-003 Jack P Thomas	Pasture and Hayland Planting		\$5,385.00	\$4,577.25	\$807.75
73-021-005 Rich W Auer	Pasture and Hayland Planting		\$4,375.40	\$3,594.14	\$781.26
73-021-006 Larry Burke LaRue	Pasture and Hayland Planting		\$6,303.00	\$5,000.00	\$1,303.00
73-021-007 Kyle W Johnson	Prescribed Grazing		\$572.00	\$479.47	\$92.53
	Prescribed Burning		\$1,220.00	\$922.93	\$297.07
73-021-008 Ed Casey	Pasture and Hayland Planting		\$5,124.75	\$4,356.04	\$768.71
	To	tal	\$22,980.15	\$18,929.83	\$4,050.32

Allocation Period: August 19, 2019 - March 31, 2020

Program Year Ends: March 31, 2021

Conservation District: Okfuskee County

Participant	Practice		al of All voices	Amount of Claim	Participant's Amount
26-021-011 Brandon Burnett	Pasture and Hayland Planting	\$	6,125.46	\$5,000.00	\$1,125.46
	Tota	al \$	6,125.46	\$5,000.00	\$1,125.46

Allocation Period: August 19, 2019 - March 31, 2020

Program Year Ends: March 31, 2021

Conservation District: Payne County

Participant	Practice		Total of All Invoices	Amount of Claim	Participant's Amount
51-021-006 John C Williams	Prescribed Burning		\$6,420.00	\$817.02	\$5,602.98
	Firebreak		\$6,420.00	\$4,182.98	\$2,237.02
51-021-007 Elaine Stebler	Prescribed Burning		\$1,316.25	\$313.28	\$1,002.97
	Firebreak		\$2,632.50	\$960.00	\$1,672.50
		Total	\$16,788.75	\$6,273.28	\$10,515.47

Allocation Period: August 19, 2019 - March 31, 2020

Program Year Ends: March 31, 2021

Conservation District: Pushmataha

Participant	Practice	Total of All Invoices	Amount of Claim	Participant's Amount
44-021-002 Ray Kindred	Pasture and Hayland Planting	\$1,037.50	\$881.88	\$155.62
	Total	\$1,037.50	\$881.88	\$155.62

Allocation Period: August 19, 2019 - March 31, 2020

Program Year Ends: March 31, 2021

Conservation District: Rogers County

Participant	Practice		Total of All Invoices	Amount of Claim	Participant's Amount
54-021-001 Joe Parker	Cover Crop		\$7,497.26	\$4,522.85	\$2,974.41
		Total	\$7,497.26	\$4,522.85	\$2,974.41

Allocation Period: August 19, 2019 - March 31, 2020

Program Year Ends: March 31, 2021

Conservation District: Seminole County

Participant	Practice		Total of All Invoices	Amount of Claim	Participant's Amount
29-021-001 Brian Carter	Pasture and Hayland Planting		\$6,520.00	\$5,000.00	\$1,520.00
	Nutrient Management		\$1,542.00	\$0.00	\$1,542.00
29-021-002 Dane Allensworth	Nutrient Management		\$1,632.60	\$0.00	\$1,632.60
	Pasture and Hayland Planting		\$6,033.88	\$5,000.00	\$1,033.88
29-021-003 Bill Allensworth	Nutrient Management		\$1,630.00	\$0.00	\$1,630.00
	Pasture and Hayland Planting		\$5,963.00	\$5,000.00	\$963.00
29-021-004 Jimmy Williams	Pasture and Hayland Planting		\$5,935.00	\$5,000.00	\$935.00
	Nutrient Management		\$1,365.20	\$0.00	\$1,365.20
	To	otal	\$30,621.68	\$20,000.00	\$10,621.68

Allocation Period: August 19, 2019 - March 31, 2020

Program Year Ends: March 31, 2021

Conservation District: Shawnee

Participant	Practice		Total of All	Amount	Participant's
raiticipant	Fractice		Invoices	of Claim	Amount
34-021-005 Ellis Rooks	Nutrient Management		\$777.86	\$206.92	\$570.94
	Pasture and Hayland Planting		\$1,403.49	\$1,192.97	\$210.52
34-021-006 Carol Gwaltney	Pasture and Hayland Planting		\$5,326.00	\$4,527.10	\$798.90
	Nutrient Management		\$777.86	\$1,192.97 \$4,527.10 \$248.77	\$529.09
34-021-008 Doug Johnson	Nutrient Management		\$6,643.75	\$126.68	\$6,517.07
	То	tal	\$14,928.96	\$6,302.44	\$8,626.52

Allocation Period: August 19, 2019 - March 31, 2020

Program Year Ends: March 31, 2021

Conservation District: South Caddo

Participant	Practice	Total of All		Amount	Participant's
raiticipalit	Fractice		Invoices	Amount of Claim \$4,000.00 \$4,000.00 \$8,000.00	Amount
57-021-002 Bill Lafferty	Cover Crop		\$11,560.50	\$4,000.00	\$7,560.50
57-021-005 Mark Slemp	Cover Crop		\$8,136.75	\$4,000.00	\$4,136.75
		Total	\$19,697.25	\$8,000.00	\$11,697.25

Allocation Period: August 19, 2019 - March 31, 2020

Program Year Ends: March 31, 2021

Conservation District: Talihina

Participant	Practice		Total of All Invoices	Amount of Claim	Participant's Amount
74-021-001 Tyson J Martin	Pasture and Hayland Planting		\$3,000.00	\$2,000.00	\$1,000.00
74-021-002 James Harrison Jr	Pasture and Hayland Planting		\$2,470.00	\$2,000.00	\$470.00
74-021-003 Donna Marsh	Pasture and Hayland Planting		\$3,000.00	\$2,000.00	\$1,000.00
74-021-004 Carol Dian Howard	Pasture and Hayland Planting		\$3,000.00	\$2,000.00	\$1,000.00
74-021-005 James W Harrison	Pasture and Hayland Planting		\$3,000.00	\$2,000.00	\$1,000.00
74-021-006 Jason Kennedy	Pasture and Hayland Planting		\$3,000.00	\$2,000.00	\$1,000.00
74-021-007 Ronnie Rose	Pasture and Hayland Planting		\$2,522.00	\$2,000.00	\$522.00
	•	Total	\$19,992.00	\$14,000.00	\$5,992.00

Allocation Period: August 19, 2019 - March 31, 2020

Program Year Ends: March 31, 2021

Conservation District: Texas County

Participant	Practice		Total of All Invoices	Amount of Claim	Participant's Amount
46-021-001 Michael (Mike) J Lambley	Cover Crop		\$6,415.60	\$5,000.00	\$1,415.60
		Total	\$6,415.60	\$5,000.00	\$1,415.60

Allocation Period: August 19, 2019 - March 31, 2020

Program Year Ends: March 31, 2021

Conservation District: Wagoner County

Participant	Practice		Total of All Invoices	Amount of Claim	Participant's Amount
22-021-003 Ed JeffersEdgar & Laura Jeffers Family Trust	Nutrient Management		\$3,266.35	\$334.31	\$2,932.04
22-021-004 William 'Jeff' Lancaster	Prescribed Burning		\$1,720.00	\$1,187.71	\$532.29
	Prescribed Burning		\$2,520.00	\$1,491.47	\$1,028.53
		Total	\$7,506.35	\$3,013.49	\$4,492.86

Allocation Period: August 19, 2019 - March 31, 2020

Program Year Ends: March 31, 2021

Conservation District: Washita County

Participant	Practice	Total of All		Amount	Participant's
raiticipant	Practice		Invoices	Amount of Claim \$2,400.00 \$2,400.00 \$2,400.00 \$2,264.78 \$2,400.00 \$11,864.78	Amount
86-021-001 Jim Bentley	Range Seeding		\$3,016.26	\$2,400.00	\$616.26
86-021-002 Landry Howell	Cover Crop		\$10,761.03	\$2,400.00	\$8,361.03
86-021-003 Daniel Ferrari	Cover Crop		\$3,290.10	\$2,400.00	\$890.10
86-021-004 Heath K Roberts	Range Seeding		\$2,664.45	\$2,264.78	\$399.67
86-021-005 Lincoln Reese Parker	Range Seeding		\$3,078.15	\$2,400.00	\$678.15
		Total	\$22,809.99	\$11,864.78	\$10,945.21

Allocation Period: August 19, 2019 - March 31, 2020

Program Year Ends: March 31, 2021

Conservation District: Woods County

Participant	Practice		Total of All	Amount	Participant's
Participant	Fractice		Invoices	Amount of Claim \$4,000.00 \$2,125.74 \$6,125.74	Amount
70-021-002 Jeff Lancaster	Cover Crop		\$9,479.83	\$4,000.00	\$5,479.83
70-021-003 Lewis Nighswonger	Cover Crop		\$3,352.50	\$2,125.74	\$1,226.76
		Total	\$12,832.33	\$6,125.74	\$6,706.59

Allocation Period: August 19, 2019 - March 31, 2020

Program Year Ends: March 31, 2021

Conservation District: Woodward County

Participant	Practice		Total of All Invoices	Amount of Claim	Participant's Amount
58-021-001 Wesley Crain	Cover Crop		\$6,940.48	\$4,748.99	\$2,191.49
58-021-002 Brad Shryock	Cover Crop		\$3,602.00	\$3,061.70	\$540.30
		Total	\$10,542.48	\$7,810.69	\$2,731.79