MINUTES

CALL TO ORDER

The Oklahoma Conservation Commission met Monday, June 2, 2014, at the Agriculture Building Board Room located at 2800 N. Lincoln in Oklahoma City, Oklahoma. The meeting was called to order at 9:30 a.m. by Chairman Jim Grego. He stated this was a regularly scheduled meeting in accordance with the Open Meeting Law, Title 25, Sections 301 and following as amended. The agenda for this meeting was posted on Thursday, May 29, 2014, at the front entrance of the building.

ROLL CALL

Kim Tweed, Executive Secretary, took roll call and the following members were in attendance:

Jim Grego, Chair Karl Jett, Vice Chair Mike Rooker, Secretary Scotty Herriman, Area 3 Member Dean Graumann, Area 4 Member

Others in attendance were:

Mike Thralls, Executive Director

Robert Toole, Assistant Director

Lisa Knauf Owen, Operations Chief

Steve Coffman, Financial Management Director

Shanon Phillips, Water Quality Program Director

Mike Sharp, Office of Geographic Information and Technical Services Director, and Abandoned Mine Land Program Interim Director

Janet Stewart, General Counsel

Robert Hathorne, Public Information Officer

Karla Spinner, Awards and Recognition Committee Chair

Ed Crall, Water Quality Program Director of Finance and Implementation

Gina Levesque, Conservation Reserve Enhancement Program Coordinator

Gary O'Neill, Natural Resources Conservation Service State Conservationist

Emily Summars, Journal Record

Kim Tweed, Executive Secretary

PLEDGE OF ALLEGIANCE

Mr. Jett led the group in the Pledge of Allegiance.

MINUTES OF PREVIOUS MEETING

A motion was made by Mr. Herriman and seconded by Mr. Rooker to approve the minutes of the May 5, 2014 Commission meeting as written. Those voting aye were: Jett, Rooker, Herriman, Graumann and Grego. Nay votes: none. Motion carried.

CLAIMS/FINANCIAL STATEMENT

Steve Coffman, Financial Management Director, presented the claims and financial statement as listed in Exhibit #1. A motion was made by Mr. Graumann and seconded by Mr. Jett to approve the claims and financial statement. Those voting aye were: Jett, Rooker, Herriman, Graumann and Grego. Nay votes: none. Motion carried.

EMPLOYEE RECOGNITIONS

The following employees were recognized as indicated: Ed Crall, Water Quality Program Director of Finance and Implementation, for being named Employee of the Quarter; Gina Crowder Levesque, Conservation Reserve Enhancement Program Coordinator, for being named Employee of the Year; and Kim Tweed, Executive Secretary, for 35 years of service.

PRESENTATION OF AGREEMENTS

Robert Toole, Assistant Director, presented agreements for approval as listed in Exhibit #2. He recommended ratification of the agreement listed as (a) as it was previously approved by the Chair. A motion was made by Mr. Jett and seconded by Mr. Rooker to ratify approval as listed. Those voting aye were: Jett, Rooker, Herriman, Graumann and Grego. Nay votes: none. Motion carried.

Mr. Toole recommended approval of new agreements listed as (b) through (d). A motion was made by Mr. Rooker and seconded by Mr. Graumann to approve the new agreements as listed. Those voting aye were: Jett, Rooker, Herriman, Graumann and Grego. Nay votes: none. Motion carried.

Mr. Toole recommended approval of amended agreements listed as (e) and (f). A motion was made by Mr. Herriman and seconded by Mr. Jett to approve the amended agreements as listed. Those voting aye were: Jett, Rooker, Herriman, Graumann and Grego. Nay votes: none. Motion carried.

RECOMMENDATIONS FOR APPOINTMENT

Kim Tweed, Executive Secretary, presented the recommendations for appointment of conservation district directors as listed in Exhibit #4. A motion was made by Mr. Rooker and seconded by Mr. Herriman to approve district director appointments as listed. Those voting aye were: Jett, Rooker, Herriman, Graumann and Grego. Nay votes: none. Motion carried.

DISTRICT DIRECTOR ELECTED POSITION #1

Ms. Tweed presented District Director Elected Position 1 filings as listed in Exhibit #5 and recommended that the Commission certify the individuals listed as elected since they were the only qualified candidates filing a Notification and Declaration of Candidacy. In districts where no one filed, vacancies will be filled by appointment. A motion was made by Mr. Rooker and seconded by Mr. Jett to certify the individuals as listed. Those voting aye were: Jett, Rooker, Herriman, Graumann and Grego. Nay votes: none. Motion carried.

FY2015-2019 CONSERVATION DISTRICT LONG RANGE PLANS

Lisa Knauf Owen, Operations Chief, presented FY2015-2019 Conservation District Long Range Plans for approval as listed in Exhibit #6. A motion was made by Mr. Graumann and

seconded by Mr. Jett to approve the plans as listed. Those voting aye were: Jett, Rooker, Herriman, Graumann and Grego. Nay votes: none. Motion carried.

DISCUSSION OF THE COMMISSION'S FY2015 APPROPRIATION AND BUDGET

Mr. Thralls provided a summary of Senate Bill 2127 (see Attachment A), the 2015 general appropriations bill and stated that it is awaiting the Governor's signature. If the bill is signed, the Commission will receive a reduction in the amount of 0.8% from the FY2014 appropriation however, it does include the bond payment so the reduction in operating funds would actually be around one percent. The Commission did receive a supplemental appropriation in the amount of three million dollars for watershed rehabilitation. The drought fund also received a supplemental appropriation in the amount of \$1.5 million. The bill provides pay increases for public safety and education employees, however, most state employees received no increase.

REPORT ON LEGISLATION

Mr. Thralls stated that the Oklahoma Association of Conservation District Employees met with the Oklahoma Public Employees Association during the legislative session to discuss including them in salary increase legislation. It was decided not to include language in the salary increase bill for district employees and instead allow the Office of Management and Enterprise Services working with the Commission to analyze the job positions with the goal to raise salaries to ninety percent of comparable private sector positions.

Mr. Thralls stated that the Governor and her Cabinet went through a strategic planning process to set state funding priorities. As a result, there will be new procedures on how agencies submit their budget work programs and requests for new funding.

PUBLIC COMMENTS

None.

NEW BUSINESS

None.

CONSERVATION PARTNERSHIP REPORTS

Oklahoma Department of Agriculture, Food and Forestry: No representative present.

USDA-Natural Resources Conservation Service: Gary O'Neill, State Conservationist, provided a written report (attached to the minutes). He stated that an announcement has been made on a new Farm Bill program, the Regional Conservation Partnership Program (RCPP). Groups and partners can develop proposals to bring their funding to the table and pre-proposals are due July14. Proposals may include critical conservation areas and in Oklahoma that would include the western seventy-five percent of the state. Mr. O'Neill stated that a press release has been sent out about the program and that two webinars are scheduled to learn more about the program followed by a meeting in Stillwater. Full proposals are due in September with the goal of selecting and funding proposals by the end of the calendar year.

Mr. O'Neill stated that 1200 Conservation Stewardship Program applications were ranked in thirty days. He then reported that Oklahoma has received \$20 million additional funds for the

Environmental Quality Incentive Program financial assistance along with an extra \$1 million for drought assistance.

Mr. O'Neill stated that he has not received word about additional watershed project funding contained in the Farm Bill but that Oklahoma submitted a list of projects. He stated that nationwide a total of \$880 million in projects were submitted for the \$250 million available.

Mr. O'Neill reported that the following positions have been filled: District Conservationist (DC) in McAlester - Charles Rogers; DC in El Reno- Chris Best and DC in Stillwater with Matt Elliott. Joe Freeland, Watershed Office Project Engineer, has accepted a position with the NRCS National Design Center in Fort Worth and Gary Utley, Water Resources Hydraulic Engineer, has accepted a geologist position at Fort Worth. Mr. O'Neill stated that they have 11 students in the internship program with 6 returning from last year.

Mr. O'Neill stated that farm bill informatinal meetings have been scheduled as follows: Clinton-August 5, Enid-August 7, Goodwell-August 11, Altus-August 12, Ada-August 14, Shawnee-August 19.

Mr. O'Neill reported the formation of a state soil health committee with key partners and the first meeting of this committee is Thursday in Oklahoma City.

Oklahoma Association of Conservation Districts: No representative present.

OKLAHOMA CONSERVATION COMMISSION MEMBERS

All members reported on rain or the lack thereof. Mr. Jett reported on attending a prairie chicken meeting to discuss its threatened listing and the wildlife credits for producers.

Mr. Graumann stated that his district is working with the Greer County Courthouse on replacing some trees at the district office. He also stated that his district is looking into selling drip irrigation supplies to homeowners in the county.

Mr. Grego reported on attending a joint meeting of the McIntosh County and Checotah Conservation District boards to discuss consolidation.

OKLAHOMA CONSERVATION COMMISSION STAFF

Executive Director: Mr. Thralls reported on attending a meeting with the National Watershed Coalition and the National Association of State Conservation Agencies in Washington, D.C. to discuss the watershed program. The group met with the NRCS Associate Chief to discuss the need to make allocations of the \$250 million available through the Farm Bill. Mr. Thralls stated that the Farm Service Agency along with the NRCS were given the order not to discuss the Farm Bill program and speculation is that Secretary Vilsack is interested in being a Vice Presidential nominee for Hillary Clinton, and therefore wants to keep his name in the public. They also met with congressional members from Texas and Oklahoma. Mr. Thralls stated that Rick Jeans and Trey Lam met with Congressman Lankford in March about the farm bill. The Congressman voted for the first two farm bills but when it came out of conference committee he voted no as he believed the savings in the nutrition program were not real.

Mr. Thralls reported that Mike Kastl, AML Program Director, retired effective June 1 after almost 40 years with the agency. Mike Sharp will serve as Interim Director.

Operations Chief: Ms. Owen stated there is a written report in the packet. She has been meeting with the Woods County and East Woods County Conservation Districts to discuss consolidation. Ms. Owen is assisting the Beaver County office as they have a secretarial vacancy. Ms. Owen stated that the Coal County agreement approved today is the first pilot program using district staff to provide training for new district employees.

Ms. Owen stated that the Governor signed a bill to change the retirement for new state employees from a defined plan to a 401(k) plan.

Discussion followed regarding changing the number of district board members in districts that consolidate.

Water Quality Program: Shanon Phillips, Director, stated there is a written report in the packet. She stated that the Environmental Protection Agency sent notice of the availability of special funding and could accept applications up to \$300,000. As a result, an existing grant was modified to apply for funds for streambank stabilization in the CREP area.

Ms. Phillips reported on meeting with the Oklahoma Rural Water Association regarding water supply and she will be meeting with them again on Wednesday. The drought has heightened the need for conversation and collaboration.

Ms. Phillips stated that the Blue Thumb program is really busy this time of year and that the monitoring program is in full swing in southwest Oklahoma.

Abandoned Mine Land Reclamation Program: Mike Sharp, Interim Director, stated there is a written report in the packet. He stated that he has known Mr. Kastl for over 50 years and appreciates the passion he had for the program. Mr. Sharp stated that the design for the Reeves project has been received. The Thompson project should be going to contract this week. Dr. Sharp stated that the program will receive five designs from NRCS in September with three in Rogers County and two in Muskogee County.

Office of Geographic Information and Technical Services: Mike Sharp, Director, stated there is a written report in the packet. He reported that Shellie Willoughby, GIS Specialist, is recovering from surgery and should be back later this month. Dr. Sharp gave an update on the OKMaps project. He then stated that staff assisted public safety agencies during the Guthrie fires last month.

Assistant Director: Mr. Toole stated there is a Conservation Programs Division written report in the packet. He provided a copy of a portion of the Commission's FY2015-2019 Strategic Plan that has been revised (See Attachment B). Additional revisions will be discussed at a meeting on July 17. Mr. Toole welcomes comments from the members.

Mr. Toole stated that conservation education activities are busy. He reported that the final inspection on Fort Cobb Lateral 10 will be held this week and the one remaining rehabilitation

project will be completed in August.

NEXT MEETING

The next regular meeting of the Oklahoma Conservation Commission will be held on Monday, July 7, 2014, in the Agriculture Building Board Room, 2800 N. Lincoln Boulevard, Oklahoma City, Oklahoma beginning at 9:30 a.m.

APPROVAL OF OFFICERS FOR FY2015

A motion was made by Mr. Herriman and seconded by Mr. Rooker to rotate officers for FY2015 as listed below: Karl Jett, Chair; Mike Rooker, Vice Chair; and Scotty Herriman as Secretary. Those voting aye were: Jett, Rooker, Herriman, Graumann and Grego. Nay votes: none. Motion carried.

ADJOURNMENT

There being no further business a motion was made by Mr. Jett and seconded by Mr. Rooker to adjourn. Those voting aye were: Jett, Rooker, Herriman, Graumann and Grego. Nay votes: none. Motion carried. The meeting adjourned at 11:10 a.m.

Approved by the Oklahoma Conservation Commission on July 7, 2014.

CHAIR CHAIR

2015 General Appropriation Bill (SB 2127) Summary

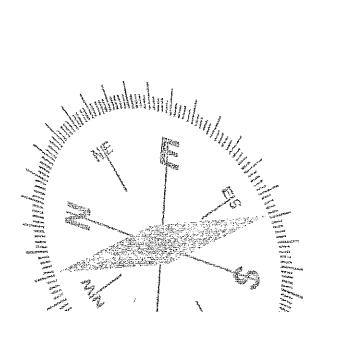
	FY'14 Appropriation	FY'15 Appropriation	FY-14 to FY'15	Pct. Chg.
State Department of Education	2,407,604,082	2,486,854,082	79,250,000	3.3%
State Regents for Higher Education	988,549,006	988,549,006	0	0.0%
Department of Career & Technology Education	138,142,618	138,892,618	750,000	0.5%
Oklahoma Educational Television Authority	3,822,328	3,612,100	-210,228	-5.5%
State Arts Council	4,010,087	3,789,532	-220,555	-5.5%
Commissioners of the Land Office	15,062,250	8,538,600	-6,523,650	-43.3%
Department of Libraries	5,898,633	5,574,208	-324,425	-5.5%
Physician Manpower Training Commission	4,379,254	4,138,395	-240,859	-5.5%
Oklahoma School of Science and Math	6,332,274	6,332,274	0	0.0%
Oklahoma Center for Adv. Of Science & Technology	17,811,449	16,831,819	-979,630	-5.5%
Office of Educational Quality & Accountability	661,271	1,931,271	1,270,000	192.1%
Commission on Teacher Preparation	1,526,179	0	-1,526,179	-100.0%
TOTAL SUBCOMMITTEE ON EDUCATION	3,593,799,431	3,665,043,906	71,244,475	2.0%
State Auditor and Inspector	4,706,986	4,448,102	-258,884	-5.5%
Office of the State Bond Advisor	143,112	135,240	-7,871	- 5.5%
State Election Board	7,805,808	7,805,808	0	0.0%
State Election Board Supplemental for Attorney Fees	303,333	0	-303,333	
Office of Civil Emergency Management	651,179	615,364	-35,815	- 5.5%
State Ethics Commission	738,129	738,129	0	0.0%
State Ethics Commission Supplemental for Software	718,620	0	-718,620	
Office of Management and Enterprise Services	45,132,347	42,802,244	-2,330,103	-5.2%
Governor	2,172,900	2,107,713	-65,187	-3.0%
House of Representatives	16,574,682	15,663,074	-911,608	-5.5%
House of Representatives Supplemental	1,000,000	0	-1,000,000	-100.0%
Legislative Service Bureau	9,892,835	4,892,835	-5,000,000	-50.5%
Lt. Governor	506,591	478 , 729	-27,863	-5.5%
Merit Protection Commission	490,967	463,964	-27,003	-5.5%
Oklahoma Military Department	11,747,997	11,868,249	120,252	1.0%
Senate	13,171,789	12,447,341	-724,448	-5.5%
Space Industry Development Authority	394,589	372,887	-21,702	-5.5%
Oklahoma Tax Commission	46,915,944	44,335,567	-2,580,377	-5.5%
Department of Transportation	208,707,119	197,228,227	-11,478,892	-5.5%
Oklahoma State Treasurer	3,553,873	3,358,410	-195,463	-5.5%
TOTAL SUBCOMITTEE ON GEN. GOV'T & TRANSPORATION	375,328,799	349,761,882	-25,566,917	-6.8%

	FY'14 Appropriation	FY'15 Appropriation	FY-14 to FY'15	Pct. Chg.
Commission on Children and Youth	2,027,167	2,129,673	102,506	5.1%
Office of Disability Concerns	317,607	300,139	-17,468	-5.5%
Department of Health	62,983,682	60,706,499	-2,277,183	-3.6%
Oklahoma Health Care Authority	953,701,274	906,388,793	-47,312,481	-5.0%
Ok. Health Care Authority Supplemental to Mitigate Provider Cuts	47,685,064	0	-47,685,064	-100.0%
Department of Human Services	630,958,664	675,594,994	44,636,330	7.1%
J.D. McCarty Center	4,140,338	4,417,593	277,255	6.7%
Office of Juvenile Affairs	98,187,205	96,616,843	-1,570,362	-1.6%
OSU Medical Authority	13,000,000	12,285,000	-715,000	-5.5%
Department of Mental Health & Substance Abuse	336,821,458	339,073,891	2,252,433	0.7%
Department of Rehabilitative Services	30,949,232	30,582,097	-367,135	-1.2%
University Hospitals Authority	44,530,391	42,120,379	-2,410,012	-5.4%
Department of Veteran Affairs	35,698,752	36,138,743	439,991	1.2%
TOTAL SUBCOMMITTEE ON HEALTH & HUMAN SERVICES	2,261,000,834	2,206,354,645	-54,646,189	-2.4%
B. A. C. C. L. II	25.040.247	25 000 720	40.500	0.00/
Department of Agriculture	25,910,247	25,869,739	-40,508	-0.2%
Department of Ag. Supplemental for Extension Offices and FAPC	2,300,000	0	-2,300,000	-100.0%
Department of Commerce	32,573,212	28,268,951	-4,304,261	-13.2%
Conservation Commission	10,461,684	10,379,221	-82,463	-0.8%
Conservation Commission Supplemental for Dam Rehabilitation	3,000,000	0	-3,000,000	-100.0%
Department of Consumer Credit	31,730	0	-31,730	-100.0%
Oklahoma Corporation Commission	11,324,427	10,788,480	-535,947	-4.7%
Department of Environmental Quality	9,057,973	7,142,284	-1,915,689	-21.1%
Historical Society	12,502,546	12,020,252	-482,294	-3.9%
Horse Racing Commission	2,072,167	1,976,189	-95,978	-4.6%
Insurance Commissioner	1,871,937	1,768,980	-102,957	-5.5%
J.M. Davis Memorial Commission	306,009	289,179	-16,830	-5.5%
Department of Labor	3,311,160	3,129,046	-182,114	-5.5%
Department of Mines	879,139	879,139	0	0.0%
Oklahoma Scenic Rivers Commission	271,315	271,315	0	0.0%
Oklahoma Scenic Rivers Commission Supplemental for Testing	94,000	0	-94,000	-100.0%
Department of Tourism and Recreation	21,803,003	20,679,376	-1,123,627	-5.2%
Oklahoma Water Resources Board	9,999,671	6,614,689	-3,384,982	-33.9%
Ok. Water Resources Board Supplemental for Drought Relief	1,500,000		-1,500,000	-100.0%
Will Rogers Memorial Commission	740,486	699,759	40,727	-5.5%
TOTAL SUBCOMMITTEE ON NAT RESOURCES & REG SERVICES	150,010,706	130,776,599	-19,234,107	-12.8%

	FY'14 Appropriation	FY'15 Appropriation	FY-14 to FY'15	Pct. Chg.
Alcoholic Beverage Laws Enforcement Commission	3,140,334	3,054,947	-85,387	-2.7%
Attorney General	15,228,141	14,597,734	-630,408	-4.1%
Department of Corrections	463,731,068	471,451,551	7,720,483	1.7%
Department of Corrections Supplemental for Operations	13,000,000	0	-13,000,000	<i>-</i> 100.0%
Court of Criminal Appeals	3,634,631	3,634,631	0	0.0%
District Attorneys and District Attorneys Council	39,687 <i>,</i> 258	39,687,258	0	0.0%
District Courts	59,600,000	55,606,800	-3,993,200	-6.7%
Office of the State Fire Marshall	1,796,764	1,748,367	-48,397	-2.7%
Oklahoma Indigent Defense System	15,699,353	16,099,353	400,000	2.5%
Oklahoma State Bureau of Investigation	14,283,05 9	14,370,884	87,825	0.6%
Council on Law Enforcement Education and Training	3,757 <i>,</i> 560	3,554,474	-203,086	-5.4%
Office of the Chief Medical Examiner	8,698,281	10,219,876	1,521,595	17.5%
Oklahoma Bureau of Narcotics and Dangerous Drugs	3,616,418	3,766,869	150,451	4.2%
Pardon and Parole Board	2,292,454	2,469,692	177,238	7.7%
Department of Public Safety	90,416,790	95,826,223	5,409,433	6.0%
Supreme Court	17,300,000	17,300,000	0	0.0%
Workers Compensation Commission	1,500,000	2,750,000	1,250,000	83.3%
Workers' Compensation Court of Existing Claims	4,247,166	2,750,000	-1,497,166	-35.3%
TOTAL PUBLIC SAFETY & JUDICIARY	761,629,277	758,888,658	-2,740,620	-0.4%
Long Range Capital Planning Commission	45,000,000	0	-45,000,000	-100.0%
Ad Valorem Reimbursement Fund	25,523,000	0	-25,523,000	-100.0%
Rural Economic Action Plan	11,532,469	10,898,183	-634,286	-5.5%
	22,002,100			
Total Appropriation	7,223,824,517	7,121,723,873	-102,100,644	-1.4%

C Strategic Plan

FY 2015 - 2019



ATTACHMENT B 06/02/14

Values and Behaviors Rules of Conduct

Personal accountability and responsibility are two core values that are seen as critical for the employees as well as the governing body of the Oklahoma Conservation Commission. Those characteristics serve as the basis for the strength of our Agency. These values, coupled with integrity, give rise to the type of behavior we desire in our business environment. The values and behaviors that are important to an organization must start on a personal, individual level for each member of the organization. When the conduct of our employees in their daily operations adheres to these values we project the image we all desire ...that of an efficient professional organization which values its human resources, demands excellence and can stand on its reputation, track record and work product at every level.

Commissioners and agency employees are expected to function with loyalty to the agency's mission as well as reflect the leadership necessary for its success. Agency staff will support the Commission and leadership by providing honest, accurate and timely information based on reliable data and the best professional judgment delivered with respect and courtesy. Together we will strive to maintain positive, productive, professional relationships even at times when we disagree.

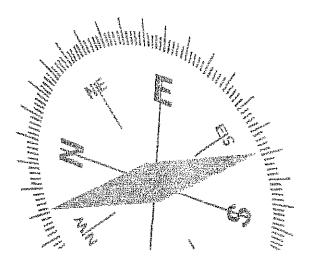
Agency leadership and staff will treat coworkers, clients, and partners with courtesy and respect. We will make timeliness, communication, and quality of work products a priority. We acknowledge a statewide workforce that has varying levels of intensity in daily supervision. We acknowledge a continuing increase in program responsibilities without an adequate increase in human and financial resources. Based on the core values and behaviors mentioned above we will focus our efforts and look within our resources for creative strategies to manage human and financial resources to reach our objectives. In the face of adversity we will remember these core values and rules of conduct which will enable us to weather the storm and remain true to our mission.

Effective incorporation of these core values will create an agency image counter to the negative image sometimes attributed to state government and the bureaucracy. Projecting a positive image that honors responsibility, accountability, honesty and effective communication will enhance the Commission's ability to accomplish its mission.

ATTACHMENT B 06/02/14

Vision

Responsible care for Oklahoma's renewable natural resources.

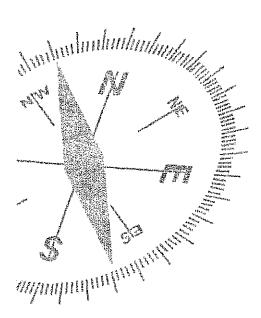


Mission

To conserve, protect and restore Oklahoma's renewable natural resources working in collaboration with Conservation Districts and Partners on behalf of all Oklahomans.

Goal #1 Revised

Support and encourage the conservation and responsible management of Oklahoma's renewable natural resources to improve the quality of life for current and future generations.



Goal 1: Support and encourage the conservation and responsible management of Oklahoma's renewable natural resources to improve the quality of life for current and future generations.

KPM 1: Soil Health (CPD)

KPM 2: Water Quality (WQ)

KPM 3: Wetlands (WQ)

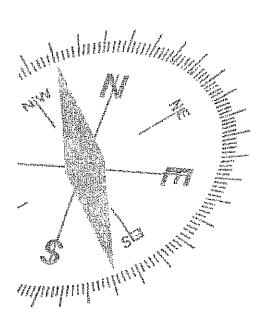
KPM 4: Water Quantity (CPD)

KPM 5: Scarred Lands (AML/IT)

KPM 6: Conservation Education (CPD/WQ)

Goal #2 Revised

► Increase the efficiency and effectiveness of Oklahoma's grassroots conservation district delivery system through leadership, professional and organizational development.

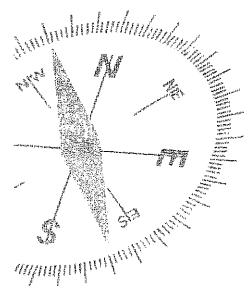



Goal 2: <u>Increase the efficiency and effectiveness of Oklahoma's</u> grassroots conservation district delivery system through leadership, professional and organizational development.

KPM 1: Leadership Development (MT & RWT)

KPM 2: Professional Development (LKO & SH & DD)

KPM 3: Organizational Development (LKO & SH & TS)





VISION: Productive Lands Healthy Environment -- MISSION: Helping People Help the Land

INSIDE THIS ISSUE:

Engineering Review							
Outreach Review							
Water Resources	3						
Zone 1 Review	5						
Zone 2 Review	6						
Zone 3 Review	9						
Zone 4 Review	11						

Picture It! Conservation!

This month USDA highlighted the value of conservation with a different focus each week.

Sometimes the benefits of conservation can be abstract. For example, think a minute about the dollar value of a single tree. Can you come up with a number? Did you consider that the tree creates oxygen, captures carbon and provides wildlife habitat? Or that the tree serves as a windbreak, shades and cools the surrounding area, and improves water quality? Don't forget, these benefits extend for many decades over the lifetime of a healthy tree.

It's easy to focus on measurable data and overlook abstract values. Perhaps the best way to highlight the benefits of conservation is through pictures. Below is a series of before/after photos of the good conservation can accomplish.

Soil health and water quality are often related.






After

By planting buffers and installing a stream crossing, this Maryland farmer reduced erosion and improved the stream's water quality.

Sometimes small changes make a big difference.

Before





Conservation improves the health of rural landscapes. For example, take this badly eroded pasture in Michigan. Critical area seeding and conservation-minded grazing practices let this pasture recover.


After

Photos provided by Spencer Miller, PAS, Oregon

Engineering Review

Dam Safety is the Focus of OETA Report


The NRCS Dam Safety booth at Conservation Day at the Capitol captured the eye of OETA Reporter/Producer Bob Sands who in turn developed an entire segment on Aging Infrastructure for the Oklahoma News Report (ONR). Chris Stoner, NRCS State Conservation Engineer, and Robert Toole, Assistant Director of the Oklahoma Conservation Commission were both interviewed on the spot. Mr. Toole addressed the recently released American Society of Civil Engineers Report Card on Infrastructure which gave dams in Oklahoma a "D". Mr. Toole explained the main issue is funding. With limited resources, the focus in the state has been on High Hazard dams, leaving many Low Hazard dams to suffer. There are currently requests for nearly \$9.0 Million worth of Operation and Maintenance needs. Mr. Stoner addressed the Rehabilitation Program and the impacts High Hazard dams have on the citizens of Oklahoma. The report can be viewed at http://youtu.be/ueO6E0rDDOE.



Chris Stoner, Oklahoma State Conservation Engineer

Partners in the Spotlight at 3rd Annual Student Water Conference

NRCS State Conservation Engineer, Chris Stoner was joined by OCC's Assistant Director for Water Quality, Greg Kloxin and OWRB's Water Resources Geologist, Chris Neel for a Roundtable Discussion at the 3rd Annual Student Water Conference hosted by OSU. The group described their involvement in water related issues throughout their careers and how they ended up in the positions they now hold. They then answered questions from the more than 40 students, both graduate and undergraduates, from across the country. The focus of the program was to reinforce the importance of water in today's society and to demonstrate how the actions of the students involved in the conference can impact the world's water supplies for generations to come.



Outreach Review

NRCS Participated at the Tribal "Bridge A Gap" Conference

The Natural Resources Conservation Service (NRCS) participated at the regional tribal "Bridge A Gap" conference that was held April 7 through April 10, in Fayetteville, Arkansas. The conference agenda was designed to strengthen Government-to-Government relationships between federal/state agencies, and federally-recognized Tribes with interests in preserving their natural resources. NRCS and Tribal governments have a desire and obligation to establish Government-to-Government relationships where there are mutual interests in managing the cultural and natural resources. Dr. Carol Crouch, NRCS Oklahoma State Tribal Liaison, was selected to present on two topics at the conference; Bridging Gaps and Opening Doors to Strong Partnerships with American Indian Tribes that Strengthen Government to Government Relations and Indigenous Stewardship Methods and NRCS Conservation Practices Guide. There were Tribes from 13 states represented at the conference. According to Dr. Crouch, This conference provided a wonderful opportunity to discuss tribal relations, natural resources and cultural preservation issues and collaborate with Tribes whom are dedicated to improving our government to government relationship.

There were Tribes from 13 states represented at the conference



Water Resources Review

Status of Oklahoma Watershed Rehabilitation Projects as of 5-22-14

Watershed	Dam No.	No. County Conservation District		Status						
$In\ Planning$										
Upper Elk	23D	Beckham	North Fork of Red River CD	12/1/2013						
Boiling Springs	1	Latimer	Latimer County CD	10/1/2014						
Whitewater	2	Delaware	Delaware Couny CD	11/1/2014						
Rock Creek	2	Latimer	Talihina CD	12/1/2014						
Upper Clear Boggy	26	Pontotoc	Pontotoc County CD	1/1/2015						
Planning Completed - Awaiting Design										
Sallisaw Creek	32	Sequoyah	Sequoyah County CD	Pending Landrights						

May 2014 Partnership Report

Outreach Review cont...


Status of Oklahoma Watershed Rehabilitation Projects as of 5-22-14

Watershed	Dam No.	County	Conservation District	Status	- -
Pl	anning &	Design Com	pleted - Awaiting Constr	uction	
Cottonwood Creek	54	Logan	Logan County CD	Pending Landrights	
Sallisaw Creek	34	Sequoyah	Sequoyah County CD	Pending Landrights	
Sallisaw Creek	33	Sequoyah	Sequoyah County CD	Pending	
Sallisaw Creek	28	Sequoyah	Sequoyah County CD		
Sallisaw Creek	30	Sequoyah	Sequoyah County CD		
		Under Co	nstruction		
Barntiz Creek	1	Dewey	Dewey County CD	Estimated completion 8-15-	14
		Rehabilita	tion Completed	4	
Sandstone Creek	16A	Roger Mills	Upper Washita CD		
Barnitz Creek	14	Dewey	Dewey County CD		
Mill Creek	18	Johnston	Johnston County CD		
11111 0400-		Washing-			
Double Creek	1,2,3,4,5,6	-	Caney Valley CD		
Cavalry Creek	6	Washita	Washita County CD		
Sandstone Creek	12,17A	Roger Mills	Upper Washita CD		
Sergeant Major Creek	1,2	Roger Mills	Upper Washita CD		
Cobb Creek	2	Washita	Deer Creek CD		
Sallisaw Creek	15,16,20	Adair	Adair County CD		
Big Wewoka Creek	29	Seminole	Seminole County CD		
Cottonwood Creek	17	Canadian	East Canadian CD		
Sallisaw Creek	18M	Adair	Adair County CD		*ARRA
Sugar Creek	L-43	Caddo	West Caddo County CD		*ARRA
Upper Clear Boggy	35	Pontotoc	Pontotoc County CD		*ARRA
Cobb Creek	1	Washita	Deer Creek CD		
Upper Clear Boggy	36	Pontotoc	Pontotoc County CD		
Cottonwood Creek	15	Kingfisher	Kingfisher County CD	Decommission	*ARRA
Turkey Creek	9	Washita	Washita County CD		
Upper Clear Boggy	33	Pontotoc	Pontotoc County CD		*ARRA
Sugar Creek	L-44	Caddo	South Caddo County CD		*ARRA
Upper Clear Boggy	34	Pontotoc	Pontotoc County CD		*ARRA
Caney-Coon Creek	2M	Coal	Coal County CD		
Sallisaw Creek	26	Adair	Adair County CD		
Ft Cobb Laterals	10	Caddo	South Caddo County CD		
				*American Recovery	
				Reinvestment Act	

Zone 1 Review

Cimarron County-Boise City Field Service Center

Cimarron County Conservation District, Gary McManus (State Climatologist) and NRCS assisted Laura Parker (National Geographic) with her article on covering the drought in the area. Laura was here for three days touring Cimarron County, interviewing local producers and getting an insight to what this drought consists of and the struggles that come with it. Iris Imler, CD Secretary, helped schedule interviews and assisted her in getting a lot of information about our current drought within the county.




Cimarron County



Cimarron County Conservation District and NRCS sponsored an outreach meeting providing farmers and ranchers with information pertaining to a few of the issues they are currently facing. The speakers were Troy Collier, Don Sternitzke, Dr. Sarah Zukoff (KSU), Brandon Reavis and Mike Sams. The topics included; IWM workbook, Higher Yields on Less Land with the Same Water, Salt Cedar Beetle, Native Grass Response to Drought and Listing of the Lesser Prairie Chicken to Threatened. The topics were well received with questions for each presenter. There were 26 attendees. A special thank you to all who came and spoke at the meeting, I believe the producers of Cimarron County got a lot of valuable information.





Cimarron County Outreach Meeting


Zone 1 Review cont...

Kingfisher County - Kingfisher Field Service Center

4-24-2014: Kingfisher NRCS held a booth at the annual KF County "Wheat Growers" Meeting on Soil Health.

108 were in attendance

4-23 & 24-2014: Kingfisher County Conservation District and NRCS hosted our annual Conservation Education day for all the 4th graders in the county. Approximately 220 kids were able to learn from 5 different booths over the two day event. Booths included Soil Health by Caleb Stone (NRCS), Water Quality by Debbie Carnot (OCC), Bat Education by Mike (OKP &R), Skins and Skulls by Frank (ODWC), and Tornado Safety by Meagan Myers (OSU) & Andy Lowman (NRCS).



Kingfisher County Conservation Education Day

Major County - Fairview Field Service Center

The Major County Conservation District along with the Fairview NRCS assisted OSU Extension with the annual Progressive Ag Safety Day held at the Major County Fairgrounds on May 1, 2014. There were 230 in attendance including students and volunteers learning about various agricultural safety topics. Cindy Bierig and Michael Roberts presented safety information to the area 3rd and 4th grade students from Aline-Cleo, Cimarron and Fairview Schools.

Zone 2 Review

Muskogee County - Muskogee Field Service Center

Rishell Bowler, District Conservationist provided a presentation at the Tri-County Ag Meeting. The Event was held April 5, 2014 at Indoor/Outdoor Arena in Haskell, Okla. Rishell spoke about USDA-NRCS programs, partnership with MCCD and services available to the public. Producers were informed about NRCS's technical assistance and various Farm Bill Programs that are available to them. More than 60 participants were in attendance. There was also a question and answer segment that addressed the concerns of local producers. This event was coordinated by Bradford Williams Bradford LLC and Langston University. Rural Development and Farm Service Agency also provided a presentation and discussed programs and services available to the public.

The Muskogee field office assisted Connors State College (CSC) with its annual Interscholastic Contest. The Contest was held on the campus in Warner, Okla. Land Judging, Range Judging and Engineering was conducted and assisted by the following individuals: Rishell Bowler, Jared Newton, Steve Clark and Jake Boyette. 2014 CSC Aggie Day is in the history books. There were 1533 high school students in attendance. We had FFA Chapters or 4-H groups from 173 different schools competing in 17 contests. We had schools from Arkansas and Texas in competition as well. An event of this size could not take place without the help of others. Many thanks to the above mentioned for their assistance with the contest.


Zone 2 Review cont...

Craig County - Vinita Field Service Center

On Thursday April 24th at 6:00pm in the Welch, Oklahoma Civic Center the NRCS, OSU Extension Service, The Oklahoma Cattleman's Association and the Boehringer-Ingelheim Company of cattle health products held an informational meeting that attracted over 40 farmers and ranchers from Craig and Ottawa Counties.

Scott Clawson, OSU Extension Agriculture Economist Specialist presented an encouraging outlook of the cattle market today and yesterday and information on rebuilding your herd after tough times. Steven Davied, District Conservationist for Ottawa County, provided facts on the new farm bill programs and changes to the sign-up forms and procedure. Kara Jett, spokesperson for the Boehringer-Ingelheim Company, gave us some insight into controlling parasites in your herd and a bonus presentation on the benefits of the dung beetle. Donna Lundy of the Craig County Farm Service Agency clued us in on the new Livestock Forage Disaster Program and the details on how to sign up your operation.

A beef brisket meal with all the trimmings was provided by the Oklahoma Cattleman's Association and served by the OSU Extension Agents from Craig and Ottawa County. Yum!






Rogers County - Claremore Field Service Center

The Rogers County Conservation District and Natural Resource Conservation Service hosted the 22nd Annual Billy B Concert on May 13, 2014 at the Rogers State University Conservation Education Reserve. William "Billy B" Brennan has traveled from Brooklyn, New York for the past 21 years to present natural science education through song and dance. He has now moved to the State of Washington and plans to continue coming to Claremore each spring. There were approximately 1,000 fourth grade students from Claremore and surrounding counties in attendance. Following the concert, approximately 963 students enjoyed sack lunches and participated in four activities that focused on natural resource conservation. There were fifteen activity stations setup on the Reserve with volunteers from the Natural Resources Conservation Service, Oklahoma Conservation Commission, Department of Environmental Quality, Cameron University, Oklahoma Parks Department, and Oklahoma Department of Forestry presenting the educational activities to the students. A group of 75 Claremore High School students and faculty members acted as walking leaders and policed the lunch areas and bathrooms. One student, however, summed it up best when he said, "This was an awesome day. I hope we get to come back next year."

Billy B Concert







Zone 2 Review cont...

Pawnee County - Pawnee Field Service Center



Outdoor Classroom held May 8, 2014 in Pawnee at Bathhouse for County 5th grade students

Wagoner County - Wagoner Field Service Center

The Wagoner County Conservation District held their 59th Soil Stewardship/Legislative Breakfast on April 25, 2014 at the First United Methodist Church in Wagoner. There were 137 persons in attendance, including ministers, farmers, ranchers, legislators and businessmen.

Greg Scott, retired NRCS Soil Scientist, gave a presentation on the benefits of soil health. Mr. Scott gave a demonstration on importance of organic matter in the soil.

Sponsoring the event with the District was the Wagoner County American Farmers and Ranchers, Wagoner County Farm Bureau, Wagoner County Cattlemen's Association and Wagoner Chamber of Commerce.

Cord Colwell and Hunter Lancaster, NRCS, Wagoner FO were extremely helpful to the Wagoner County Conservation District in securing the speaker and setup of the breakfast.



The Starlight Extension Club prepares the breakfast and uses the monies to provide scholarships to graduating Seniors.

Wagoner County 59th Soil Stewardship/Legislative Breakfast


Zone 3 Review

Custer County - Clinton Field Service Center

On May 15th Deer Creek Conservation District hosted a No-Till Workshop at PBar farms located East of Weatherford. Speakers were Greg Scott, retired NRCS State Soil Scientist and Steve Alspach current State Soil Scientist. The rainfall simulator was demonstrated and discussion centered on no-till and benefits of cover crops on soil health.



Deer Creek Conservation District hosted its annual outdoor classroom for area 4th grade students on April 24th with 250 students in attendance. Volunteers manned 12 stations where students learned about everything from soils to water, to forestry and much more.



Students learning to identify aquatic insects in a session conducted by Dr. Grant, Biology Professor from Southwestern OK State University


Deer Creek and Custer County Conservation Districts held the annual Custer County Land Judging contest April 2 on a farm near Weatherford. Four Custer County schools were represented by 68 FFA students.



Zone 3 Review cont...

Garvin County - Pauls Valley Field Service Center

Pauls Valley NRCS participated in Earth Day and the First Anniversary celebration of Pauls Valley's new recycling center, on April 22nd. Several booths were available to teach Pre-school through fourth grade students, as well as some Home School classes, about conservation and all about managing trees. Brandon Chandler, the DC in Pauls Valley, plays the "Every Tree For Itself" game with the students.




Greer County - Mangum Field Service Center

Greer Co Conservation District & NRCS Rattlesnake Derby Information Booth

The Greer Co Conservation District along with the Natural Resource Conservation Service (NRCS) manned a booth at the 49th Annual Rattlesnake Derby in Mangum, OK on April 25, 2014. Information was handed out to the general public concerning water conservation and soil health. Stick-on conservation themed tattoos were provided to those who wished!





AGENDA

OKLAHOMA CONSERVATION COMMISSION

Agriculture Building Board Room - 2800 N. Lincoln - Oklahoma City, Oklahoma Monday, June 2, 2014 - 9:30 a.m.

- 1. Call to Order.
- 2. Roll call.
- 3. Pledge of Allegiance.
- 4. Discussion and possible approval of the May 5, 2014 regular meeting minutes.
- 5. Discussion and possible approval of Claims and Financial Statement (Exhibit #1).
- 6. Recognition of Commission Employees:
 - a. Ed Crall, Water Quality Program Director of Finance and Implementation, for being named Employee of the Ouarter.
 - b. Gina Crowder Levesque, Conservation Reserve Enhancement Program Coordinator, for being named Employee of the Year.
 - c. Kim Tweed, Executive Secretary, for 35 years of service.
- 7. Presentation of Commission Agreements (Exhibit #2):

Discussion and possible ratification of the following new agreement:

a. J. Lance Hopkins, Attorney at Law, to provide a Title Opinion for an easement in the Commission/Department of Transportation Illinois River project.

Discussion and possible approval of the following new agreements:

- b. Batliner Recycling to participate in a polycart recycling project.
- c. Oklahoma Correctional Industries to scan and destroy archived documents.
- d. Coal County Conservation District for training assistance of Pontotoc County Conservation District secretary.

Discussion and possible approval of the following amended agreements:

- e. Office of Management and Enterprise Service for occupancy for Commission staff in the Agriculture Building; continued for FY2015.
- f. Oklahoma State University (OCC-321) to perform streambank stabilization activities in the Illinois River watershed; Amendment 3 extends agreement to June 30, 2014 to allow for finalizing the project.
- 8. Discussion and possible approval of Recommendations for Appointment of Conservation District Director (Exhibit #4).
- 9. Discussion and possible approval to certify candidates as elected where only one eligible person filed a Notification and Declaration of Candidacy for Elected Position #1 (Exhibit #5).

- 10. Discussion and possible approval of FY2015-2019 Conservation District Long Range Plans (Exhibit #6).
- 11. Discussion of the Commission's FY2015 Appropriation and Budget.
- 12. Report on legislation affecting the Conservation Commission and conservation districts.
- 13. Public Comments.
- 14. New Business.
- 15. Break (at option of the Chair)
- 16. Partnership Reports:
 - a. Oklahoma Department of Agriculture, Food and Forestry
 - b. USDA-Natural Resources Conservation Service
 - c. Oklahoma Association of Conservation Districts
- 17. Status Reports:
 - a. Oklahoma Conservation Commission Members
 - b. Oklahoma Conservation Commission Staff
 - 1. Mike Thralls, Executive Director
 - Lisa Knauf Owen, Operations Chief
 - 3. Shanon Phillips, Water Quality Director
 - 4. Mike Sharp, Abandoned Mine Land Interim Director
 - 5. Mike Sharp, Office of Geographic Information and Technical Services Director
 - 6. Robert Toole, Assistant Director
- 18. Next Meeting: Monday, July 7, 2014, Agriculture Building Board Room, 2800 N. Lincoln Boulevard, Oklahoma City, Oklahoma at 9:30 a.m.
- 19. Discussion and possible approval of officers for FY2015.
- 20. Adjournment.

oucher	Fund Class	Department	Date	Amount	Account	Payee
B1	TT7:41-1-1-1-1:	/ 70 - 41				
Employee	witnnoiain	gs / Retirem	ent / Insuran	ce		
43433	19401	3000002	4/28/2014	\$65,035.60	513250	OKLAHOMA PUBLIC EMPLOYEES RETIREMENT SYS
43433	70000	3000002	4/28/2014	\$5,066.55	513250	OKLAHOMA PUBLIC EMPLOYEES RETIREMENT SYS
43434	70000	3000002	4/28/2014	\$938.88	562150	WAGEWORKS INC
43480	19401	1000001	4/30/2014	\$14,936.39	513230	OKLAHOMA PUBLIC EMPLOYEES RETIREMENT SYS
43481	19401	3000002	4/30/2014	\$6,816.22	513230	OKLAHOMA PUBLIC EMPLOYEES RETIREMENT SYS
43508	1 94 01	1000001	5/6/2014	\$971.56	512310	COMPSOURCE OKLAHOMA
43508	19401	2000001	5/6/2014	\$1,262.01	512310	COMPSOURCE OKLAHOMA
43508	40000	2000001	5/6/2014	\$234.82	512310	COMPSOURCE OKLAHOMA
43508	40000	3000002	5/6/2014	\$17,650.67	512310	COMPSOURCE OKLAHOMA
43508	40000	3000004	5/6/2014	\$86.26	512310	COMPSOURCE OKLAHOMA
43508	19401	3000005	5/6/2014	\$142.36	512310	COMPSOURCE OKLAHOMA
43508	40000	4000001	5/6/2014	\$227.03	512310	COMPSOURCE OKLAHOMA
43508	40000	4000005	5/6/2014	\$1,555.03	512310	COMPSOURCE OKLAHOMA
43508	40000	5000001	5/6/2014	\$5,780.48	512310	COMPSOURCE OKLAHOMA
43508	40000	5000002	5/6/2014	\$420.35	512310	COMPSOURCE OKLAHOMA
43508	40000	5000014	5/6/2014	\$278.43	512310	COMPSOURCE OKLAHOMA
43571	70000	3000002	5/12/2014	\$5,118.91	633115	AMERICAN FAMILY LIFE ASSURANCE CO
43603	19401	2000001	5/14/2014	\$918.83	513250	OKLAHOMA PUBLIC EMPLOYEES RETIREMENT SYS
H0282284	99400		4/25/2014	\$26.00	633110	AMERICAN GENERAL LIFE INS CO
H0282285	99400		4/25/2014	\$233.73	633110	WASHINGTON NATIONAL INSURANCE COMPANY
H0282286	99400		4/25/2014	\$95.00	633190	UNITED WAY OF CENTRAL OKLAHOMA INC
2282287	99400		4/25/2014	\$750.00	633190	OKLAHOMA 529 COLLEGE SAVINGS PLAN
.10282288	99400		4/25/2014	\$758.85	633110	AMERICAN FAMILY LIFE ASSURANCE CO
H0282289	99400		4/25/2014	\$400.00	633130	CREDIT UNION ONE OF OKLAHOMA
H0282290	99400		4/25/2014	\$45.00	633190	OKLA PUBLIC EMPLOYEES ASSOC
H0282291	99400		4/25/2014	\$4,679.00	633130	OKLA EMPLOYEES CREDIT UNION
H0282292	99400		4/25/2014	<u>\$35.00</u>	633110	NEW YORK LIFE INSURANCE COMPANY
				\$134,462.96	Employee	Withholdings / Retirement / Insurance
Administr	ation					
43401	19401	1000001	4/28/2014	\$105.00	541110	OFFICE OF MANAGEMENT & ENTERPRISE SVCS
43424	19401	1000001	4/25/2014	\$184,598.17	548110	CAPITOL IMPROVEMENT AUTHORITY
43425	19401	1000001	4/30/2014	\$970.87	532140	OFFICE OF MANAGEMENT & ENTERPRISE SVCS
43426	19401	1000001	4/28/2014	\$1,180.00	515560	OFFICE OF MANAGEMENT & ENTERPRISE SVCS
43432	19401	1000001	4/28/2014	\$12.90	536140	EUREKA WATER COMPANY
43453	19401	1000001	5/6/2014	\$97.18	521110	THRALLS MICHAEL L
43455	19401	1000001	5/6/2014	\$244.08	521110	THRALLS MICHAEL L
43455	19401	1000001	5/6/2014	\$84.00	521230	THRALLS MICHAEL L
43456	19401	1000001	5/6/2014	\$266.68	521110	THRALLS MICHAEL L
43456	19401	1000001	5/6/2014	\$4.00	521140	THRALLS MICHAEL L
43457	19401	1000001	5/6/2014	\$370.64	521110	THRALLS MICHAEL L
43457	19401	1000001	5/6/2014	\$8.00	521140	THRALLS MICHAEL L
43458	19401	1000001	4/30/2014	\$94.08	521110	THRALLS MICHAEL L
43459	19401	1000001	4/30/2014	\$400.96	521110	THRALLS MICHAEL L
43459	19401	1000001	4/30/2014	\$39.00	521140	THRALLS MICHAEL L
43459	19401	1000001	4/30/2014	\$266.50	521230	THRALLS MICHAEL L
43460	19401	1000001	4/30/2014	\$138.32	521110	THRALLS MICHAEL L
43460	19401	1000001	4/30/2014	\$21.00	521140	THRALLS MICHAEL L
43460	19401	1000001	4/30/2014	\$88.75	521230	THRALLS MICHAEL L
10161	10401	1000001	4.100.10014	404.00	E01110	THE ALL O ALCOHADIA

521110

\$84.00

THRALLS MICHAEL L

43461

19401

1000001

4/30/2014

'oucher	Fund Class	Department	Date	Amount	Account	Payee
43461	19401	1000001	4/30/2014	\$3.75	521140	THRALLS MICHAEL L
43489	19401	1000001	5/6/2014	\$29.50	522110	OKLAHOMA TURNPIKE AUTHORITY
43492	19401	1000001	5/6/2014	\$394.24	521310	SCOTTY HERRIMAN
43493	19401	1000001	5/9/2014	\$322.99	521310	DEAN GRAUMANN
43494	19401	1000001	5/6/2014	\$342.72	521310	JAMES GERARD GREGO
43495	19401	1000001	5/6/2014	\$355.60	521310	MIKE ROOKER
43496	19401	1000001	5/6/2014	\$696.64	521310	KARL JETT
43513	20500	1000004	5/6/2014	\$167.75	521230	SHARP WILLIAM M
43513	20500	1000004	5/6/2014	\$10.00	521240	SHARP WILLIAM M
43513	20500	1000004	5/6/2014	\$43.35	521250	SHARP WILLIAM M
43513	20500	1000004	5/6/2014	\$376.83	521260	SHARP WILLIAM M
43515	19401	1000001	5/7/2014	\$653.71	534290	COMDATA
43527	19401	1000001	5/7/2014	\$34.05	531150	AUTHORITY ORDER-PCARD
43527	19401	1000001	5/7/2014	\$34.00	531170	AUTHORITY ORDER-PCARD
43527	19401	1000001	5/7/2014	\$437.50	532140	AUTHORITY ORDER-PCARD
43527	19401	1000001	5/7/2014	\$93.00	536140	AUTHORITY ORDER-PCARD
43527	19401	1000001	5/7/2014	\$26.95	542120	AUTHORITY ORDER-PCARD
43593	19401	1000001	5/13/2014	<u>\$13.90</u>	536140	EUREKA WATER COMPANY
				\$193,110.61	Administ	ration
Watershed	l Operation	& Maintena	nce			
	-					
43477	40000	2000001	4/30/2014	\$229.88		96 SEMINOLE COUNTY CONSERVATION DISTRICT
43490	40000	2000001	5/6/2014	\$126.50	521120	MOORE GEORGE F
43497	40000	2000001	5/6/2014	\$57.50	521120	BONEY DENNIS L
43498	40000	2000001	5/6/2014	\$149.50	521120	BONEY DENNIS L
43515	19401	2000001	5/7/2014	\$7,499.16	534290	COMDATA
43515	19401	2000001	5/7/2014	\$333.39	537290	COMDATA DALLE VALLEY MUNICIPAL AUTHORI
43524 43527	40000	2000001	5/7/2014	\$46.35	531370	PAULS VALLEY MUNICIPAL AUTHORI
	40000	2000001	5/7/2014	\$545.00	522130 522130	AUTHORITY ORDER POARD
43527	40000	2000001	5/7/2014	\$231.00		AUTHORITY ORDER POARD
43527 43527	40000 40000	2000001	5/7/2014 5/7/2014	\$231.00 \$26.96	522130 536140	AUTHORITY ORDER-PCARD AUTHORITY ORDER-PCARD
		2000001	* *	\$149.50		96 OKFUSKEE COUNTY CONSERVATION DISTRICT
43536 43537	40000 40000	2000001 2000001	5/8/2014 5/8/2014	\$149.30 \$442.15		96 GRADY COUNTY CONSERVATION DISTRICT
43545	19401	2000001		\$38.77	531360	OKLAHOMA NATURAL GAS COMPANY
43543	19401	2000001	5/8/2014 5/13/2014	\$38.95	531370	AMERICAN ELECTRIC POWER
43599	40000	2000001	5/13/2014	\$1,522.15		96 MURRAY COUNTY CONSERVATION DISTRICT
43620	40000	2000001	5/15/2014	\$18,138.14		96 WEST CADDO CONSERVATION DISTRICT
43625	19401	2000001	5/15/2014	\$83.02		OKLAHOMA NATURAL GAS COMPANY
43630		2000001	5/15/2014		531360 531370	AMERICAN ELECTRIC POWER
43030	19401	2000001	3/13/2014	<u>\$47.57</u>	221210	AMERICAN ELECTRIC FOWER
				\$29,936.49	Watershe	ed Operation & Maintenance
Watershe	d Rehabilita	tion				
43619	40000	2000003	5/15/2014	\$6,344.28	555170	96 LOGAN COUNTY CONSERVATION DISTRICT
Field Serv	ices					
43422	19401	3000001	4/24/2014	\$325.00	555170	92 UPPER WASHITA CONSERVATION DISTRICT
43422 43422	19401 19401	3000001	4/24/2014	\$3,003.77		
43422	19401	3000001	4/24/2014	\$3,003.77 \$1,705.05	555170	5 UPPER WASHITA CONSERVATION DISTRICT

555170 12 UPPER WASHITA CONSERVATION DISTRICT

\$1,735.85

43422

19401

3000001

4/24/2014

pucher	Fund Class	Department	Date	Amount	Account	Payee
43422	40000	3000001	4/24/2014	\$139.83	555170	86 UPPER WASHITA CONSERVATION DISTRICT
43427	19401	3000001	4/28/2014	\$65.70		60 CIMARRON COUNTY CONSERVATION DISTRICT
43427	19401	3000001	4/28/2014	\$174.90	555170	20 CIMARRON COUNTY CONSERVATION DISTRICT
43427	19401	3000001	4/28/2014	\$125.66		24 CIMARRON COUNTY CONSERVATION DISTRICT
43427	19401	3000001	4/28/2014	\$300.00		92 CIMARRON COUNTY CONSERVATION DISTRICT
43427	19401	3000001	4/28/2014	\$2,655.57	555170	3 CIMARRON COUNTY CONSERVATION DISTRICT
43427	19401	3000001	4/28/2014	\$87.57		71 CIMARRON COUNTY CONSERVATION DISTRICT
43427	40000	3000001	4/28/2014	\$139.83		86 CIMARRON COUNTY CONSERVATION DISTRICT
43435	19401	3000001	4/29/2014	\$110.32		93 SEMINOLE COUNTY CONSERVATION DISTRICT
43435	19401	3000001	4/29/2014	\$2,722.87	555170	94 SEMINOLE COUNTY CONSERVATION DISTRICT
43435	19401	3000001	4/29/2014	\$2,753.48	555170	3 SEMINOLE COUNTY CONSERVATION DISTRICT
43435	19401	3000001	4/29/2014	\$25.00	555170	92 SEMINOLE COUNTY CONSERVATION DISTRICT
43436	19401	3000001	4/29/2014	\$54.27	555170	93 MCINTOSH COUNTY CONSERVATION DISTRICT
43436	19401	3000001	4/29/2014	\$49.00	555170	74 MCINTOSH COUNTY CONSERVATION DISTRICT
43436	19401	3000001	4/29/2014	\$38.00	555170	24 MCINTOSH COUNTY CONSERVATION DISTRICT
43437	19401	3000001	4/29/2014	\$118.77	555170	93 LINCOLN COUNTY CONSERVATION DISTRICT
43437	19401	3000001	4/29/2014	\$458.59	555170	94 LINCOLN COUNTY CONSERVATION DISTRICT
43437	19401	3000001	4/29/2014	\$162.07	555170	26 LINCOLN COUNTY CONSERVATION DISTRICT
43437	19401	3000001	4/29/2014	\$2,305.99	555170	5 LINCOLN COUNTY CONSERVATION DISTRICT
43437	19401	3000001	4/29/2014	\$1,944.37	555170	1 LINCOLN COUNTY CONSERVATION DISTRICT
43437	40000	3000001	4/29/2014	\$139.83	555170	86 LINCOLN COUNTY CONSERVATION DISTRICT
43438	19401	3000001	4/29/2014	\$375.00	555170	92 LINCOLN COUNTY CONSERVATION DISTRICT
43439	19401	3000001	4/29/2014	\$217.57	555170	79 PUSHMATAHA CONSERVATION DISTRICT #44
43439	19401	3000001	4/29/2014	\$44.97	555170	80 PUSHMATAHA CONSERVATION DISTRICT #44
43439	19401	3000001	4/29/2014	\$92.00	555170	72 PUSHMATAHA CONSERVATION DISTRICT #44
43439	19401	3000001	4/29/2014	\$1,020.52	555170	12 PUSHMATAHA CONSERVATION DISTRICT #44
43439	19401	3000001	4/29/2014	\$269.13	555170	94 PUSHMATAHA CONSERVATION DISTRICT #44
43439	19401	3000001	4/29/2014	\$1,987.83	555170	1 PUSHMATAHA CONSERVATION DISTRICT #44
43439	19401	3000001	4/29/2014	\$139.83		86 PUSHMATAHA CONSERVATION DISTRICT #44
43439	19401	3000001	4/29/2014	\$325.00	555170	92 PUSHMATAHA CONSERVATION DISTRICT #44
43439	19401	3000001	4 /29/2014	\$76.66	555170	71 PUSHMATAHA CONSERVATION DISTRICT #44
43439	19401	3000001	4/29/2014	\$351.00	555170	84 PUSHMATAHA CONSERVATION DISTRICT #44
43439	19401	3000001	4/29/2014	\$57.00	555170	82 PUSHMATAHA CONSERVATION DISTRICT #44
43451	19401	3000001	4 /29/2014	\$1,976.20	555170	1 ELLIS COUNTY CONSERVATION DISTRICT
43451	19401	3000001	4/29/2014	\$238.21	555170	80 ELLIS COUNTY CONSERVATION DISTRICT
43451	19401	3000001	4/29/2014	\$275.00		92 ELLIS COUNTY CONSERVATION DISTRICT
43451	19401	3000001	4/29/2014	\$838.84	555170	12 ELLIS COUNTY CONSERVATION DISTRICT
43483	19401	3000001	5/6/2014	\$2,172.02	555170	
43483	19401	3000001	5/6/2014	\$2,916.08		5 CIMARRON VALLEY CONSERVATION DISTRICT
43484	1 9 401	3000001	5/6/2014	\$45.00		76 CREEK COUNTY CONSERVATION DISTRICT
43484	19401	3000001	5/6/2014	\$143.66		71 CREEK COUNTY CONSERVATION DISTRICT
43484	19401	3000001	5/6/2014	\$1,861.63		9 CREEK COUNTY CONSERVATION DISTRICT
43484	19401	3000001	5/6/2014	\$2,605.26		2 CREEK COUNTY CONSERVATION DISTRICT
43505	19401	3000001	5/6/2014	\$6,958.62		95 MCINTOSH COUNTY CONSERVATION DISTRICT
43506	19401	3000001	5/6/2014	\$248.53		93 GRADY COUNTY CONSERVATION DIST
43506	19401	3000001	5/6/2014	\$153.42		71 GRADY COUNTY CONSERVATION DIST
43506	19401	3000001	5/6/2014	\$2,722.07	555170	
43506	19401	3000001	5/6/2014	\$2,257.69	555170	
43506	19401	3000001	5/6/2014	\$3,060.72	555170	
43506	40000	3000001	5/6/2014	\$139.83		86 GRADY COUNTY CONSERVATION DIST
43507	19401	3000001	5/6/2014	\$2,454.50	555170	
43507	19401	3000001	5/6/2014	\$126.40		93 TILLMAN COUNTY CONSERVATION DISTRICT
43507	19401	3000001	5/6/2014	\$84.35		79 TILLMAN COUNTY CONSERVATION DISTRICT
43509	19401	3000001	5/6/2014	\$375.00	555170	92 BRYAN CONSERVATION DISTRICT

oucher	Fund Class	Department	Date	Amount	Account		Payee
43509	19 401	3000001	5/6/2014	\$74.86	555170	ደብ	BRYAN CONSERVATION DISTRICT
43509	19401	3000001	5/6/2014	\$45.85			BRYAN CONSERVATION DISTRICT
43509	19401	3000001	5/6/2014	\$47.56			BRYAN CONSERVATION DISTRICT
43509	19401	3000001	5/6/2014	\$1,693.57			BRYAN CONSERVATION DISTRICT
43509	19401	3000001	5/6/2014	\$2,058.15			BRYAN CONSERVATION DISTRICT
43509	19401	3000001	5/6/2014	\$175.00	555170	62	BRYAN CONSERVATION DISTRICT
43509	40000	3000001	5/6/2014	\$139.83	555170	86	BRYAN CONSERVATION DISTRICT
43510	19401	3000001	5/6/2014	\$130.00	555170	93	ATOKA COUNTY CONSERVATION DISTRICT
43510	19401	3000001	5/6/2014	\$21.99	555170	26	ATOKA COUNTY CONSERVATION DISTRICT
43510	19401	3000001	5/6/2014	\$1,940.07	555170	7	ATOKA COUNTY CONSERVATION DISTRICT
43510	19401	3000001	5/6/2014	\$2,679.77	555170	2	ATOKA COUNTY CONSERVATION DISTRICT
43510	19401	3000001	5/6/2014	\$74.86	555170	46	ATOKA COUNTY CONSERVATION DISTRICT
43510	19 401	3000001	5/6/2014	\$78.00	555170	71	ATOKA COUNTY CONSERVATION DISTRICT
43510	40000	3000001	5/6/2014	\$139.83	555170	86	ATOKA COUNTY CONSERVATION DISTRICT
43511	19401	3000001	5/6/2014	\$53.20	555170	72	KONAWA CONSERVATION DISTRICT
43511	19401	3000001	5/6/2014	\$54.58	555170	93	KONAWA CONSERVATION DISTRICT
43511	19401	3000001	5/6/2014	\$2,991.59			KONAWA CONSERVATION DISTRICT
43511	19401	3000001	5/6/2014	\$138.87			KONAWA CONSERVATION DISTRICT
43511	19401	300001	5/6/2014	\$300.00			KONAWA CONSERVATION DISTRICT
43511	40000	3000001	5/6/2014	\$139.83			KONAWA CONSERVATION DISTRICT
43512	19401	3000001	5/6/2014	\$259.20			WAGONER COUNTY CONSERVATION DIST NO 22
43512	19401	3000001	5/6/2014	\$65.50			WAGONER COUNTY CONSERVATION DIST NO 22
43512	19401	3000001	5/6/2014	\$275.85			WAGONER COUNTY CONSERVATION DIST NO 22
43512	19401	3000001	5/6/2014	\$3,268.11	555170		WAGONER COUNTY CONSERVATION DIST NO 22
43512	19401	3000001	5/6/2014	\$150.44			WAGONER COUNTY CONSERVATION DIST NO 22
43514 43514	19401 19401	3000001 3000001	5/6/2014	\$1,944.87			NORTH CADDO CONSERVATION DISTRICT
43514	19401	3000001	5/6/2014 5/6/2014	\$185.34 \$73.81			NORTH CADDO CONSERVATION DISTRICT NORTH CADDO CONSERVATION DISTRICT
43514	19401	3000001	5/6/2014	\$1,138.94			NORTH CADDO CONSERVATION DISTRICT
43514	19401	3000001	5/6/2014	\$137.26			NORTH CADDO CONSERVATION DISTRICT
43527	19401	3000001	5/7/2014	\$8.50	536140	, ,	AUTHORITY ORDER-PCARD
43528	19401	3000001	5/8/2014	\$142.99		93	LEFLORE COUNTY CONSERVATION DISTRICT
43528	19401	3000001	5/8/2014	\$3,767.47	555170		LEFLORE COUNTY CONSERVATION DISTRICT
43528	19401	3000001	5/8/2014	\$2,388.34			LEFLORE COUNTY CONSERVATION DISTRICT
43528	19401	3000001	5/8/2014	\$200.00			LEFLORE COUNTY CONSERVATION DISTRICT
43528	40000	3000001	5/8/2014	\$139.83	555170	86	LEFLORE COUNTY CONSERVATION DISTRICT
43529	19401	3000001	5/8/2014	\$92.75			ARBUCKLE CONSERVATION DISTRICT
43529	19401	3000001	5/8/2014	\$90.39	555170	79	ARBUCKLE CONSERVATION DISTRICT
43529	19401	3000001	5/8/2014	\$448.00	555170	63	ARBUCKLE CONSERVATION DISTRICT
43529	19401	3000001	5/8/2014	\$3,243.39	555170	3	ARBUCKLE CONSERVATION DISTRICT
43529	19401	3000001	5/8/2014	\$53.61	555170	93	ARBUCKLE CONSERVATION DISTRICT
43529	40000	3000001	5/8/2014	\$139.83	555170	86	ARBUCKLE CONSERVATION DISTRICT
43530	19401	3000001	5/8/2014	\$219.82	555170	79	MAJOR COUNTY CONSERVATION DISTRICT
43530	19401	3000001	5/8/2014	\$117.75	555170	26	MAJOR COUNTY CONSERVATION DISTRICT
43530	19401	3000001	5/8/2014	\$16.87	555170	30	MAJOR COUNTY CONSERVATION DISTRICT
43530	19401	3000001	5/8/2014	\$2,688.47	555170	2	MAJOR COUNTY CONSERVATION DISTRICT
43530	19401	3000001	5/8/2014	\$2,766.41	555170	9	MAJOR COUNTY CONSERVATION DISTRICT
43530	19401	3000001	5/8/2014	\$225.00	555170	92	MAJOR COUNTY CONSERVATION DISTRICT
43530	19401	3000001	5/8/2014	\$189.54	555170	20	MAJOR COUNTY CONSERVATION DISTRICT
43530	40000	3000001	5/8/2014	\$139.83	555170	86	MAJOR COUNTY CONSERVATION DISTRICT
43531	19401	3000001	5/8/2014	\$1,968.37	555170	9	WASHITA COUNTY CONSERVATION DISTRICT
43531	19401	3000001	5/8/2014	\$2,693.76	555170	11	WASHITA COUNTY CONSERVATION DISTRICT
43531	19401	3000001	5/8/2014	\$3,096.70	555170		WASHITA COUNTY CONSERVATION DISTRICT
43532	19401	3000001	5/8/2014	\$1,033.44	555170	12	NORTH FORK OF RED RIVER CONSERVATION

1940	oucher	Fund Class	Department	Date	Amount	Account	Payee
43532 19401 3000001 5/8/2014 \$1,750.00 55170 61 MORTH PORK OF RID RIVIRE CONSERVATION 43532 40000 3000001 5/8/2014 \$130.83 55170 8 MORTH PORK OF RID RIVIRE CONSERVATION 43533 19401 3000001 5/8/2014 \$2,91.37 3 CHIECTORIA CONSERVATION DISTRICT 20 43534 19401 3000001 5/8/2014 \$2,291.37 35170 8 CHIECTORIA CONSERVATION DISTRICT 20 43534 19401 3000001 5/8/2014 \$2,291.37 55170 8 CHIECTORIA CONSERVATION DISTRICT 20 43534 19401 3000001 5/8/2014 \$2,291.37 55170 8 CHIECTORIA CONSERVATION DISTRICT 20 43534 19401 3000001 5/8/2014 \$2,291.37 55170 4 CHIECTORIA CONSERVATION DISTRICT 20 43535 19401 3000001 5/8/2014 \$1,143.25 555170 8 CHIECTORIA COUNTY CONSERVATION DISTRICT 43535 19401 3000001 5/12/2014 \$2,351.18 555170 9 LIFERSSON COUNTY CONSERVATION DISTRICT 43536 19401 3000001 5/12/2014 \$3,500.00 55170 9 CHIECTORIA COUNTY CONSERVATION DISTRICT 43561 19401 3000001 5/12/2014 \$3,500.00 55170 9 LIFERSSON COUNTY CONSERVATION DISTRICT 43562 19401 3000001 5/12/2014 \$9,944 585170 9 LIFERSSON COUNTY CONSERVATION DISTRICT 43562 19401 3000001 5/12/2014 \$9,944 585170 9 LIFERSSON COUNTY CONSERVATION DISTRICT 43562 19401 3000001 5/12/2014 \$9,944 585170 9 LIFERSSON COUNTY CONSERVATION DISTRICT 43563 19401 3000001 5/12/2014 \$9,944 585170 9 LIFERSSON COUNTY CONSERVATION DISTRICT 43563 19401 3000001 5/12/2014 \$1,943.00 \$1,9				_	<u></u>		
43532 19401 3000001 5/8/2014 \$3.9.81 551.70 1 NORTH FORK OF RED RIVER CONSERVATION 43533 39401 3000001 5/8/2014 \$2.9.38 551.70 8 GENET FORK OF RED RIVER CONSERVATION 43533 19401 3000001 5/8/2014 \$2.90.77 5551.70 92 CHIECOTALI CONSERVATION DISTRICT #20 43534 19401 3000001 5/8/2014 \$2.301.87 5551.70 92 CHIECOTALI CONSERVATION DISTRICT #20 43534 19401 3000001 5/8/2014 \$2.301.87 5551.70 7 JEFFERSON COUNTY CONSERVATION DISTRICT #20 43535 19401 3000001 5/8/2014 \$2.301.87 5551.70 2 JEFFERSON COUNTY CONSERVATION DISTRICT #20 43535 19401 3000001 5/8/2014 \$1.143.25 5551.70 92 JEFFERSON COUNTY CONSERVATION DIST 43561 19401 3000001 5/12/2014 \$3.50.00 5551.70 92 JEFFERSON COUNTY CONSERVATION DIST 43561 19401 3000001 5/12/2014 \$3.50.00 5551.70 92 JEFFERSON COUNTY CONSERVATION DIST 43562 19401 3000001 5/12/2014 \$3.00.00 5551.70 92 JEFFERSON COUNTY CONSERVATION DIST 43562 19401 3000001 5/12/2014 \$3.00.00 5/1	43532	19401	3000001	5/8/2014	\$600.00	555170	92 NORTH FORK OF RED RIVER CONSERVATION
43532 40000 300001 5/8/2014 \$32.63 \$55170 86 NOKHI PORK OF RED RIVER CONSERVATION 43533 19901 3000001 5/8/2014 \$82.63 \$55170 86 CHECOTALI CONSERVATION DISTRICT 20 43534 19901 3000001 5/8/2014 \$2,170.77 \$55170 7 JEPFERSON COUNTY CONSERVATION DISTRICT 20 43534 19901 3000001 5/8/2014 \$3,391.37 \$55170 7 JEPFERSON COUNTY CONSERVATION DISTRICT 20 43536 19901 3000001 5/8/2014 \$3,391.37 \$55170 82 JEPFERSON COUNTY CONSERVATION DISTRICT 30 43536 19901 3000001 5/12/2014 \$3,351.18 555170 86 JEPFERSON COUNTY CONSERVATION DIST 43561 19901 3000001 5/12/2014 \$3,351.18 555170 86 JEPFERSON COUNTY CONSERVATION DIST 43561 19901 3000001 5/12/2014 \$59.00 555170 92 GREEK COUNTY CONSERVATION DIST 43562 19901 3000001 5/12/2014 \$59.00 555170 92 GREEK COUNTY CONSERVATION DIST 43562 19901 3000001 5/12/2014 \$59.40 555170 92 GREEK COUNTY CONSERVATION DIST 43562 19901 3000001 5/12/2014 \$59.44 555170 92 GREEK COUNTY CONSERVATION DISTRICT 43562 19901 3000001 5/12/2014 \$9.944 555170 92 GREEK COUNTY CONSERVATION DISTRICT 43562 19901 3000001 5/12/2014 \$9.944 555170 92 GREEK COUNTY CONSERVATION DISTRICT 43562 19901 3000001 5/12/2014 \$9.944 555170 92 GREEK COUNTY CONSERVATION DISTRICT 43562 19901 3000001 5/12/2014 \$9.945 555170 81 TATIMER COUNTY CONSERVATION DISTRICT 43562 19901 3000001 5/12/2014 \$13.93 555170 81 TATIMER COUNTY CONSERVATION DISTRICT 43563 19901 3000001 5/12/2014 \$13.93 555170 81 TATIMER COUNTY CONSERVATION DISTRICT 43563 19901 3000001 5/12/2014 \$13.93 555170 81 TATIMER COUNTY CONSERVATION DISTRICT 43563 19901 3000001 5/12/2014 \$13.93 555170 80 TATIMINA CONSERVATION DISTRICT 43563 19901 3000001 5/12/2014 \$19.552 555170 80 TATIMINA CONSERVATION DISTRICT 43563 19901 3000001 5/12/2014 \$19.552 555170 80 TATIMINA CONSERVATION DISTRICT 43565 1990	43532	19401	3000001	5/8/2014	\$1,750.00	555170	61 NORTH FORK OF RED RIVER CONSERVATION
43533 19401 3000001 5/8/2014 \$2.91570 \$3.0 (RECOTAL CONSERVATION DISTRICT 20	43532	19401	3000001	5/8/2014	\$2,081.70	555170	1 NORTH FORK OF RED RIVER CONSERVATION
43533 19401 3000001 5/8/2014 \$409.00 555170 74 DEPRESON COUNTY CONSERVATION DISTRICT 920	43532	40000	3000001	5/8/2014	\$139.83	555170	86 NORTH FORK OF RED RIVER CONSERVATION
43534 19401 3000001 5/8/2014 \$2,70.77 555170 25FFERSON COUNTY CONSERVATION DIST	43533	19401	3000001	5/8/2014	\$52.63	555170	93 CHECOTAH CONSERVATION DISTRICT #20
43534 19401 3000001 5/8/2014 \$2,391.37 \$55170 84. EPPERSON COUNTY CONSERVATION DIST		19401	3000001	* *	· · · · · · · · · · · · · · · · · · ·	555170	46 CHECOTAH CONSERVATION DISTRICT #20
43534 40000 3000001 5/8/2014 \$139.83 \$55170 \$4.DEPRESON COUNTY CONSERVATION DIST	43534	19401	3000001	5/8/2014	\$2,170.77	555170	7 JEFFERSON COUNTY CONSERVATION DIST
43551 19401 3000001 5/12/2014 \$3,143.25 555170 94_IEFFERSON COUNTY CONSERVATION DIST 43561 19401 3000001 5/12/2014 \$350.00 555170 92_GREER COUNTY CONSERVATION DIST 43561 19401 3000001 5/12/2014 \$350.00 555170 93_GREER COUNTY CONSERVATION DIST 43562 19401 3000001 5/12/2014 \$39.44 555170 93_GREER COUNTY CONSERVATION DIST 43562 19401 3000001 5/12/2014 \$39.44 555170 93_GREER COUNTY CONSERVATION DISTRICT 43562 19401 3000001 5/12/2014 \$39.45 555170 93_GREER COUNTY CONSERVATION DISTRICT 43562 19401 3000001 5/12/2014 \$30.89.39 555170 94_ITMER COUNTY CONSERVATION DISTRICT 43562 19401 3000001 5/12/2014 \$79.14 555170 94_ITMER COUNTY CONSERVATION DISTRICT 43562 19401 3000001 5/12/2014 \$79.14 555170 84_ITMER COUNTY CONSERVATION DISTRICT 43563 19401 3000001 5/12/2014 \$139.33 555170 84_ITMER COUNTY CONSERVATION DISTRICT 43563 19401 3000001 5/12/2014 \$119.33 555170 84_ITMER COUNTY CONSERVATION DISTRICT 43563 19401 3000001 5/12/2014 \$119.39 555170 84_ITMER COUNTY CONSERVATION DISTRICT 43563 19401 3000001 5/12/2014 \$119.57 555170 82_ITMER COUNTY CONSERVATION DISTRICT 43563 19401 3000001 5/12/2014 \$145.67 555170 82_ITMER COUNTY CONSERVATION DISTRICT 43563 19401 3000001 5/12/2014 \$165.27 555170 87_ITMER COUNTY CONSERVATION DISTRICT 43564 19401 3000001 5/12/2014 \$19.57.65 555170 93_ITMER COUNTY CONSERVATION DISTRICT 43565 19401 3000001 5/12/2014 \$19.57.65 555170 94_IMBROQUEC COUNTY CONSERVATION DISTRICT 43564 19401 3000001 5/12/2014 \$19.57.65 555170 94_IMBROQUEC COUNTY CONSERVATION DISTRICT 43565 19401 3000001 5/12/2014 \$19.57.65 555170 94_IMBROQUEC COUNTY CONSERVATION DISTRICT 43565 19401 3000001 5/12/2014 \$19.57.65 555170 94_IMBROQUEC COUNTY CONSERVATION DISTRICT 43565 19401 3000001 5/12/2014 \$19.57.65 5	43534	19401	3000001	5/8/2014	\$2,391.37	555170	2 JEFFERSON COUNTY CONSERVATION DIST
43561 19401 3000001 5/12/2014 \$3.55.1.18 SS5170 5 GREER COUNTY CONSERVATION DIST		40000	3000001	5/8/2014	\$139.83		e .
43561 19401 3000001 5/12/2014 \$59.00 \$55170 92 GREER COUNTY CONSERVATION DIST	43535	19401	3000001	5/8/2014		555170	94 JEFFERSON COUNTY CONSERVATION DIST
43561 19401 3000001 5/12/2014 \$1,011.91 555170 12 OREER COUNTY CONSERVATION DIST		19401	3000001	5/12/2014		555170	5 GREER COUNTY CONSERVATION DIST
43561 19401 3000001 5/12/2014 \$1,011.91 555170 79 LATIMER COUNTY CONSERVATION DISTRICT 43562 19401 3000001 5/12/2014 \$50.62 555170 79 LATIMER COUNTY CONSERVATION DISTRICT 43562 19401 3000001 5/12/2014 \$2,208.93 555170 99 LATIMER COUNTY CONSERVATION DISTRICT 43562 19401 3000001 5/12/2014 \$19.93 555170 91 LATIMER COUNTY CONSERVATION DISTRICT 43562 19401 3000001 5/12/2014 \$19.93 555170 81 LATIMER COUNTY CONSERVATION DISTRICT 43562 40000 3000001 5/12/2014 \$132.83 555170 86 LATIMER COUNTY CONSERVATION DISTRICT 43563 19401 3000001 5/12/2014 \$132.83 555170 86 LATIMER COUNTY CONSERVATION DISTRICT 43563 19401 3000001 5/12/2014 \$113.55 555170 86 TALIHINA CONSERVATION DISTRICT 43563 19401 3000001 5/12/2014 \$136.57 555170 80 TALIHINA CONSERVATION DISTRICT 43563 19401 3000001 5/12/2014 \$165.27 555170 80 TALIHINA CONSERVATION DISTRICT 43563 19401 3000001 5/12/2014 \$165.27 555170 80 TALIHINA CONSERVATION DISTRICT 43563 19401 3000001 5/12/2014 \$165.27 555170 80 TALIHINA CONSERVATION DISTRICT 43563 19401 3000001 5/12/2014 \$165.27 555170 80 TALIHINA CONSERVATION DISTRICT 43564 19401 3000001 5/12/2014 \$165.27 555170 80 TALIHINA CONSERVATION DISTRICT 43564 19401 3000001 5/12/2014 \$19.98 555170 80 TALIHINA CONSERVATION DISTRICT 43564 19401 3000001 5/12/2014 \$2,168.79 555170 80 MUSKOGEE COUNTY CONSERVATION DISTRICT 43565 19401 3000001 5/12/2014 \$2,168.79 555170 80 MUSKOGEE COUNTY CONSERVATION DISTRICT 43565 19401 3000001 5/12/2014 \$2,768.57 555170 50 CAGE COUNTY CONSERVATION DISTRICT 43565 19401 3000001 5/12/2014 \$2,768.57 555170 50 CAGE COUNTY CONSERVATION DISTRICT 43565 19401 3000001 5/12/2014 \$2,768.57 555170 50 CAGE COUNTY CONSERVATION DISTRICT 43566 19401 3000001 5/12/2014 \$2,768.57 555170 50 CAGE COUNTY CONSERVATION DISTRICT 43566 194		19401	3000001		\$350.00	555170	92 GREER COUNTY CONSERVATION DIST
43562 19401 3000001 5/12/2014 \$5.62 555170 79 LATIMER COUNTY CONSERVATION DISTRICT 43562 19401 3000001 5/12/2014 \$2,208.93 555170 91 LATIMER COUNTY CONSERVATION DISTRICT 43562 19401 3000001 5/12/2014 \$19.93 555170 81 LATIMER COUNTY CONSERVATION DISTRICT 43562 19401 3000001 5/12/2014 \$18.14 555170 81 LATIMER COUNTY CONSERVATION DISTRICT 43562 40000 3000001 5/12/2014 \$18.39.83 555170 81 LATIMER COUNTY CONSERVATION DISTRICT 43563 19401 3000001 5/12/2014 \$11.57 555170 81 LATIMER COUNTY CONSERVATION DISTRICT 43563 19401 3000001 5/12/2014 \$11.57 555170 84 LATIMER COUNTY CONSERVATION DISTRICT 43563 19401 3000001 5/12/2014 \$11.57 555170 85 TALHHINA CONSERVATION DISTRICT 43563 19401 3000001 5/12/2014 \$14.81 555170 80 TALHHINA CONSERVATION DISTRICT 43563 19401 3000001 5/12/2014 \$16.527 555170 85 TALHHINA CONSERVATION DISTRICT 43563 19401 3000001 5/12/2014 \$16.527 555170 85 TALHHINA CONSERVATION DISTRICT 43563 19401 3000001 5/12/2014 \$16.527 555170 85 TALHHINA CONSERVATION DISTRICT 43564 19401 3000001 5/12/2014 \$19.987.65 555170 85 TALHHINA CONSERVATION DISTRICT 43564 19401 3000001 5/12/2014 \$1.987.65 555170 80 TALHHINA CONSERVATION DISTRICT 43564 19401 3000001 5/12/2014 \$1.987.65 555170 90 MUSKOGEE COUNTY CONSERVATION DISTRICT 43565 19401 3000001 5/12/2014 \$2,163.79 555170 90 MUSKOGEE COUNTY CONSERVATION DISTRICT 43565 19401 3000001 5/12/2014 \$2,20.00 555170 90 MUSKOGEE COUNTY CONSERVATION DISTRICT 43565 19401 3000001 5/12/2014 \$2,50.00 555170 90 MUSKOGEE COUNTY CONSERVATION DISTRICT 43566 19401 3000001 5/12/2014 \$2,50.00 555170 90 MUSKOGEE COUNTY CONSERVATION DISTRICT 43566 19401 3000001 5/12/2014 \$2,50.00 555170 90 MUSKOGEE COUNTY CONSERVATION DISTRICT 43566 19401 3000001 5/12/2014 \$2,60.91 555170 90 MUSKOGEE COUNTY CONSERVATION			3000001				
43562 19401 3000001 5/12/2014 \$2,208.93 555170 91 LATIMER COUNTY CONSERVATION DISTRICT 43562 19401 3000001 5/12/2014 \$191.93 555170 81 LATIMER COUNTY CONSERVATION DISTRICT 43562 19401 3000001 5/12/2014 \$193.83 555170 81 LATIMER COUNTY CONSERVATION DISTRICT 43562 19401 3000001 5/12/2014 \$193.83 555170 82 LATIMER COUNTY CONSERVATION DISTRICT 43563 19401 3000001 5/12/2014 \$193.83 555170 86 LATIMER COUNTY CONSERVATION DISTRICT 43563 19401 3000001 5/12/2014 \$193.83 555170 86 LATIMER COUNTY CONSERVATION DISTRICT 43563 19401 3000001 5/12/2014 \$197.70 555170 80 TALIHINA CONSERVATION DISTRICT 43563 19401 3000001 5/12/2014 \$148.12 \$55170 80 TALIHINA CONSERVATION DISTRICT 43563 19401 3000001 5/12/2014 \$165.27 \$55170 80 TALIHINA CONSERVATION DISTRICT 43563 19401 3000001 5/12/2014 \$3,654.93 555170 80 TALIHINA CONSERVATION DISTRICT 43563 19401 3000001 5/12/2014 \$3,654.93 555170 80 TALIHINA CONSERVATION DISTRICT 43563 19401 3000001 5/12/2014 \$165.27 555170 80 TALIHINA CONSERVATION DISTRICT 43564 19401 3000001 5/12/2014 \$193.83 555170 80 TALIHINA CONSERVATION DISTRICT 43564 19401 3000001 5/12/2014 \$1,957.65 555170 80 TALIHINA CONSERVATION DISTRICT 43564 19401 3000001 5/12/2014 \$1,957.65 555170 80 TALIHINA CONSERVATION DISTRICT 43565 19401 3000001 5/12/2014 \$2,763.9 555170 80 TALIHINA CONSERVATION DISTRICT 43565 19401 3000001 5/12/2014 \$2,763.9 555170 80 TALIHINA CONSERVATION DISTRICT 43565 19401 3000001 5/12/2014 \$2,763.80 505170 90 QORGE COUNTY CONSERVATION DISTRICT 43565 19401 3000001 5/12/2014 \$2,763.80 505170 90 QORGE COUNTY CONSERVATION DISTRICT 43565 19401 3000001 5/12/2014 \$2,763.80 505170 90 QORGE COUNTY CONSERVATION DISTRICT 43566 19401 3000001 5/12/2014 \$2,502.00 555170 90 QORGE COUNTY CONSERVATION DISTRICT 43566 19401 300							
43562 19401 3000001 5/12/2014 \$2,208.93 555170 81 LATIMER COUNTY CONSERVATION DISTRICT 43562 19401 3000001 5/12/2014 \$78.14 555170 82 LATIMER COUNTY CONSERVATION DISTRICT 43562 40000 3000001 5/12/2014 \$139.83 555170 82 LATIMER COUNTY CONSERVATION DISTRICT 43563 19401 3000001 5/12/2014 \$139.83 555170 82 LATIMER COUNTY CONSERVATION DISTRICT 43563 19401 3000001 5/12/2014 \$131.57 555170 82 LATIMER COUNTY CONSERVATION DISTRICT 43563 19401 3000001 5/12/2014 \$79.70 \$55170 82 TALIHINA CONSERVATION DISTRICT 43563 19401 3000001 5/12/2014 \$148.12 555170 87 TALIHINA CONSERVATION DISTRICT 43563 19401 3000001 5/12/2014 \$36.54.93 555170 87 TALIHINA CONSERVATION DISTRICT 43563 19401 3000001 5/12/2014 \$36.54.93 555170 87 TALIHINA CONSERVATION DISTRICT 43563 19401 3000001 5/12/2014 \$34.65.755170 57 TALIHINA CONSERVATION DISTRICT 43563 40000 3000001 5/12/2014 \$34.65 555170 57 TALIHINA CONSERVATION DISTRICT 43564 19401 3000001 5/12/2014 \$1.987.65 555170 57 TALIHINA CONSERVATION DISTRICT 43564 19401 3000001 5/12/2014 \$1.987.65 555170 57 TALIHINA CONSERVATION DISTRICT 43565 19401 3000001 5/12/2014 \$2,163.79 555170 20 GAGE COUNTY CONSERVATION DISTRICT 43565 19401 3000001 5/12/2014 \$2,163.79 555170 20 GAGE COUNTY CONSERVATION DISTRICT 43565 19401 3000001 5/12/2014 \$2,000.00 555170 20 GAGE COUNTY CONSERVATION DISTRICT 43565 19401 3000001 5/12/2014 \$2,000.00 555170 20 GAGE COUNTY CONSERVATION DISTRICT 43565 19401 3000001 5/12/2014 \$2,000.00 555170 20 GAGE COUNTY CONSERVATION DISTRICT 43566 19401 3000001 5/12/2014 \$2,000.00 555170 20 GAGE COUNTY CONSERVATION DISTRICT 43566 19401 3000001 5/12/2014 \$3,000.00 5/12/2014 \$3,000.00 5/12/2014 \$3,000.00 5/12/2014 \$3,000.00 5/12/2014 \$3,000.00 5/12/2014 \$3,000.00 5/12/2014 \$3,000.00 5/12/2014 \$3,000.					•		
43562					•		
43562							
43562 40000 3000001 5/12/2014 \$139.83 555170 86 LATIMER COUNTY CONSERVATION DISTRICT 43563 19401 3000001 5/12/2014 \$111.57 555170 82 TALHINA CONSERVATION DISTRICT 43563 19401 3000001 5/12/2014 \$19.70 555170 82 TALHINA CONSERVATION DISTRICT 43563 19401 3000001 5/12/2014 \$19.70 555170 82 TALHINA CONSERVATION DISTRICT 43563 19401 3000001 5/12/2014 \$148.12 555170 87 TALHINA CONSERVATION DISTRICT 43563 19401 3000001 5/12/2014 \$148.12 555170 71 TALHINA CONSERVATION DISTRICT 43563 19401 3000001 5/12/2014 \$165.27 555170 72 TALHINA CONSERVATION DISTRICT 43563 19401 3000001 5/12/2014 \$149.68 555170 93 TALHINA CONSERVATION DISTRICT 43564 19401 3000001 5/12/2014 \$1,987.65 555170 94 MUSKOGEE COUNTY CONSERVATION DISTRICT 43564 19401 3000001 5/12/2014 \$1,987.65 555170 92 MUSKOGEE COUNTY CONSERVATION DISTRICT 43565 19401 3000001 5/12/2014 \$1,363.79 555170 10 MUSKOGEE COUNTY CONSERVATION DISTRICT 43565 19401 3000001 5/12/2014 \$2,163.79 555170 20 SAGE COUNTY CONSERVATION DISTRICT 43565 19401 3000001 5/12/2014 \$2,562.00 555170 20 GAGE COUNTY CONSERVATION DISTRICT 43565 19401 3000001 5/12/2014 \$2,502.00 555170 20 GAGE COUNTY CONSERVATION DISTRICT 43565 19401 3000001 5/12/2014 \$2,502.00 555170 20 GAGE COUNTY CONSERVATION DISTRICT 43565 19401 3000001 5/12/2014 \$2,502.00 555170 20 GAGE COUNTY CONSERVATION DISTRICT 43566 19401 3000001 5/12/2014 \$161.29 555170 71 GAGE COUNTY CONSERVATION DISTRICT 43566 19401 3000001 5/12/2014 \$162.90 555170 70 GAGE COUNTY CONSERVATION DISTRICT 43566 19401 3000001 5/12/2014 \$1,595 555170 70 GAGE COUNTY CONSERVATION DISTRICT 43566 19401 3000001 5/12/2014 \$1,595 555170 70 GAGE COUNTY CONSERVATION DISTRICT 43566 19401 3000001 5/12/2014 \$1,595 555170 70 GAGE COUNTY CONSERVATION DISTRICT 43567 19401 3000001 5/12					·		
43563 19401 3000001 5/12/2014 \$132.58 555170 84 TALIHINA CONSERVATION DISTRICT							
43563							
43563 19401 3000001 5/12/2014 \$79.70 555170 80 TALIHINA CONSERVATION DISTRICT 43563 19401 3000001 5/12/2014 \$148.12 555170 71 TALIHINA CONSERVATION DISTRICT 43563 19401 3000001 5/12/2014 \$165.27 555170 79 TALIHINA CONSERVATION DISTRICT 43563 19401 3000001 5/12/2014 \$165.27 555170 79 TALIHINA CONSERVATION DISTRICT 43563 40000 3000001 5/12/2014 \$194.68 555170 80 TALIHINA CONSERVATION DISTRICT 43564 19401 3000001 5/12/2014 \$1,957.65 555170 91 MUSKOGEE COUNTY CONSERVATION DISTRICT 43564 19401 3000001 5/12/2014 \$1,957.65 555170 91 MUSKOGEE COUNTY CONSERVATION DISTRICT 43564 19401 3000001 5/12/2014 \$2,163.79 555170 10 MUSKOGEE COUNTY CONSERVATION DISTRICT 43565 19401 3000001 5/12/2014 \$1,957.65 555170 20 OSAGE COUNTY CONSERVATION DISTRICT 43565 19401 3000001 5/12/2014 \$2,785.87 555170 20 OSAGE COUNTY CONSERVATION DISTRICT 43565 19401 3000001 5/12/2014 \$2,785.87 555170 20 OSAGE COUNTY CONSERVATION DISTRICT 43565 19401 3000001 5/12/2014 \$2,203.00 555170 50 OSAGE COUNTY CONSERVATION DISTRICT 43565 19401 3000001 5/12/2014 \$2,02.00 555170 50 OSAGE COUNTY CONSERVATION DISTRICT 43565 19401 3000001 5/12/2014 \$200.00 555170 50 OSAGE COUNTY CONSERVATION DISTRICT 43565 19401 3000001 5/12/2014 \$40.00 555170 50 OSAGE COUNTY CONSERVATION DISTRICT 43566 19401 3000001 5/12/2014 \$161.29 555170 50 OSAGE COUNTY CONSERVATION DISTRICT 43566 19401 3000001 5/12/2014 \$161.29 555170 50 OSAGE COUNTY CONSERVATION DISTRICT 43566 19401 3000001 5/12/2014 \$1,986.61 555170 50 UPPER WASHITA CONSERVATION DISTRICT 43666 19401 3000001 5/12/2014 \$1,986.61 555170 50 UPPER WASHITA CONSERVATION DISTRICT 43667 19401 3000001 5/12/2014 \$1,986.61 555170 50 UPPER WASHITA CONSERVATION DISTRICT 43667 19401 3000001 5/12/2014 \$1,986.61 555170 50 UPPER WASHITA CONSERVATION DIST							
43563 19401 3000001 5/12/2014 \$1.48.12 555170 71 TALIHINA CONSERVATION DISTRICT 43563 19401 3000001 5/12/2014 \$1.65.27 555170 75 TALIHINA CONSERVATION DISTRICT 43563 19401 3000001 5/12/2014 \$1.65.27 555170 79 TALIHINA CONSERVATION DISTRICT 43563 19401 3000001 5/12/2014 \$1.94.68 555170 93 TALIHINA CONSERVATION DISTRICT 43563 40000 3000001 5/12/2014 \$1.957.65 555170 93 TALIHINA CONSERVATION DISTRICT 43564 19401 3000001 5/12/2014 \$1.957.65 555170 94 MUSKOGEE COUNTY CONSERVATION DISTRICT 43564 19401 3000001 5/12/2014 \$2.163.79 555170 94 MUSKOGEE COUNTY CONSERVATION DISTRICT 43565 19401 3000001 5/12/2014 \$300.00 555170 92 MUSKOGEE COUNTY CONSERVATION DISTRICT 43565 19401 3000001 5/12/2014 \$2.765.87 555170 92 OSAGE COUNTY CONSERVATION DISTRICT 43565 19401 3000001 5/12/2014 \$2.765.87 555170 92 OSAGE COUNTY CONSERVATION DISTRICT 43565 19401 3000001 5/12/2014 \$2.760.00 555170 92 OSAGE COUNTY CONSERVATION DISTRICT 43565 19401 3000001 5/12/2014 \$2.60 555170 92 OSAGE COUNTY CONSERVATION DISTRICT 43565 19401 3000001 5/12/2014 \$161.29 555170 92 OSAGE COUNTY CONSERVATION DISTRICT 43565 19401 3000001 5/12/2014 \$161.29 555170 92 OSAGE COUNTY CONSERVATION DISTRICT 43566 19401 3000001 5/12/2014 \$162.00 555170 92 OSAGE COUNTY CONSERVATION DISTRICT 43566 19401 3000001 5/12/2014 \$162.00 555170 92 OSAGE COUNTY CONSERVATION DISTRICT 43566 19401 3000001 5/12/2014 \$162.00 555170 92 OSAGE COUNTY CONSERVATION DISTRICT 43566 19401 3000001 5/12/2014 \$162.00 555170 92 OSAGE COUNTY CONSERVATION DISTRICT 43566 19401 3000001 5/12/2014 \$162.00 555170 92 OSAGE COUNTY CONSERVATION DISTRICT 43566 19401 3000001 5/12/2014 \$162.00 \$3.00 \$3.00 \$3.00 \$3.00 \$3.00 \$3.00 \$3.00 \$3.00 \$3.00 \$3.00 \$3.00 \$3.00 \$3.00 \$3.00 \$3.00 \$3.00 \$3.00 \$3.00 \$3.00							
43563 19401 3000001 5/12/2014 \$3,654.93 555170 5 TALIHINA CONSERVATION DISTRICT 43563 19401 3000001 5/12/2014 \$165.27 555170 79 TALIHINA CONSERVATION DISTRICT 43563 19401 3000001 5/12/2014 \$19.83 555170 86 TALIHINA CONSERVATION DISTRICT 43564 19401 3000001 5/12/2014 \$1.987.65 555170 86 TALIHINA CONSERVATION DISTRICT 43564 19401 3000001 5/12/2014 \$1.987.65 555170 9 MUSKOGEE COUNTY CONSERVATION DISTRICT 43564 19401 3000001 5/12/2014 \$1.987.65 555170 9 MUSKOGEE COUNTY CONSERVATION DISTRICT 43565 19401 3000001 5/12/2014 \$300.00 555170 20 OSAGE COUNTY CONSERVATION DISTRICT 43565 19401 3000001 5/12/2014 \$2.785.87 555170 20 OSAGE COUNTY CONSERVATION DISTRICT 43565 19401 3000001 5/12/2014 \$2.502.00 555170 20 OSAGE COUNTY CONSERVATION DISTRICT 43565 19401 3000001 5/12/2014 \$2.502.00 555170 20 OSAGE COUNTY CONSERVATION DISTRICT 43565 19401 3000001 5/12/2014 \$2.502.00 555170 20 OSAGE COUNTY CONSERVATION DISTRICT 43565 19401 3000001 5/12/2014 \$2.000.00 555170 20 OSAGE COUNTY CONSERVATION DISTRICT 43565 19401 3000001 5/12/2014 \$40.00 555170 62 OSAGE COUNTY CONSERVATION DISTRICT 43565 19401 3000001 5/12/2014 \$161.29 555170 79 OSAGE COUNTY CONSERVATION DISTRICT 43566 19401 3000001 5/12/2014 \$161.29 555170 70 OSAGE COUNTY CONSERVATION DISTRICT 43566 19401 3000001 5/12/2014 \$151.29 555170 10 OSAGE COUNTY CONSERVATION DISTRICT 43566 19401 3000001 5/12/2014 \$3.003.77 555170 20 UPPER WASHITA CONSERVATION DISTRICT 43567 19401 3000001 5/12/2014 \$3.644.80 555170 20 UPPER WASHITA CONSERVATION DISTRICT 43567 19401 3000001 5/12/2014 \$2.698.21 555170 20 UPPER WASHITA CONSERVATION DISTRICT 43567 19401 3000001 5/12/2014 \$2.698.21 555170 20 UPPER WASHITA CONSERVATION DISTRICT 43567 19401 3000001 5/12/2014 \$2.698.21 555170 20 UPPER WASHITA CONSERVATION				, ,			
43563 19401 3000001 5/12/2014 \$165.27 555170 79 TALIHINA CONSERVATION DISTRICT 43563 19401 3000001 5/12/2014 \$139.83 555170 86 TALIHINA CONSERVATION DISTRICT 43564 19401 3000001 5/12/2014 \$1.957.65 555170 86 TALIHINA CONSERVATION DISTRICT 43564 19401 3000001 5/12/2014 \$1.957.65 555170 \$1 MUSKOGEE COUNTY CONSERVATION DISTRICT 43564 19401 3000001 5/12/2014 \$2.163.79 555170 20 MUSKOGEE COUNTY CONSERVATION DISTRICT 43565 19401 3000001 5/12/2014 \$15.95 555170 20 OSAGE COUNTY CONSERVATION DISTRICT 43565 19401 3000001 5/12/2014 \$2.785.87 555170 20 OSAGE COUNTY CONSERVATION DISTRICT 43565 19401 3000001 5/12/2014 \$2.502.00 555170 20 OSAGE COUNTY CONSERVATION DISTRICT 43565 19401 3000001 5/12/2014 \$2.00.20 555170 20 OSAGE COUNTY CONSERVATION DISTRICT 43565 19401 3000001 5/12/2014 \$2.00.20 555170 20 OSAGE COUNTY CONSERVATION DISTRICT 43565 19401 3000001 5/12/2014 \$2.00.20 555170 20 OSAGE COUNTY CONSERVATION DISTRICT 43565 19401 3000001 5/12/2014 \$40.00 555170 20 OSAGE COUNTY CONSERVATION DISTRICT 43565 19401 3000001 5/12/2014 \$40.00 555170 70 OSAGE COUNTY CONSERVATION DISTRICT 43566 19401 3000001 5/12/2014 \$152.60 555170 70 OSAGE COUNTY CONSERVATION DISTRICT 43566 19401 3000001 5/12/2014 \$152.60 555170 70 OSAGE COUNTY CONSERVATION DISTRICT 43566 19401 3000001 5/12/2014 \$3.00375 555170 50 UPPER WASHITA CONSERVATION DISTRICT 43566 19401 3000001 5/12/2014 \$3.00375 555170 50 UPPER WASHITA CONSERVATION DISTRICT 43567 19401 3000001 5/12/2014 \$3.944.80 555170 70 UPPER WASHITA CONSERVATION DISTRICT 43567 19401 3000001 5/12/2014 \$139.83 555170 80 UPPER WASHITA CONSERVATION DISTRICT 43568 19401 3000001 5/12/2014 \$193.83 555170 80 UPPER WASHITA CONSERVATION DISTRICT 43568 19401 3000001 5/12/2014 \$2.556.79 555170 90 UPPER WASHITA CONSERVATION DI							
43563 19401 3000001 5/12/2014 \$94.68 555170 93 TALIHINA CONSERVATION DISTRICT							
43563 40000 3000001 5/12/2014 \$139.83 555170 86 TALHINA CONSERVATION DISTRICT 43564 19401 3000001 5/12/2014 \$1,957.65 555170 9 MUSKOGEE COUNTY CONSERVATION DISTRICT 43564 19401 3000001 5/12/2014 \$300.00 555170 92 MUSKOGEE COUNTY CONSERVATION DISTRICT 43565 19401 3000001 5/12/2014 \$15.95 555170 92 MUSKOGEE COUNTY CONSERVATION DISTRICT 43565 19401 3000001 5/12/2014 \$2,785.87 555170 92 MUSKOGEE COUNTY CONSERVATION DISTRICT 43565 19401 3000001 5/12/2014 \$2,785.87 555170 92 MUSKOGEE COUNTY CONSERVATION DISTRICT 43565 19401 3000001 5/12/2014 \$2,502.0 555170 50 SAGE COUNTY CONSERVATION DISTRICT 43565 19401 3000001 5/12/2014 \$2,502.0 555170 50 SAGE COUNTY CONSERVATION DISTRICT 43565 19401 3000001 5/12/2014 \$40.00 555170 92 OSAGE COUNTY CONSERVATION DISTRICT 43565 19401 3000001 5/12/2014 \$40.00 555170 92 OSAGE COUNTY CONSERVATION DISTRICT 43565 19401 3000001 5/12/2014 \$461.29 555170 70 OSAGE COUNTY CONSERVATION DISTRICT 43566 19401 3000001 5/12/2014 \$152.60 555170 71 OSAGE COUNTY CONSERVATION DISTRICT 43566 19401 3000001 5/12/2014 \$1,598.61 555170 71 OSAGE COUNTY CONSERVATION DISTRICT 43566 19401 3000001 5/12/2014 \$1,598.61 555170 71 OSAGE COUNTY CONSERVATION DISTRICT 43567 19401 3000001 5/12/2014 \$1,598.61 555170 72 UPPER WASHITA CONSERVATION DISTRICT 43567 19401 3000001 5/12/2014 \$2,698.21 555170 2 UPPER WASHITA CONSERVATION DISTRICT 43567 19401 3000001 5/12/2014 \$1,998.61 555170 72 UPPER WASHITA CONSERVATION DISTRICT 43567 19401 3000001 5/12/2014 \$1,998.61 555170 72 UPPER WASHITA CONSERVATION DISTRICT 43567 19401 3000001 5/12/2014 \$1,998.61 555170 72 UPPER WASHITA CONSERVATION DISTRICT 43568 19401 3000001 5/12/2014 \$49.67 555170 72 UPPER WASHITA CONSERVATION DISTRICT 43568 19401 3000001 5/12/2014 \$2,566.79 555170 72 UPPER WASHIT				, .	·		
43564 19401 3000001 5/12/2014 \$1,9\$7.65 555170 9 MUSKOGEE COUNTY CONSERVATION DISTRICT							
43564 19401 3000001 5/12/2014 \$2,163.79 555170 1 MUSKOGEE COUNTY CONSERVATION DISTRICT 43564 19401 3000001 5/12/2014 \$300.00 555170 92 MUSKOGEE COUNTY CONSERVATION DISTRICT 43565 19401 3000001 5/12/2014 \$2,785.87 555170 2 OSAGE COUNTY CONSERVATION DISTRICT 43565 19401 3000001 5/12/2014 \$2,502.00 555170 2 OSAGE COUNTY CONSERVATION DISTRICT 43565 19401 3000001 5/12/2014 \$2,502.00 555170 5 OSAGE COUNTY CONSERVATION DISTRICT 43565 19401 3000001 5/12/2014 \$2,0000 \$55170 5 OSAGE COUNTY CONSERVATION DISTRICT 43565 19401 3000001 5/12/2014 \$40.00 555170 62 OSAGE COUNTY CONSERVATION DISTRICT 43565 19401 3000001 5/12/2014 \$161.29 555170 79 OSAGE COUNTY CONSERVATION DISTRICT 43566 19401 3000001 5/12/2014 \$161.29 555170 79 OSAGE COUNTY CONSERVATION DISTRICT 43566 19401 3000001 5/12/2014 \$1,598.61 555170 5 UPPER WASHITA CONSERVATION DISTRICT 43566 19401 3000001 5/12/2014 \$1,598.61 555170 5 UPPER WASHITA CONSERVATION DISTRICT 43566 19401 3000001 5/12/2014 \$3,444.80 555170 94 UPPER WASHITA CONSERVATION DISTRICT 43567 19401 3000001 5/12/2014 \$3,444.80 555170 94 UPPER WASHITA CONSERVATION DISTRICT 43567 19401 3000001 5/12/2014 \$139.79 555170 71 JOHNSTON COUNTY CONSERVATION DIST 43567 19401 3000001 5/12/2014 \$139.79 555170 73 JOHNSTON COUNTY CONSERVATION DIST 43567 19401 3000001 5/12/2014 \$149.67 555170 73 JOHNSTON COUNTY CONSERVATION DIST 43568 19401 3000001 5/12/2014 \$104.63 555170 79 JOHNSTON COUNTY CONSERVATION DIST 43568 19401 3000001 5/12/2014 \$104.63 555170 79 JOHNSTON COUNTY CONSERVATION DISTRICT 43568 19401 3000001 5/12/2014 \$2.500 555170 94 MURRAY COUNTY CONSERVATION DISTRICT 43568 19401 3000001 5/12/2014 \$2.500 555170 94 MURRAY COUNTY CONSERVATION DISTRICT 43568 19401 3000001 5/12/2014 \$2.550.79 555170 94 MURRAY COUNTY CONSERVATIO							
43564 19401 3000001 5/12/2014 \$300.00 555170 92 MUSKOGEE COUNTY CONSERVATION DISTRICT 43565 19401 3000001 5/12/2014 \$15.95 555170 20 OSAGE COUNTY CONSERVATION DISTRICT 43565 19401 3000001 5/12/2014 \$2,785.87 555170 20 OSAGE COUNTY CONSERVATION DISTRICT 43565 19401 3000001 5/12/2014 \$200.00 555170 50 OSAGE COUNTY CONSERVATION DISTRICT 43565 19401 3000001 5/12/2014 \$40.00 555170 90 OSAGE COUNTY CONSERVATION DISTRICT 43565 19401 3000001 5/12/2014 \$161.29 555170 79 OSAGE COUNTY CONSERVATION DISTRICT 43565 19401 3000001 5/12/2014 \$152.60 555170 71 OSAGE COUNTY CONSERVATION DISTRICT 43566 19401 3000001 5/12/2014 \$1,598.61 555170 71 OSAGE COUNTY CONSERVATION DISTRICT 43566 19401 3000001 5/12/2014 \$1,598.61 555170 71 UPPER WASHITA CONSERVATION DISTRICT 43567 194				•			
43565 19401 3000001 \$/12/2014 \$15.95 555170 20 OSAGE COUNTY CONSERVATION DISTRICT 43565 19401 3000001 \$/12/2014 \$2,785.87 555170 2 OSAGE COUNTY CONSERVATION DISTRICT 43565 19401 3000001 \$/12/2014 \$2,502.00 555170 5 OSAGE COUNTY CONSERVATION DISTRICT 43565 19401 3000001 \$/12/2014 \$40.00 555170 62 OSAGE COUNTY CONSERVATION DISTRICT 43565 19401 3000001 \$/12/2014 \$40.00 555170 79 OSAGE COUNTY CONSERVATION DISTRICT 43565 19401 3000001 \$/12/2014 \$161.29 555170 79 OSAGE COUNTY CONSERVATION DISTRICT 43565 19401 3000001 \$/12/2014 \$152.60 555170 71 OSAGE COUNTY CONSERVATION DISTRICT 43566 19401 3000001 \$/12/2014 \$1,598.61 555170 5 UPPER WASHITA CONSERVATION DISTRICT 43566 19401 3000001 \$/12/2014 \$1,598.61 555170 5 UPPER WASHITA CONSERVATION DISTRICT 43567 19401 <td></td> <td></td> <td></td> <td>· ·</td> <td></td> <td></td> <td></td>				· ·			
43565 19401 3000001 5/12/2014 \$2,785.87 555170 2 OSAGE COUNTY CONSERVATION DISTRICT 43565 19401 3000001 5/12/2014 \$2,502.00 555170 5 OSAGE COUNTY CONSERVATION DISTRICT 43565 19401 3000001 5/12/2014 \$200.00 555170 62 OSAGE COUNTY CONSERVATION DISTRICT 43565 19401 3000001 5/12/2014 \$161.29 555170 62 OSAGE COUNTY CONSERVATION DISTRICT 43565 19401 3000001 5/12/2014 \$152.60 555170 71 OSAGE COUNTY CONSERVATION DISTRICT 43566 19401 3000001 5/12/2014 \$1,598.61 555170 71 OSAGE COUNTY CONSERVATION DISTRICT 43566 19401 3000001 5/12/2014 \$1,598.61 555170 71 UPPER WASHITA CONSERVATION DISTRICT 43566 19401 3000001 5/12/2014 \$1,598.61 555170 94 UPPER WASHITA CONSERVATION DISTRICT 43567 19401 3000001 5/12/2014 \$2,698.21 555170 71 JOHNSTON COUNTY CONSERVATION DIST 43567							
43565 19401 3000001 5/12/2014 \$2,502.00 555170 5 OSAGE COUNTY CONSERVATION DISTRICT 43565 19401 3000001 5/12/2014 \$200.00 555170 92 OSAGE COUNTY CONSERVATION DISTRICT 43565 19401 3000001 5/12/2014 \$40.00 555170 62 OSAGE COUNTY CONSERVATION DISTRICT 43565 19401 3000001 5/12/2014 \$152.60 555170 70 OSAGE COUNTY CONSERVATION DISTRICT 43565 19401 3000001 5/12/2014 \$152.60 555170 71 OSAGE COUNTY CONSERVATION DISTRICT 43566 19401 3000001 5/12/2014 \$3,003.77 555170 50 UPPER WASHITA CONSERVATION DISTRICT 43566 19401 3000001 5/12/2014 \$1,598.61 555170 94 UPPER WASHITA CONSERVATION DISTRICT 43567 19401 3000001 5/12/2014 \$3,444.80 555170 94 UPPER WASHITA CONSERVATION DIST 43567 19401 3000001 5/12/2014 \$139.79 555170 71 JOHNSTON COUNTY CONSERVATION DIST 43567 19401 </td <td></td> <td></td> <td></td> <td></td> <td></td> <td></td> <td></td>							
43565 19401 3000001 5/12/2014 \$200.00 555170 92 OSAGE COUNTY CONSERVATION DISTRICT 43565 19401 3000001 5/12/2014 \$40.00 555170 62 OSAGE COUNTY CONSERVATION DISTRICT 43565 19401 3000001 5/12/2014 \$161.29 555170 79 OSAGE COUNTY CONSERVATION DISTRICT 43565 19401 3000001 5/12/2014 \$152.60 555170 71 OSAGE COUNTY CONSERVATION DISTRICT 43566 19401 3000001 5/12/2014 \$1,598.61 555170 50 UPPER WASHITA CONSERVATION DISTRICT 43566 19401 3000001 5/12/2014 \$1,598.61 555170 92 UPPER WASHITA CONSERVATION DISTRICT 43566 19401 3000001 5/12/2014 \$1,598.61 555170 92 UPPER WASHITA CONSERVATION DISTRICT 43567 19401 3000001 5/12/2014 \$2,698.21 555170 92 UPPER WASHITA CONSERVATION DIST 43567 19401 3000001 5/12/2014 \$139.79 555170 71 JOHNSTON COUNTY CONSERVATION DIST 43567 19401							
43565 19401 3000001 5/12/2014 \$40.00 555170 62 OSAGE COUNTY CONSERVATION DISTRICT 43565 19401 3000001 5/12/2014 \$161.29 555170 79 OSAGE COUNTY CONSERVATION DISTRICT 43565 19401 3000001 5/12/2014 \$152.60 555170 71 OSAGE COUNTY CONSERVATION DISTRICT 43566 19401 3000001 5/12/2014 \$3,003.77 555170 5 UPPER WASHITA CONSERVATION DISTRICT 43566 19401 3000001 5/12/2014 \$1,598.61 555170 9 UPPER WASHITA CONSERVATION DISTRICT 43566 19401 3000001 5/12/2014 \$3,444.80 555170 9 UPPER WASHITA CONSERVATION DISTRICT 43567 19401 3000001 5/12/2014 \$2,598.21 555170 9 UPPER WASHITA CONSERVATION DIST 43567 19401 3000001 5/12/2014 \$139.79 555170 71 JOHNSTON COUNTY CONSERVATION DIST 43567 19401 3000001 5/12/2014 \$49.67 555170 93 JOHNSTON COUNTY CONSERVATION DIST 43568 19401					• •		
43565 19401 3000001 5/12/2014 \$161.29 555170 79 OSAGE COUNTY CONSERVATION DISTRICT 43565 19401 3000001 5/12/2014 \$152.60 555170 71 OSAGE COUNTY CONSERVATION DISTRICT 43566 19401 3000001 5/12/2014 \$3,003.77 555170 5 UPPER WASHITA CONSERVATION DISTRICT 43566 19401 3000001 5/12/2014 \$3,444.80 555170 94 UPPER WASHITA CONSERVATION DISTRICT 43566 19401 3000001 5/12/2014 \$3,444.80 555170 94 UPPER WASHITA CONSERVATION DISTRICT 43567 19401 3000001 5/12/2014 \$2,698.21 555170 2 JOHNSTON COUNTY CONSERVATION DIST 43567 19401 3000001 5/12/2014 \$139.79 555170 71 JOHNSTON COUNTY CONSERVATION DIST 43567 19401 3000001 5/12/2014 \$49.67 555170 93 JOHNSTON COUNTY CONSERVATION DIST 43567 19401 3000001 5/12/2014 \$139.83 555170 79 JOHNSTON COUNTY CONSERVATION DISTRICT 43568 194							
43565 19401 3000001 5/12/2014 \$152.60 555170 71 OSAGE COUNTY CONSERVATION DISTRICT 43566 19401 3000001 5/12/2014 \$3,003.77 555170 5 UPPER WASHITA CONSERVATION DISTRICT 43566 19401 3000001 5/12/2014 \$1,598.61 555170 12 UPPER WASHITA CONSERVATION DISTRICT 43566 19401 3000001 5/12/2014 \$3,444.80 555170 94 UPPER WASHITA CONSERVATION DISTRICT 43567 19401 3000001 5/12/2014 \$139.79 555170 2 JOHNSTON COUNTY CONSERVATION DIST 43567 19401 3000001 5/12/2014 \$139.79 555170 71 JOHNSTON COUNTY CONSERVATION DIST 43567 19401 3000001 5/12/2014 \$49.67 555170 93 JOHNSTON COUNTY CONSERVATION DIST 43567 19401 3000001 5/12/2014 \$139.83 555170 93 JOHNSTON COUNTY CONSERVATION DIST 43568 19401 3000001 5/12/2014 \$139.83 555170 93 MURRAY COUNTY CONSERVATION DISTRICT 43568 19401 <td></td> <td></td> <td></td> <td></td> <td></td> <td></td> <td></td>							
43566 19401 3000001 5/12/2014 \$3,003.77 555170 5 UPPER WASHITA CONSERVATION DISTRICT 43566 19401 3000001 5/12/2014 \$1,598.61 555170 12 UPPER WASHITA CONSERVATION DISTRICT 43566 19401 3000001 5/12/2014 \$3,444.80 555170 94 UPPER WASHITA CONSERVATION DISTRICT 43567 19401 3000001 5/12/2014 \$2,698.21 555170 2 JOHNSTON COUNTY CONSERVATION DIST 43567 19401 3000001 5/12/2014 \$139.79 555170 71 JOHNSTON COUNTY CONSERVATION DIST 43567 19401 3000001 5/12/2014 \$49.67 555170 93 JOHNSTON COUNTY CONSERVATION DIST 43567 19401 3000001 5/12/2014 \$104.63 555170 79 JOHNSTON COUNTY CONSERVATION DIST 43567 40000 3000001 5/12/2014 \$139.83 555170 86 JOHNSTON COUNTY CONSERVATION DIST 43568 19401 3000001 5/12/2014 \$96.61 555170 93 MURRAY COUNTY CONSERVATION DISTRICT 43568 19401 3000001 5/12/2014 \$20.40 555170 71 MURRAY COUNTY CONSERVATION DISTRICT 43568 19401 3000001 5/12/2014 \$25.00 555170 92 MURRAY COUNTY CONSERVATION DISTRICT 43568 19401 3000001 5/12/2014 \$25.00 555170 2 MURRAY COUNTY CONSERVATION DISTRICT 43568 19401 3000001 5/12/2014 \$2,556.79 555170 2 MURRAY COUNTY CONSERVATION DISTRICT 43568 19401 3000001 5/12/2014 \$2,555.199 555170 6 MURRAY COUNTY CONSERVATION DISTRICT 43568 19401 3000001 5/12/2014 \$2,555.199 555170 6 MURRAY COUNTY CONSERVATION DISTRICT 43568 19401 3000001 5/12/2014 \$2,555.199 555170 6 MURRAY COUNTY CONSERVATION DISTRICT 43568 19401 3000001 5/12/2014 \$2,555.199 555170 6 MURRAY COUNTY CONSERVATION DISTRICT 43568 19401 3000001 5/12/2014 \$2,555.199 555170 6 MURRAY COUNTY CONSERVATION DISTRICT 43568 40000 3000001 5/12/2014 \$73.56 555170 20 MURRAY COUNTY CONSERVATION DISTRICT							
43566 19401 3000001 5/12/2014 \$1,598.61 555170 12 UPPER WASHITA CONSERVATION DISTRICT 43566 19401 3000001 5/12/2014 \$3,444.80 555170 94 UPPER WASHITA CONSERVATION DISTRICT 43567 19401 3000001 5/12/2014 \$2,698.21 555170 2 JOHNSTON COUNTY CONSERVATION DIST 43567 19401 3000001 5/12/2014 \$139.79 555170 71 JOHNSTON COUNTY CONSERVATION DIST 43567 19401 3000001 5/12/2014 \$49.67 555170 93 JOHNSTON COUNTY CONSERVATION DIST 43567 19401 3000001 5/12/2014 \$104.63 555170 79 JOHNSTON COUNTY CONSERVATION DIST 43567 40000 3000001 5/12/2014 \$139.83 555170 86 JOHNSTON COUNTY CONSERVATION DIST 43568 19401 3000001 5/12/2014 \$96.61 555170 93 MURRAY COUNTY CONSERVATION DISTRICT 43568 19401 3000001 5/12/2014 \$20.40 555170 71 MURRAY COUNTY CONSERVATION DISTRICT 43568 19401 3000001 5/12/2014 \$25.00 555170 92 MURRAY COUNTY CONSERVATION DISTRICT 43568 19401 3000001 5/12/2014 \$2,556.79 555170 2 MURRAY COUNTY CONSERVATION DISTRICT 43568 19401 3000001 5/12/2014 \$2,556.79 555170 6 MURRAY COUNTY CONSERVATION DISTRICT 43568 19401 3000001 5/12/2014 \$2,556.79 555170 2 MURRAY COUNTY CONSERVATION DISTRICT 43568 19401 3000001 5/12/2014 \$2,556.79 555170 2 MURRAY COUNTY CONSERVATION DISTRICT 43568 19401 3000001 5/12/2014 \$2,556.79 555170 6 MURRAY COUNTY CONSERVATION DISTRICT 43568 19401 3000001 5/12/2014 \$2,556.79 555170 20 MURRAY COUNTY CONSERVATION DISTRICT 43568 40000 3000001 5/12/2014 \$139.83 555170 86 MURRAY COUNTY CONSERVATION DISTRICT							
43566 19401 3000001 5/12/2014 \$3,444.80 555170 94 UPPER WASHITA CONSERVATION DISTRICT 43567 19401 3000001 5/12/2014 \$2,698.21 555170 2 JOHNSTON COUNTY CONSERVATION DIST 43567 19401 3000001 5/12/2014 \$139.79 555170 71 JOHNSTON COUNTY CONSERVATION DIST 43567 19401 3000001 5/12/2014 \$104.63 555170 93 JOHNSTON COUNTY CONSERVATION DIST 43567 19401 3000001 5/12/2014 \$104.63 555170 79 JOHNSTON COUNTY CONSERVATION DIST 43568 19401 3000001 5/12/2014 \$139.83 555170 86 JOHNSTON COUNTY CONSERVATION DISTRICT 43568 19401 3000001 5/12/2014 \$96.61 555170 93 MURRAY COUNTY CONSERVATION DISTRICT 43568 19401 3000001 5/12/2014 \$20.40 555170 92 MURRAY COUNTY CONSERVATION DISTRICT 43568 19401 3000001 5/12/2014 \$2,556.79 555170 2 MURRAY COUNTY CONSERVATION DISTRICT 43568 19401 3000001 5/12/2014 \$2,551.99 555170 6 MURRAY C					•		
43567 19401 3000001 5/12/2014 \$2,698.21 555170 2 JOHNSTON COUNTY CONSERVATION DIST 43567 19401 3000001 5/12/2014 \$139.79 555170 71 JOHNSTON COUNTY CONSERVATION DIST 43567 19401 3000001 5/12/2014 \$49.67 555170 79 JOHNSTON COUNTY CONSERVATION DIST 43567 19401 3000001 5/12/2014 \$139.83 555170 79 JOHNSTON COUNTY CONSERVATION DIST 43568 19401 3000001 5/12/2014 \$139.83 555170 93 MURRAY COUNTY CONSERVATION DISTRICT 43568 19401 3000001 5/12/2014 \$20.40 555170 71 MURRAY COUNTY CONSERVATION DISTRICT 43568 19401 3000001 5/12/2014 \$25.00 555170 92 MURRAY COUNTY CONSERVATION DISTRICT 43568 19401 3000001 5/12/2014 \$2,556.79 555170 2 MURRAY COUNTY CONSERVATION DISTRICT 43568 19401 3000001 5/12/2014 \$2,551.99 555170 6 MURRAY COUNTY CONSERVATION DISTRICT 43568 19401							
43567 19401 3000001 5/12/2014 \$139.79 555170 71 JOHNSTON COUNTY CONSERVATION DIST 43567 19401 3000001 5/12/2014 \$49.67 555170 93 JOHNSTON COUNTY CONSERVATION DIST 43567 19401 3000001 5/12/2014 \$104.63 555170 79 JOHNSTON COUNTY CONSERVATION DIST 43568 19401 3000001 5/12/2014 \$139.83 555170 86 JOHNSTON COUNTY CONSERVATION DIST 43568 19401 3000001 5/12/2014 \$96.61 555170 93 MURRAY COUNTY CONSERVATION DISTRICT 43568 19401 3000001 5/12/2014 \$20.40 555170 71 MURRAY COUNTY CONSERVATION DISTRICT 43568 19401 3000001 5/12/2014 \$25.00 555170 2 MURRAY COUNTY CONSERVATION DISTRICT 43568 19401 3000001 5/12/2014 \$2,556.79 555170 6 MURRAY COUNTY CONSERVATION DISTRICT 43568 19401 3000001 5/12/2014 \$2,551.99 555170 20 MURRAY COUNTY CONSERVATION DISTRICT 43568 19401			3000001	· ·	\$2,698.21		
43567 19401 3000001 5/12/2014 \$104.63 555170 79 JOHNSTON COUNTY CONSERVATION DIST 43567 40000 3000001 5/12/2014 \$139.83 555170 86 JOHNSTON COUNTY CONSERVATION DIST 43568 19401 3000001 5/12/2014 \$96.61 555170 93 MURRAY COUNTY CONSERVATION DISTRICT 43568 19401 3000001 5/12/2014 \$20.40 555170 92 MURRAY COUNTY CONSERVATION DISTRICT 43568 19401 3000001 5/12/2014 \$2,556.79 555170 2 MURRAY COUNTY CONSERVATION DISTRICT 43568 19401 3000001 5/12/2014 \$2,551.99 555170 6 MURRAY COUNTY CONSERVATION DISTRICT 43568 19401 3000001 5/12/2014 \$73.56 555170 20 MURRAY COUNTY CONSERVATION DISTRICT 43568 40000 3000001 5/12/2014 \$139.83 555170 86 MURRAY COUNTY CONSERVATION DISTRICT	43567	19401	3000001			555170	71 JOHNSTON COUNTY CONSERVATION DIST
43567 19401 3000001 5/12/2014 \$104.63 555170 79 JOHNSTON COUNTY CONSERVATION DIST 43567 40000 3000001 5/12/2014 \$139.83 555170 86 JOHNSTON COUNTY CONSERVATION DIST 43568 19401 3000001 5/12/2014 \$96.61 555170 93 MURRAY COUNTY CONSERVATION DISTRICT 43568 19401 3000001 5/12/2014 \$20.40 555170 92 MURRAY COUNTY CONSERVATION DISTRICT 43568 19401 3000001 5/12/2014 \$2,556.79 555170 2 MURRAY COUNTY CONSERVATION DISTRICT 43568 19401 3000001 5/12/2014 \$2,551.99 555170 6 MURRAY COUNTY CONSERVATION DISTRICT 43568 19401 3000001 5/12/2014 \$73.56 555170 20 MURRAY COUNTY CONSERVATION DISTRICT 43568 40000 3000001 5/12/2014 \$139.83 555170 86 MURRAY COUNTY CONSERVATION DISTRICT	43567	19401	3000001	5/12/2014	\$49.67	555170	93 JOHNSTON COUNTY CONSERVATION DIST
43568 19401 3000001 5/12/2014 \$96.61 555170 93 MURRAY COUNTY CONSERVATION DISTRICT 43568 19401 3000001 5/12/2014 \$20.40 555170 71 MURRAY COUNTY CONSERVATION DISTRICT 43568 19401 3000001 5/12/2014 \$25.00 555170 92 MURRAY COUNTY CONSERVATION DISTRICT 43568 19401 3000001 5/12/2014 \$2,556.79 555170 2 MURRAY COUNTY CONSERVATION DISTRICT 43568 19401 3000001 5/12/2014 \$73.56 555170 20 MURRAY COUNTY CONSERVATION DISTRICT 43568 40000 3000001 5/12/2014 \$139.83 555170 86 MURRAY COUNTY CONSERVATION DISTRICT	43567	19401	3000001	5/12/2014	\$104.63	555170	79 JOHNSTON COUNTY CONSERVATION DIST
43568 19401 3000001 5/12/2014 \$20.40 555170 71 MURRAY COUNTY CONSERVATION DISTRICT 43568 19401 3000001 5/12/2014 \$25.00 555170 92 MURRAY COUNTY CONSERVATION DISTRICT 43568 19401 3000001 5/12/2014 \$2,556.79 555170 2 MURRAY COUNTY CONSERVATION DISTRICT 43568 19401 3000001 5/12/2014 \$2,551.99 555170 6 MURRAY COUNTY CONSERVATION DISTRICT 43568 19401 3000001 5/12/2014 \$73.56 555170 20 MURRAY COUNTY CONSERVATION DISTRICT 43568 40000 3000001 5/12/2014 \$139.83 555170 86 MURRAY COUNTY CONSERVATION DISTRICT	43567	40000	3000001		\$139.83	555170	86 JOHNSTON COUNTY CONSERVATION DIST
43568 19401 3000001 5/12/2014 \$20.40 555170 71 MURRAY COUNTY CONSERVATION DISTRICT 43568 19401 3000001 5/12/2014 \$25.00 555170 92 MURRAY COUNTY CONSERVATION DISTRICT 43568 19401 3000001 5/12/2014 \$2,556.79 555170 2 MURRAY COUNTY CONSERVATION DISTRICT 43568 19401 3000001 5/12/2014 \$2,556.79 555170 6 MURRAY COUNTY CONSERVATION DISTRICT 43568 19401 3000001 5/12/2014 \$73.56 555170 20 MURRAY COUNTY CONSERVATION DISTRICT 43568 40000 3000001 5/12/2014 \$139.83 555170 86 MURRAY COUNTY CONSERVATION DISTRICT		1 94 01	3000001	5/12/2014	\$96.61	555170	93 MURRAY COUNTY CONSERVATION DISTRICT
43568 19401 3000001 5/12/2014 \$2,556.79 555170 2 MURRAY COUNTY CONSERVATION DISTRICT 43568 19401 3000001 5/12/2014 \$2,551.99 555170 6 MURRAY COUNTY CONSERVATION DISTRICT 43568 19401 3000001 5/12/2014 \$73.56 555170 20 MURRAY COUNTY CONSERVATION DISTRICT 43568 40000 3000001 5/12/2014 \$139.83 555170 86 MURRAY COUNTY CONSERVATION DISTRICT	43568		3000001		\$20.40	555170	71 MURRAY COUNTY CONSERVATION DISTRICT
43568 19401 3000001 5/12/2014 \$2,551.99 555170 6 MURRAY COUNTY CONSERVATION DISTRICT 43568 19401 3000001 5/12/2014 \$73.56 555170 20 MURRAY COUNTY CONSERVATION DISTRICT 43568 40000 3000001 5/12/2014 \$139.83 555170 86 MURRAY COUNTY CONSERVATION DISTRICT	43568	19401	3000001	5/12/2014	\$25.00	555170	92 MURRAY COUNTY CONSERVATION DISTRICT
43568 19401 3000001 5/12/2014 \$73.56 555170 20 MURRAY COUNTY CONSERVATION DISTRICT 43568 40000 3000001 5/12/2014 \$139.83 555170 86 MURRAY COUNTY CONSERVATION DISTRICT	43568	19401	3000001	5/12/2014	\$2,556.79	555170	2 MURRAY COUNTY CONSERVATION DISTRICT
43568 40000 3000001 5/12/2014 \$139.83 555170 86 MURRAY COUNTY CONSERVATION DISTRICT	43568	19401	3000001	5/12/2014	\$2,551.99	555170	6 MURRAY COUNTY CONSERVATION DISTRICT
	43568	19401	3000001	5/12/2014	\$73.56	555170	20 MURRAY COUNTY CONSERVATION DISTRICT
43569 19401 3000001 5/12/2014 \$825.73 555170 24 COMANCHE COUNTY CONSERVATION DISTRICT	43568	40000	3000001	5/12/2014	\$139.83	555170	86 MURRAY COUNTY CONSERVATION DISTRICT
	43569	19401	3000001	5/12/2014	\$825.73	555170	24 COMANCHE COUNTY CONSERVATION DISTRICT

oucher	Fund Class	Department	Date	Amount	Account	Payee
43569	19401	3000001	5/12/2014	\$2,740.80	555170	5 COMANCHE COUNTY CONSERVATION DISTRICT
43569	19401	3000001	5/12/2014	\$88.12		71 COMANCHE COUNTY CONSERVATION DISTRICT
43569	19401	3000001	5/12/2014	\$2,396.29	555170	1 COMANCHE COUNTY CONSERVATION DISTRICT
43569	19401	3000001	5/12/2014	\$90.57		93 COMANCHE COUNTY CONSERVATION DISTRICT
43570	19401	3000001	5/12/2014	\$1,706.11	555170	9 WOODS COUNTY CONSERVATION DISTRICT
43570	19401	3000001	5/12/2014	\$675.00		92 WOODS COUNTY CONSERVATION DISTRICT
43572	19401	3000001	5/12/2014	\$67.64		24 PAWNEE COUNTY CONSERVATION DISTRICT
43572	19401	3000001	5/12/2014	\$106.89		93 PAWNEE COUNTY CONSERVATION DISTRICT
43572	19401	3000001	5/12/2014	\$35.00	555170	71 PAWNEE COUNTY CONSERVATION DISTRICT
43572	19401	3000001	5/12/2014	\$51.85	555170	20 PAWNEE COUNTY CONSERVATION DISTRICT
43572	19401	3000001	5/12/2014	\$430.60	555170	12 PAWNEE COUNTY CONSERVATION DISTRICT
43572	19401	3000001	5/12/2014	\$56.00	555170	69 PAWNEE COUNTY CONSERVATION DISTRICT
43572	19401	3000001	5/12/2014	\$2,340.61	555170	1 PAWNEE COUNTY CONSERVATION DISTRICT
43573	19401	3000001	5/12/2014	\$325.00	555170	92 EAST WOODS COUNTY CONSERVATION DIST
43573	19401	3000001	5/12/2014	\$269.13	555170	94 EAST WOODS COUNTY CONSERVATION DIST
43573	19401	3000001	5/12/2014	\$2,454.02	555170	1 EAST WOODS COUNTY CONSERVATION DIST
43574	19401	3000001	5/12/2014	\$2,13 4 .43	555170	1 TEXAS COUNTY CONSERVATION DISTRICT
43574	19401	3000001	5/12/2014	\$325.00	555170	92 TEXAS COUNTY CONSERVATION DISTRICT
43574	19401	3000001	5/12/2014	\$144.40		30 TEXAS COUNTY CONSERVATION DISTRICT
43574	19401	3000001	5/12/2014	\$127.48		93 TEXAS COUNTY CONSERVATION DISTRICT
43574	19401	3000001	5/12/2014	\$35.00		70 TEXAS COUNTY CONSERVATION DISTRICT
43574	19401	3000001	5/12/2014	\$206.90		71 TEXAS COUNTY CONSERVATION DISTRICT
43575	19401	3000001	5/12/2014	\$59.50		83 CANEY VALLEY CONSERVATION DISTRICT
43575 43575	19401	3000001	5/12/2014	\$2,022.22	555170	1 CANEY VALLEY CONSERVATION DISTRICT
43575	19401 19401	3000001 3000001	5/12/2014 5/12/2014	\$119.77 \$341.36		20 CANEY VALLEY CONSERVATION DISTRICT
43575	19401	3000001	5/12/2014	\$64.85		69 CANEY VALLEY CONSERVATION DISTRICT 71 CANEY VALLEY CONSERVATION DISTRICT
43575	19401	3000001	5/12/2014	\$197.06		24 CANEY VALLEY CONSERVATION DISTRICT
43575	19401	3000001	5/12/2014	\$95.00		72 CANEY VALLEY CONSERVATION DISTRICT
43575	40000	3000001	5/12/2014	\$139,83		86 CANEY VALLEY CONSERVATION DISTRICT
43576	19401	3000001	5/12/2014	\$2,819.42	555170	5 LOGAN COUNTY CONSERVATION DISTRICT
43576	19401	3000001	5/12/2014	\$99.88		71 LOGAN COUNTY CONSERVATION DISTRICT
43576	19401	3000001	5/12/2014	\$1,938.52	555170	
43576	19401	3000001	5/12/2014	\$53.96	555170	24 LOGAN COUNTY CONSERVATION DISTRICT
43576	19401	3000001	5/12/2014	\$300.00		92 LOGAN COUNTY CONSERVATION DISTRICT
43577	19401	3000001	5/12/2014	\$2,380.09		5 PAYNE COUNTY CONSERVATION DISTRICT
43577	19401	3000001	5/12/2014	\$165.40	555170	71 PAYNE COUNTY CONSERVATION DISTRICT
43577	19401	3000001	5/12/2014	\$211.89	555170	60 PAYNE COUNTY CONSERVATION DISTRICT
43577	19401	3000001	5/12/2014	\$602.84	555170	12 PAYNE COUNTY CONSERVATION DISTRICT
43577	40000	3000001	5/12/2014	\$290.28	555170	88 PAYNE COUNTY CONSERVATION DISTRICT
43594	19401	3000001	5/13/2014	\$1,414.52	555170	12 DEWEY COUNTY CONSERVATION DISTRICT
43594	19401	3000001	5/13/2014	\$28.45	555170	20 DEWEY COUNTY CONSERVATION DISTRICT
43594	19401	3000001	5/13/2014	\$327.80	555170	93 DEWEY COUNTY CONSERVATION DISTRICT
43594	19401	3000001	5/13/2014	\$163.20	555170	24 DEWEY COUNTY CONSERVATION DISTRICT
43594	19401	3000001	5/13/2014	\$2,320.51		2 DEWEY COUNTY CONSERVATION DISTRICT
43594	19401	3000001	5/13/2014	\$217.39		72 DEWEY COUNTY CONSERVATION DISTRICT
43594	40000	3000001	5/13/2014	\$139.83		86 DEWEY COUNTY CONSERVATION DISTRICT
43595	19401	3000001	5/13/2014	\$2,966.84	555170	
43595	19401	3000001	5/13/2014	\$2,152.53	555170	
43596	19401	3000001	5/13/2014	\$2,121.01	555170	
43596	19401	3000001	5/13/2014	\$5.51		69 TULSA COUNTY CONSERVATION DISTRICT
43596	19401	3000001	5/13/2014	\$494.07	555170	
43596	19401	3000001	5/13/2014	\$393.52		93 TULSA COUNTY CONSERVATION DISTRICT
43596	19401	3000001	5/13/2014	\$1,043.12	555170	95 TULSA COUNTY CONSERVATION DISTRICT

'oucher	Fund Class	Department	Date	Amount	Account	Payee
43596	19401	3000001	5/13/2014	\$25.00	555170	92 TULSA COUNTY CONSERVATION DISTRICT
43597	19401	3000001	5/13/2014	\$2,222.82	555170	2 OKLAHOMA COUNTY CONSERVATION DISTRICT
43597	19401	3000001	5/13/2014	\$60.35	555170	71 OKLAHOMA COUNTY CONSERVATION DISTRICT
43597	19401	3000001	5/13/2014	\$2,088.93	555170	12 OKLAHOMA COUNTY CONSERVATION DISTRICT
43597	19401	3000001	5/13/2014	\$43.28	555170	93 OKLAHOMA COUNTY CONSERVATION DISTRICT
43597	40000	3000001	5/13/2014	\$139.83	555170	86 OKLAHOMA COUNTY CONSERVATION DISTRICT
43598	19401	3000001	5/13/2014	\$85.31	555170	79 NOWATA COUNTY CONSERVATION DISTRICT
43598	19401	3000001	5/13/2014	\$184.80	555170	69 NOWATA COUNTY CONSERVATION DISTRICT
43598	19401	3000001	5/13/2014	\$659.36	555170	12 NOWATA COUNTY CONSERVATION DISTRICT
43598	19401	3000001	5/13/2014	\$57.07	555170	93 NOWATA COUNTY CONSERVATION DISTRICT
43598	19401	3000001	5/13/2014	\$89.41	555170	71 NOWATA COUNTY CONSERVATION DISTRICT
43598	19401	3000001	5/13/2014	\$2,914.33	555170	5 NOWATA COUNTY CONSERVATION DISTRICT
43598	40000	3000001	5/13/2014	\$139.83	555170	86 NOWATA COUNTY CONSERVATION DISTRICT
43600	19401	3000001	5/13/2014	\$2,636.75	555170	1 ROGERS COUNTY CONSERVATION DISTRICT
43600	19401	3000001	5/13/2014	\$3,780.25	555170	11 ROGERS COUNTY CONSERVATION DISTRICT
43600	19401	3000001	5/13/2014	\$2,611.50	555170	12 ROGERS COUNTY CONSERVATION DISTRICT
43600	19401	3000001	5/13/2014	\$898.20	555170	24 ROGERS COUNTY CONSERVATION DISTRICT
43600	19401	3000001	5/13/2014	\$211.70	555170	93 ROGERS COUNTY CONSERVATION DISTRICT
43600	19401	3000001	5/13/2014	\$240.73	555170	79 ROGERS COUNTY CONSERVATION DISTRICT
43600	19401	3000001	5/13/2014	\$56.81		71 ROGERS COUNTY CONSERVATION DISTRICT
43600	40000	3000001	5/13/2014	\$139.83		86 ROGERS COUNTY CONSERVATION DISTRICT
43612	19401	3000001	5/15/2014	\$2,783.06	555170	2 NOBLE COUNTY CONSERVATION DISTRICT
43612	19401	3000001	5/15/2014	\$171.11		93 NOBLE COUNTY CONSERVATION DISTRICT
43612	19401	3000001	5/15/2014	\$1,365.36	555170	9 NOBLE COUNTY CONSERVATION DISTRICT
43613	19401	3000001	5/15/2014	\$3,289.72	555170	5 PITTSBURG COUNTY CONSERVATION DISTRICT
43613	19401	3000001	5/15/2014	\$2,055.56	555170	1 PITTSBURG COUNTY CONSERVATION DISTRICT
43613	19401	3000001	5/15/2014	\$312.19		12 PITTSBURG COUNTY CONSERVATION DISTRICT
43613	40000	3000001	5/15/2014	\$139.83		86 PITTSBURG COUNTY CONSERVATION DISTRICT
43614	19401	3000001	5/15/2014	\$2,430.20	555170	5 HARMON COUNTY CONSERVATION DISTRICT
43614	19401	3000001	5/15/2014	\$97.50		73 HARMON COUNTY CONSERVATION DISTRICT
43614	19401	3000001	5/15/2014	\$107.71		71 HARMON COUNTY CONSERVATION DISTRICT
43614	19401	3000001	5/15/2014	\$8.01		26 HARMON COUNTY CONSERVATION DISTRICT
43614	19401	3000001	5/15/2014	\$2,164.37	555170	1 HARMON COUNTY CONSERVATION DISTRICT
43628	19401	3000001	5/15/2014	\$108.19		93 DEER CREEK CONSERVATION DISTRICT
43628	19401	3000001	5/15/2014	\$2,137.87		11 DEER CREEK CONSERVATION DISTRICT
43628	19401	3000001	5/15/2014	\$2,529.59	555170	5 DEER CREEK CONSERVATION DISTRICT
43629	19401	3000001	5/15/2014	\$12.25		20 LOVE COUNTY CONSERVATION DISTRICT
43629	19401	3000001	5/15/2014	\$2,356.78 \$70.10		
43629	19401	3000001	5/15/2014	\$70.10		93 LOVE COUNTY CONSERVATION DISTRICT
43629	19401	3000001	5/15/2014	\$3,152.96	555170	
43629	19401	3000001	5/15/2014	\$37.57		71 LOVE COUNTY CONSERVATION DISTRICT
43629	19401	3000001	5/15/2014	\$22.40		69 LOVE COUNTY CONSERVATION DISTRICT
43629	40000	3000001	5/15/2014	<u>\$139.83</u>	999170	86 LOVE COUNTY CONSERVATION DISTRICT
				\$239,812.24	Field Ser	vices

\$239,812.24 Field Services

Conservation Education

43527	19401	3000004	5/7/2014	\$167.31	522130	AUTHORITY ORDER-PCARD
TUU41	17701	JUUUUUT	0/1/2017	ΨΙΟΛΙΟΙ	322130	MOTHORITI ORDER ORDE

pucher	Fund Class	Department	Date	Amount	Account	Payee
District Se	rvices	•				
43430	19401	3000005	4/25/2014	\$184.00	521120	KNAUF OWEN LISA R
43502	40000	3000005	5/6/2014	\$549.99	535180	OKLAHOMA STATE UNIVERSITY
43527	19401	3000005	5/7/2014	\$166.00	522130	AUTHORITY ORDER-PCARD
				\$899.99	District S	ervices
Abandone	i Mine Land	l Reclamatio	on.			
42480	40000	4000007	E / 1 / 0 0 1 &	\$74.5E0.00	F4F110	WWW INVOATIONAL LLO
43482	40000	4000005	5/1/2014	\$74,552.20	545110	WW EXCAVATING LLC
43527 43587	40000 40000	4000005	5/7/2014 5/13/2014	\$406.98 \$40.00	536140	AUTHORITY ORDER-PCARD 88 ROGERS COUNTY CONSERVATION DISTRICT
43611	40000	4000005 4000005	5/13/2014	\$6,042.95		99 ROGERS COUNTY CONSERVATION DISTRICT
				\$01.040.10	A bandon	ed Mine Land Reclamation
				ф61,0 4 2.13 1	abunuone	zu mine Lana Reciumation
Water Qua	lity					
43423	40000	5000001	4/25/2014	\$19.35	536140	EUREKA WATER COMPANY
43425	19401	5000001	4/30/2014	\$4,334.58	532140	OFFICE OF MANAGEMENT & ENTERPRISE SVCS
43425	40000	5000001	4/30/2014	\$7,589.79	532140	OFFICE OF MANAGEMENT & ENTERPRISE SVCS
43448	19401	5000001	4/29/2014	\$3,680.00	515290	NORTHEASTERN STATE UNIVERSITY
43452	40000	5000001	4/29/2014	\$56.00	521120	LEACH JR. JAMES H
43452	40000	5000001	4/29/2014	\$92.00	521230	LEACH JR. JAMES H
43478	40000	5000001	4/30/2014	\$4,735.50	532110	JIM PARRACK
43491	40000	5000001	5/6/2014	\$69.00	521120	MOORE JR. LEONARD I
43499	40000	5000001	5/6/2014	\$20.85	536140	EUREKA WATER COMPANY
43500	19401	5000001	5/7/2014	\$350.00		88 CREEK COUNTY CONSERVATION DISTRICT
43500	40000	5000001	5/7/2014	\$1,022.58		88 CREEK COUNTY CONSERVATION DISTRICT
43504	40000	5000001	5/6/2014	\$101.53	545110	OKLAHOMA STATE UNIVERSITY
43527	19401	5000001	5/7/2014	\$166.00	522130	AUTHORITY ORDER-PCARD
43527	40000	5000001	5/7/2014	\$1,228.07	522130	AUTHORITY ORDER-PCARD
43527	40000	5000001	5/7/2014	\$49.00	531120	AUTHORITY ORDER-PCARD
43527	40000	5000001	5/7/2014	\$225.00	531160	AUTHORITY ORDER-PCARD
43527	19401	5000001	5/7/2014	\$453.00	533100	AUTHORITY ORDER-PCARD
43527	19401	5000001	5/7/2014	\$136.48	535120	AUTHORITY ORDER POARD
43527	40000	5000001	5/7/2014 5/7/2014	\$205.78	536140	AUTHORITY ORDER-PCARD AUTHORITY ORDER-PCARD
43527 43527	40000 19401	5000001 5000001	5/7/2014	\$240.19 \$560.52	536140 537170	AUTHORITY ORDER-PCARD
43527	40000	5000001	5/7/2014	\$20.79	537170	AUTHORITY ORDER-PCARD
43527	19401	5000001	5/7/2014	\$499.33	537170	AUTHORITY ORDER-PCARD
43527	40000	5000001	5/7/2014	\$146.60	537210	AUTHORITY ORDER-PCARD
43527	40000	5000001	5/7/2014	\$829.97	537310	AUTHORITY ORDER-PCARD
43579	40000	5000001	5/13/2014	\$177.50	521230	DAY STACEY B
43580	40000	5000001	5/13/2014	\$177.50 \$177.50	521230	KLOXIN GREGORY A
43580	40000	5000001	5/13/2014	\$57.96	521250	KLOXIN GREGORY A
43582	40000	5000001	5/13/2014	\$252.00	521230	LEMMON JEAN R
43582	40000	5000001	5/13/2014	\$35.00	521240	LEMMON JEAN R
43582	40000	5000001	5/13/2014	\$25.00	521250	LEMMON JEAN R
43584	40000	5000001	5/13/2014	\$23.00 \$177.50	521230	SPINNER KARLA A
43585	40000	5000001	5/13/2014	\$52.66	521110	SCOTT GREGORY FISHER
43589	19401	5000001	5/13/2014	\$350.00		88 CREEK COUNTY CONSERVATION DISTRICT
43589	40000	5000001	5/13/2014	\$1,022.60		88 CREEK COUNTY CONSERVATION DISTRICT

oucher	Fund Class	Department	Date	Amount	Account	Payee
43591	40000	5000001	5/13/2014	\$12,328.42	545110	OKLAHOMA STATE UNIVERSITY
43604	40000	5000001	5/14/2014	\$161.00	521120	CHEADLE CHERYL L
43604	40000	5000001	5/14/2014	\$77.00	521150	CHEADLE CHERYL L
43605	40000	5000001	5/14/2014	\$46.00	521120	SHAW KIMBERLY R
43605	40000	5000001	5/14/2014	\$252.00	521130	SHAW KIMBERLY R
43605	40000	5000001	5/14/2014	\$50.00	521150	SHAW KIMBERLY R
43606	40000	5000001	5/14/2014	\$69.00	521120	CARTER NATHAN R
43606	40000	5000001	5/14/2014	\$4.92	521140	CARTER NATHAN R
43607	40000	5000001	5/14/2014	\$69.00	521120	LAMB JEANETTE M
43607	40000	5000001	5/14/2014	\$28.18	521140	LAMB JEANETTE M
43608	40000	5000001	5/14/2014	\$181.00	521120	CHEADLE CHERYL L
43609	40000	5000001	5/14/2014	\$600.00	555170	88 ADAIR COUNTY CONSERVATION DISTRICT #67
43610	40000	5000001	5/14/2014	\$200.00	555170	NORTH CADDO CONSERVATION DISTRICT

\$43,226.15 Water Quality

${\bf Cost\ Share\ -\ Locally\ Led}$

43412	25000	5000004	4/24/2014	\$2,000.00	554230 28 DAVID PITTMAN
43413	25000	5000004	4/24/2014	\$960.90	554230 13 CAROLYN F LEACH
43413	25000	5000004	4/24/2014	\$67.32	554230 23 CAROLYN F LEACH
43414	25000	5000004	4/24/2014	\$1,250.00	554230 1 ELIZABETH KRIEBEL
43415	25000	5000004	4/24/2014	\$1,500.00	554230 11 FEARL RAY
43416	25000	5000004	4/24/2014	\$1,997.29	554230 28 ROBERT GREGORY
43417	25000	5000004	4/24/2014	\$2,000.00	554230 1 JIMMY R WALKER
43418	25000	5000004	4/24/2014	\$1,917.50	554230 21 RONALD D THOMPSON
43419	25000	5000004	4/24/2014	\$861.10	554230 5 JESSIE W ANDERSON
43420	25000	5000004	4/24/2014	\$1,687.50	554230 11 DUANE STEVENS
43431	25000	5000004	4/28/2014	\$1,917.50	554230 21 WILLIAM KIRKWOOD
43442	25000	5000004	4/29/2014	\$580.00	554230 13 JEFF BAUMANN
43443	25000	5000004	4/29/2014	\$2,280.62	554230 13 LARRY MEYERS
43444	25000	5000004	4/29/2014	\$2,000.00	554230 5 THOMAS WARTICK
43445	25000	5000004	4/29/2014	\$2,500.00	554230 21 GORDON SCOTT KENNEDY
43446	25000	5000004	4/29/2014	\$2,500.00	554230 21 WAYNE L HAZELBAKER
43447	25000	5000004	4/29/2014	\$1,529.73	554230 1 GARY BERG
43449	25000	5000004	4/29/2014	\$2,000.00	554230 1 FAIRLAND TIRE & AUTO
43450	25000	5000004	4/29/2014	\$1,000.00	554230 28 FRANK R VASQUEZ
43462	25000	5000004	5/1/2014	\$1,333.00	554230 1 JOE W FRY JR
43463	25000	5000004	4/30/2014	\$1,333.00	554230 1 A E TONY NICHOLS
43464	25000	5000004	4/30/2014	\$1,500.00	554230 11 OXLEY CATTLE LLC
43465	25000	5000004	4/30/2014	\$2,000.00	554230 21 MIKE D MCGUIRE
43466	25000	5000004	4/30/2014	\$1,630.21	554230 17 DEE BOWEN
43467	25000	5000004	4/30/2014	\$1,687.50	554230 11 TERI PATCHELL
43468	25000	5000004	4/30/2014	\$3,000.00	554230 28 DAVID BURNS
43469	25000	5000004	4/30/2014	\$3,000.00	554230 28 LANDRETH 2006 REVOCABLE TRUST
43470	25000	5000004	4/30/2014	\$286.55	554230 11 ELISABETH MURPHY
43470	25000	5000004	4/30/2014	\$200.00	554230 26 ELISABETH MURPHY
43471	25000	5000004	4/30/2014	\$2,095.20	554230 28 ROGER BROWN
43472	25000	5000004	4/30/2014	\$3,293.40	554230 28 BILL ROSER
43473	25000	5000004	4/30/2014	\$8,102.46	554230 11 DAVID SMITH
43474	25000	5000004	4/30/2014	\$259.71	554230 11 NANCY PERMETTER
43474	25000	5000004	4/30/2014	\$2,237.15	554230 1 NANCY PERMETTER
43475	25000	5000004	4/30/2014	\$1,000.00	554230 1 KAY W NANTZ
43476	25000	5000004	4/30/2014	\$1,269.09	554230 25 NICHOLAS GIFT

oucher	Fund Class	Department	Date	Amount	Account	Payee
43485	25000	5000004	5/6/2014	\$574.00		11 ALEXANDER DRUMMOND
43485	25000	5000004	5/6/2014	\$676.00		26 ALEXANDER DRUMMOND
43486	25000	5000004	5/6/2014	\$1,000.00		20 MARY KATHERINE BAUMAN
43487	25000	5000004	5/6/2014	\$1,000.00	554230	1 JONATHAN A MILLARR
43516	25000	5000004	5/7/2014	\$1,000.00		28 WILLIAM HUGHES COLLIER
43517	25000	5000004	5/7/2014	\$2,645.46	554230	1 JOE A JETER
43517	25000	5000004	5/7/2014	\$354.54	554230	5 JOE A JETER
43518	25000	5000004	5/7/2014	\$2,294.25	554230	21 DON ADAMS
43519	25000	5000004	5/7/2014	\$3,000.00	554230	28 MIKE WAGONER
43520	25000	5000004	5/7/2014	\$1,013.26	554230	1 JULIA M BURNS
43521	25000	5000004	5/7/2014	\$2,000.00	554230	21 DAVID WILSON
43522	25000	5000004	5/7/2014	\$2,448.75	554230	21 ROBERT T HEDGES
43523	25000	5000004	5/7/2014	\$2,000.00	554230	21 BILLY A BROADBENT
43544	25000	5000004	5/8/2014	\$1,800.00	554230	11 DAVID TOHO
43546	25000	5000004	5/8/2014	\$472.86	554230	1 JESSE FERRIS
43553	25000	5000004	5/12/2014	\$1,863.75	554230	1 JACK R CRISSUP
43554	25000	5000004	5/12/2014	\$1,500.00	554230	28 GARY DONER
43555	25000	5000004	5/12/2014	\$640.00	554230	28 AULGUR JAMES V
43556	25000	5000004	5/12/2014	\$2,500.00	554230	23 ROY W COOK
43557	25000	5000004	5/12/2014	\$1,500.00	554230	21 JANET L BLACKMAN
43558	25000	5000004	5/12/2014	\$2,236.32	554230	23 ROY W COOK
43559	25000	5000004	5/12/2014	\$2,123.40	554230	21 BRANDI MILLAR
43581	25000	5000004	5/13/2014	\$1,500.00	554230	1 TERRY COURTNEY
43583	25000	5000004	5/13/2014	\$2,000.00	554230	1 DIRK PERRIN
43590	25000	5000004	5/13/2014	\$2,000.00	554230	1 ALAN BURRIS
43615	25000	5000004	5/15/2014	\$51.22	554230	17 DAVID FINE
43616	25000	5000004	5/15/2014	\$2,000.00	554230	1 LEO J BLUBAUGH
43617	25000	5000004	5/15/2014	\$1,597.92	554230	1 ANTHONY E JOHNSON
43618	25000	5000004	5/15/2014	\$784.95	554230	9 WENDELL SMITH
43618	25000	5000004	5/15/2014	\$58,30	554230	26 WENDELL SMITH
43621	25000	5000004	5/15/2014	\$1,917.50	554230	21 CAROLYN COOPER
43622	25000	5000004	5/15/2014	\$1,188.18	554230	1 ROY PROVENCE
43623	25000	5000004	5/15/2014	\$1,500.00	554230	1 DARYL STAFFORD
43624	25000	5000004	5/15/2014	\$5,000.00	554230	28 MICHAEL O CAREY
				\$119,017.39	Cost Shai	re - Locally Led

Cost Share - Priority Watershed

43428	40000	5000006	4/25/2014	\$4,744.52	554230 13 JERRY F REED AND DONNA'S REED
43428	40000	5000006	4/25/2014	\$1,071.06	554230 23 JERRY F REED AND DONNA S REED
43428	40000	5000006	4/25/2014	\$4,338.72	554230 5 JERRY F REED AND DONNA S REED
43429	40000	5000012	4/25/2014	\$463.65	554230 22 MAX WALLACE
43429	40000	5000012	4/25/2014	\$265.60	554230 23 MAX WALLACE
43429	40000	5000012	4/25/2014	\$684.16	554230 14 MAX WALLACE
43429	40000	5000012	4/25/2014	\$2,889.38	554230 5 MAX WALLACE
43488	40000	5000011	5/6/2014	\$6,550.14	554230 23 H & M FARMS
43488	40000	5000011	5/6/2014	\$1,935.36	554230 5 H & M FARMS
43538	40000	5000011	5/8/2014	\$1,298.85	554230 22 SAM AMOS
43538	40000	5000011	5/8/2014	\$2,406.98	554230 13 SAM AMOS
43538	40000	5000011	5/8/2014	\$350.40	554230 56 SAM AMOS
43538	40000	5000011	5/8/2014	\$1,527.66	554230 5 SAM AMOS
43538	40000	5000011	5/8/2014	\$3,061.40	554230 21 SAM AMOS
43539	40000	5000006	5/8/2014	\$4,581.00	554230 34 DAVID WOFFORD

	Fund Class	Department	Date	Amount	Account	Payee
43540	40000	5000006	5/8/2014	\$11,652.00	554230	34 BAIRDS FARMS
43541	40000	5000006	5/8/2014	\$684.00	554230	34 JESSIE CURTIS
43542	40000	5000006	5/8/2014	\$4,014.00	554230	34 KAREN HOBBS
43543	40000	5000006	5/8/2014	\$528.00	554230	34 STEWARDSHIP ENTERPRISE LLC
43560	40000	5000011	5/12/2014	\$1,113.52	554230	22 LOWELL WOOD
43560	40000	5000011	5/12/2014	\$1,787.04	554230	23 LOWELL WOOD
43560	40000	5000011	5/12/2014	\$1,380.22	554230	13 LOWELL WOOD
43586	40000	5000009	5/13/2014	\$10,244.00	554230	39 KENNETH SMITH
43588	40000	5000009	5/13/2014	<u>\$998.68</u>	554230	26 JERRY STEVE HOUSE
				\$68,570.34	Cost Sha	re - Priority Watershed
arbon Se	equestration					
43527	25000	5000013	5/7/2014	\$83.00	522130	AUTHORITY ORDER-PCARD
REP						
43425	25000	5000014	4/30/2014	\$1,021.20	532140	OFFICE OF MANAGEMENT & ENTERPRISE SVCS
D Data	Processing					
						AL OFFICE OF MANY OFFICE A SUPERIOR OF THE
43285	40000	8800010	5/6/2014	\$4,112.46	515370	11 OFFICE OF MANAGEMENT & ENTERPRISE SVCS
43285 43421	40000 40000	8800010 8800010	5/6/2014 4/24/2014	\$4,112.46 \$6.26		11 OFFICE OF MANAGEMENT & ENTERPRISE SVCS 21 AT&T CORPORATION
			• •		531130	
43421	40000	8800010	4/24/2014	\$6.26	531130 531130	21 AT&T CORPORATION
43421 43440	40000 40000	8800010 8800010	4/24/2014 4/30/2014	\$6.26 \$89.82	531130 531130 531130	21 AT&T CORPORATION 21 AT&T CORPORATION
43421 43440 43441	40000 40000 40000	8800010 8800010 8800010	4/24/2014 4/30/2014 4/30/2014	\$6.26 \$89.82 \$144.51	531130 531130 531130 531130	21 AT&T CORPORATION 21 AT&T CORPORATION 21 AT&T CORPORATION
43421 43440 43441 43479	40000 40000 40000 40000	8800010 8800010 8800010 8800010	4/24/2014 4/30/2014 4/30/2014 5/1/2014	\$6.26 \$89.82 \$144.51 \$501.63	531130 531130 531130 531130 531130	21 AT&T CORPORATION 21 AT&T CORPORATION 21 AT&T CORPORATION 51 AT&T MOBILITY NATIONAL ACCOUNT LLC
43421 43440 43441 43479 43479	40000 40000 40000 40000	8800010 8800010 8800010 8800010	4/24/2014 4/30/2014 4/30/2014 5/1/2014 5/1/2014	\$6.26 \$89.82 \$144.51 \$501.63 \$248.90	531130 531130 531130 531130 531130	21 AT&T CORPORATION 21 AT&T CORPORATION 21 AT&T CORPORATION 51 AT&T MOBILITY NATIONAL ACCOUNT LLC 21 AT&T MOBILITY NATIONAL ACCOUNT LLC
43421 43440 43441 43479 43479	40000 40000 40000 40000 40000	8800010 8800010 8800010 8800010 8800010	4/24/2014 4/30/2014 4/30/2014 5/1/2014 5/1/2014 5/1/2014	\$6.26 \$89.82 \$144.51 \$501.63 \$248.90 \$135.41	531130 531130 531130 531130 531130 533140	21 AT&T CORPORATION 21 AT&T CORPORATION 21 AT&T CORPORATION 51 AT&T MOBILITY NATIONAL ACCOUNT LLC 21 AT&T MOBILITY NATIONAL ACCOUNT LLC 45 AT&T MOBILITY NATIONAL ACCOUNT LLC
43421 43440 43441 43479 43479 43479 43501	40000 40000 40000 40000 40000 40000	8800010 8800010 8800010 8800010 8800010 8800010	4/24/2014 4/30/2014 4/30/2014 5/1/2014 5/1/2014 5/1/2014 5/6/2014	\$6.26 \$89.82 \$144.51 \$501.63 \$248.90 \$135.41 \$228.69	531130 531130 531130 531130 531130 531130 533140 533140	21 AT&T CORPORATION 21 AT&T CORPORATION 21 AT&T CORPORATION 51 AT&T MOBILITY NATIONAL ACCOUNT LLC 21 AT&T MOBILITY NATIONAL ACCOUNT LLC 45 AT&T MOBILITY NATIONAL ACCOUNT LLC 51 RICOH USA INC
43421 43440 43441 43479 43479 43479 43501 43501	40000 40000 40000 40000 40000 40000 40000	8800010 8800010 8800010 8800010 8800010 8800010 8800010	4/24/2014 4/30/2014 4/30/2014 5/1/2014 5/1/2014 5/1/2014 5/6/2014	\$6.26 \$89.82 \$144.51 \$501.63 \$248.90 \$135.41 \$228.69 \$10.26	531130 531130 531130 531130 531130 531130 533140 533140 533140	21 AT&T CORPORATION 21 AT&T CORPORATION 21 AT&T CORPORATION 51 AT&T MOBILITY NATIONAL ACCOUNT LLC 21 AT&T MOBILITY NATIONAL ACCOUNT LLC 45 AT&T MOBILITY NATIONAL ACCOUNT LLC 51 RICOH USA INC 51 RICOH USA INC
43421 43440 43441 43479 43479 43479 43501 43501 43503	40000 40000 40000 40000 40000 40000 40000 40000	8800010 8800010 8800010 8800010 8800010 8800010 8800010 8800010	4/24/2014 4/30/2014 4/30/2014 5/1/2014 5/1/2014 5/6/2014 5/6/2014 5/6/2014	\$6.26 \$89.82 \$144.51 \$501.63 \$248.90 \$135.41 \$228.69 \$10.26 \$60.00	531130 531130 531130 531130 531130 531130 533140 533140 533140 531130	21 AT&T CORPORATION 21 AT&T CORPORATION 21 AT&T CORPORATION 51 AT&T MOBILITY NATIONAL ACCOUNT LLC 21 AT&T MOBILITY NATIONAL ACCOUNT LLC 45 AT&T MOBILITY NATIONAL ACCOUNT LLC 51 RICOH USA INC 51 RICOH USA INC 11 FUZZELLS CALCULATOR CORNER INC
43421 43440 43441 43479 43479 43479 43501 43501 43503 43525	40000 40000 40000 40000 40000 40000 40000 40000	8800010 8800010 8800010 8800010 8800010 8800010 8800010 8800010	4/24/2014 4/30/2014 4/30/2014 5/1/2014 5/1/2014 5/6/2014 5/6/2014 5/6/2014 5/6/2014 5/7/2014	\$6.26 \$89.82 \$144.51 \$501.63 \$248.90 \$135.41 \$228.69 \$10.26 \$60.00 \$64.30	531130 531130 531130 531130 531130 531130 533140 533140 531130 531130	21 AT&T CORPORATION 21 AT&T CORPORATION 21 AT&T CORPORATION 51 AT&T MOBILITY NATIONAL ACCOUNT LLC 21 AT&T MOBILITY NATIONAL ACCOUNT LLC 45 AT&T MOBILITY NATIONAL ACCOUNT LLC 51 RICOH USA INC 51 RICOH USA INC 11 FUZZELLS CALCULATOR CORNER INC 21 AT&T CORPORATION
43421 43440 43441 43479 43479 43501 43501 43503 43525 43526	40000 40000 40000 40000 40000 40000 40000 40000 40000	8800010 8800010 8800010 8800010 8800010 8800010 8800010 8800010 8800010	4/24/2014 4/30/2014 4/30/2014 5/1/2014 5/1/2014 5/6/2014 5/6/2014 5/6/2014 5/7/2014	\$6.26 \$89.82 \$144.51 \$501.63 \$248.90 \$135.41 \$228.69 \$10.26 \$60.00 \$64.30 \$112.13	531130 531130 531130 531130 531130 531130 533140 533140 533140 531130 531130 531170	21 AT&T CORPORATION 21 AT&T CORPORATION 21 AT&T CORPORATION 51 AT&T MOBILITY NATIONAL ACCOUNT LLC 21 AT&T MOBILITY NATIONAL ACCOUNT LLC 45 AT&T MOBILITY NATIONAL ACCOUNT LLC 51 RICOH USA INC 51 RICOH USA INC 11 FUZZELLS CALCULATOR CORNER INC 21 AT&T CORPORATION 21 AT&T CORPORATION
43421 43440 43441 43479 43479 43479 43501 43501 43503 43525 43526 43527	40000 40000 40000 40000 40000 40000 40000 40000 40000 40000	8800010 8800010 8800010 8800010 8800010 8800010 8800010 8800010 8800010 8800010	4/24/2014 4/30/2014 4/30/2014 5/1/2014 5/1/2014 5/6/2014 5/6/2014 5/6/2014 5/7/2014 5/7/2014	\$6.26 \$89.82 \$144.51 \$501.63 \$248.90 \$135.41 \$228.69 \$10.26 \$60.00 \$64.30 \$112.13 \$299.00	531130 531130 531130 531130 531130 531130 533140 533140 531130 531130 531170 541120	21 AT&T CORPORATION 21 AT&T CORPORATION 21 AT&T CORPORATION 51 AT&T MOBILITY NATIONAL ACCOUNT LLC 21 AT&T MOBILITY NATIONAL ACCOUNT LLC 45 AT&T MOBILITY NATIONAL ACCOUNT LLC 51 RICOH USA INC 51 RICOH USA INC 51 RICOH USA INC 51 FUZZELLS CALCULATOR CORNER INC 21 AT&T CORPORATION 21 AT&T CORPORATION 51 AUTHORITY ORDER-PCARD
43421 43440 43441 43479 43479 43501 43501 43503 43525 43526 43527 43527	40000 40000 40000 40000 40000 40000 40000 40000 40000 40000 40000	8800010 8800010 8800010 8800010 8800010 8800010 8800010 8800010 8800010 8800010	4/24/2014 4/30/2014 4/30/2014 5/1/2014 5/1/2014 5/6/2014 5/6/2014 5/6/2014 5/7/2014 5/7/2014 5/7/2014 5/7/2014	\$6.26 \$89.82 \$144.51 \$501.63 \$248.90 \$135.41 \$228.69 \$10.26 \$60.00 \$64.30 \$112.13 \$299.00 \$33.99	531130 531130 531130 531130 531130 531140 533140 531130 531130 531170 541120 542120	21 AT&T CORPORATION 21 AT&T CORPORATION 21 AT&T CORPORATION 51 AT&T MOBILITY NATIONAL ACCOUNT LLC 21 AT&T MOBILITY NATIONAL ACCOUNT LLC 45 AT&T MOBILITY NATIONAL ACCOUNT LLC 51 RICOH USA INC 51 RICOH USA INC 51 RICOH USA INC 11 FUZZELLS CALCULATOR CORNER INC 21 AT&T CORPORATION 21 AT&T CORPORATION 51 AUTHORITY ORDER-PCARD 11 AUTHORITY ORDER-PCARD
43421 43440 43441 43479 43479 43501 43501 43503 43525 43526 43527 43527	40000 40000 40000 40000 40000 40000 40000 40000 40000 40000 40000 40000	8800010 8800010 8800010 8800010 8800010 8800010 8800010 8800010 8800010 8800010 8800010	4/24/2014 4/30/2014 4/30/2014 5/1/2014 5/1/2014 5/6/2014 5/6/2014 5/6/2014 5/7/2014 5/7/2014 5/7/2014 5/7/2014 5/7/2014	\$6.26 \$89.82 \$144.51 \$501.63 \$248.90 \$135.41 \$228.69 \$10.26 \$60.00 \$64.30 \$112.13 \$299.00 \$33.99 \$179.99	531130 531130 531130 531130 531130 531130 533140 533140 531130 531130 541120 542120 531130	21 AT&T CORPORATION 21 AT&T CORPORATION 21 AT&T CORPORATION 21 AT&T CORPORATION 51 AT&T MOBILITY NATIONAL ACCOUNT LLC 21 AT&T MOBILITY NATIONAL ACCOUNT LLC 45 AT&T MOBILITY NATIONAL ACCOUNT LLC 51 RICOH USA INC 51 RICOH USA INC 51 FUZZELLS CALCULATOR CORNER INC 21 AT&T CORPORATION 21 AT&T CORPORATION 51 AUTHORITY ORDER-PCARD 11 AUTHORITY ORDER-PCARD 45 AUTHORITY ORDER-PCARD 11 OFFICE OF MANAGEMENT & ENTERPRISE SVCS
43421 43440 43441 43479 43479 43501 43501 43503 43525 43526 43527 43527 43527 43527	40000 40000 40000 40000 40000 40000 40000 40000 40000 40000 40000 40000 19401	8800010 8800010 8800010 8800010 8800010 8800010 8800010 8800010 8800010 8800010 8800010 8800010	4/24/2014 4/30/2014 4/30/2014 5/1/2014 5/1/2014 5/6/2014 5/6/2014 5/6/2014 5/7/2014 5/7/2014 5/7/2014 5/7/2014 5/7/2014 5/7/2014 5/7/2014 5/7/2014	\$6.26 \$89.82 \$144.51 \$501.63 \$248.90 \$135.41 \$228.69 \$10.26 \$60.00 \$64.30 \$112.13 \$299.00 \$33.99 \$179.99 \$818.00	531130 531130 531130 531130 531130 531140 533140 531130 531170 541120 542120 531130 515380	21 AT&T CORPORATION 21 AT&T CORPORATION 21 AT&T CORPORATION 21 AT&T CORPORATION 51 AT&T MOBILITY NATIONAL ACCOUNT LLC 21 AT&T MOBILITY NATIONAL ACCOUNT LLC 45 AT&T MOBILITY NATIONAL ACCOUNT LLC 51 RICOH USA INC 51 RICOH USA INC 51 RICOH USA INC 11 FUZZELLS CALCULATOR CORNER INC 21 AT&T CORPORATION 21 AT&T CORPORATION 51 AUTHORITY ORDER-PCARD 11 AUTHORITY ORDER-PCARD 45 AUTHORITY ORDER-PCARD 11 OFFICE OF MANAGEMENT & ENTERPRISE SVCS 11 OFFICE OF MANAGEMENT & ENTERPRISE SVCS
43421 43440 43441 43479 43479 43501 43501 43503 43525 43526 43527 43527 43527 43527 43527	40000 40000 40000 40000 40000 40000 40000 40000 40000 40000 40000 19401 19401	8800010 8800010 8800010 8800010 8800010 8800010 8800010 8800010 8800010 8800010 8800010 8800010 8800010	4/24/2014 4/30/2014 4/30/2014 5/1/2014 5/1/2014 5/6/2014 5/6/2014 5/6/2014 5/7/2014 5/7/2014 5/7/2014 5/7/2014 5/7/2014 5/7/2014 5/7/2014 5/7/2014 5/7/2014	\$6.26 \$89.82 \$144.51 \$501.63 \$248.90 \$135.41 \$228.69 \$10.26 \$60.00 \$64.30 \$112.13 \$299.00 \$33.99 \$179.99 \$818.00 \$182.00	531130 531130 531130 531130 531130 531140 533140 531140 531130 531170 541120 542120 531130 515380 515380	21 AT&T CORPORATION 21 AT&T CORPORATION 21 AT&T CORPORATION 21 AT&T CORPORATION 51 AT&T MOBILITY NATIONAL ACCOUNT LLC 21 AT&T MOBILITY NATIONAL ACCOUNT LLC 45 AT&T MOBILITY NATIONAL ACCOUNT LLC 51 RICOH USA INC 51 RICOH USA INC 51 RICOH USA INC 11 FUZZELLS CALCULATOR CORNER INC 21 AT&T CORPORATION 21 AT&T CORPORATION 51 AUTHORITY ORDER-PCARD 11 AUTHORITY ORDER-PCARD 15 AUTHORITY ORDER-PCARD 16 AUTHORITY ORDER-PCARD 17 OFFICE OF MANAGEMENT & ENTERPRISE SVCS 18 OFFICE OF MANAGEMENT & ENTERPRISE SVCS
43421 43440 43441 43479 43479 43501 43501 43503 43525 43526 43527 43527 43527 43527 43527 43549 43550 43551	40000 40000 40000 40000 40000 40000 40000 40000 40000 40000 40000 19401 19401	8800010 8800010 8800010 8800010 8800010 8800010 8800010 8800010 8800010 8800010 8800010 8800010 8800010 8800010	4/24/2014 4/30/2014 4/30/2014 5/1/2014 5/1/2014 5/6/2014 5/6/2014 5/6/2014 5/7/2014 5/7/2014 5/7/2014 5/7/2014 5/7/2014 5/7/2014 5/7/2014 5/12/2014 5/12/2014 5/13/2014	\$6.26 \$89.82 \$144.51 \$501.63 \$248.90 \$135.41 \$228.69 \$10.26 \$60.00 \$64.30 \$112.13 \$299.00 \$33.99 \$179.99 \$818.00 \$182.00 \$864.28	531130 531130 531130 531130 531130 531140 533140 531130 531170 541120 542120 531130 515380 515370	21 AT&T CORPORATION 21 AT&T CORPORATION 21 AT&T CORPORATION 51 AT&T MOBILITY NATIONAL ACCOUNT LLC 21 AT&T MOBILITY NATIONAL ACCOUNT LLC 45 AT&T MOBILITY NATIONAL ACCOUNT LLC 51 RICOH USA INC 51 RICOH USA INC 51 FUZZELLS CALCULATOR CORNER INC 21 AT&T CORPORATION 21 AT&T CORPORATION 51 AUTHORITY ORDER-PCARD 11 AUTHORITY ORDER-PCARD 45 AUTHORITY ORDER-PCARD

\$12,268.42 ISD Data Processing

\$929,962.51 Total Claims Paid



5/19/2014 10:23:37 AN Page 1

Business Unit	<u>Class</u>	<u>Dept</u>	Bud Ref	Allocations	Pre Encumbered	<u>Encumbered</u>	Current Yr Exp	<u>Prior Yr Exp</u>	Allotment Budget	Available Cash
64500	191									.00
	192									
	19201	10	12	2,949,251.00	.00.	.00	.00	2,949,251.00	.00	
	19201	20	12	590,000.00	.00	.00	.00	590,000.00	.00	
	19201	30	12	6,022,433.00	.00	.00	.00	6,022,433.00	.00	
			-	9,561,684.00	<u></u>	0.00		9,561,684.00		
	193									301.93
	19301	10	13	2,949,251.00	.00	301.93	106,167.44	2,842,781.63	.00	
	19301	20	13	590,000.00	.00	.00	84,487.66	505,512.34	.00	
	19301	30	13	6,022,433.00	.00	.00	883,840.37	5,138,592.63	.00	
	19301	50	13	500,000.00	.00	.00	41,911.99	458,088.01	.00	
			_	10,061,684.00		301.93	1,116,407.46	8,944,974.61		
	194									1,026,415.09
	19401	10	14	2,887,037.00	.00	216,723.10	2,655,239.60	.00	15,074.30	
	19401	20	14	590,000.00	.00	14,064.30	568,704.19	.00	7,231.51	
	19401	30	14	6,454,647.00	.00	1,151,459.62	4,825,570.49	.00	477,616.89	
	19401	50	14	500,000.00	.00	11,714.08	487,449.56	.00	836.36	
	19401	88	14	30,000.00	.00	3,121.29	26,498.07	.00	380.64	

1,397,082.39

8,563,461.91

Report Name: OCGL0056.RPT

Query Title: OCP_GL0056_BUDGET_BAL

10,461,684.00

501,139.70



State of Oklahoma Office of State Finance Allotment Budget and Available Cash As Of May 19, 2014

5/19/2014 10:23:37 AN Page 2

<u>Business</u> <u>Unit</u>	Class	Dent	Bud Ref	Allocations	Pre Encumbered	Encumbered	Current Yr Exp	Prior Yr Exp	Allotment Budget	Available Cash
64500	Orago	22001	15001	7 111000110110	110 Enganiborea	<u> </u>	Sallone II EMP	11107 11 15AP	I MOMON Dadgor	2 EVALUATION CASH
0,000	200									203,802.39
	205			·						8,221.41
	20500	10	12	30,000.00	.00	.00	.00	19,550.15	10,449.85	
	20500	10	13	15,456.00	.00	.00	.00	1,650.78	13,805.22	
	20500	10	14	18,568.00	.00	500.00	922.93	.00.	17,145.07	
				64,024.00	_	500.00	922.93	21,200.93	41,400.14	
	210									7.20
	215				10.000					.42
	21500	20	12	1,600,000.00	.00	.00	.00	236,662.79	1,363,337.21	
	21500	20	13	1,357,654.00	.00	.00	114,756.94	1,242,897.06	.00	
				2,957,654.00	_	0.00	114,756.94	1,479,559.85	1,363,337.21	
	220									13,500.48
	22000	50	12	34,000.00	.00	.00	.00	3,200.19	30,799.81	
	22000	50	13	22,500.00	.00	.00	.00	8,387.82	14,112.18	
	22000	50	14	22,500.00	.00	.00.	717.35	.00	21,782.65	
			_	79,000.00			717.35	11,588.01	66,694.64	

Report Name: OCGL0056.RPT



5/19/2014 10:23:37 AM Page 3

<u>Business</u> <u>Unit</u>	<u>Class</u>	<u>Dept</u>	Bud Ref	Allocations	Pre Encumbered	<u>Encumbered</u>	Current Yr Exp	Prior Yr Exp	Allotment Budget	Available Cash
64500	<u>0,405</u>	22.01	<u>Duo Itos</u>	2 tilooutions	110 Encamberda	<u>Directing of the second of th</u>	<u>Ourient 11 Dap</u>	<u>11101 11 Bap</u>	r mountaine Duagoe	71vanaore Casn
0.500	245									921,055.14
	24500	10	12	60,000.00	.00	.00	.00	2,082.24	57,917.76	
	24500	10	13	50,000.00	.00.	132.66	1,603.43	2,373.13	45,890.78	
	24500	10	14	50,000.00	.00	4,955.00	.00	.00	45,045.00	
	24500	20	14	705,468.00	.00	.00	.00	.00	705,468.00	
	24500	30	12	2,768.00	.00	.00	.00	.00	2,768.00	
	24500	30	13	3,000.00	.00	.00	.00	.00	3,000.00	
	24500	30	14	52,433.00	.00	.00	.00	.00	52,433.00	
	24500	50	12	52,000.00	.00	.00	773.85	11,066.38	40,159.77	
	24500	50	13	50,000.00	.00	1,601.80	.00	26,317.98	22,080.22	
	24500	50	14	1,000,000.00	.00	804,460.80	4,507.47	.00	191,031.73	
	24500	88	13	10,000.00	.00	6,484.33	.00	3,515.67	.00	
	24500	88	14	10,000.00	.00	.00	.00	.00	10,000.00	
			_	2,045,669.00	_	817,634.59	6,884.75	45,355.40	1,175,794.26	

Report Name: OCGL0056.RPT



5/19/2014 10:23:37 AM Page 4

<u>Business</u> <u>Unit</u>	<u>Class</u>	Dept	Bud Ref	Allocations	Pre Encumbered	<u>Encumbered</u>	Current Yr Exp	<u>Prior Yr Exp</u>	Allotment Budget	Available Cash
64500										
	250									3,442,757.18
	25000	30	12	788,310.00	.00	.00	.00	788,310.00	.00	
	25000	30	13	700,243.00	.00	.00	.00	680,244.59	19,998.41	
	25000	30	14	788,310.00	.00	.00	548,966.78	.00	239,343.22	
	25000	50	12	2,548,000.00	.00	.00	41,736.15	1,349,383.00	1,156,880.85	
	25000	50	13	2,350,000.00	.00	1,099.28	307,134.36	1,754,881.34	286,885.02	
	25000	50	14	2,164,000.00	.00	14,051.23	672,654.82	.00	1,477,293.95	
	25000	88	13	3,000.00	.00	.00	.26	.00	2,999.74	
				9,341,863.00		15,150.51	1,570,492.37	4,572,818.93	3,183,401.19	

Report Name: OCGL0056.RPT



5/19/2014 10:23:37 AM Page 5

<u>nit</u>	<u>Class</u>	<u>Dept</u>	Bud Ref	Allocations	Pre Encumbered	Encumbered	Current Yr Exp	Prior Yr Exp	Allotment Budget	Available Cash
0										
	400									9,672,830.21
	40000	10	12	281,000.00	.00	.00	.00	157,778.40	123,221.60	
	40000	10	13	159,716.00	.00	7,744.55	(77,640.50)	148,401.92	81,210.03	
	40000	10	14	285,432.00	.00	8,999.00	43,556.47	.00	232,876.53	
	40000	20	12	5,575,000.00	.00	.00.	.00	1,853,371.19	3,721,628.81	
	40000	20	13	7,556,199.00	165,225.75	207,067.81	1,203,511.67	2,775,355.30	3,205,038.47	
	40000	20	14	5,481,130.00	.00	1,021,883.17	2,132,577.54	.00	2,326,669.29	
	40000	30	12	1,718,861.00	.00	.00.	.00	1,462,978.56	255,882.44	
	40000	30	13	1,994,726.00	.00	4,410.20	(335,553.67)	1,914,905.34	410,964.13	
	40000	30	14	1,001,036.00	.00	65,575.65	810,614.44	.00	124,845.91	
	40000	40	12	2,991,000.00	3,660.00	180,067.97	.00	1,795,809.36	1,011,462.67	
	40000	40	13	4,806,557.00	.00.	262,821.26	252,484.88	2,095,728.51	2,195,522.35	
	40000	40	14	4,825,000.00	23,835.00	978,484.22	1,941,930.27	.00	1,880,750.51	
	40000	50	12	7,547,208.00	.00	62,015.02	220.00	4,096,113.26	3,388,859.72	
	40000	50	13	4,962,290.00	138,352.00	502,692.02	637,831.50	2,961,773.16	721,641.32	
	40000	50	14	6,201,896.00	59,000.00	776,293.74	2,747,601.81	.00	2,619,000.45	
	40000	88	13	534,560.00	3,855.83	104,166.62	42,947.19	133,877.56	249,712.80	
	40000	88	14	339,000.00	1,185.31	83,842.60	231,848.88	.00	22,123.21	
				56,260,611.00	395,113.89	4,266,063.83	9,631,930.48	19,396,092.56	22,571,410.24	
	405									.00.

Report Name: OCGL0056.RPT



5/19/2014 10:23:37 AN Page 6

Business Unit	<u>Class</u>	<u>Dept</u>	Bud Ref	Allocations	Pre Encumbered	Encumbered	Current Yr Exp	Prior Yr Exp	Allotment Budget	Available Cash
64500	415									2,949,965.12
	41500	20	12	1,662,768.00	.00	.00	.00	318,248.82	1,344,519.18	
	41500	20	13	1,962,101.00	.00	454.91	31,998.01	125,772.49	1,803,875.59	
	41500	20	14	466,706.00	.00	4,693.17	182,118.65	.00	279,894.18	
			_	4,091,575.00		5,148.08	214,116.66	444,021.31	3,428,288.95	
	424									.69
	425									367,431.21
	42514	50	14	300,000.00	.00	.00	7,568.79	.00	292,431.21	
			<u></u>	300,000.00			7,568.79		292,431.21	
	490									1,918,632.05
	49000	20	12	4,300,000.00	433,231.27	18,835.94	.00	1,459,915.38	2,388,017.41	
	49000	20	13	1,625,000.00	.00	61,574.18	74,306.82	1,364,632.37	124,486.63	
	49000	20	14	941,135.00	.00.	.00	100.00	.00	941,035.00	
	49000	30	12	43,000.00	.00	.00	.00	42,907.09	92.91	
	49000	30	13	75,000.00	.00	.00	17,452.02	25,614.97	31,933.01	
	49000	30	14	28,080.00	.00	.00	.00	.00	28,080.00	
	49000	50	12	3,950,000.00	768,715.10	180,943.62	.00	2,160,787.25	839,554.03	
	49000	50	13	1,695,000.00	.00	.63	.00	1,398,085.49	296,913.88	
				12,657,215.00	1,201,946.37	261,354.37	91,858.84	6,451,942.55	4,650,112.87	

Report Name: OCGL0056.RPT



5/19/2014 10:23:37 AM Page 7

(80.55)
t Budget Available Cash
ļ

Report Name: OCGL0056.RPT



5/19/2014 10:23:37 AN Page 8

<u>Business</u>

<u>Unit</u>	<u>Class</u>	Dept Bud Ref	Allocations	Pre Encumbered	Encumbered	Current Yr Exp	<u>Prior Yr Exp</u>	Allotment Budget	Available Cash
Grand Totals	s	<u> </u>	117,882,663.00	1,597,060.26	6,763,235.70	21,319,118.48	50,929,238.15	37,274,010.41	20,524,839.97

Report Name: OCGL0056.RPT

Oklahoma Conservation Commission Summary of Bond Program as of 5/19/2014

DEPARTMENT CODE	NAME		BOND AMOUNT	TOTAL EXPENITURES	ENDING BALANCE
9909001	Rehabilitation of Dams		13,725,752.39	13,373,557.75	352,194.64
9909003	Repair of Dams		5,986,983.72	5,986,983.72	-
9909004	Kingfisher Flood Protection		4,000,000.00	4,000,000.00	-
9909002	Sugar Creek FEMA and CREP Support		1,951,980.58	1,951,980.58	-
9909005	Conservation Cost Share		1,306,164.52	1,306,164.52	-
	Total	* =	26,970,881.21	26,618,686.57	352,194.64

^{*} Total includes \$25,000,000 original bond proceeds and \$1,970,881.21 interest earned

Cardholder Statement with Allocation & description

Card One of: SHERYL GIBSON (2224) or KELLY MOCKABEE (8642) or

BROOKS TRAMELL (4510)

Company Name State of Oklahoma

Post Date Between 2014-04-01 00:00:00 and 2014-04-30 23:59:59

Report Owner Coffman, Steven Report Time 2014-05-19 14:39:04

Transaction Type One of: Cash advance or Misc Credit or Misc Debit or Purchase

CH Full Name

Card Last 4 Digits

Txn Number **Purchase Date** Vendor Name **Total Amount GL** Allocation SW Contract #

Comments Receipts Uploaded

Item Exp Cat Comment

Gibson, Sheryl

2224

TXN00466031 04/01/2014

LA QUINTA INN AND SUIT 83.00

522130-1000-19401-5000001-----64500--

6459003679-001-001-002

No

Nο

TXN00466032 04/01/2014

COMFORT INN & SUITES PONC

522130-1000-19401-5000001----64500--

6459003679-001-001-002

TXN00467687

BEST WESTERN CIMARRONHT

522130-1000-25000-5000013-----64500--

6459003679-017-001-002

04/03/2014

83.00

83.00

83.00

No

04/03/2014 TXN00467688 BEST WESTERN CIMARRONHT

522130-1000-40000-5000001-664600000----

64500--6459003679-001-001-001

No

Post Date

Alloc Amount

Item Description

Exp Cat Name

04/03/2014

83.00

LA QUINTA INN AND SUIT - Lamb, 238037, 1

night, Woodward, water sampling, 83, GSA

Statewide Contract #

04/03/2014

83.00

COMFORT INN & SUITES PONC - J. Ramming,

107874, Ponca City, 1 night, water sampling, \$83,

GSA

Statewide Contract #

04/07/2014

83.00

BEST WESTERN CIMARRONHT - Levesque,

419519, 1 night, conference, Stillwater, \$83, GSA

Statewide Contract #

04/07/2014

83.00

BEST WESTERN CIMARRONHT - Shaw,

102260, 1 night, stillwater, conference, \$83, GSA

Statewide Contract #

Card Last 4 Digits

Card Last 4 Digits		
Txn Number	Purchase Date	Post Date
Vendor Name	Total Amount	Alloc Amount
GL Allocation	SW Contract #	Item Description
Comments	Receipts Uploaded	Exp Cat Name
item Exp Cat Comment		
TXN00467689	04/03/2014	04/07/2014
BEST WESTERN CIMARRONHT	83.00	83.00
522130-1000-40000-5000001-664600000 645006459003679-001-001-001	No	BEST WESTERN CIMARRONHT - Carnott, 162991, conference, Stillwater, 1 night, \$83, GSA
		Statewide Contract #
TXN00467690	04/03/2014	04/07/2014
BEST WESTERN CIMARRONHT	166.00	166.00
522130-1000-40000-5000001-664600000 645006459003679-001-001-001	No	BEST WESTERN CIMARRONHT - Ashbrener, 153511, 2 nights, Stillwater, conference, \$83, GSA
		Statewide Contract #
TXN00467691	04/03/2014	04/07/2014
BEST WESTERN CIMARRONHT	83.00	83.00
522130-1000-40000-5000001-664600000 645006459003679-001-001-001	No	BEST WESTERN CIMARRONHT - Rhea, 156245, 1 night, Stillwater, \$83, GSA Statewide Contract #
TXN00467692	04/06/2014	04/07/2014
Amazon.com	179.99	179.99
542120-1000-40000-8800010-66460000045-		Amazon.com - battery backup
645006459003738-001-001-002	No	Statewide Contract #
TXN00467695	04/03/2014	04/07/2014
BEST WESTERN CIMARRONHT	83.00	83.00
522130-1000-40000-5000001-664600000 645006459003679-001-001-001	No	BEST WESTERN CIMARRONHT - J. Ramming, 107874, Conference,1 night, \$86, GSA Statewide Contract #

2014-05-19 14:39:04 Coffman, Steven 2 of 12

June 2, 2014 Exhibit 1

Card Last 4 Digits

 Txn Number
 Purchase Date
 Post Date

 Vendor Name
 Total Amount
 Alloc Amount

 GL Allocation
 SW Contract #
 Item Description

 Comments
 Receipts Uploaded
 Exp Cat Name

Item Exp Cat Comment

TXN00469449 04/09/2014 04/10/2014 WWW.LOGMEIN.COM 299.00 299.00

531170-1000-40000-8800010-664600000---64500--6459003738-001-001-001
No

WWW.LOGMEIN.COM - subscription
Statewide Contract #

TXN00470084 04/09/2014 04/11/2014 MAGNOLIA HOTEL DALLAS 283.54 283.54 283.54

TXN00470085 04/09/2014 04/11/2014 MAGNOLIA HOTEL DALLAS 283.54 283.54

TXN00472247 04/16/2014 04/16/2014

DMI DELL K-12/GOVT 33.99 33.99
541120-1000-40000-8800010-664600000---11- DMI DELL K-12/GOVT - wireless mouse

541120-1000-40000-8800010-664600000---11
64500--6459003738-001-001-001

No

Statewide Contract #

TXN00472891 04/15/2014 04/17/2014

522130-1000-40000-5000001-664600000---64500--6459003679-001-001-001
No
HOLIDAY INNS - L. Moore, 107783, 1 night, water sampling, Poteau, \$83, GSA
Statewide Contract #

Card I	_ast 4	Digits
--------	--------	--------

Txn Number	Purchase Date	Post Date	
Vendor Name	Total Amount	Álloc Amount	
GL Allocation	SW Contract #	Item Description	
Comments	Receipts Uploaded	Exp Cat Name	
Item Exp Cat Comment			
TXN00474309	04/19/2014	04/21/2014	
DAYS INN & SUITES	79.99	79.99	
522130-1000-40000-5000001-664600000 645006459003679-001-001-001	 No	DAYS INN & SUITES - c. miller, 191166, 1 night, Tahlequah, training, \$79.99, Lower than GSA	
		Statewide Contract #	
TXN00474675	04/22/2014	04/22/2014	
AMAZON MKTPLACE PMTS	26.95	26.95	
542120-1000-19401-100000164500		AMAZON MKTPLACE PMTS - Floor Lamp	
6459003679-002-001-001	No	Statewide Contract #	
TXN00475208	04/22/2014	04/23/2014	
PRISM PLACE	34.05	34.05	
531150-1000-19401-100000164500		PRISM PLACE - A&R awards	
6459003679-002-001-001	No	Statewide Contract #	
count: 17			
oone if		2,051.05	
count: 17			
		2,051.05	

Coffman, Steven 4 of 12 2014-05-19 14:39:04

CH Full Name
Card Last 4 Digits
Txn Number
Vendor Name

Purchase Date Total Amount SW Contract #

Post Date Alloc Amount Item Description

Item Exp Cat Comment

Mockabee, Kelly 8642

TXN00465440 STAPLES

TXN00465441

TXN00465442

STAPLES

GL Allocation

Comments

04/01/2014

536140-1000-40000-4000005-152520000----64500--6459003679-010-001-001

Receipts Uploaded

Νo

04/01/2014

No

STAPLES

536140-1000-40000-4000005-152520000----64500--6459003679-010-001-001

536140-1000-40000-2000001-109020000----

64500--6459003679-015-001-002

No

No

TXN00466029 STAPLES

536140-1000-40000-5000001-----64500--

6459003679-001-001-001

TXN00466030

STAPLES 536140-1000-40000-5000001-664600000----64500--6459003679-001-001-001

269.99

26.96

04/01/2014

136.99

04/02/2014 240.19

No

04/02/2014

11.98

04/02/2014

Exp Cat Name

269.99

STAPLES - TONER Statewide Contract #

04/02/2014

26,96 STAPLES - clock

Statewide Contract #

04/02/2014 136.99

STAPLES -toner Statewide Contract #

> 04/03/2014 240.19

STAPLES - misc office supplies Statewide Contract #

04/03/2014

11.98

STAPLES - clipboard Statewide Contract #

2014-05-19 14:39:04 5 of 12 Coffman, Steven

Exhibit 1

June 2, 2014

Card Last 4 Digits

Txn Number **Purchase Date Post Date** Vendor Name **Total Amount** Alloc Amount **GL** Allocation SW Contract # Item Description Comments Receipts Uploaded **Exp Cat Name Item Exp Cat Comment** TXN00466033 04/01/2014 04/03/2014 BEST WESTERN HOTELS 83.00 83.00 BEST WESTERN HOTELS - Pelley, 1 night, o&m, 522130-1000-40000-2000001-----64500--6459003679-015-001-002 Grove, \$83, GSA Nο Statewide Contract # TXN00467693 04/04/2014 04/07/2014 STAPLES 177.00 177.00 536140-1000-40000-5000001-664600000----STAPLES - Binders 64500--6459003679-001-001-001 No Statewide Contract # TXN00467694 04/02/2014 04/07/2014 **HOLIDAY INN EXPRESS** 166.00 166.00 522130-1000-19401-3000005-----64500--HOLIDAY INN EXPRESS - Knauf Owen, 104384, 2 nights, Okmulgee, Assisting Districts, \$83, GSA 6459003679-008-001-001 No Statewide Contract # TXN00470082 04/10/2014 04/11/2014 STAPLES 68.88 68.88 STAPLES - Expanding file folders 536140-1000-19401-1000001-----64500--6459003679-002-001-001 Statewide Contract # No

TXN00470083 04/09/2014

522130-1000-19401-3000004-----64500--

BIG SKY LODGING

6459003679-007-001-001

04/11/2014

167.31

BIG SKY LODGING - Beatty, 7 nights, Montana, Conference, Designated Hotel \$167.31 per night

Statewide Contract #

No

167.31

Card Last 4 Digits

Txn Number	Purchase Date	Post Date
Vendor Name	Total Amount	Alloc Amount
GL Allocation	SW Contract #	Item Description
Comments	Receipts Uploaded	Exp Cat Name
Item Exp Cat Comment		
TXN00471177	04/11/2014	04/14/2014
SNFD/DYMO/CDSCN/PKRPEN	8.50	8.50
536140-1000-19401-300000164500 6459003679-005-001-001	No	SNFD/DYMO/CDSCN/PKRPEN - postage scale rate Statewide Contract #
TXN00473432	04/16/2014	04/18/2014
BEST WESTERN CHICKASHA	231.00	231.00
522130-1000-40000-200000164500 6459003679-015-001-002	No	BEST WESTERN CHICKASHA - Pelley, 4 double rooms for 3 nights, watershed o&m, Chickasha, \$77, GSA Statewide Contract #
TXN00473436	04/16/2014	04/18/2014
BEST WESTERN CHICKASHA	231.00	231.00
522130-1000-40000-200000164500 6459003679-015-001-002	No	BEST WESTERN CHICKASHA - Pelley, 4 doubles for 3 nights, Chickasha, watershed o&m, \$77 per night, GSA Statewide Contract #
TXN00474307	04/17/2014	04/21/2014
BEST WESTERN CHICKASHA	231.00	231.00
522130-1000-40000-200000164500 6459003679-015-001-001	No	BEST WESTERN CHICKASHA - pelley, 4 double rooms, chickasha, \$77, GSA Statewide Contract #
TXN00474311	04/17/2014	04/21/2014
BEST WESTERN CHICKASHA	231.00	231.00
522130-1000-40000-2000001-109020000 645006459003679-015-001-001	No	BEST WESTERN CHICKASHA - pelley, 4 doubles,, cheicasha, watershed o&m, GSA Statewide Contract #

Card Last 4 Digits

Txn Number	Purchase Date	Post Date	
Vendor Name	Total Amount	Alloc Amount	
GL Allocation	SW Contract #	Item Description	
Comments	Receipts Uploaded	Exp Cat Name	
Item Exp Cat Comment			
TXN00475207	04/21/2014	04/23/2014	
AMERICAN SELF STORAGE 3	437.50	437.50	
532140-1000-19401-100000164500		AMERICAN SELF STORAGE 3 - Purchase	
6459003679-002-001-001	No	Statewide Contract #	
TXN00475791	04/23/2014	04/24/2014	
STAPLES	24.12	24.12	
536140-1000-19401-100000164500		STAPLES - coffee cups, masking tape	
6459003679-002-001-001	No	Statewide Contract #	
TXN00478369	04/29/2014	04/30/2014	
MTM RECOGNITION IN STORE	34.00	34.00	
531170-1000-19401-100000164500		MTM RECOGNITION IN STORE - A&R retirement	
6459003679-002-001-001	No	gift Statewide Contract #	
count: 18			
		2,776.42	

2,776.42

Coffman, Steven

8 of 12

2014-05-19 14:39:04

June 2, 2014

Card Last 4 Digits

Txn Number **Purchase Date** Vendor Name **Total Amount GL** Allocation SW Contract #

Receipts Uploaded Comments

Item Exp Cat Comment

Tramell, Brooks

4510

03/27/2014 TXN00464943 04/01/2014

MICROLOGY LABORATORIES 146.60 146.60

537210-1000-40000-5000001-664600000----MICROLOGY LABORATORIES - colliscan

easygel kits Statewide Contract # 64500--6459003679-001-001-001 Nο

03/31/2014 TXN00465443 04/02/2014

AUTO DEFINITIONS 829.97 829.97

537310-1000-40000-5000001-664600000----AUTO DEFINITIONS - roof rack & hitch for vehicle

64500--6459003679-001-001-001 No Statewide Contract #

TXN00468765 04/07/2014 04/09/2014

CONTAINER SUPPLY 560.52 560.52

537170-1000-19401-5000001-----64500--CONTAINER SUPPLY - jugs & lids

6459003679-001-001-002 Nο Statewide Contract #

TXN00472892 04/15/2014 04/17/2014

HACH COMPANY 31.40 31.40

HACH COMPANY - Sodium thisulphate 537210-1000-19401-5000001-----64500--6459003679-001-001-002

Statewide Contract # No

04/16/2014 04/18/2014 TXN00473433

CABELA'S PROMOTIONS INC 68.24 68.24

CABELA'S PROMOTIONS INC - waders 535120-1000-19401-5000001-----64500--

6459003679-001-001-002 Statewide Contract # No

Post Date

Item Description

Exp Cat Name

Alloc Amount

Card Last 4 Digits

Txn Number	Purchase Date	Post Date
Vendor Name	Total Amount	Alloc Amount
GL Allocation	SW Contract #	Item Description
Comments	Receipts Uploaded	Exp Cat Name
Item Exp Cat Comment		
TXN00473434	04/16/2014	04/18/2014
CABELA'S PROMOTIONS INC	68.24	68.24
535120-1000-19401-500000164500		CABELA'S PROMOTIONS INC - waders
6459003679-001-001-002	No	Statewide Contract #
TXN00473435	04/17/2014	04/18/2014
TFS FISHERSCI ECOM HUS	206.15	206.15
537210-1000-19401-500000164500		TFS FISHERSCI ECOM HUS - QA supplier
6459003679-001-001-002	No	Statewide Contract #
TXN00474308	04/19/2014	04/21/2014
TFS FISHERSCI ECOM HUS	26.16	26.16
537210-1000-19401-500000164500		TFS FISHERSCI ECOM HUS - QA SUPPLIES
6459003679-001-001-002	No	Statewide Contract #
TXN00474310	04/18/2014	04/21/2014
TFS FISHERSCI ECOM HUS	235.62	235.62
537210-1000-19401-500000164500		TFS FISHERSCI ECOM HUS - QA SUPPLIER
6459003679-001-001-002	No	Statewide Contract #
TXN00475792	04/23/2014	04/24/2014
PAYPAL OKLAHOMAMUN	225.00	225.00
531160-1000-40000-5000001-664600000		PAYPAL OKLAHOMAMUN - directory
645006459003679-001-001-001	No	Statewide Contract #
TXN00476402	04/24/2014	04/25/2014
LOWES #02540	20.79	20.79
537170-1000-40000-5000001-664600000	20,70	LOWES #02540 - pails

Statewide Contract #

64500--6459003679-001-001-001

Name			
d Last 4 Digits			
Txn Number	Purchase Date	Post Date	
Vendor Name	Total Amount	Alloc Amount	
GL Allocation	SW Contract #	Item Description	
Comments	Receipts Uploaded	Exp Cat Name	
Item Exp Cat Comment			
TXN00476403	04/24/2014	04/25/2014	
USPS 39613200233601881	49.00	49.00	
531120-1000-40000-5000001-664600000		USPS 39613200233601881 - stamps	
645006459003679-001-001-001	No	Statewide Contract #	
TXN00476404	04/24/2014	04/25/2014	
BATTERIES PLUS 093	16.80	16.80	
536140-1000-40000-5000001-664600000		BATTERIES PLUS 093 - batteries	
645006459003679-001-001-001	No	Statewide Contract #	
TXN00477454	04/25/2014	04/28/2014	
WATER MONITORING SOLUT	453.00	453.00	
533100-1000-19401-500000164500		WATER MONITORING SOLUT - sensors	
6459003679-001-001-002	No	Statewide Contract #	
count: 14			
		2,937.49	

count: 14 2,937.49

report count:

Exhibit 1

7,764.96

2014-05-19 14:39:04 Coffman, Steven 11 of 12

OCC AGREEMENTS FOR CONSIDERATION

OCC ID	PARTY	NO	PURPOSE	AMENDMENT PURPOSE	BEGIN DATE	END DATE	AMOUNT TO OCC	AMOUNT FROM OCC	FUNDING SOURCE
а	J. Lance Hopkins, Attorney at Law	OCC-364	to provide a Title Opinion for an easement in the OCC/ODOT Illinois River project		5/1/2014	6/30/2014		\$200.00	ЕРА
b	Batliner Recycling	OCC-365	to participate in a polycart recycling system		6/1/2014				
C	Oklahoma Correctional Industries	OCC-366	to scan and destroy archived documents		6/1/2014	6/30/2015		\$13,000.00	EPA
d	*Coal County CD	OCC-367	for training assistance of Pontotoc County CD secretary		6/1/2014	9/30/2014		\$1100.00	GR
е	Office of Management and Enterprise Services	ОССЭ	Occupancy Agreement for OCC staff in the Agriculture Building	Continued for FY2015	7/1/2003	6/30/2015	•		
f	*Oklahoma State University	OCC-321	to perform streambank stabilization activities in the Illinois River watershed.	Amendment 3 - extends agreement to June 30, 2014 to aillow for finalizing the project	9/28/2012	6/30/2014		\$28,905.00	EPA319

6/2/2014

RECOMMENDATION FOR APPOINTMENT OF CONSERVATION DISTRICT DIRECTOR

DISTRICT	NAME	SUCCEEDS	TERM EXPIRES	POS#
Adair County	Marty Hern	Mildred Hamilton	June 30, 2016	А
Beaver County	Thomas Heglin	Self	June 30, 2016	Α
Bryan	Vernon Anderson	Self	June 30, 2016	Α
Checotah	John Kloeckler	Self	June 30, 2016	Α
Cherokee County	*Garland Phillips	Self	June 30, 2016	Α
Cimarron Valley	Terry Strader	Self	June 30, 2016	Α
Comanche County	Cindy Zelbst	Self	June 30, 2016	Α
Cotton County	Weston Hoodenpyle	Self	June 30, 2016	Α
Craig County	Dale Tullis	Self	June 30, 2016	Α
Creek County	*Jim Manning Jr.	Self	June 30, 2016	Α
Ellis County	*Grant Dowler	Self	June 30, 2016	Α
Garvin	Bill Jordan	Self	June 30, 2016	Α
Grady County	John Paxton	Self	June 30, 2016	Α
Greer County	Dean Graumann	Self	June 30, 2016	Α
Haskell County	Phil Cantrell	Self	June 30, 2016	Α
Hughes County	Steve Enos	Self	June 30, 2016	Α
Kiowa County	Nancy Perrin	Manuel Quintero	June 30, 2016	Α
Konawa	Jerry Surber	Self	June 30, 2016	Α
Lincoln County	*Dan Sebert	Ola Bon Fouquet	June 30, 2016	Α
Ottawa County Ottawa County	Dustin Jarvis Justin Miller	Justin Miller John Ballard	June 30, 2015 June 30, 2016	E2 A
Pittsburg County	A.J. Bristow	Self	June 30, 2016	Α
Pushmataha	Frank Rosenthal	Self	June 30, 2016	Α
Sequoyah County	Frank Woodruff	Self	June 30, 2016	Α
Tulsa County	Craig Thurmond	Self	June 30, 2016	Α
Washita County	Loren Dick	self	June 30, 2016	Α
Woodward County	*Mead Ferguson	Self	June 30, 2016	Α

EXHIBIT 4 06/02/14

FILING INFORMATION FOR DISTRICT DIRECTOR ELECTED POSITION 1 (No paperwork recevied from: Beaver County CD, McIntosh CD)

` ' '	•	•
DISTRICT	NAME	SUCCEEDS
Adair County	Herman Jones	Self
Alfalfa County	Neal Gordon	Self
Arbuckle	Gerald Winnard	Self
Atoka County	Royce Manion	Self
Blaine County	Matt Thompson	Self
Bryan	Clay Jones	Self
Caney Valley	Dan Hayes	Self
Central North Canadian River	Robert Anderson	Self
Checotah	Damon Watson	Self
Cherokee County	Jerry Latty	Self
Cimarron County	Kenneth Rose	No One Filed
Cimarron Valley	Michael Haffey	Self
Cleveland County	Terry Madden	Self
Coal County	Larry Cometti	Self
Comanche County	Jerry Pettijohn	No One Filed
Cotton County	David Hilbert	Self
Craig County	Robert Willy	Self
Creek County	Curtis Haskins	Self
Custer County	Roger Snider	Self
Deer Creek	Glenn Dickey	Self
Delaware County	Jason Hollenback	No One Filed
Dewey County	Roger Moore	Self
East Canadian County	Bob Rother	Self
East Woods County	Clint Olson	No One Filed
Ellis County	Ted Thimling	Self
Garfield County	Dale Milacek	Self
Garvin	John Cothren	Self
Grady County	Monte Rowell	Self
Grant County	Danny Kilian	Self

FILING INFORMATION FOR DISTRICT DIRECTOR ELECTED POSITION 1 (No paperwork recevied from: Beaver County CD, McIntosh CD)

DISTRICT	NAME	SUCCEEDS
Greer County	Mark Thornbrough	Self
Harmon County	Michael Mefford	Self
Harper County	Terry Shuman	Self
Haskell County	Barry Hamlin	Joe Bullard
Hughes County	Dale Jenkins	Self
Jackson County	Jared Rhet Johnson	Self
Jefferson County	Bob Stewart	Self
Johnston County	Robert Prentice	Self
Kay County	Charles Frantz	Self
Kiamichi	Thomas Crawford	Self
Kingfisher County	Mike Krittenbrink	Self
Kiowa County	Don Payne	Self
Konawa	Orville Bass	No One Filed
Latimer County	Walter Squires	Self
LeFlore County	Larry Young	Slef
Lincoln County	James Pruett	Dan Sebert
Little River	Bill Jennings	Self
Logan County	John Kendall	Self
Love County	Don Scivally	Self
Major County	Matt Gard	Self
Marshall County	Ronald Hartin	Self
Mayes County	Dennis DeLozier	Self
McClain County	Brent Walck	Self
Murray County	Harris Penner	Self
Muskogee County	Audrey Adney	Self
Noble County	Cody Sullins	Self
North Caddo	Clarence McLoud	Self
North Fork of Red River	Kenneth Hart	No One Filed
Nowata County	Scotty Herriman	Self

FILING INFORMATION FOR DISTRICT DIRECTOR ELECTED POSITION 1 (No paperwork recevied from: Beaver County CD, McIntosh CD)

DISTRICT	NAME	SUCCEEDS
Okfuskee County	Dan Dover Jr.	Self
Oklahoma County	Jan Kunze	Self
Okmulgee County	Robert Pinkston	Self
Osage County	Ben Culver	Self
Ottawa County	Gerald Grimes	Self
Pawnee County	Jeff Lentz	Self
Payne County	Kent Bradley	No One Filed
Pittsburg County	Kenneth Battles	Self
Pontotoc County	Lonnie Manuel	No One Filed
Pushmataha	John Brandon	Self
Rogers County	Trent Boyd	Self
Seminole County	Kevin Kincade	Self
Sequoyah County	Billy Weedon	Self
Shawnee	Bob Guinn	Layton Pinkston
South Caddo	Stanley Mannschreck	Self
Stephens County	Lyndel Strain	Self
Talihina	Ronnie Rose	Self
Texas County	Dean Thrasher	Self
Tillman County	Richard Morton	Self
Tulsa County	Michelle Barnett	No One Filed
Upper Washita	Sterling Moore	Self
Valliant	Winford Murray	Self
Wagoner County	Janet Froeb	Self
Washita County	Sherri Goeringer	Self
West Caddo	J Pye	William Saunders IV
Woods County	Tracy Walker	Self
Woodward County	Duane Mote	Self

Fiscal Year 2015 - 2019 Conservation District Long Range Plans Recommendations for Approval

Area I	Area III	Area V
Alfalfa	Adair	Haskell
Cimarron Valley	Muskogee	Latimer
Central North Canadian	Okmulgee	LeFlore
East Canadian		Talihina
Garfield		

Area II Area IV
Garvin Comanche
Lincoln Grady
Murray Jefferson
Oklahoma North Caddo

Grant Woodward

Pawnee North Fork of Red River

South Caddo Stephens

OKLAHOMA CONSERVATION COMMISSION ADMINISTRATION STAFF - SUMMARY OF ACTIVITIES Monday, June 2, 2014

Administration - Executive Director

- · Attended weekly Ag Group meetings
- Attended the Soil Fertility Research and Education Advisory Board Meeting
- Attended a retirement luncheon for Jim Leach
- Attended Dean Graumann's Senate Confirmation Hearing
- Attended the OSU Wheat Field Day
- Met with OACD and Commission staff to discuss the state meeting, area meetings and conservation day
- Attended a principal staff meeting to discuss the Tagline contest
- Attended a joint meeting of the McIntosh County and Checotah Conservation Districts
- Attended the Commission's full staff meeting at the Tallgrass Prairie
- Attended the Eastern Red Cedar board meeting
- Attended the NWC/NASCA Watershed Meeting in Washington, DC
- Attended a joint meeting with the NRCS and Commission staff

Administration - Executive Secretary

- Continued working with districts on the 2014 district director election process
- Fielded inquiries from districts regarding the election cycle
- Continued working with districts with appointment of directors with terms expiring June 30
- Coordinated the scheduling of several in-state and out of state meetings
- Scheduled division budget meetings
- Prepared the June Commission meeting agenda, Out of State Travel Requests exhibit, Agreements approval exhibits, Recommendations for Appointment exhibit and the Administration monthly summary
- Attended a joint meeting with OCC/OACD staff to discuss state meeting, area meeting and conservation day coordination
- Attended the full staff meeting at the Tallgrass Prairie
- Attended a meeting of the Awards and Recognition Committee to prepare for the full staff meeting.
- Attended a principal staff meeting to discuss the Tagline contest
- Assisted with Employee Recognition Week activities

Administration - Assistant Director

- Commission Meeting
- OCC Administration & Management
- Conservation Programs Division: supervision
- Abandoned Mine Lands Division: Supervision; Prep for operations adjustments re: Kastl retirement
- Management Team: Weekly coordinating meetings
- Communications: priority setting; tagline development
- Principal Staff Monthly Activity Review
- OCC/OACD Coordination

- OCC/NRCS Quarterly Coordination Meeting
- NRCS Rehabilitation Funding Application & Planning
- OCC Strategic Plan update: Planning Session 1 follow up; Planning Session 2 development
- Ag Working Group weekly meeting
- Conservation Day 2015: Planning
- Regional Conservation Partnership Program (RCPP): proposal planning
- Oklahoma Emergency Management (OEM) Hazard Mitigation Team: prep for next meeting
- CD Board Meetings: Tulsa CD; Checotah-McIntosh Special Meeting.
- Government Affairs: FY 2015 state appropriations information to legislators.
- OCC Full Staff Meeting
- Jim Leach retirement recognition.

Communications/Public Information

- Attended weekly communications team meetings
- Made various agency publications accessible and posted to website
- Provided post-Land Judging Contest publicity and press support
- Organized Land Judging photos and serviced requests for photos and video from districts and participants
- Coordinated agency attendance and staffed table at Water Appreciation Day
- Staffed booth at Water Appreciation Day
- Co-organized with Clay Pope and attended press conference at Water Appreciation Day
- · Coordinated agency Water Appreciation Day publicity
- Produced and distributed press releases on agency assistance during the Logan County fire and WQ success stories
- Worked with OMES on various technology issues and improvements for Communications Services
- Coordinated agency tagline contest and attended selection meeting
- Co-coordinated agency full staff meeting at Tallgrass Prairie Preserve
- Co-coordinated agency employee appreciation week functions
- · Attended May Commission meeting
- Produced several articles for the website
- Drafted and published social media content
- Worked with ODAFF, OACD, Noble Foundation, OPBA, and OSU on communications strategy for wildfire season and OPBA
- Worked to stay current on relevant conservation and ag issues in the media
- Organized access to various staff per media inquiries
- Attended Hydro The Superdrop planning meeting in an advisory role
- Assisted Shawnee CD with delivering MP3 recording to staff
- Provided updates to website "We're in the News" section
- Provided updates to website calendar
- Organized press and media attendance at Blue Thumb Jimmy Creek visit in Comanche County
- Attended Blue Thumb Jimmy Creek visit
- Attended Watershed O&M shop tour
- Attended principal staff meeting
- Held meeting to launch archival working group comprised of former and long-time OCC staff
- Attended OCC-OACD state and area meeting review and planning meeting

- Co-organized and attended Information Professionals for Oklahoma social media workshop
- Attended HRDS class "Customer Service: A Lost Art"
- Worked with ok.gov to make changes to OK Wetlands Program website link accessibility
- · Scheduled conference calls for staff
- Submitted Annual List of Publications to OK Department of Libraries

Tribal Outreach Coordinator

Coordinated Partnership with the Oklahoma Tribal Conservation Advisory Council (OTCAC) -

- The Muscogee (Creek) Nation has formed a tribal conservation district and is working on the mutual agreement with USDA to support "Nation to Nation" relationships.
- Upcoming outreach meetings:
 - June 17, 2014 Durant- Choctaw Nation Community Center Farm Bill Programs
 - 4202 th HWY 69-75 Soil Health & Livestock Disaster
 - July 15, 2014 Shawnee, OK Multi-County Farm Bill Workshop Farm Bill
 - Programs 9:00 AM Reunion Hall North CPN PowWow Grounds Soil Health Trailer
 - August 5, 2014 Frisco Center Clinton, Oklahoma Farm Bill Programs
 - August 7, 2014 OSU Extension Center Enid, Oklahoma Farm Bill Programs
 - August 11, 2014 Goodwell, OK- Oklahoma Panhandle State Farm Bill Programs
 - August 12, 2014 Southwest Technology Center Altus, Oklahoma Farm Bill Programs
 - 8/20/2014 Tahlequah, OK Cherokee Nation Farm Bill Programs
 - August 14, 2014 Pontotoc County Agri-Plex & Convention Center Farm Bill Programs
 - August 19, 2014 Shawnee, OK Annual Tribal Consultation Consultation 39
 Tribes 10:00 AM Reunion Hall North CPN PowWow Grounds Brief
 Overview USDA Programs OTCAC/NRCS & Partners Planning for FY 2015

Oklahoma Prescribed Burn Association (OPBA) -

- The online prescribed fire training developed by John Weir and OSU-NREM is now available. There are over 100 enrolled and completing the training. These participants are from 19 states and Canada. NRCS is adopting this training as a prerequisite for more advanced prescribed fire training.
- OPBA leadership has met with landowners in Ellis Co., Woodward Co., Blaine Co., Woods Co. and Beaver Co. and they are all revitalizing existing or forming new LPBAs.
- OPBA continues to work with various partners to provide burn trailers and other equipment for local prescribed burn associations.

Oklahoma Invasive Plant Council (OKIPC) -

• OKIPC has produced a poster of the "Dirty Dozen" plants in Oklahoma. More information can be found at http://ok-invasive-plant-council.org/.

OKLAHOMA CONSERVATION COMMISSION **OPERATIONS REOPRT**

MAY MONTHLY SUMMARY

Lisa Knauf Owen, Operations Chief June 2, 2014 Commission Meeting

Provided Assistance to the Following Districts on District Service Matters

Alfalfa	Dewey	Kiamichi	Pittsburg
Beaver	East Woods	Kiowa	Pontotoc
Bryan	Ellis .	Little River	Shawnee
Checotah	Garfield	McIntosh	Talihina
Cimarron	Garvin	Muskogee	Texas
Cimarron Valley	Grady	Noble	Tulsa
Cleveland	Grant	Nowata	Upper Washita
Cotton	Haskell	Okmulgee	Woods
Craig	Hughes	Payne	

Meetings & Events Attended

- * Attended board meetings at Muskogee County, Tulsa County and Checotah Conservation Districts. Participated in a joint meeting of the Checotah / McIntosh Conservation Districts. Participated in a joint meeting of the East Woods / Woods County Conservation Districts.
- * Participated in agency budget meetings
- * Participated in a meeting with agency leadership staff and NRCS Assistants for Field **Operations**
- * Participated in Forest Stewardship Coordinating meeting
- * Attended OACDE executive board meeting
- * Participated in a joint meeting with OACD to review state meeting program and conservation day at the Capitol.
- * HR specialist attended Employee Council Meeting
- * Financial Management Staff attended Budget Request Training
- * Financial Management Staff attended month meeting of the Oklahoma Association of Public Procurement

Operations Activities

- * Reviewed Long Range Plans made recommendations to districts for improvements to the
- Continued working with USFWS to submit paperwork to draw funds on current agreements;
- Worked with OACD and Robert Hathorne to finalize billing at Reed Center for the state meeting
- * Assisted Checotah/McIntosh districts with board meeting preparation, payment of bills and cost-share claims
- Assisted several districts with corrections to payroll and timesheets
- Assisted several districts with calculations of longevity and pro-rated longevity due to retirement
- Notified districts regarding correction to preclaims or delinquent preclaims
- HR specialist processed retirement papers for district and commission employees
- Continued with training for new secretary at Okmulgee County Conservation District
- Fielded numerous calls from conservation districts regarding passwords expiring on webmail
- Contacted numerous districts with issues on their reimbursement claims

* Assisted OCC and District Staff with USDA/ITS services requests

Financial Management

- * Processed vouchers
- * Reconciled activity to the Office of State Finance and the State Treasurer
- * Reconciled activity for the employer's share of health insurance and retirement
- * Reconciled activity for the Bank of America purchase card program
- * Prepared and submitted requests for funds from EPA 319 and 104B3 grants via Office of the Secretary of the Environment, rehabilitation funding via the USDA Natural Resources Conservation Service and AML funding via the Department of Interior
- * Preparation of AFLAC and OSEEGIB billings for Plan Year 2013
- * Prepared monthly mileage reports for state leased motor vehicles to OMES, Fleet Management Division
- * Provided training to WQ staff on P-Card.
- * Began working with Conservation Programs and AML on cross training for federal grants accounting.

OKLAHOMA CONSERVATION COMMISSION WATER QUALITY DIVISION APRIL MONTHLY SUMMARY

Shanon Phillips, Director June 2, 2014

Conservation District Meetings

Staff attended Adair, Blaine, Central North Canadian River, Cherokee, East Canadian Conservation District Board meetings.

Honey Creek Implementation/Demonstration Projects

Staff conducted the following activities:

- 132 conservation plans have been written on 23,880.78 acres in the watershed
- 9 cooperators are actively participating and 107 have completed implementation
- Conducted 0 site visits this month to inspect completed BMPs, work in progress, or install cooperator signage
- Held 0 conferences by telephone or in-office with producers or interested participants

• Funds spent since last report:

Total claims paid to date through 05/20/14

\$ 1,895,537.72

• Cooperators Share:

\$ 939,750.69

Funds obligated to date:

\$ 2,017,887.36

BMP information

- 0 new feet of riparian exclusion fencing was installed for a total of 44,333 feet of riparian exclusion fencing; 343 total acres of riparian exclusion.
- 0 linear feet of cross-fencing was installed for a total of 264,501 linear feet.
- 0 acres of grass was planted for a total of 278.2 acres.
- 0 new septic systems were installed for a total of 15 replacement systems in the watershed.
- 0 new ponds were constructed for a total of 35 ponds plus 2 clay liners.
- 0 new watering facilities were installed for a total of 176 watering facilities.
- 0 feet of pipeline was installed for a total of 64,650 feet of pipeline.
- 0 new wells were drilled for a total of 66 wells, with 3 storage tanks installed.
- 0 new winter feeding facilities were constructed, for a total of 22 WFFs.
- 0 new cake out/litter storage facilities were constructed for a total of 2 cake out/litter storage facilities.
- 0 new heavy use areas were was installed, for a total of 217 heavy use areas.

Activities:

Attended Full Staff Meeting in Pawhuska 05/14

Illinois River Riparian Project

Staff conducted the following activities:

- Conservation planning in the Illinois River watershed
- Reviewed progress and prepared claims on Illinois River BMPs, including taking GPS readings and photos of BMPs

- Inspected and prepared claims for portion of 48 enrolled riparian areas
- 267 Total applicants, 216 approved to date, 120 completed, 62 currently active, 33 cancelled; 107 Conservation Plans written to date

BMP Information, added this month

- 0 new acres enrolled in Use Exclusion for riparian areas, 1796.7 total
- 1 new Septic system replacement this month, 92 total replaced
- 0 L ft of riparian fence added, 128,100 L ft of riparian fence total (~24.3 miles)
- 0 L Ft of cross fence added, 129,971 L ft of cross fence total
- 0 heavy use areas added, 3025.2 cu yds of heavy use area total on 105 areas
- 0 wells added, 20 wells total
- 1 solar pump, storage tank & well total
- 2 pond added, 13 ponds total
- 917 FT of pipeline PVC added, 57,671 L ft of pipeline PVC total
- 3 watering facilities added, 115 off-site watering facilities total
- 10 total animal feeding/waste storage facilities

Funds spent during April and May 2014: \$62,676 Total claims paid to date through 5/19/14: \$1,970,004 Cooperators Share: \$769,933

Funds obligated to date:

\$3,047,667

Meetings Attended

- Cherokee, and Adair Counties District Board Meetings
- Full Staff Meeting, Pawhuska, May 14

Spavinaw Creek Watershed Implementation

Staff conducted the following activities:

- 32 cooperators are actively participating
- 0 contracts were written this month
- Conducted 3 site visits this month to inspect completed BMPs
- Held 0 consultations with producers or interested participants
- Funds spent during April 23, 2014- May 20, 2014: \$8,038.38
- Total claims paid to date through May 20, 2014: \$2,093,347.59

Cooperators Share: \$1,442,709.63 Total Funds Paid: \$3,536,057.22

\$2,300,797.00 Funds obligated to date:

BMPs completed in the watershed this past month:

- Added 665 new linear feet of fencing for a total of 306,227
- Added 0 linear feet of riparian fencing this month, for a total of 46,654 linear feet
- Installed 2 new septic system this month, for a total of 33 septic systems replaced
- Constructed 0 new ponds this month, for a total of 41 ponds constructed
- Installed 1 new watering facilities this month, for a total of 147 watering facilities
- Installed 1530 feet of pipeline this month, for a total of 66,788 feet of pipeline
- Drilled 0 new water wells this month, for a total of 45 water wells completed

- Constructed 0 new cakeout structure/winter feeding facilities this month, for a total of 25 winter feeding facilities.
- A total of 591.7 acres of grass planting have been completed in the watershed.
- Installed 1 heavy use areas using concrete, gravel and geotextile this month, for a total of 184 heavy use areas

Activities:

Attended Full Staff Meeting in Pawhuska 05/14

Conservation Reserve Enhancement Program

Staff conducted the following activities in May 2014: Applications and Acreage

- 149 applications have been taken for CREP
- One hundred forty-seven site visits have occurred
- · Two landowners opted out prior to visit
- Forty-eight landowners opted out after initial visit
- Nine have not qualified for various reasons
- Nine have been Geo-referenced and are ready for contracts
- Seventy-three contracts have been approved and signed
- Acreage on six contracts has been withdrawn from program leaving sixty-seven viable contracts
- Total Acreage:
- Considered = 2,570.3 acres
- Declined or Ineligible = 1,827.6 acres
- Contracted = 659.3 acres (Goal = 9,000 acres)
- Pending = 88 acres
- **CREP is not currently accepting new applications until new Farm Bill is interpreted**

	Contracted or Paid Out	Remaining Funds
FSA	\$ 1,214,662.87	\$ 18,885,337.13
State	\$ 2,183.02	
Landowner	\$ 148,055.63	N/A
Total	\$ 1,364,901.52	

BMP Information

- Total linear feet of riparian fencing installed is 96,096
- Contracted, but not yet installed = 19,039 linear feet
- Total bare-root seedlings planted to date is 107,773
- Contracted, but not yet installed = 28,021
- Two ponds have been installed
- Seven water wells have been installed, four more are scheduled for installation
- Ten watering facilities have been installed. Seven more are contracted for installation.
- One heavy use area has been installed
- 2,861 linear feet of pipeline has been installed and an additional 4,350 feet are scheduled for installation
- Over \$354,583.00 has been paid out in cost share on best management practices for CREP!

Activities

- Attended Cherokee CCD board meeting, Tahlequah (5/6)
- Attended Adair CCD board meeting, Stilwell (5/8)
- Submitted full proposal for NRCS Conservation Innovation Grant (CIG) (5/5)
- Attended Oklahoma Conservation Commission Full Staff meeting, Pawhuska (5/14)
- Assisted Stantec with planning survey of Hwy 10 project site, Tahlequah (5/16 & 5/17)
- Participated in inter-agency meeting for CREP participant interested in USFWS Partners
 Program and Oklahoma WHIP for wetland development, Tahlequah (5/20)
- Attended second annual Southwest Stream Restoration Conference, San Antonio, Texas (5/28-5/30)
- Landowner visits and practice certifications

North Canadian River Implementation Project

- 4 New Performance Agreements signed for water ways, solar pumps and water wells.
- 161 total Performance Agreements

Funds

- As of May 20, 2014, landowners have installed \$2,168,237.61 in BMPs
- Of this amount, \$194,429.04 is in landowner contributions. The majority of expenditure being no-till incentives and riparian area exclusion annual rental payments.

Total funds obligated to date for all practices: \$ 2,545,363.89

BMPs completed:

- No-till: 20,976 implemented acres*.
- Grass Planting: 1,244 Acres
- Septic Systems: 17 substandard septic systems upgraded or replaced.
- Waterways: 16.9 acres waterways completed.
- Ponds/GSS: 0 new ponds; 0 new GSS; 1 GSS completed.
- Solar Pumps/Tanks/Wells: 29 wells, 23 solar pumps, 7 tanks, 1 Freeze Proof Tank.
- Pipelines: 2 Total
- Cross Fencing: 20,548 L.F. completed. (9,200 L.F pending)
- Riparian Area Fencing: 85,077 L.F. installed.
- Riparian Area Exclusion: 586 acres protected.
- Nutrient Management on Cropland Acres 2,970 acres completed (3,065 Ac. Pending)

Board Meetings: East Canadian County, Central North Canadian River and Blaine County

Activities for the month of May

- Full Staff Meeting Nature Conservancy's Tall Grass Prairie Preserve
- Soil Health Training "Train the Trainer"

Staff's Scheduled activities:

• N. Canadian River Watershed Travelling Educator's Tour – June 10, 11, 12. Contact Karla Beatty at (405) 521- 6788 for more information.

^{*}Initial no-till participants have completed their 5 year commitments.

Everything You Were Afraid to Ask About Precision Ag Workshop. Date to be announced.
 Call Debi Carnott (405) 884 -2383 for more information.

Caddo County Special Projects

Ed Crall, Project Supervisor

- I am working with Steve Coffman to close out FEMA projects. We are still receiving invoices for FEMA.
- Attended South Caddo Board meeting.

Communications

- · Attended weekly communications team meetings
- Made various agency publications accessible and posted to website
- Provided post-Land Judging Contest publicity and press support
- Organized Land Judging photos and serviced requests for photos and video from districts and participants
- Coordinated agency attendance and staffed table at Water Appreciation Day
- Staffed booth at Water Appreciation Day
- Co-organized with Clay Pope and attended press conference at Water Appreciation Day
- Coordinated agency Water Appreciation Day publicity
- Produced and distributed press releases on agency assistance during the Logan County fire and WQ success stories
- Worked with OMES on various technology issues and improvements for Communications Services
- Coordinated agency tagline contest and attended selection meeting
- Co-coordinated agency full staff meeting at Tallgrass Prairie Preserve
- Co-coordinated agency employee appreciation week functions
- Attended May Commission meeting
- Produced several articles for the website
- Drafted and published social media content
- Worked with ODAFF, OACD, Noble Foundation, OPBA, and OSU on communications strategy for wildfire season and OPBA
- Worked to stay current on relevant conservation and ag issues in the media
- Organized access to various staff per media inquiries
- · Attended Hydro The Superdrop planning meeting in an advisory role
- Assisted Shawnee CD with delivering MP3 recording to staff
- Provided updates to website "We're in the News" section
- Provided updates to website calendar
- Organized press and media attendance at Blue Thumb Jimmy Creek visit in Comanche County
- Attended Blue Thumb Jimmy Creek visit
- Attended Watershed O&M shop tour
- Attended principal staff meeting
- Held meeting to launch archival working group comprised of former and long-time OCC staff
- Attended OCC-OACD state and area meeting review and planning meeting

- Co-organized and attended Information Professionals for Oklahoma social media workshop
- Attended HRDS class "Customer Service: A Lost Art"
- · Worked with ok.gov to make changes to OK Wetlands Program website link accessibility
- Scheduled conference calls for staff
- Submitted Annual List of Publications to OK Department of Libraries

Carbon Program

- Prepared for and gave 2nd interview to U. of Vermont researcher for forestry carbon offset project case study
- Wrote and submitted FY14 CIG proposal to NRCS
- Prepared letter of support and subgrantee budget for OSU's FY14 CIG proposal
- Prepared letter of support for Indian Land Tenure Foundation FY14 CIG proposal
- Attended South Central Climate Science Center RFP webinar and discussion meeting
- · Facilitated soil health train the trainer day for employees, districts, and NRCS staff
- Provided soil health workshop assistance to Deer Creek CD
- Assisted with Land and Range Judging contest

Monitoring

Staff conducted the following activities:

- Completed routine water quality monitoring for the Rotating Basin Project 2.3 (Upper Arkansas, Upper North Canadian and Cimarron Basins). This ends the 2 year rotation for this basin group
- Continued routine water quality monitoring for the Rotating Basin Project 3.3 (Lower Arkansas, Lower North Canadian, and Lower Canadian Basins)
- Began fish collections for the Rotating Basin Project 4.3 (Washita and Upper Red Basins)
- In addition, water samples were collected for the Lake Eucha/Spavinaw, Illinois River CREP, and the North Canadian Project sites
- Monitoring staff completed macroinvertebrate subsampling of the winter 2014 samples in preparation for taxonomic identification

Wetlands

Staff conducted the following activities:

- Conducted 20 wetland determinations
- Continued updates on the one-stop wetland website for the Oklahoma Wetlands Program
- Continued developing and testing an assessment methodology to identify, inventory, and rank wetlands in priority watersheds for Project 576: Method Development to Incorporate Wetland Resources in Watershed Planning Efforts in Oklahoma
- Began reviewing information and developing a database for the FY14 Restorable Wetlands
 Database and Web Application Development grant

Blue Thumb ~ Water Pollution Education Program

Report for: Cheryl Cheadle, Jeri Fleming, Candice Miller, and Kim Shaw.

Timeframe: May 1 - 31, 2014

Spring quality assurance sessions and macroinvertebrate subsampling are now taking place, with all staff involved. Staff members offered Quality Assurance sessions and macroinvertebrate subsampling on May 1, 5, 6, 8, 12, 13, 14, 15, 16, 20, 21, 22, and 23.

Education/Events Calendar

- 5/3 & 4: Camp McFadden (Kay County) Outdoor Expo, Blue Thumb activities, Jeri and two volunteers
- National Water Quality Monitoring Conference, Cincinnati, Kim
- May 4: Illinois River heritage festival, Tahlequah, Cheryl
- 5/6: Awards and Recognition Committee Meeting, Candice
- 5/7 & 8: Caney Valley Natural Resource Days, Candice
- 5/8: Murray County CD Natural Resource Day, Cheryl
- 5/9: Kay County CD Natural Resource Day, Jeri
- 5/8 & 9: Recruitment for Blue Thumb Training in Kiamichi CD, Cheryl
- 5/10: Mother's Day at Bass Pro Shop, Broken Arrow, Jeri and Cheryl
- 5/12: Oklahoma Blue Thumb Association meeting, OKC, Jeri and Cheryl
- 5/13: Otoe-Missouria Tribe, Red Rock, Blue Thumb Presentation, Cheryl
- 5/14: OCC Staff Meeting, Jeri and Cheryl
- 5/14: Stephens County CD Natural Resource Day, Candice
- 5/15: Fish Training and Habitat Assessment Quality Assurance, Kim and Candice
- 5/16: Stillwater Natural Resource Day, Candice
- 5/16: Stream Restoration Project Meeting, Tahlequah, Jeri
- 5/17: Juniors Acquiring Knowledge, Ethics, and Skills (JAKES), Grove, Candice
- 5/20: Camp McFadden Natural Resource Day, Jeri
- 5/21: Deer Creek High School, Blue Thumb Presentation, Kim
- 5/22: Soil Health Workshop, Cheryl
- 5/27 30: SW Stream Restoration Conference (presented information), Jeri
- 5/31: Made in Oklahoma Festival, Midwest City, Blue Thumb exhibit, Kim and volunteers
- 5/31: Creek Cleanup, Tulsa, Cheryl

Additional Work taking place

- Planning of Blue Thumb biennial conference and celebration has begun
- Work taking place for presentations during North Canadian River tour
- Recruitment efforts for Kiamichi Conservation District Blue Thumb training
- Intern joins workforce on May 19

Upcoming

- June 16 & 17: Blue Thumb Training for New Volunteers, Hugo
- August 1 & 2: Oklahoma Blue Thumb Association Retreat
- August 23 and 24: Blue Thumb Training for New Volunteers, near Selman Oklahoma

Management Staff

- Facilitated and made
- Attended HRDS course, Keys to Effective Leadership (05/09)
- Attended full staff meeting (05/14)
- Attended State Technical Team meeting (05/20)
- Attended joint OCC/NRCS meeting (05/22)
- Worked on Unified Watershed Assessment ranking revisions
- · Responded to numerous internal and external info requests throughout the month

Environmental Programs Manager

NPS Management Plan

- · Currently working on plan revisions and updating UWA
- · Scheduled to send out draft revised UWA by mid-June

ODOT Hwy 10 - Illinois River Stream Restoration Project

- Met with landowner across the river from project area to discuss her participation. She will not be including any of her property in this project.
- Requested title opinion to clarify ownership of participating landowner as to whether he owns to ordinary high water mark across the river or to center of river.
- Meeting set with ODOT, design engineers, DCAP and OCC to discuss scope of project and if additional landowners need to be contacted on May 16, 2014.
- Survey work is scheduled for May 16 19.
- Initial concept design due June 17, 2014.

Technical Writing & Records Management

Staff conducted the following activities:

- Worked on various reports and written outputs in fulfillment of workplan deliverables
- Fulfilled multiple information requests
- Entered sampling information
- Attended Regional Technical Advisory Group meeting and Numeric Criteria Workshop in Dallas, 4/29-5/1
- Attended and gave presentation at National Monitoring Conference in Cincinnati, OH, 4/28-5/2
- Attended HRDS training, 5/9
- Attended OCC full staff meeting, 5/14
- Presented water quality booth at Water Appreciation Day at the Capitol, 5/19
- Assisted with Blue Thumb activities

Upcoming events:

 North Canadian River Tour 6/10-12; educational information for teachers coordinated with Blue Thumb and the North Canadian River Watershed §319 Project

Environmental Projects Coordinator

Staff received the following from EPA Region 6 • FY 2014 Rotating Basin QAPP

- FY 2011 Rotating Basin Final Report




Blue Thumb Pictorial Report

May, 2014













- 1 Over 70 children participated in the Blue Thumb "stream life" portion of the Jakes Festival on May 17 (Candice).
- 2 Candice works with children at the Sangre Ridge Elementary School in Stillwater.
- 3 The Illinois River Heritage Festival (Tahlequah) saw large numbers of people, adults and children alike, learn what they can do to protect streams and rivers (Cheryl).
- 4 Macroinvertebrate subsampling with students at Harding Fine Arts Academy, OKC (Kim).
- 5 Tahlequah Blue Thumb volunteers participate in their quality assurance program (Jeri and Cheryl).
- 6 Visitors to the Oklahoma City University Earth Day event meet some aquatic macroinvertebrates (Kim).











May—Within the month of May, staff members devoted thirteen work days to macroinvertebrate subsampling and quality assurance sessions and eleven days to "natural resource days" with students. Adult water quality education took place during events on four additional days.

- 1. Jeri and a small volunteer seek fish for the Camp McFadden (Kay County) youth education event.
- 2. Jeri and children at the Kay County Conservation District's natural resource day.
- 3. Happy young participants at the Pawnee County Conservation District natural resource day (Cheryl).
- 4. Volunteer John Harrington educates about flooding at Oklahoma City University.
- 5. Cheryl preparing for an education event at Bass Pro Shop in Broken Arrow (with Jeri).

Follow us on Facebook! http://facebook.com/bluethumbok



OKLAHOMA CONSERVATION COMMISSION ABANDONED MINE LAND DIVISION MONTHLY SUMMARY

Mike Kastl, AML Program Director

June 2, 2014

FY 2012 AML SIMPLIFIED GRANT - The following is the status report on the submitted projects:

1. Bacon-251 (Rogers County)

All reclamation work has been completed and site has been planted.

2. Northeastern State-166/180 (Wagoner County)

Construction contract is with W.W. Excavating, LLC, for \$1,816,890. The contract time is 565 days with a completion date of July 15, 2014. The contractor has completed approximately 92 percent of the work in 92 percent of the contract time.

FY 2013 AML SIMPLIFIED GRANT - The following is the status report on the submitted projects:

1. Baumann-205 (Rogers County)

Construction contract is with Weaver Excavating, Inc., for \$564,535.63. The contract time is 311 days with a completion date of July 26, 2014. The contractor has completed approximately 90 percent of the work in 83 percent of the contract time.

2. Mitchell UM (Pittsburg County)

All reclamation work has been completed and site has been planted.

3. Reves Phase 3 (Sequoyah County)

Office of Surface Mining has issued the authorization to proceed. Final design is close to finished.

FY 2014 AML SIMPLIFIED GRANT - The following is the status report on the submitted projects:

1. Thompson UM (LeFlore County)

Contract is in the process of being awarded to Frazier Construction Company for \$23,835.

OKLAHOMA CONSERVATION COMMISSION OFFICE OF GEOGRAPHIC INFORMATION & TECHNICAL SERVICES DIVISION MONTHLY SUMMARY

Mike Sharp, State Geographic Information Coordinator & Director May, 2014

AML

Met with OMES, AG and OCC attorneys regarding the Beachner vs DCS lawsuit.

IT Activity

- Worked on various hardware and software support issues for OCC non-OMES computer systems.
- Followed up on and provided assistance regarding several OMES helpdesk tickets submitted by OCC and District staff.
- Routine server, software and anti-virus and anti-spam maintenance on OGI computer systems.
- Worked with various conservation districts on IT issues.
- Participated in OCC strategic planning meeting on April

Geographic Information System (GIS) Activity

 Provided GIS services to AML, WQ, Conservation Programs and several Conservation Districts with maps for their Long Range Plans.

Office of Geographic Information/State Geographic Information Council

- Worked on OKMaps servers, software and data.
- Worked on the OK Address Standard project.
- Conducted State Geographic Information Council meeting on May 2. Draft address standard was approved by the Council and will be submitted to the public for review and comment. Next meeting will be September 5.
- Willoughby and Sharp provided mapping support to the State Incident Management Team regarding the Guthrie Fire May 5-6. Also, the Office of Geographic Information coordinated the mapping support provided to the State Emergency Operation Center by Agriculture's GIS Specialist, David Wheelock.
- Attended a demonstration of the Integrated Damage Assessment Model that is being considered as a statewide tool for county assessors and others to use in rapid assessment of property damage following a disaster.
- Worked with the Office of Emergency Management on the Safe Schools 101 project.

OKLAHOMA CONSERVATION COMMISSION ASSISTANT DIRECTOR / CONSERVATION PROGRAMS DIVISION

Robert W. Toole, Director June 2, 2014

Administration

- CPD administration & management: Budget Management; Operations Management; Program Management; Personnel Management; Vehicle Management; Equipment Management; Financial Management; Special Projects Management
- Government Affairs: rehabilitation funding
- District Board Meetings: Tulsa County; Checotah; McIntosh County
- Attended full staff meeting.
- Dam Safety Incident Management Team: on-going
- Reconciled O&M and rehab financial records.
- OACD: communications / media coordination
- OWRB: watershed dams & dam safety coordination; dam initiative

Watershed Rehabilitation

• Rehabilitation Program lawsuit assistance to 3 Conservation Districts:

Sequoyah County - Sallisaw 33 and 34

Pontotoc County - Upper Clear Boggy 34

Logan County - Cottonwood 54

- Construction Contracting:
 - ✓ South Caddo CD Fort Cobb Laterals 10, construction progressing
 - ✓ Dewey County CD Barnitz 1, construction progressing
- NRCS Rehabilitation Agreement Management: 3 agreements for a total of \$6.1 million
- Administrative, technical and land rights assistance to 3 Conservation Districts:

Dewey County - Barnitz 5 & 11

Murray County - Rock 15 & 16

Delaware County - Whitewater 2

NFRR—Upper Elk 23D

- Claims: Processed 4rehabilitation claims for a total reimbursement of \$203,011.95
- Rehabilitation Project Status:
 - ✓ Construction Complete-33
 - ✓ Contracting/Construction Started-2
 - ✓ Construction Pending Land Rights-4
 - Planning & Design Underway-12

Conservation Education

• Assistance: provided conservation education assistance via phone or email to 6 conservation districts:

Upper Washita

Dewey County

Oklahoma County

Noble County

Payne County

Rogers County

- District Education Events:
 - Coordinated and maintain check out materials.
 - Presented activity station at Oklahoma CCD Natural Resource Day for Jones Elem.
 - Assisted Oklahoma CCD with activity station at ScienceFest.
 - Assisted Rogers CCD with Billie B concert and water festival,
 - Presented activity station at Yukon Festival of the Child.
- Watershed
 - ✓ Continued planning for 2014 North Canadian River Watershed Educator workshop.
- PWET
 - ✓ Participated in conference calls for Project WET USA Coordinators Council and Conference Planning WETeam. Prepared and distributed minutes.
- Soil
- ✓ Continued planning Soil Health training for districts and NRCS staff.
- ✓ Assisted with National Land & Range Judging Contest.
- Meetings
 - ✓ Attended full staff meeting.

Cost-Share Program

- Assisted five conservation districts with the administration of the emergency drought program implementation.
- Reviewed CSPY 14 and CSPY 15 monthly reports received from conservation districts.

# of Claims	# of Districts	Total Cost	Participant Cost	Claim Amount
PY 14		•		
24	12	\$147,508.34	\$30,940.66	\$116,567.68
<u>PY 15</u>				
71	37	\$250,743.83	\$119,526.28	\$131,217.55
<u>Emergen</u>	cy Drought P			
5	3	\$17,207.72	\$12,282.51	\$4,925.21
100	<u> </u>	\$415,459.89	\$162,749.45	\$252,710.44

Assistance: Pro	ovided Cost-Share	e Program assista	nce to 37 Cons	ervation Districts:
-----------------	-------------------	-------------------	----------------	---------------------

110010ttlifo, 1107fdcd Cost of	idio i rogidini dibilitanico to 31 Consci vatio	II Diokieto.
Bryan	Muskogee County	Shawnee
North Fork of Red River	Adair County	Tillman County
Nowata County	Arbuckle	Little River
Greer County	Craig County	Upper Washita
South Caddo	Dewey County	Cotton County
Latimer County	Harmon County	Stephens County
Ottawa County	Caney Valley	Atoka County
Payne County	Central North Canadian River	Texas County
Harper County	West Caddo	Jackson County
Sequoyah County	Kay County	Logan County
Delaware County	Deer Creek	Pushmataha
Beaver County	Alfalfa County	Okmulgee County
Murray County		

Operation & Maintenance

• Technical, administrative, and legal/easement assistance to 17 Conservation Districts:

i common, administrative, at	id logar casement assistance to 17 Conser	vanon Districts.
McClain County	Grady County	Stephens County
Garvin	North Fork of Red River	Dewey County
Upper Washita	Kiowa County	Custer County
Murray County	Love County	Atoka County
Washita County	Noble County	Seminole County
West Caddo	Lincoln County	-

- Conservation District O&M FY 2015 budget request; \$11.4 million
- Conservation District O&M Plans FY2014-2015 identified total funding needs at \$9 million, including 122 high hazard dams
- NRCS Agreement Management: 4 agreements for a total of \$115,312
- Okie One-Call System: Monitor & troubleshoot system
- Intent-to-Drill System: Monitor & troubleshoot system
- DEQ Alerts: none
- Seismic Notification System: Monitor & troubleshoot system
- Conservation District board meetings: Stephens County; North Fork of Red River; Love County
- Attended full staff meeting.
- Special Project Management: Emergency Action Plan Updates; Breach Inundation Mapping; Watershed Information Updates
- Watershed Aide Management: Seminole County; Kiowa County; Murray County; Washita County; Garvin; Grady County; Okfuskee County
- Claims: Processed 25 watershed claims for a total reimbursement of \$23,071.60
- FY 2014 O&M Funding Requests:
 - ✓ This month: 2 requests reviewed; 2 requests approved for 2 Conservation Districts
 - ✓ To date: \$75,520.35 total amount allocated; 23 Conservation Districts assisted